



FINAL

Phase I Environmental Site Assessment Report Parcel 468-282-23T 829 Fulton Street (Fulton Mall) Fresno, CA

Prepared for:

Successor Agency to the Redevelopment Agency of the City of Fresno USEPA Brownfields Assessment Grant USEPA Grant: BF-00T71101

Prepared by:

URS Corporation 30 River Park Place West, Suite 180 Fresno, California 93720

> URS Corporation Job No. 18715320

> > July 2013

Executive Summary

URS has performed a Phase I Environmental Site Assessment in conformance with the scope and limitations of ASTM Practice E 1527-05 of a single parcel comprising approximately 0.61-acres of land located in Fresno, Fresno County, California. The parcel is a parking lot located at 829 Fulton Street (Fulton Mall). The County Assessor's parcel number is 468-282-23T.

Based on review of historical documents, the subject property appears to have been located in an area of downtown Fresno urban development dating back to 1885. The first developments occurred in the forms of private residences in about 1888. The subject property was occupied by single-family residences and boarding houses with stables through the early 1900s giving way to retail and commercial development during the mid-1900s. By the mid-1960s, all the structures had been removed and the site was developed as a paved parking facility similar to present-day configuration.

This assessment identified no Recognized Environmental Conditions (RECs) in connection with the subject property.

This assessment identified no items of concern in connection with the subject property, except for the following:

- One site was identified in the EDR database report with an address associated with the subject property parcel, New York Hatters Hat Cleaners and Blockers, 1937 Inyo Street. New York Hatters occupied the site from prior to 1952 until about 1965. A prior listing identified in the EDR City Directory Abstract, Victor Kuljian, clothes cleaner, occupied the location in about 1952.
- There are no structures on the subject property; however, based on the apparent age of the adjacent buildings, built prior to 1960, URS observed the potential for LBP from the old Fulton Mall shops to the northeast of the site

For the reasons discussed in Section 8.2 of the ESA, it is URS' opinion that there is a low likelihood that significant environmental liability exists regulated to the New York Hatters – Hat Cleaners and Blockers, or Victor Kuljian, clothes cleaner; and additionally it is URS' opinion that there is a low likelihood that significant environmental liability exists regulated to the presence of lead-based paint on the subject property parcel as a result of sloughing from neighboring site structure and no further investigations appear warranted.

TABLE OF CONTENTS

Section	Page
1.0 INTRODUCTION	1
1.1. Purpose	1
1.2. Detailed Scope of Services	1
1.3 Significant Assumptions	2
1.4 Limitations and Exceptions	2
1.5 Special Terms and Conditions	2
1.6 User Reliance	2
2.0 SITE DESCRIPTION	3
2.1 Site Location and Legal Description	3
2.2 Site and Vicinity General Characteristics	3
2.3 Current Use of the Site	3
2.4 Description of Structures, Roads, and Other Improvements	3
2.5 Current Use of Adjoining Properties	3
3.0 USER-PROVIDED INFORMATION	4
3.1 Title Records	
3.2 Environmental Liens or Activity Use Limitations	4
3.3 Specialized Knowledge	
3.4 Commonly Known or Reasonably Ascertainable Information	
3.5 Valuation Reduction for Environmental Issues	
3.6 Owner, Property Manager, and Occupant Information	4
3.7 Reason for Performing this Phase I ESA	
4.0 RECORDS REVIEW	
4.1 Standard Environmental Records Sources	
4.2 Historical Use Information on Subject property and Adjoining Properties	
4.3 Physical Setting Sources	
5.0 SITE RECONNAISSANCE	
5.1 Methodology and Limiting Conditions	
5.2 General Site Setting	
5.3 Solid Waste	
5.4 Hazardous Materials Handling and Storage	
5.5 Aboveground Storage Tanks	
5.6 Underground Storage Tanks	
5.7 Potential PCB-Containing Exterior Electrical Transformers	
5.8 Other Potential PCB-Containing Interior or Exterior Equipment	
5.9 Suspect Asbestos-Containing Materials	
5.10 Lead-Based Paint	
5.11 Air Quality and Odors	
5.12 Stains	
5.13 Radon	
5.14 Railroad Rights-of-Way	
5.15 Surface Water	
5.16 Potable Water Supply and Wells	
5.17 Wastewater and Sewer System	
5.18 Mold or Mold-like Substances	
6.0 INTERVIEWS	16

6.1	Interview with Owner Representative	
6.2	Interview with Key Site Manager	
6.3	Interviews with Occupants	
6.4	Interview with Local Government Officials	
6.5	Interviews with Others	
7.0	FINDINGS	17
7.1	Data Gaps	
7.2	Items of Concern	
7.3	Recognized Environmental Conditions	
7.4	Historical RECs	
7.5	De Minimis Conditions	
8.0	OPINION	
8.1	Data Gaps	
8.2	Items of Concern	
8.3	Recognized Environmental Conditions	
8.4	Historical RECs	
8.5	De Minimis Conditions	
9.0	CONCLUSIONS	
10.0	DEVIATIONS	20
11.0	ADDITIONAL SERVICES	
12.0	REFERENCES	
13.0	SIGNATURE(S) OF ENVIRONMENTAL PROFESSIONAL(S)	
13.1	Statement of Quality Assurance	
14.0	QUALIFICATION(S) OF ENVIRONMENTAL PROFESSIONAL(S)	25

Figures

- 1 Site Location Map
- 2 Site Plan

Appendices

- A Site Photographs
- B EDR Environmental LienSearch[™] Report
- C EDR Environmental Database Search
- D Historical Aerial Photographs
- E Historical Topographic Maps
- F Sanborn Fire Insurance Maps
- G City Directory Abstract
- H Resume(s) of Environmental Professional(s)

1.0 INTRODUCTION

1.1. Purpose

This report documents the methods and findings of a Phase I Environmental Site Assessment (ESA) conducted by URS Corporation (URS) for the Successor Agency to the Redevelopment Agency of the City of Fresno (Agency, Client). The purpose of the Phase I was to evaluate environmental conditions associated with the subject property and neighboring properties and assess whether any recognized environmental conditions (RECs) exist at the subject property.

1.2. Detailed Scope of Services

The scope of services consisted of visual observation of site conditions during a site visit; review of practically reviewable and reasonably ascertainable information on historical site usage, and surface and subsurface conditions; and review of information provided by individuals, public agencies, and others. The services provided by URS were performed under a written contract with the Agency, and authorized by the Agency's Notice to Proceed dated February 27, 2013. Authorization to proceed with this Phase I ESA was received by email on April 17, 2013 from Mr. Enrique Mendez, representing the Agency.

The following specific tasks were performed by URS:

- Reviewed pertinent, available documents and maps regarding local physiographic and hydrogeologic conditions in the vicinity of the subject property;
- Reviewed and interpreted available historical sources (e.g., topographic maps, Sanborn Fire Insurance maps, aerial photographs, city directories) of the subject property and immediate vicinity from readily available sources;
- Reviewed available documents regarding past and/or current site development (e.g., previous environmental and geotechnical investigations, site maps, environmental permits, records of hazardous materials generation, use, storage and/or disposal);
- Reviewed a database report of available federal, state, and local agency lists including, but not limited to: (a) known or potential hazardous waste sites or landfills; (b) sites currently under investigation for environmental violations; (c) sites which manufacture, generate, use, store, and/or dispose of hazardous materials or hazardous waste; (d) sites which have underground storage tanks (USTs); and (e) sites with recorded violations of regulations concerning USTs and hazardous materials/hazardous wastes. This task was intended to identify whether the subject property is listed or whether facilities in the area may have impacted environmental conditions at the subject property;
- Performed a reconnaissance survey of the subject property to make visual observations of existing conditions and activities, and performed a drive-by survey of the area within an approximate one-half-mile radius of the subject property to observe general land uses within the search area;
- Conducted interviews with the subject property owner, occupant, manager, and/or others knowledgeable, as appropriate, regarding history and operations at the subject property;
- Conducted inquiries with applicable federal, state, and municipal regulatory agencies for information regarding building or environmental permits, environmental violations or incidents, and/or status of enforcement actions at the site; and
- Prepared this Phase I ESA report describing the investigation performed and presenting URS' findings, professional opinions, and recommendations regarding the potential for environmental contamination at the subject property.

Additional work scope elements included:

- A visual review of wetlands was made during the site reconnaissance, including looking for saturated soils, wetland-type vegetation, or fill areas. In addition, Federal Emergency Management Agency (FEMA) Flood Maps and zoning records were reviewed and findings are included in this report; and
- An evaluation of the potential for elevated indoor radon levels based upon review of the National Radon Database developed by the U.S. Environmental Protection Agency (USEPA) and readily available.

1.3 Significant Assumptions

No significant assumptions were made as part of this Phase I ESA.

1.4 Limitations and Exceptions

URS conducted this Phase I ESA in general accordance with the ASTM Standard Practice for Environmental Site Assessments: Phase I Site Assessment Process (E 1527-05) and the USEPA's Standards and Practices for All Appropriate Inquiries: 40 CFR Part 312 (AAI). However, uncertainty is not wholly eliminated when conducting Phase I ESAs, and the investigations are not exhaustive. The environmental professionals involved used reasonable limits of time and cost when performing the work.

Deviations from the standard scope of services that occurred during the performance of this Phase I ESA are discussed in detail in Section 10.0.

1.5 Special Terms and Conditions

This Phase I ESA was not subject to any special terms or conditions.

1.6 User Reliance

This Phase I ESA report is intended solely for the use of Agency for the purpose indicated in Section 1.1.

2.0 SITE DESCRIPTION

2.1 Site Location and Legal Description

The subject property consists of a single parcel comprising approximately 0.61-acres of land located in Fresno, Fresno County, California (subject property). The parcel is a parking lot located at 829 Fulton Street (Fulton Mall). The County Assessor's parcel number is 468-282-23T. A Site Location Map is presented as Figure 1.

2.2 Site and Vicinity General Characteristics

Based on a review of historical documents, parcel number 468-282-23T has been developed as a parking lot for commercial use since the 1960s when the RDA acquired the property.

The Site is located in an area currently zoned CF (Central Fresno). Based on the neighborhood reconnaissance, the area is characterized by mixed uses, including predominantly retail and commercial development with Chukchansi Park located west of the parcel. Photographs of the Site are provided in Appendix A.

2.3 Current Use of the Site

The subject property is currently utilized as a commercial parking lot operated by City of Fresno. A Site Map is presented as Figure 2.

2.4 Description of Structures, Roads, and Other Improvements

The subject property is a commercial parking lot with no significant improvements other than a guard shack, asphalt pavement, parking stall stripping, parking meters, and several lighting fixtures with a chain-link fence along the southwest side.

2.5 Current Use of Adjoining Properties

URS observed the following features of neighboring properties at the time of the site visit. Our evaluation of these properties was limited to conditions visible from the site and from public rights-of-way.

Northeast:Fulton (Street) Mall and commercial development including the multi-story
"Spiral" Parking Garage.Northwest:Commercial and retail shops facing the Fulton Mall.West/Southwest:Homerun Alley and Chukchansi Park.Southeast:Inyo Street; then Commercial buildings including Talus Project and
Complete Car Care.

3.0 USER-PROVIDED INFORMATION

3.1 Title Records

URS obtained property title information from the County of Fresno Tax Assessor. The subject property is owned by the Successor Agency to the Redevelopment Agency of the City of Fresno.

3.2 Environmental Liens or Activity Use Limitations

URS requested information related to environmental liens and activity or use limitations (AULs) from Environmental Data Resources, Inc. (EDR). EDR was not able to provide any information regarding environmental liens or AULs for the subject property. A copy of the Environmental Lien Search Report is included as Appendix B.

3.3 Specialized Knowledge

URS submitted a User Questionnaire per AAI standards to Mr. Enrique Mendez, representing the Agency, regarding specialized user knowledge of the subject property. Mr. Mendez stated that, to the best of his knowledge, there are no known environmental concerns associated with the subject property, and that there are no environmental liens or activity or use limitations associated with the subject property.

3.4 Commonly Known or Reasonably Ascertainable Information

URS requested whether the Agency was aware of any commonly known or reasonably ascertainable information within the local community about the subject property that might result in the finding of a REC in connection with the subject property. Mr. Mendez was not aware of any such information.

3.5 Valuation Reduction for Environmental Issues

URS requested whether the Agency is aware of any reduction in value of the subject property that might be associated with the finding of a REC in connection with the subject property. Mr. Mendez was not aware of any such reduction in value.

3.6 Owner, Property Manager, and Occupant Information

The Successor Agency to the Redevelopment Agency of the City of Fresno is the owner of the subject property. The City of Fresno operates the parking facility that occupies the subject property. URS attempted to contact the City by phone at 621-PARK (7275) to inquire if activities are conducted on the subject property that represent a potential recognized environmental concern; however was unable to locate any personnel that were qualified to answer questions regarding such activities.

3.7 Reason for Performing this Phase I ESA

The Agency wants an assessment of recognized environmental concerns (RECs); historical recognized environmental conditions (HRECs) and items of concerns (IOCs) that may be present on the subject property.

4.0 **RECORDS REVIEW**

URS contracted with EDR to conduct a review of applicable regulatory agency lists of known and potential hazardous waste sites, properties or facilities currently under investigation for potential environmental violations, and those sites storing or using hazardous materials. URS utilized the ASTM Standard with respect to list search radii for Phase I ESAs (ASTM E 1527-05). Documents and lists were reviewed to identify properties or facilities located within the site vicinity that may have the potential to adversely impact environmental conditions at the Site. The complete list of reviewed databases is provided in the EDR report, included in Appendix C, and is summarized in the following table.

4.1 Standard Environmental Records Sources

The following table presents the EDR database report results for the standard environmental records.

Agency Database	Survey Distance	Number of Sites Identified
Comprehensive Environmental Response, Compensation, and Liability Information System (CERCLIS)	0.5 miles	3
CERCLIS No Further Remedial Action Plan (CERCLIS NFRAP)	0.5 miles	2
U.S. EPA RCRA Registered Treatment Storage and Disposal (RCRA-TSDF)	0.5 miles	1
U.S. EPA RCRA Registered Small Quantity Generators of Hazardous Waste (RCRA-SQG)	0.25 miles	3
State Site Mitigation and Brownfields Reuse Program (ENVIROSTOR) database	1.0 miles	7
State Leaking Underground Storage Tank (LUST) List	1.0 miles	36
State Spills, Leaks, Investigation & Cleanup Cost Recovery Listing (SLIC)	0.5 miles	3
State Underground Storage Tanks (UST) Lists	0.25 miles	1
Voluntary Cleanup Sites	0.5 miles	1
State Listing of Recycling Facilities (SWRCY).	0.5 miles	1
HIST Cal-Sites	1.0 miles	1
State Facility Inventory Database (CA FID UST) of historic active and inactive UST locations	0.25 miles	15
State Hazardous Substance Storage Container Database (HIST UST) of historic UST sites	0.25 miles	12
Statewide Environmental Evaluation and Planning System (SWEEPS UST)	0.25 miles	18
U.S. EPA RCRA Non Generators	0.25 miles	1
Hazardous Substance Cleanup Bond Act (CA BOND EXP. PLAN)	1.0 miles	1
State Historical Hazardous Waste and Substances Sites (HIST CORTESE)	0.5 miles	21
CUPA Listings	0.25 miles	45
Proposition 65 Records (Notify 65)	1.0 miles	1
Permitted Hazardous Waste Facilities Database (HWP)	1.0 miles	2
EDR Proprietary Manufactured Gas Plants (MGP)	1.0 miles	1
EDR Exclusive Historic Gas Stations (US Hist Auto Stat)	0.25 miles	85
EDR Exclusive Historic Dry Cleaners (US Hist Cleaners)	0.25 miles	17

One site was identified with an address associated with the subject property parcel. This site was identified in the EDR US Historic Cleaners database:

• New York Hatters – Hat Cleaners and Blockers, 1937 Inyo Street

No mapped sites were found in EDR's search of available ("reasonably ascertainable ") government records either on the subject property or adjacent to the subject property for the following key databases:

- National Priority List
- Federal RCRA CORRACTS Facilities List
- RCRA Large Quantity Generators of Hazardous Waste (RCRA-LQG)
- Federal Institutional Controls/Engineering Controls Databases
- Federal ERNS List
- State and Tribal Equivalent NPL (RESPONSE)
- State and tribal landfill and/or solid waste disposal site lists (SWF/LF)
- Toxic Pits Cleanup Act Sites
- DRYCLEANERS Cleaner Facilities
- CDL Clandestine Drug Labs
- US HIST CDL National Clandestine Laboratory Register
- HMIRS Hazardous Materials Information Reporting System
- CHMIRS California Hazardous Material Incident Report System
- LDS Land Disposal Sites Listing
- Cortese Hazardous Waste & Substances Sites List
- SPILLS 90 data from FirstSearch
- HAZNET Facility and Manifest Data

Based on groundwater monitoring data from a nearby site, regional groundwater is expected to flow to the northeast (see Section 4.3). Therefore, sites southwest of the subject property are considered to be up-gradient with respect to groundwater flow direction.

The following sites, including those in the Orphan Summary, were identified within the ASTM-specified search distance for each of the public databases reviewed:

LUST Listing

A review of the LUST list, as provided by EDR has revealed that there are 36 LUST sites within approximately 0.5 miles of the subject property. Thirty two of the LUST sites are closed sites and therefore are not expected to have a significant negative environmental impact on the subject property. One open LUST site, Archives Record Storage, 742 Fulton Street, is 0.08 miles cross-gradient and under Site Assessment. One of the open LUST sites are under remediation, Greyhound Lines, Inc. is over 0.22 mile cross-gradient of the subject property. One open LUST site, Former Ice House, 702 P Street, is 0.49 miles down-gradient and under Site Assessment. Based on distance from the subject property, status of remediation of the sites, and a review of the status of these four sites on the State's GeoTracker database, none of the State LUST cases is considered a REC for the subject property.

CERCLIS

A review of the CERCLIS list, as provided by EDR, has revealed that there are 3 CERCLIS sites within approximately 0.5 miles of the subject property. The three sites listed appear to be one unique location. The PG&E Gas Plant - Fresno site is located 0.405 miles west (cross-gradient) from the subject property with no violations reported. Based on this information, this site is not expected to have a significant negative environmental impact on the subject property, and therefore is not a REC for the subject property.

RCRA Small Quantity Generators of Hazardous Waste (RCRA-SQG)

A review of the RCRA-SQG list, as provided by EDR, has revealed that there are 3 RCRA-SQG sites within approximately 0.25 miles of the subject property. No violations are reported for these sites. Therefore, these listings are not expected to have a significant negative environmental impact on the subject property, and are not considered RECs for the subject property.

SLIC Listing

A review of the SLIC list, as provided by EDR, has revealed that there are 3 SLIC sites within approximately 0.5 miles of the subject property. None of the three sites are expected to have a significant negative environmental impact on the subject property due to inactive status, closed investigation status, distance, and/or groundwater flow direction, and are not considered RECs for the subject property.

State UST Lists (CA FID UST, UST, HIST UST, SWEEPS UST)

A review of the CA FID UST, UST, HIST UST, SWEEPS UST and SWEEPS UST lists, as provided by EDR, has revealed that there are 35 unique UST sites within approximately 0.25 miles of the target property. Those sites with reported leaks are listed in the LUST or SLIC databases and were discussed above. The remaining sites are not listed in other databases indicating a release, spill, or other violation and therefore they are not expected to have a significant negative environmental impact on the subject property and are not considered RECs for the subject property.

ENVIROSTOR database

A review of the ENVIROSTOR list, as provided by EDR, has revealed that there are 7 ENVIROSTOR sites within approximately 1 mile of the subject property. Six of the seven sites are down or cross-gradient to the subject property and over 0.37 mile away. One site, Valley metal Finishing, 733 G Street is located 0.273 mile up-gradient. None of the seven sites on the ENVIROSTOR list are considered RECs for the subject property due to NFA status, closed investigation status, distance, and/or being located cross- or down-gradient relative to the subject property.

State Historical CORTESE List (HIST Cortese)

A review of the HIST CORTESE list, as provided by EDR, has revealed that there are 21 HIST CORTESE sites within approximately 0.5 miles of the target property. Eighteen of the sites are closed LUST cases. Closed sites are not expected to have a significant negative environmental impact on the subject property and therefore these sites are not considered RECs. The 3 remaining sites, are discussed in the LUST database section above, and are not expected to have a significant negative environmental impact on the subject property due to distance or their location cross- or down-gradient relative to the subject property and therefore are not considered RECs for the subject property.

Other Databases

Additional databases with sites listed in the proximity of the subject property include:

- Voluntary Cleanup Sites (VCP) PG&E Manufactured Gas Plant at 1131 G Street is not a REC and is discussed in the CERCLIS section;
- State Listing of Recycling Facilities (SWRCY) Williams Restaurant at 1435 Fresno Street is listed and is not considered an REC due to distance (0.497 miles) and lack of violations;

- Historical California potential hazardous substance sites (HIST Cal-Sites) PG&E Manufactured Gas Plant/Substation at 1131 G Street is not a REC and is discussed in the CERCLIS section above;
- Notify 65 Ace Service, Inc. at Broadway and Ventura Street is located 0.189 miles from the subject property and cross-gradient. Based on the distance and cross-gradient position of the site relative to the subject property, it is not considered a REC for the subject property;
- Permitted Hazardous Waste Facilities (HWP) Databases VOPAK USA Incorporated (formerly Van Waters and Rogers) is located at 1152 G Street and is under remediation for tetrachloroethene (PCE) contamination to soil and groundwater. The site is located 0.401 miles cross-gradient in relation to the subject property. Based on this information, this listing is not expected to have a significant negative environmental impact on the subject property, and is not considered a REC for the subject property. Source One Healthcare, 223 Broadway, is located 0.559 mile cross-gradient in relation to the subject property. Based on this information, this listing is not expected to have a significant negative environmental impact property. Based on this information, this listing is not expected to have a significant negative environmental impact on the subject property, and is not considered a REC for the subject property. Based on this information, this listing is not expected to have a significant negative environmental impact on the subject property, and is not considered a REC for the subject property.
- EDR US Historical Cleaners A review of the EDR US Historical Cleaners list, as provided by EDR, has revealed that there are 17 US Historical Cleaners sites within approximately 0.25 miles of the subject property. One site was identified with an address associated with the subject property parcel, New York Hatters Hat Cleaners and Blockers, 1937 Inyo Street. One of the seventeen sites was located adjacent to the subject property, J.G. Vartanian Cleaners, 818 Fulton Street. The remaining fifteen sites are located down- or cross-gradient to the subject property and therefore are not expected to have a significant negative environmental impact on the subject property, and are not considered RECs for the subject property;
- Hazardous Substance Cleanup Bond Act (CA BOND EXP PLAN) The Fresno County Employee's Credit Union site at 2211 Merced Street is a closed LUST site and is located 0.469 miles down-gradient and therefore is not considered a REC for the subject property;
- Manufactured Gas Plants PG&E Manufactured Gas Plant at 1131 G Street is not a REC and is discussed in the CERCLIS section above.

Orphan List

A review of the Orphan List did not identify any contaminated sites recognized as near the subject property.

4.2 Historical Use Information on Subject property and Adjoining Properties

URS requested EDR to search four different types of historical records for the subject property and surrounding properties:

- Historical Aerial Photographs
- Historical Topographic Maps
- Sanborn Fire Insurance Maps
- City Directories

The results of these record searches for the subject property and the surrounding area are summarized below.

Historical Aerial Photographs

URS examined historic aerial photographs of the 829 Fulton St. (Fulton Mall) obtained from EDR for the years 1946, 1957, 1965, 1972, 1984, 1987, 1998, 2005, 2006, 2009, 2010, and 2012. A description of these aerial photographs is presented in Table 1. No RECs were identified through this review. A copy of the Historical Aerial Photographs is provided in Appendix D.

	Table 1 – Summary of Aerial Photograph Review for 829 Fulton St. (Fulton Mall)		
Year of Photo	Finding		
1946	The image is grainy and details are difficult to discern. The subject property is developed as part of downtown Fresno.		
1957	The subject property is developed with large structure on the northwest end and a smaller structure and parking area on the southeast end. The parcel is bounded by Fulton Street and commercial development to the northeast; commercial and retail structures to the northwest; an alley and commercial structures to the southwest; Inyo Street and commercial development (a bus depot) to the southeast.		
1965	The subject property is developed with large structure on the northwest end and a smaller structure and parking area on the southeast end. The parcel is bounded by the Fulton Mall and commercial development to the northeast; commercial and retail structures to the northwest; an alley and large paved parking lot to the southwest; Inyo Street and commercial development to the southeast.		
1972	The image is grainy and details are difficult to discern. The property appears to be a paved parking lot. Broadway has been realigned and the parcel west of the subject property appears vacant.		
1984, 1987, 1998	No changes are apparent to the subject property. A portion of the parcel west of the subject property is now a paved parking lot.		
2005, 2006, 2009, 2010, 2012	Chukchansi Park now appears west of the subject property. The subject property and vicinity appear developed similar to their current appearance.		

Historical Topographic Maps

URS reviewed historic topographic maps provided by EDR for the subject property and surrounding areas and dated 1942, 1946, 1963, 1972, and 1981. A description of these maps is presented in Table 2. No RECs were identified through this review. A copy of the Historical Topographic Maps is provided in Appendix E.

	Table 2 – Summary of Topographic Map Photograph Review			
Year of Map	Finding			
1942	The subject property and surrounding areas are shown as part of a downtown area; due to the scale of the map, site specific details are difficult to discern. The San Joaquin River appears to the northwest of the subject property.			
1946 1963 1972 1981	The subject property and surrounding areas are shown as part of a downtown area; due to the scale of the map, site specific details are difficult to discern. The San Joaquin River appears to the northwest of the subject property. The Courthouse is clearly landmarked near the subject property.			

Sanborn Fire Insurance Maps

URS also contacted EDR to obtain Sanborn fire insurance maps for the subject property and surrounding area and dated 1885, 1888, 1898, 1906, 1918, 1948, 1950, and 1970. A description of

these maps is presented in Table 4. No RECs were identified through this review. A copy of the Sanborn Fire Insurance Map search results is provided in Appendix F.

	Table 3 – Summary of Sanborn Map Photograph Review for 829 Fulton St. (Fulton Mall)		
Year of Map	Finding		
1885	The subject property is vacant. There is sparse residential development in the vicinity.		
1888	The subject property is vacant except for a single-story residential dwelling and storage shed near the corner of Inyo Street and J Street facing 16 J Street. The general vicinity is developed with low-density residential development.		
1898	The subject property is primarily vacant except for a two-story boarding house and a small stable on the corner of Inyo Street and J Street (Arlington House) facing 853 J Street. Some commercial development has started west and northwest of the subject property. Residential development has become denser.		
1906	The subject property is primarily vacant except for a two-story boarding house and a small stable on the corner of Inyo Street and J Street (now 803 J Street). There is residential development east and southeast; commercial development north, southwest and west.		
1918	The subject property is developed as in the 1906 map. Residential development in the vicinity is beginning to give way to commercial development.		
1948	The subject property is developed with retail stores on the northwest end facing Fulton Street (formerly J Street) and a smaller retail structure with a restaurant and store facing Fulton Street. A second restaurant and smaller shops are facing Inyo Street. A parking area is on the southeast end. The parcel is bounded by Fulton Street and commercial development to the northeast; commercial and retail structures to the northwest; an alley and commercial structures to the southwest; Inyo Street and commercial development (a bus depot) to the southeast.		
1950	The subject property is developed as in the 1948 map.		
1970	The subject property has been developed into a commercial parking lot similar to current conditions. There are an alley and a parking lot west and north west of the subject property; south is Inyo Street and commercial development; east is the Fulton Mall and commercial development (parking garage); north is commercial and retail development facing the Fulton Mall.		

City Directories

URS requested a City Directory Abstract from EDR for the subject property addresses. Note that after 1970 the addresses listed here were migrated to another area along Fulton Street not associated with the subject property. The following listings were identified for the subject property prior to 1970:

Fulton Street (Fulton Mall)

801 Fulton

- 1927 Fidelity Warehouse; Law Offices; A.S. Avakian, grocery; Pac Nat Ag Credit Corp.
- 1932 Accountants; A.S. Avakian, grocery
- 1937 Law Offices; Notary Public; Accountants
- 1942 K.M. Hampartzoomian, barber; Freeland and Giffen, Accountants
- 1947 A.P. Borba, liquors; K.M. Hampartzoomian, barber
- 1952 K.M. Hampartzoomian, barber; Vacant Suite
- 1958 Law Offices; Plaza Barber Shop
- 1962 Plaza Barber Shop; Vacant Suite
- 1965 Law Offices; Vacant Suite

803 Fulton

- 1927 Arlington Hotel; L.L. Barnett
- 1932 Arlington Hotel; Edward Barbour, dentist
- 1937 Arlington Hotel; V.M. Kagen, dentist

- 1942, 1947, 1952 Arlington Hotel
- 1958, 1962 Vacant

805 Fulton

- 1927 Roy Martin Restaurant
- 1932 Thomas martin Restaurant; Law Offices
- 1937 Adam Collins, locksmith; Aram Hagopian, cigars; Insurance Offices
- 1942 Aram Hagopian, cigars; Insurance Offices
- 1947 Aram Hagopian, cigars
- 1952 Antranic Vartanian, cigars
- 1958 Matin Giragosian, cigars; Erivan Club, card room
- 1962 Erivan Club, restaurant
- 1965, 1970 Vacant

807 Fulton

- 1927 Wilson Washing Machines, laundromat
- 1932 Kevork Mahakian, bar
- 1942 New Cairo Cafe
- 1947 A.F. Bier, restaurant
- 1952 Kenneth Chu, restaurant
- 1958, 1962, 1965 Mayling Restaurant

809 Fulton

- 1932 Satrak Papazian, cigars; California Vinyardists Association
- 1937 Insurance Offices; Satrak Papazian, restaurant
- 1942 Insurance Offices

811 Fulton

- 1937 Law Offices
- 1942 Insurance Offices
- 1958 Insurance Offices; Accountant Offices
- 1962 Accountant Offices

813 Fulton

1927, 1932, 1937, 1942, 1947, 1952, 1958, 1962 – Plaza Hotel (Hotel Plaza)

815 Fulton

1927 – Medical Offices; Dental Offices; P.J. Miller, leather goods; Professional Office Space 1932, 1937, 1947, 1952, 1958, 1962 – P.J. Miller, leather goods; Accounting Offices

817 Fulton

1927, 1932 – Vacant 1937, 1942 – Richard Markarian, wholesale liquor; Insurance Offices 1947, 1952 – Slocum Arms Company, sporting goods 1958 – Fresno Duplicating Service, printer 1962 – Vacant

819 Fulton

1927, 1932 – Vacant

- 1937 US Works Progress Administration
- 1947 H.A. Cameron Toys
- 1952 Vacant
- 1962 Fresno Equipment Sales, wholesale

821 Fulton

1932 – B.H. Arakelian, fruit grower 1947 – Medical Offices

823 Fulton

1927, 1932 – Singer Sewing Machine Company
1937 – Vacant
1942, 1947, 1952 – H.E. Verble, stationary and wholesale notions
1958 – Government Employees Mart, general merchandise; US Service Stores, discount
1962 – Tharpes, Inc.
1965 – Vacant

825 Fulton

1927 – Z.F. Cantrell Co., washers 1932 – H.K. Terzian, tailor 1965 – Vacant

827 Fulton

1927, 1937, 1942 – Culinary Workers Union 1952, 1958, 1962, 1965 – Vacant

Inyo Street

<u>1937 Inyo</u>

1927 – F.O. Stenberg, signs 1932, 1937 – Harry Manoogian, cabinet maker 1942 – Vacant 1947 – Sarkis Papazian, signs 1952 – Victor Kuljian, clothes cleaner 1958, 1962, 1965 – New York Hatter

<u>1941 Inyo</u>

1932, 1937 – Shuhie Watanabe, restaurant 1947, 1952 – Hrant Sagatelian, restaurant 1958 – Henry's Cafe 1962 – The Coffe Pot, restaurant 1965 – C&B Cafe

No new concerns beyond those discussed in Section 4.1 were identified in this City Directory search. A copy of the City Directory Abstract is provided in Appendix G.

4.3 **Physical Setting Sources**

Geology

The subject property is located in California's San Joaquin Valley. The San Joaquin Valley is approximately 400 miles long and averages 50 miles wide encompassing approximately 20,000 square miles. According to groundwater monitoring reports available through the State of California's GeoTracker system, the valley is a large asymmetric trough that is bounded by granitic, metamorphic, and marine sedimentary rocks of pre-tertiary age. The San Joaquin Valley is bounded by the granitic Sierra Nevada batholith to the east and the metamorphic Franciscan assemblage on the west. This trough has been filled with as much as 30,000 feet of sediment in the San Joaquin Valley portion to the south, and as much as 60,000 feet of sediment in the Sacramento Valley

portion to the north. The age of the sediments range from Jurassic to Holocene and include both marine and lacustrine deposits (Matthews, 1965).

The subject Site lies within the low alluvial plains and fans of the San Joaquin Valley, between the Coastal Range and the Sierra Nevada Mountains. The alluvial plains and fans extend across the San Joaquin Valley from the Sierra Nevada Mountain front to the east side of the Coastal Range where they blend with the alluvium derived from the Coastal Range marine sediments.

<u>Soils</u>

The soils in the Fresno area primarily belong to the Great Valley Sequence. These soils are a variety of marine and lacustrine deposits ranging in age from Late Jurassic to Cretaceous. The oldest soils are Pleistocene lacustrine deposits with low permeability. The youngest soils include Quaternary stream channel deposits and alluvial deposits formed from the erosion of the granitic batholith to the east (Matthews, 1965). These deposits lie on undulating low terraces with slopes of 0 to 9 percent (Straham, 1914). The upper four feet is composed of a red loam duripan. These soils have a significantly low permeability. Most water-bearing materials are Late Tertiary and Quaternary in age.

According to the US Department of Agriculture Soil Conservation Service National Cooperative Soil Survey, the dominant soil composition in the general area of the subject property is Delhi loamy sand, characterized by high infiltration rates with deep, well and excessively well-drained sands and gravels.

Topography

The Site is located in Section 4, Township 14 South, Range 20 East. Topographic map coverage of the site is provided by the US Geological Survey, Fresno South, California, 7.5 minute quadrangle, 1:24000 series, dated 1963, photo-revised 1981. The elevation of the site is approximately 291 feet above sea level with an increase in topographic relief to the southeast. The closest body of water is the San Joaquin River, located approximately 7 miles due north of the subject property.

Hydrogeology/Hydrology

The study area is in an area commonly referred to as the San Joaquin groundwater basin and th Kings groundwater sub-basin. This area is bounded on the north by the San Joaquin River, on the south by the Kings River, on the west by the Fresno Slough, and on the east by the Friant-Kern Canal and consolidated rocks of the Sierra Nevada (Burton et al., 2011).

No site-specific groundwater data was available for the subject property; however information obtained from GeoTracker indicates that depth to groundwater for wells in the general vicinity of the subject property was approximately 110 feet below ground surface in January 2013 and groundwater flow direction has historically been to the north-east (RWQCB Letter, 2013). In the subject area as well as in the greater San Joaquin Valley in general, snow melt run off from the Sierra Nevada and percolating irrigation water have been the primary sources of groundwater recharge since the early 1900s. Approximately 85% of groundwater is used for the irrigation of farmland (Burton et al., 2011).

No standing water or indicator species of flora and fauna typically associated with wetlands were identified on the subject property during the site reconnaissance. The EDR report did not identify any wetlands within approximately 0.5 miles of the subject site. According to EDR, in 2003 and 2011 the Federal Emergency Management Agency (FEMA) reported that the subject property is located within a 500-year flood zone.

5.0 SITE RECONNAISSANCE

Mr. Thomas Pender of URS conducted a site reconnaissance at the subject property on May 20, 2013.

5.1 Methodology and Limiting Conditions

URS' methodology is provided in Section 1.2. The purpose of the site reconnaissance was to make visual observations that enable the development of conclusions relating to the likelihood of RECs in connections with the subject property. All accessible and unobstructed exterior areas of the subject property and all interior areas or representative interior areas were observed as part of this Phase I ESA. Additionally, URS staff conducting the exterior site reconnaissance traversed the periphery of the property and other areas with storage of materials or equipment.

No limitations such as physical obstructions or access restrictions were encountered during the site visit.

5.2 General Site Setting

The subject property is a commercial parking lot acquired by the RDA in the 1960s. Surrounding properties include retail and commercial buildings and services in a generally urban, downtown setting. The parking lot was empty at the time of URS' site reconnaissance aside from vehicles in parking stalls and activities routinely associated with a commercial parking facility. No activities being conducted onsite or on adjacent properties appeared to create environmental concerns associated with the subject property parking lot.

Photographs taken during the site reconnaissance are included in Appendix A.

5.3 Solid Waste

No solid waste facilities are located on or adjacent to the site.

5.4 Hazardous Materials Handling and Storage

No hazardous materials were observed during the site reconnaissance.

5.5 Aboveground Storage Tanks

No ASTs were observed on site during the site reconnaissance.

5.6 Underground Storage Tanks

At the time of URS' site visit, evidence of USTs (e.g., fill ports, piping, or vent pipes) was not observed on the subject property.

5.7 Potential PCB-Containing Exterior Electrical Transformers

URS observed electrical transformers at the southwest corner of the subject property owned by Pacific Gas and Electric (PG&E). The transformers appear to be in good condition, but the PCB content is unknown.

5.8 Other Potential PCB-Containing Interior or Exterior Equipment

At the time of the site visit, no other suspect PCB-containing items were observed on the subject property.

5.9 Suspect Asbestos-Containing Materials

An asbestos survey was not conducted as part of this Phase I ESA. There was no evidence of asbestos containing materials during the site visit.

5.10 Lead-Based Paint

A limited, visual survey for lead-based paint (LBP) was conducted as part of this Phase I ESA. There are no structures on the subject property; however, based on the apparent age of the adjacent buildings, built prior to 1960, URS observed the potential for LBP from the old Fulton Mall shops to the northeast of the site.

5.11 Air Quality and Odors

No strong, pungent, or noxious odors were noted during the site reconnaissance.

5.12 Stains

URS did not observe evidence of stained soil or stressed vegetation on the subject property during the site visit. The asphalt parking lot contained small amounts of normal oil staining associated with vehicles.

5.13 Radon

The subject site is located in Zone 2 on the California EPA Map of Radon Zones developed by the U.S. EPA and the U.S. Geological Survey. Buildings in Zone 2 have a predicted average indoor radon screening level between 2 and 4 picoCuries per liter (pCi/L). Frequent exposure to radon levels above 4 pCi/L is considered a potential health risk. The parking lot is not likely to become a reservoir for radon gas on the site.

5.14 Railroad Rights-of-Way

No railroad rights-of-way are located on or adjacent to the subject property.

5.15 Surface Water

As the site is a paved parking lot, no bodies of water are present or are anticipated to be present. Storm water runoff is to the south, but does not impact the facility. The closest body of water is the San Joaquin River, located approximately 7 miles due north of the subject property.

5.16 Potable Water Supply and Wells

Municipal water from the City of Fresno municipal supply is provided to the subject property and properties in the area.

URS did not observe evidence of dry wells, irrigation wells, injection wells, abandoned wells, or supply wells on the subject property during the site visit.

5.17 Wastewater and Sewer System

No wastewater is generated on the subject property due to lack of active onsite processes. Municipal sanitary sewer service is provided to the properties in the area.

5.18 Mold or Mold-like Substances

URS did not observe mold or mold-like substances at the time of the site visit.

6.0 INTERVIEWS

Mr. Frank Gegunde of URS conducted interviews via telephone with appropriate representatives of the subject property using the User Questionnaire per AAI standards as a guide. Information obtained through these interviews is presented below.

6.1 Interview with Owner Representative

Person interviewed: Mr. Enrique Mendez

Relationship to Subject Property: Project Coordinator, Successor Agency to the Redevelopment Agency of the City of Fresno who owns the subject property.

URS submitted a User Questionnaire per AAI standards to Mr. Enrique Mendez, representing the Owner, regarding specialized user knowledge of the subject property. Mr. Mendez stated that, to the best of his knowledge, there are no known environmental concerns associated with the subject property, and that there are no environmental liens or activity or use limitations associated with the subject property.

6.2 Interview with Key Site Manager

Person interviewed: Ace Parking Management (the telephone receptionist would not divulge her name on the telephone)

Relationship to Subject Property: Key Site Manager

Ace Parking Management, Inc. operates the parking facility that occupies the subject property. Ace Parking manages more than 450 locations throughout the southern and western United States. The regional office is located at 2125 Kern Street, suite #101, Fresno, CA 93721 (559-264-6422). According to the representative of ACE Parking contacted by telephone, no activities are conducted on the subject property that represents a potential recognized environmental concern.

6.3 Interviews with Occupants

There were no knowledgeable occupants of the subject property except the Ace Parking facility attendant who referred URS to the *Key Site Manager* noted above.

6.4 Interview with Local Government Officials

No interviews with government officials were conducted as part of this Phase I ESA.

6.5 Interviews with Others

No other interviews were conducted as part of this Phase I ESA.

7.0 FINDINGS

URS has performed a Phase I Environmental Site Assessment in conformance with the scope and limitations of ASTM Practice E 1527-05 of a single parcel comprising approximately 0.61-acres of land located in Fresno, Fresno County, California. The parcel is a parking lot located at 829 Fulton Street (Fulton Mall). The County Assessor's parcel number is 468-282-23T. Any exceptions to, or deletions from, this practice are described in Section 1.4 of this report. The findings are presented below.

Based on review of historical documents, the subject property appears to have been located in an area of downtown Fresno urban development dating back to 1885. The first developments occurred in the forms of private residences in about 1888. The subject property was occupied by single-family residences and boarding houses with stables through the early 1900s giving way to retail and commercial development during the mid-1900s. By the mid-1960s, all the structures had been removed and the site was developed as a paved parking facility similar to present-day configuration.

7.1 Data Gaps

ASTM E 1527-05 or AAI data gaps are summarized as follows:

- No previous owner/user was interviewed because no representative was identified;
- No reasonably accessible historical use information could be located prior to 1885.

7.2 Items of Concern

This assessment identified no items of concern in connection with the subject property, except for the following:

- One site was identified in the EDR database report with an address associated with the subject property parcel, New York Hatters Hat Cleaners and Blockers, 1937 Inyo Street. New York Hatters occupied the site from prior to 1952 until about 1965. A prior listing identified in the EDR City Directory Abstract, Victor Kuljian, clothes cleaner, occupied the location in about 1952.
- There are no structures on the subject property; however, based on the apparent age of the adjacent buildings, built prior to 1960, URS observed the potential for LBP from the old Fulton Mall shops to the northeast of the site.

7.3 Recognized Environmental Conditions

This assessment identified no RECs in connection with the subject property.

7.4 Historical RECs

This assessment identified no historical RECs in connection with the subject property.

7.5 De Minimis Conditions

Minor oil stains were observed in the parking area on asphalt and concrete surfaces.

8.0 **OPINION**

8.1 Data Gaps

The data gaps discovered during this Phase I ESA are discussed above in Section 7.1. No previous owner/user was interviewed and no standard historical source was readily available discussing site use prior to 1885, when the subject property appears to have been vacant land. Based on historical site use of the subject property, it is URS' opinion that these data gaps are not significant enough to warrant further investigation.

8.2 Items of Concern

For the following reasons it is URS' opinion that there is a low likelihood that significant environmental liability exists regulated to the New York Hatters – Hat Cleaners and Blockers, or Victor Kuljian, clothes cleaner, on the subject property parcel and no further investigations appear warranted:

- While the presence of these historical activities may imply the use of hazardous materials, they do not constitute a REC.
- The site has been redeveloped as a fully-paved parking facility for over 50 years.
- No evidence of soil or groundwater contamination issues was identified during interviews with site contacts or during agency database reviews.

Additionally, for the following reasons it is URS' opinion that there is a low likelihood that significant environmental liability exists regulated to the presence of lead-based paint on the subject property parcel as a result of sloughing from neighboring site structure and no further investigations appear warranted:

• The site has been redeveloped as a fully-paved parking facility for over 50 years. Although possible, it is unlikely that sufficient lead-based paint to cause a significant impact to subsurface soils has infiltrated the asphalt surface at the site.

8.3 Recognized Environmental Conditions

This assessment identified no RECs in connection with the subject property.

8.4 Historical RECs

This assessment identified no historical RECs in connection with the subject property.

8.5 De Minimis Conditions

Pavement oil stains represent a *de minimis* condition that does not present a threat to human health or the environment and generally would not be subject to an enforcement action if brought to the attention of regulatory agencies.

9.0 CONCLUSIONS

URS has performed a Phase I Environmental Site Assessment in conformance with the scope and limitations of ASTM Practice E 1527-05 of a single parcel comprising approximately 0.61-acres of land located in Fresno, Fresno County, California. The parcel is a parking lot located at 829 Fulton Street (Fulton Mall). The County Assessor's parcel number is 468-282-23T. Any exceptions to, or deletions from, this practice are described in Section 1.4 of this report. Any exceptions to, or deletions from, this practice are described in Section 1.4 of this report.

This assessment has revealed no evidence of recognized environmental conditions or historical recognized environmental conditions in connection with the subject property and no further investigations appear warranted

This assessment has revealed evidence of two items of concern in connection with the subject property. This observation is described in Section 7.0.

This Phase I ESA was accomplished by, and limited to, a reconnaissance of the site, a drive-by survey of the site vicinity, and review of agency databases and other records regarding past and current land use for indications of the manufacture, generation, use, storage and/or disposal of hazardous substances at the site.

The services provided by URS were performed under a written contract with the Agency, and authorized by the Agency's Notice to Proceed dated February 27, 2013. Authorization to proceed with this Phase I ESA was received by email on April 17, 2013 from Mr. Enrique Mendez, representing the Agency.

10.0 DEVIATIONS

No deviations from the scope of services occurred during the performance of this Phase I ESA.

11.0 ADDITIONAL SERVICES

No additional services were included in URS' contract with RDA.

12.0 REFERENCES

- American Society of Testing and Materials (ASTM) *Standard Practice for Environmental Site Assessments* (Standard E 1527-05).
- Burton, C.C., Belitz, K., Groundwater Quality in Southeast San Joaquin Valley, California. United States Geological Survey (USGS) and California State Water Resources Control board. 2011.
- California Department of Water Resources (DWR) State Groundwater Level Data, Water Data Library: <u>http://www.sjd.water.ca.gov/groundwater/leveldata/index.cfm</u>
- Environmental Data Resources, Inc. (EDR), The EDR Radius Map Report, Inquiry Number: 3603526.2s, May 10, 2013.
- Environmental Data Resources, Inc. (EDR), Certified Sanborn Map Report, Inquiry Number: 3603526.3, May 10, 2013.
- Environmental Data Resources, Inc. (EDR), The EDR Historical Topographic Map Report, Inquiry Number: 3603526.4, May 10, 2013.
- Environmental Data Resources, Inc. (EDR), The EDR Aerial Photo Decade Package, Inquiry Number: 3603526.5, May 15, 2013.
- Environmental Data Resources, Inc. (EDR), The EDR City Directory Abstract, Inquiry Number: 3603526.6, May 10, 2013.
- Environmental Data Resources, Inc. (EDR), The EDR Environmental Lien and AUL Search Report, Inquiry Number: 3603526.7S, May 23, 2013.
- Environmental Data Resources, Inc. (EDR), The EDR Property Tax Map Report, Inquiry Number: 3603526.8, May 10, 2013.
- Fresno County Geographic Information Systems, Parcel Assessor Public Inquiry; Information accessed June 4, 2013.
- Matthews, R.A., Burnett, J.L., Geologic Map of California-Fresno Sheet. 1965.
- Nichols Consulting Engineers, Chtd., Annual Groundwater Monitoring Report, July-December 2005. March 16, 2006.
- Straham, A.T., Nelson, J.W., Holmes, L.C., Eckman, E.C., Soil Survey of Fresno Area, California. 1914.
- University of California Davis, California Soil Resource Lab website online at: <u>http://casoilresource.lawr.ucdavis.edu/drupal/node/27</u>
- USEPA Federal Register, Vol. 70, No. 210. 2005. Standards and Practices for All Appropriate Inquiries; Final Rule (40 CFR Part 312). November.
- USEPA California Map of Radon Zones <u>http://www.epa.gov/iaq/radon/zonemap.html</u>.
- United States Geological Survey (USGS) 7.5 Minute Topographic Map, Fresno South, California, 1987.

13.0 SIGNATURE(S) OF ENVIRONMENTAL PROFESSIONAL(S)

The conclusions presented in this report are professional opinions based solely upon URS' visual observations of the Site and the immediate Site vicinity, and upon URS' interpretations of the readily available historical information, conversations with personnel identified by the client to be knowledgeable about the Site, and other readily available information, as identified in this report. The conclusions are intended exclusively for the purpose stated herein, at the Site indicated, and for the project indicated.

This report is intended for the sole use of RDA. The scope of services performed during this investigation may not be appropriate for other users, and any use or re-use of this document or of the findings, conclusions, or recommendations presented herein is at the sole risk of said user.

This study was not intended to be an exhaustive investigation of any potential contamination that could exist at the subject property. Given that the scope of services for this investigation was limited, and given that no exploratory soils borings, soil, or groundwater sampling, or laboratory analyses were performed, currently unrecognized contamination may exist on the Site, and level of this potential contamination may vary across the Site.

A limited visual inspection of suspect asbestos-containing material was conducted. This inspection was not intended to substitute for an Asbestos Hazard Emergency Response Act-type survey, nor was it intended to determine the extent or limits of asbestos-containing materials that may be present. A limited visual inspection for damaged paint that has the potential to be lead-based paint was also performed; however, this visual inspection does not identify whether lead-based paint is present on the subject property.

This report is intended to be used in its entirety. No excerpts may be taken to be representative of the findings of this assessment.

Opinions and recommendations presented in this report apply to site conditions and features as they existed at the time of URS' site visit and those reasonably foreseeable. They cannot necessarily apply to conditions and features of which URS is unaware and has not had an opportunity to evaluate.

The environmental professionals listed below indicate the following by signing this document:


"I declare that, to the best of my professional knowledge and belief, I meet the definition of Environmental Professional as defined in §312.10 of 40 CFR 312."

"I have the specific qualifications based on education, training, and experience to assess a property of the nature, history, and setting of the subject property. I have developed and performed the all appropriate inquiries in conformance with the standards and practices set forth in 40 CFR Part 312."

This report was prepared by:

Thomas Pender Geologist

This report was reviewed by:



Frank L. Gegunde, PG, REA Senior Geologist

13.1 Statement of Quality Assurance

This project was conducted in accordance with URS' Quality Assurance/Quality Control (QA/QC) manual. The main QA/QC procedures (with a summary of their applicability to this project) are provided below:

- Central Files both hard copy and electronic central files are established and file plans created to ensure all documents are maintained in an orderly fashion.
- Program Management Plan (PMP) and Task Order Instructions A PMP that provides information related to the overall contract is prepared and provided to the program team. Once tasks are awarded under the contract, Task Order Instructions that provide deadlines, budgets, and scope of work are prepared by the Task Manager and then distributed to the team.
- Independent Technical Review (ITR) Each report is reviewed by an experienced, qualified staff member to ensure the contract requirements are met, the standards are followed, and the conclusions are sound.
- Periodic internal audits are performed to ensure all the QA/QC requirements are met for this contract.

14.0 QUALIFICATION(S) OF ENVIRONMENTAL PROFESSIONAL(S)

Utilizing the combined resources of more than 55,000 employees in a network of offices in more than 300 cities worldwide, URS serves a variety of public sector clients at the local, municipal, state, and federal level. We work closely with private sector clients in the oil, petrochemical, natural gas, chemical, forest products, mining, power, communications, and general manufacturing industries.

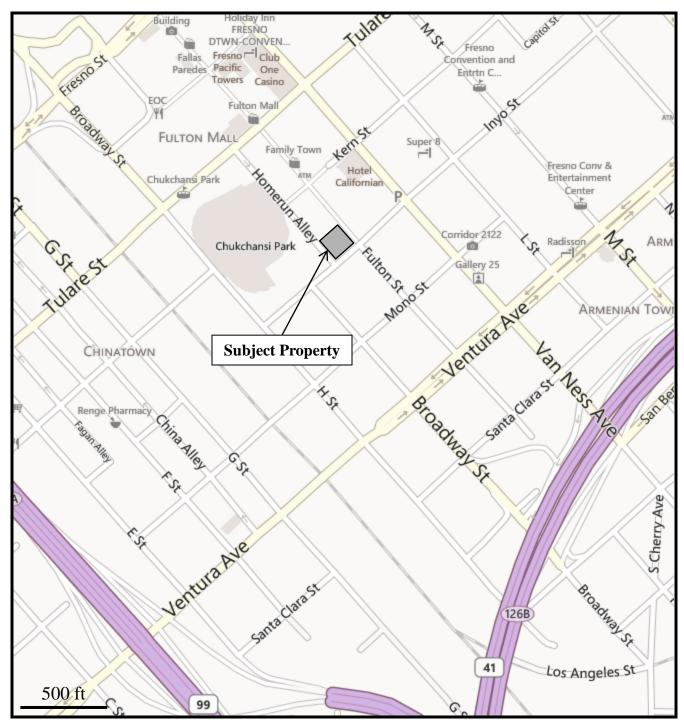
URS offers a variety of environmental site assessment services designed to provide our clients with the information they require to assess the risks associated with hazardous materials, including polychlorinated biphenyls (PCBs) and asbestos; regulatory requirements; soil and foundation conditions; seismic vulnerability; wetlands; and sensitive biological resources.

URS Corporation has more than 100 offices located in the United States including Alaska and Hawaii. URS has over 2,000 personnel in California including: air quality specialists, archeologists, architects, biologists (aquatic and wildlife), construction managers/inspectors, drafters, engineers (including chemical, civil, environmental, electrical, geotechnical, industrial, mechanical, sanitary, structural, and wastewater), estimators, geologists, hydrogeologists, hydrologists, industrial hygienists, interior designers, landscape architects, permitting specialists, planners, regulatory specialists, soil scientists, surveyors, and technical writers. This combination of staff and offices make it possible for URS to provide multidiscipline services in a cost-effective manner with personnel who are experienced in local conditions and are readily available.

URS staff members have successfully completed thousands of environmental site assessments in the United States including Alaska and Hawaii. We have worked for a wide variety of clients and have participated with their legal counsel in evaluating potential environmental liability and associated costs.

The resumes of the Environmental Professionals involved in this Phase I ESA are included in Appendix H.

FIGURES

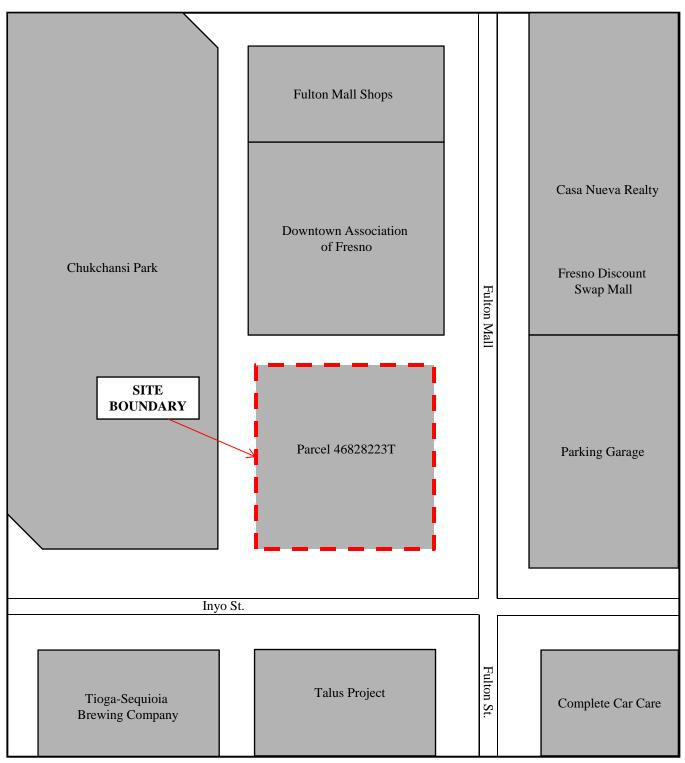


Bing Maps, Inc., June 2013

SITE LOCATION MAP

nvironmental Site Assessment
Parcel 46828223T
829 Fulton St. (Fulton Mall)
Fresno, California
[





Not to scale

SITE MAP




FIGURE 2

APPENDICES

APPENDIX A SITE PHOTOGRAPHS



2 Direction Photo Taken:

Looking southwest

Description:

The southeast end of the subject property parking lot looking along Inyo Street.





Photo No. 4 Direction Photo Taken:

Looking southeast

Description:

View of "Homerun Alley" on the southwest side of the subject property. Across the alley from the site is Chukchansi Park.





Successor Agency to the Redevelopment Agency of the City of Fresno

Phase I ESA – Parcel 468-282-23T 829 Fulton Street (Fulton Mall) Fresno, CA

PHOTOGRAPHIC LOG

URS Project No. 18715320.30000

Date: 5/21/13

5 Direction Photo

Photo No.

Taken:

Looking northeast

Description:

View across the subject property parcel. The structure in the rear of the frame is a multistory parking facility beyond the Fulton Mall.




Photo No. 6 Direction Photo Taken:

Looking northwest

Description:

View across the subject property parcel. The structure in the rear of the frame is the El Caballero clothing store and other retail businesses facing the Fulton Mall to the right. Chukchansi Park is partially visible in the upper left hand corner of the frame.



APPENDIX B EDR ENVIRONMENTAL LienSearchTM REPORT

46828223T Parking Lot 829 Fulton Street Fulton Mall Fresno, CA 93721

Inquiry Number: 3603526.7S May 23, 2013

The EDR Environmental LienSearch[™] Report



EDR[®] Environmental Data Resources Inc

440 Wheelers Farms Road Milford, CT 06461 800.352.0050 www.edrnet.com

EDR Environmental LienSearch™ Report

The EDR Environmental LienSearch Report provides results from a search of available current land title records for environmental cleanup liens and other activity and use limitations, such as engineering controls and institutional controls.

A network of professional, trained researchers, following established procedures, uses client supplied address information to:

- search for parcel information and/or legal description;
- search for ownership information;
- research official land title documents recorded at jurisdictional agencies such as recorders' offices, registries of deeds, county clerks' offices, etc.;
- access a copy of the deed;
- search for environmental encumbering instrument(s) associated with the deed;
- provide a copy of any environmental encumbrance(s) based upon a review of key words in the instrument(s) (title, parties involved, and description); and
- provide a copy of the deed or cite documents reviewed.

Thank you for your business. Please contact EDR at 1-800-352-0050 with any questions or comments.

Disclaimer - Copyright and Trademark Notice

This report was prepared for the use of Environmental Data Resources, Inc., and Discovery Research Solutions, LLC, exclusively. This report is neither a guarantee of title, a commitment to insure, or a policy of title insurance. **NO WARRANTY**, **EXPRESSED OR IMPLIED**, **IS MADE WHATSOEVER IN CONNECTION WTH THIS REPORT**. Environmental Data Resources, Inc. (EDR) and Discovery Research Solutions, LLC, specifically disclaim the making of any such warranties, including without limitation, merchantability or fitness for a particular use or purpose. The information contained in this report is retrieved as it is recorded from the various agencies that make it available. The total liability is limited to the fee paid for this report.

Copyright 2010 by Environmental Data Resources, Inc. All rights reserved. Reproduction in any media or format, in whole or in part, of any report or map of Environmental Data Resources, Inc., or its affiliates, is prohibited without prior written permission.

EDR and its logos are trademarks of Environmental Data Resources, Inc. or its affiliates. All other trademarks used herein are the property of their respective owners.

EDR Environmental LienSearch™ Report

TARGET PROPERTY INFORMATION

ADDRESS

46828223T Parking Lot 829 Fulton Street Fulton Mall Fresno, CA 93721

RESEARCH SOURCE

Source 1: Fresno County, California Assessor

Source 2: Fresno County, California Recorder

PROPERTY INFORMATION

Deed 1:

According to the Fresno County Assessor, the current owner of the subject property is the Redevelopment Agency of the City of Fresno. Records were searched at the Fresno County Recorder's Office back to 1973. No conveyance was found of record for the subject property.

Legal Description: All that certain piece or parcel of land being Lots 10, 11, 12, 13, 14, 15 and 16 in Block 74, situate and lying in the County of Fresno, State of California.

Legal Current Owner: Redevelopment Agency of the City of Fresno

Property Identifiers: 468-282-23T

ENVIRONMENTAL LIEN

Environmental Lien:	Found	Not Found
If found:		
1 st Party:		
2 nd Party:		

Dated: Recorded: Book: Page: Docket: Volume:

Instrument:

Comments:

Miscellaneous:

EDR Environmental LienSearch™ Report

OTHER ACTIVITY AND USE LIMITATIONS (AULs)

Other AL	JL's:	Found	Not Found	\boxtimes
If found:				
1 st Pa	arty:			
2 nd Pa	arty:			
Dated	d:			
Reco	rded:			
Book	:			
Page	:			
Dock	et:			
Volur	me:			
Instru	iment:			
Comr	ments:			
Misce	ellaneous:			

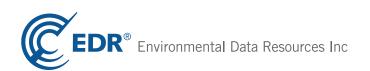
APPENDIX C EDR ENVIRONMENTAL DATABASE SEARCH

46828223T Parking Lot

829 Fulton Street Fulton Mall Fresno, CA 93721

Inquiry Number: 3603526.2s May 10, 2013

The EDR Radius Map[™] Report with GeoCheck®



440 Wheelers Farms Road Milford, CT 06461 Toll Free: 800.352.0050 www.edrnet.com

TABLE OF CONTENTS

SECTION

PAGE

Executive Summary	ES1
Overview Map	2
Detail Map	3
Map Findings Summary	4
Map Findings	8
Orphan Summary	209
Government Records Searched/Data Currency Tracking	GR-1

GEOCHECK ADDENDUM

Physical Setting Source Addendum	A-1
Physical Setting Source Summary	A-2
Physical Setting SSURGO Soil Map	A-5
Physical Setting Source Map	A-9
Physical Setting Source Map Findings	A-11
Physical Setting Source Records Searched	A-24

Thank you for your business. Please contact EDR at 1-800-352-0050 with any questions or comments.

Disclaimer - Copyright and Trademark Notice

This Report contains certain information obtained from a variety of public and other sources reasonably available to Environmental Data Resources, Inc. It cannot be concluded from this Report that coverage information for the target and surrounding properties does not exist from other sources. NO WARRANTY EXPRESSED OR IMPLIED, IS MADE WHATSOEVER IN CONNECTION WITH THIS REPORT. ENVIRONMENTAL DATA RESOURCES, INC. SPECIFICALLY DISCLAIMS THE MAKING OF ANY SUCH WARRANTIES, INCLUDING WITHOUT LIMITATION, MERCHANTABILITY OR FITNESS FOR A PARTICULAR USE OR PURPOSE. ALL RISK IS ASSUMED BY THE USER. IN NO EVENT SHALL ENVIRONMENTAL DATA RESOURCES, INC. BE LIABLE TO ANYONE, WHETHER ARISING OUT OF ERRORS OR OMISSIONS, NEGLIGENCE, ACCIDENT OR ANY OTHER CAUSE, FOR ANY LOSS OF DAMAGE, INCLUDING, WITHOUT LIMITATION, SPECIAL, INCIDENTAL, CONSEQUENTIAL, OR EXEMPLARY DAMAGES. ANY LIABILITY ON THE PART OF ENVIRONMENTAL DATA RESOURCES, INC. IS STRICTLY LIMITED TO A REFUND OF THE AMOUNT PAID FOR THIS REPORT. Purchaser accepts this Report "AS IS". Any analyses, estimates, ratings, environmental risk levels or risk codes provided in this Report are provided for illustrative purposes only, and are not intended to provide, nor should they be interpreted as providing any facts regarding, or prediction or forecast of, any environmental risk for any property. Only a Phase I Environmental Sit Assessment performed by an environmental professional can provide information regarding the environmental risk for any property. Additionally, the information provided in this Report is not to be construed as legal advice.

Copyright 2013 by Environmental Data Resources, Inc. All rights reserved. Reproduction in any media or format, in whole or in part, of any report or map of Environmental Data Resources, Inc., or its affiliates, is prohibited without prior written permission.

EDR and its logos (including Sanborn and Sanborn Map) are trademarks of Environmental Data Resources, Inc. or its affiliates. All other trademarks used herein are the property of their respective owners.

A search of available environmental records was conducted by Environmental Data Resources, Inc (EDR). The report was designed to assist parties seeking to meet the search requirements of EPA's Standards and Practices for All Appropriate Inquiries (40 CFR Part 312), the ASTM Standard Practice for Environmental Site Assessments (E 1527-05) or custom requirements developed for the evaluation of environmental risk associated with a parcel of real estate.

TARGET PROPERTY INFORMATION

ADDRESS

829 FULTON STREET FULTON MALL FRESNO, CA 93721

COORDINATES

Latitude (North):	36.7320000 - 36° 43' 55.20''
Longitude (West):	119.7886000 - 119° 47' 18.96"
Universal Tranverse Mercator:	Zone 11
UTM X (Meters):	250979.0
UTM Y (Meters):	4068566.5
Elevation:	291 ft. above sea level

USGS TOPOGRAPHIC MAP ASSOCIATED WITH TARGET PROPERTY

Target Property Map:	36119-F7 FRESNO SOUTH, CA
Most Recent Revision:	1981

AERIAL PHOTOGRAPHY IN THIS REPORT

Photo Year:	2012
Source:	USDA

TARGET PROPERTY SEARCH RESULTS

The target property was not listed in any of the databases searched by EDR.

DATABASES WITH NO MAPPED SITES

No mapped sites were found in EDR's search of available ("reasonably ascertainable ") government records either on the target property or within the search radius around the target property for the following databases:

STANDARD ENVIRONMENTAL RECORDS

Federal NPL site list

NPL..... National Priority List

Proposed NPL_____ Proposed National Priority List Sites NPL LIENS_____ Federal Superfund Liens

Federal Delisted NPL site list

Delisted NPL_____ National Priority List Deletions

Federal CERCLIS list

FEDERAL FACILITY...... Federal Facility Site Information listing

Federal RCRA CORRACTS facilities list

CORRACTS..... Corrective Action Report

Federal RCRA generators list

RCRA-LQG	RCRA - Large Quanti	ty Generators
RCRA-CESQG	RCRA - Conditionally	Exempt Small Quantity Generator

Federal institutional controls / engineering controls registries

US ENG CONTROLS	. Engineering Controls Sites List
	Sites with Institutional Controls
LUCIS	Land Use Control Information System

Federal ERNS list

ERNS..... Emergency Response Notification System

State- and tribal - equivalent NPL

RESPONSE...... State Response Sites

State and tribal landfill and/or solid waste disposal site lists

SWF/LF..... Solid Waste Information System

State and tribal leaking storage tank lists

INDIAN LUST..... Leaking Underground Storage Tanks on Indian Land

State and tribal registered storage tank lists

AST_____Aboveground Petroleum Storage Tank Facilities INDIAN UST_____Underground Storage Tanks on Indian Land FEMA UST_____Underground Storage Tank Listing

State and tribal voluntary cleanup sites

INDIAN VCP...... Voluntary Cleanup Priority Listing

ADDITIONAL ENVIRONMENTAL RECORDS

Local Brownfield lists

US BROWNFIELDS..... A Listing of Brownfields Sites

Local Lists of Landfill / Solid Waste Disposal Sites

ODI	Open Dump Inventory
DEBRIS REGION 9	Torres Martinez Reservation Illegal Dump Site Locations
WMUDS/SWAT	Waste Management Unit Database
HAULERS	Registered Waste Tire Haulers Listing
	. Report on the Status of Open Dumps on Indian Lands

Local Lists of Hazardous waste / Contaminated Sites

US CDL	Clandestine Drug Labs
SCH	School Property Evaluation Program
Toxic Pits	Toxic Pits Cleanup Act Sites
CDL	Clandestine Drug Labs
US HIST CDL	National Clandestine Laboratory Register

Local Land Records

LIENS 2	CERCLA Lien Information
LIENS	Environmental Liens Listing
DEED	Deed Restriction Listing

Records of Emergency Release Reports

HMIRS	Hazardous Materials Information Reporting System
	California Hazardous Material Incident Report System
LDS	Land Disposal Sites Listing
MCS	Military Cleanup Sites Listing
	SPILLS 90 data from FirstSearch

Other Ascertainable Records

RCRA NonGen / NLR	RCRA - Non Generators
DOT OPS	Incident and Accident Data
DOD	Department of Defense Sites
FUDS	Formerly Used Defense Sites
	Superfund (CERCLA) Consent Decrees
ROD	Records Of Decision
UMTRA	Uranium Mill Tailings Sites
US MINES	Mines Master Index File
TRIS	_ Toxic Chemical Release Inventory System
TSCA	Toxic Substances Control Act
FTTS	- FIFRA/ TSCA Tracking System - FIFRA (Federal Insecticide, Fungicide, & Rodenticide
	Act)/TSCA (Toxic Substances Control Act)
HIST FTTS	- FIFRA/TSCA Tracking System Administrative Case Listing
	Section 7 Tracking Systems
	Integrated Compliance Information System
PADS	PCB Activity Database System
MLTS	. Material Licensing Tracking System
RADINFO	Radiation Information Database
	. Facility Index System/Facility Registry System
RAATS	RCRA Administrative Action Tracking System
RMP	Risk Management Plans
UIC	UIC Listing

SURROUNDING SITES: SEARCH RESULTS

Surrounding sites were identified in the following databases.

Elevations have been determined from the USGS Digital Elevation Model and should be evaluated on a relative (not an absolute) basis. Relative elevation information between sites of close proximity should be field verified. Sites with an elevation equal to or higher than the target property have been differentiated below from sites with an elevation lower than the target property. Page numbers and map identification numbers refer to the EDR Radius Map report where detailed data on individual sites can be reviewed.

Sites listed in **bold italics** are in multiple databases.

Unmappable (orphan) sites are not considered in the foregoing analysis.

STANDARD ENVIRONMENTAL RECORDS

Federal CERCLIS list

CERCLIS: The Comprehensive Environmental Response, Compensation and Liability Information System contains data on potentially hazardous waste sites that have been reported to the USEPA by states, municipalities, private companies and private persons, pursuant to Section 103 of the Comprehensive Environmental Response, Compensation and Liability Act (CERCLA). CERCLIS contains sites which are either proposed to or on the National Priorities List (NPL) and sites which are in the screening and assessment phase for possible inclusion on the NPL.

A review of the CERCLIS list, as provided by EDR, and dated 02/04/2013 has revealed that there are 3 CERCLIS sites within approximately 0.5 miles of the target property.

Lower Elevation	Address	Direction / Distance	Map ID	Page
PG&E GAS PLANT FRESNO 325 3	NW COR N THORNE AVE&	, ,	AR206	176
PG&E GAS PLANT FRESNO 325 3A	F/MARIPOSA BET F G FRE		AR208	178

Lower Elevation	Address	Direction / Distance	Map ID	Page
PG & E FRESNO 2	FRESNO & TULARE STREET	W 1/4 - 1/2 (0.405 mi.)	AR209	180

Federal CERCLIS NFRAP site List

CERC-NFRAP: Archived sites are sites that have been removed and archived from the inventory of CERCLIS sites. Archived status indicates that, to the best of EPA's knowledge, assessment at a site has been completed and that EPA has determined no further steps will be taken to list this site on the National Priorities List (NPL), unless information indicates this decision was not appropriate or other considerations require a recommendation for listing at a later time. This decision does not necessarily mean that there is no hazard associated with a given site; it only means that, based upon available information, the location is not judged to be a potential NPL site.

A review of the CERC-NFRAP list, as provided by EDR, and dated 02/05/2013 has revealed that there are 2 CERC-NFRAP sites within approximately 0.5 miles of the target property.

Equal/Higher Elevation	Address	Direction / Distance	Map ID	Page
WILSHIRE PAINT CO	701 & 712 FULTON ST	E 0 - 1/8 (0.039 mi.)	3	8
FRESNO COUNTY CREDIT UNION	2211 MERCED ST	NNW 1/4 - 1/2 (0.469 mi.)	AU217	196

Federal RCRA non-CORRACTS TSD facilities list

RCRA-TSDF: RCRAInfo is EPA's comprehensive information system, providing access to data supporting the Resource Conservation and Recovery Act (RCRA) of 1976 and the Hazardous and Solid Waste Amendments (HSWA) of 1984. The database includes selective information on sites which generate, transport, store, treat and/or dispose of hazardous waste as defined by the Resource Conservation and Recovery Act (RCRA). Transporters are individuals or entities that move hazardous waste from the generator offsite to a facility that can recycle, treat, store, or dispose of the waste. TSDFs treat, store, or dispose of the waste.

A review of the RCRA-TSDF list, as provided by EDR, and dated 02/12/2013 has revealed that there is 1 RCRA-TSDF site within approximately 0.5 miles of the target property.

Lower Elevation	Address	Direction / Distance	Map ID	Page
VOPAK USA INCORPORATED	1152 G STREET	W 1/4 - 1/2 (0.401 mi.)	AQ204	164

Federal RCRA generators list

RCRA-SQG: RCRAInfo is EPA's comprehensive information system, providing access to data supporting the Resource Conservation and Recovery Act (RCRA) of 1976 and the Hazardous and Solid Waste Amendments (HSWA) of 1984. The database includes selective information on sites which generate, transport, store, treat and/or dispose of hazardous waste as defined by the Resource Conservation and Recovery Act (RCRA). Small quantity generators (SQGs) generate between 100 kg and 1,000 kg of hazardous waste per month.

A review of the RCRA-SQG list, as provided by EDR, and dated 02/12/2013 has revealed that there are 3 RCRA-SQG sites within approximately 0.25 miles of the target property.

Equal/Higher Elevation	Address	Direction / Distance	Map ID	Page
WILSHIRE PAINT CO	712 FULTON ST	SE 0 - 1/8 (0.109 mi.)	D30	29

Equal/Higher Elevation	Address	Direction / Distance	Map ID	Page
DENSMORE ENGINE RE-NU & SUPPLY	665 FULTON ST	SE 1/8 - 1/4 (0.153 mi.)	L83	51
WHEEL CREATIONS PLUS	706 H ST	S 1/8 - 1/4 (0.169 mi.)	Q96	58

State- and tribal - equivalent CERCLIS

ENVIROSTOR: The Department of Toxic Substances Control's (DTSC's) Site Mitigation and Brownfields Reuse Program's (SMBRP's) EnviroStor database identifes sites that have known contamination or sites for which there may be reasons to investigate further. The database includes the following site types: Federal Superfund sites (National Priorities List (NPL)); State Response, including Military Facilities and State Superfund; Voluntary Cleanup; and School sites. EnviroStor provides similar information to the information that was available in CalSites, and provides additional site information, including, but not limited to, identification of formerly-contaminated properties that have been released for reuse, properties where environmental deed restrictions have been recorded to prevent inappropriate land uses, and risk characterization information that is used to assess potential impacts to public health and the environment at contaminated sites.

A review of the ENVIROSTOR list, as provided by EDR, and dated 03/13/2013 has revealed that there are 7 ENVIROSTOR sites within approximately 1 mile of the target property.

Equal/Higher Elevation	Address	Direction / Distance	Map ID	Page
VALLEY METAL FINISHING Status: Refer: Other Agency	733 G ST	SSW 1/4 - 1/2 (0.273 mi.)	181	122
FRESNO COUNTY EMPLOYEE CREDIT Status: Refer: RWQCB	2211 MERCED STREET	NNW 1/4 - 1/2 (0.469 mi.)	AU219	197
Lower Elevation	Address	Direction / Distance	Map ID	Page
PG&E MANUFACTURED GAS PLANT SQ Status: Inactive - Needs Evaluation	BLOCK OF F, G, FRESNO A	W 1/4 - 1/2 (0.375 mi.)	197	151
PG&E MANUF GAS PLANT (ABANDONE Status: Certified	1131 G ST	W 1/4 - 1/2 (0.377 mi.)	AO199	155
DUMITTRAS USED TIRE HAULER Status: * Inactive	1152 G ST	W 1/4 - 1/2 (0.401 mi.)	AQ205	173
ELDON DILL PLATING Status: Refer: Other Agency	1516 H ST	NW 1/2 - 1 (0.644 mi.)	224	205
CHET AND SONS Status: Refer: Other Agency	3767 SOUTH HIGHWAY 99	S 1/2 - 1 (0.899 mi.)	225	207

State and tribal leaking storage tank lists

LUST: The Leaking Underground Storage Tank Incident Reports contain an inventory of reported leaking underground storage tank incidents. The data come from the State Water Resources Control Board Leaking Underground Storage Tank Information System.

A review of the LUST list, as provided by EDR, and dated 03/18/2013 has revealed that there are 36

LUST sites within approximately 0.5 miles of the target property.

Equal/Higher Elevation	Address	Direction / Distance	Map ID	Page
ARCHIVES RECORD STORAGE Status: Open - Site Assessment	742 FULTON	ESE 0 - 1/8 (0.083 mi.)	B11	13
ARCHIVES RECORD STORAGE BROADWAY FURNITURE PARKING LOT Status: Completed - Case Closed	742 FULTON ST 755 BROADWAY	ESE 0 - 1/8 (0.083 mi.) S 0 - 1/8 (0.087 mi.)	B12 C13	16 17
BROADWAY FURNITURE PARKING LOT TUTELIAN & COMPANY Status: Completed - Case Closed	755 BROADWAY 812 VAN NESS AVE	S 0 - 1/8 (0.087 mi.) <i>ENE 0 - 1/8 (0.101 mi.)</i>	C15 E23	19 24
PARKING LOT Status: Completed - Case Closed	750 VAN NESS AVE	E 0 - 1/8 (0.123 mi.)	143	36
VAN NESS & INYO PARKING LOT PETERSON INVESTMENTS Status: Completed - Case Closed	750 VAN NESS AVE 850 L ST	E 0 - 1/8 (0.123 mi.) NE 1/8 - 1/4 (0.177 mi.)	144 U103	37 64
ACE TRANS-STATE TIRES Status: Completed - Case Closed	565 BROADWAY	SSE 1/4 - 1/2 (0.252 mi.)	AI178	118
ACE TRANS-STATE TIRES HARON MOTOR SALES, INC HARON MOTOR SALES Status: Completed - Case Closed	565 BROADWAY 2222 VENTURA ST 2222 VENTURA AVE	SSE 1/4 - 1/2 (0.252 mi.) <i>E 1/4 - 1/2 (0.290 mi.)</i> E 1/4 - 1/2 (0.290 mi.)	Al179 AK186 AK187	121 130 131
ABANDONED SERVICE STATION Status: Open - Site Assessment	655 G ST	SSW 1/4 - 1/2 (0.305 mi.)	188	132
TRINI'S BEACON TRINI'S BEACON Status: Completed - Case Closed	603 G ST 603 G ST	S 1/4 - 1/2 (0.332 mi.) S 1/4 - 1/2 (0.332 mi.)	AL189 AL190	136 136
FELIX AUTO MECHANIC Status: Completed - Case Closed	804 F ST	SW 1/4 - 1/2 (0.333 mi.)	AM191	140
FELIX AUTO MECHANIC S & J MINI MART Status: Completed - Case Closed	804 F ST 476 H ST	SW 1/4 - 1/2 (0.333 mi.) SSE 1/4 - 1/2 (0.349 mi.)	AM192 193	141 143
FRESNO CITY POLICE DEPT. FRESNO CITY POLICE DEPT Status: Completed - Case Closed	2323 MARIPOSA 2323 MARIPOSA MALL	N 1/4 - 1/2 (0.364 mi.) N 1/4 - 1/2 (0.364 mi.)	AN194 AN195	145 146
BLUES AUTO Status: Completed - Case Closed	620 F ST	SSW 1/4 - 1/2 (0.383 mi.)	200	159
FRESNO COUNTY JAIL COURTHOUSE MOTOR POOL Status: Completed - Case Closed	1155 M ST 1155 M ST	N 1/4 - 1/2 (0.397 mi.) N 1/4 - 1/2 (0.397 mi.)	AP201 AP203	161 162
KALASHIAN PACKING CO. Status: Completed - Case Closed	401 H ST	SSE 1/4 - 1/2 (0.412 mi.)	210	182
FIRE DEPT HEADQUARTERS FIRE DEPARTMENT HEADQUARTERS Status: Completed - Case Closed	450 M ST 450 M ST	ESE 1/4 - 1/2 (0.417 mi.) <i>ESE 1/4 - 1/2 (0.417 mi.)</i>	AS211 AS212	187 187
FRESNO CO EMPLOYEES CREDIT UN FRESNO COUNTY EMPLOYEE CREDIT Status: Completed - Case Closed	2211 MERCED ST 2211 MERCED STREET	NNW 1/4 - 1/2 (0.469 mi.) NNW 1/4 - 1/2 (0.469 mi.)	AU216 AU219	194 197
FORMER ICE HOUSE Status: Open - Site Assessment	702 P ST	ENE 1/4 - 1/2 (0.492 mi.)	221	200

Lower Elevation	Address	Direction / Distance	Map ID	Page
GREYHOUND LINES INC. Status: Open - Remediation	1033 BROADWAY	WNW 1/8 - 1/4 (0.227 mi.)	AE159	95
DEL MONTE FOODS PARKING LOT Status: Completed - Case Closed	1626 TULARE ST	W 1/4 - 1/2 (0.286 mi.)	AJ182	124
DEL MONTE Status: Completed - Case Closed	1625 TULARE ST	W 1/4 - 1/2 (0.287 mi.)	AJ183	125
YORKSHIRE DRIED FRUIT&NUTS INC JENSEN AND PILEGARD Status: Completed - Case Closed	1625 TULARE ST 1111 G ST	W 1/4 - 1/2 (0.287 mi.) W 1/4 - 1/2 (0.365 mi.)	AJ185 AO196	129 149
FRANKS EXXON KURATA'S AUTOMOTIVE SERVICES Status: Completed - Case Closed	1060 E ST 1 060 E ST	WSW 1/4 - 1/2 (0.459 mi.) WSW 1/4 - 1/2 (0.459 mi.)	AT213 AT215	192 193

SLIC: SLIC Region comes from the California Regional Water Quality Control Board.

A review of the SLIC list, as provided by EDR, and dated 03/18/2013 has revealed that there are 3 SLIC sites within approximately 0.5 miles of the target property.

Equal/Higher Elevation	Address	Direction / Distance	Map ID	Page
FMFCD - NURP Facility Status: Completed - Case Closed	2100 TULARE ST, ROWELL	N 1/8 - 1/4 (0.186 mi.)	107	68
Lower Elevation	Address	Direction / Distance	Map ID	Page
PG&E MANUF GAS PLANT (ABANDONE Facility Status: Completed - Case Closed	1131 G ST	W 1/4 - 1/2 (0.377 mi.)	AO199	155
DUMITTRAS USED TIRE HAULER Facility Status: Open - Assessment & Inter	1152 G ST rim Remedial Action	W 1/4 - 1/2 (0.401 mi.)	AQ205	173

State and tribal registered storage tank lists

UST: The Underground Storage Tank database contains registered USTs. USTs are regulated under Subtitle I of the Resource Conservation and Recovery Act (RCRA). The data come from the State Water Resources Control Board's Hazardous Substance Storage Container Database.

A review of the UST list, as provided by EDR, and dated 03/18/2013 has revealed that there is 1 UST site within approximately 0.25 miles of the target property.

Equal/Higher Elevation	Address	Direction / Distance	Map ID	Page
SNAPPY FOOD & LIQUOR	2111 VENTURA ST	ESE 1/8 - 1/4 (0.234 mi.)	AB164	102

State and tribal voluntary cleanup sites

VCP: Contains low threat level properties with either confirmed or unconfirmed releases and the project proponents have request that DTSC oversee investigation and/or cleanup activities and have agreed to provide coverage for DTSC's costs.

A review of the VCP list, as provided by EDR, and dated 03/13/2013 has revealed that there is 1 VCP site within approximately 0.5 miles of the target property.

Lower Elevation	Address	Direction / Distance	Map ID	Page
PG&E MANUF GAS PLANT (ABANDONE	1131 G ST	W 1/4 - 1/2 (0.377 mi.)	AO199	155

ADDITIONAL ENVIRONMENTAL RECORDS

Local Lists of Landfill / Solid Waste Disposal Sites

SWRCY: A listing of recycling facilities in California.

A review of the SWRCY list, as provided by EDR, and dated 03/18/2013 has revealed that there is 1 SWRCY site within approximately 0.5 miles of the target property.

Lower Elevation	Address	Direction / Distance	Map ID	Page
WILLIAMS RESTAURANT	1435 FRESNO ST	W 1/4 - 1/2 (0.497 mi.)	222	203

Local Lists of Hazardous waste / Contaminated Sites

HIST Cal-Sites: Formerly known as ASPIS, this database contains both known and potential hazardous substance sites. The source is the California Department of Toxic Substance Control. No longer updated by the state agency. It has been replaced by ENVIROSTOR.

A review of the HIST Cal-Sites list, as provided by EDR, and dated 08/08/2005 has revealed that there is 1 HIST Cal-Sites site within approximately 1 mile of the target property.

Lower Elevation	Address	Direction / Distance	Map ID	Page
PG&E G STREET SUBSTATION	1131 G STREET	W 1/4 - 1/2 (0.377 mi.)	AO198	153

Local Lists of Registered Storage Tanks

CA FID UST: The Facility Inventory Database contains active and inactive underground storage tank locations. The source is the State Water Resource Control Board.

A review of the CA FID UST list, as provided by EDR, and dated 10/31/1994 has revealed that there are 15 CA FID UST sites within approximately 0.25 miles of the target property.

Equal/Higher Elevation	Address	Direction / Distance	Map ID	Page
GOTTSCHALKS	760 FULTON MALL	ESE 0 - 1/8 (0.068 mi.)	B5	10
ARCHIVES RECORD STORAGE	742 FULTON ST	ESE 0 - 1/8 (0.083 mi.)	B12	16

Equal/Higher Elevation	Address	Direction / Distance	Map ID	Page
PEP BOYS #624	716 BROADWAY	SSE 0 - 1/8 (0.114 mi.)	G33	31
VAN NESS & INYO PARKING LOT	750 VAN NESS AVE	E 0 - 1/8 (0.123 mi.)	144	37
ADVANTAGE TIRE SERVICE	650 FULTON	SE 1/8 - 1/4 (0.165 mi.)	91	54
FRESNO OFFICE MACHINES	660 VAN NESS	ESE 1/8 - 1/4 (0.184 mi.)	V105	67
FORMER SHELL STATION	2210 KERN ST	NNE 1/8 - 1/4 (0.195 mi.)	W123	74
SECURITY BANK GARAGE	1060 FULTON MALL	NW 1/8 - 1/4 (0.211 mi.)	AA142	86
HAL'S TRUCK RENTAL	621 VAN NESS	ESE 1/8 - 1/4 (0.213 mi.)	AB147	89
STANDARD BRANDS PAINT-#8	2010 VENTURA	SE 1/8 - 1/4 (0.219 mi.)	AC150	91
SNAPPY'S FOOD & LIQUOR	2111 VENTURA	ESE 1/8 - 1/4 (0.234 mi.)	AB165	102
GOLDEN STATE PLAZA	2220 TULARE	N 1/8 - 1/4 (0.243 mi.)	AG171	107
SELMORE ACCESSORIES DBA HALWOO	D 2149 VENTURA	ESE 1/8 - 1/4 (0.248 mi.)	AF176	114
Lower Elevation	Address	Direction / Distance	Map ID	Page
HOBBS PARSONS PRODUCE	951 H ST	W 1/8 - 1/4 (0.166 mi.)	S94	56
GREYHOUND BUS DEPOT	1033 BROADWAY	WNW 1/8 - 1/4 (0.227 mi.)	AE158	95

HIST UST: Historical UST Registered Database.

A review of the HIST UST list, as provided by EDR, and dated 10/15/1990 has revealed that there are 12 HIST UST sites within approximately 0.25 miles of the target property.

Equal/Higher Elevation	Address	Direction / Distance	Map ID	Page
GOTTSCHALKS AUTO CENTER	760 FULTON ST	ESE 0 - 1/8 (0.068 mi.)	B7	12
PEP BOYS-FRESNO #24	716 BROADWAY ST	SSE 0 - 1/8 (0.114 mi.)	G35	33
FRESNO OFFICE MACHINES	660 VAN NESS AVE	ESE 1/8 - 1/4 (0.184 mi.)	V104	66
RUBEN SHELL SERVICE	2210 KERN ST	NNE 1/8 - 1/4 (0.195 mi.)	W120	73
SECURITY BANK GARAGE	1060 FULTON MALL	NW 1/8 - 1/4 (0.211 mi.)	AA143	87
HAL'S TRUCK RENTAL	621 VAN NESS AVE	ESE 1/8 - 1/4 (0.213 mi.)	AB148	90
STANDARD BRANDS PAINT-#8	2010 VENTURA ST	SE 1/8 - 1/4 (0.219 mi.)	AC151	92
TY BOY'S MINI MART	2111 VENTURA ST	ESE 1/8 - 1/4 (0.234 mi.)	AB167	105
GOLDEN STATE PLAZA	2220 TULARE ST	N 1/8 - 1/4 (0.243 mi.)	AG170	106
HALWOOD SERVICE	2149 VENTURA ST	ESE 1/8 - 1/4 (0.248 mi.)	AF174	111
Lower Elevation	Address	Direction / Distance	Map ID	Page
HOBBS PARSONS COMPANY	951 H ST	W 1/8 - 1/4 (0.166 mi.)	S93	56
GREYHOUND LINES, INCWEST	1033 BROADWAY ST	WNW 1/8 - 1/4 (0.227 mi.)	AE160	101

SWEEPS UST: Statewide Environmental Evaluation and Planning System. This underground storage tank listing was updated and maintained by a company contacted by the SWRCB in the early 1990's. The listing is no longer updated or maintained. The local agency is the contact for more information on a site on the SWEEPS list.

A review of the SWEEPS UST list, as provided by EDR, and dated 06/01/1994 has revealed that there are 18 SWEEPS UST sites within approximately 0.25 miles of the target property.

Equal/Higher Elevation	Address	Direction / Distance	Map ID	Page
GOTTSCHALKS	760 FULTON MALL	ESE 0 - 1/8 (0.068 mi.)	B5	10
ARCHIVES RECORD STORAGE	742 FULTON ST	ESE 0 - 1/8 (0.083 mi.)	B12	16
PEP BOYS #624	716 BROADWAY	SSE 0 - 1/8 (0.114 mi.)	G34	32
VAN NESS & INYO PARKING LOT	750 VAN NESS AVE	E 0 - 1/8 (0.123 mi.)	144	37

Equal/Higher Elevation	Address	Direction / Distance	Map ID	Page
VAN NESS & INYO PARKING LOT	732 VAN NESS	E 1/8 - 1/4 (0.132 mi.)	159	43
ADVANTAGE TIRE SERVICE	650 FULTON	SE 1/8 - 1/4 (0.165 mi.)	91	54
PETERSON INVESTMENTS	850 L ST	NE 1/8 - 1/4 (0.177 mi.)	U103	64
FRESNO OFFICE MACHINES	660 VAN NESS	ESE 1/8 - 1/4 (0.184 mi.)	V105	67
FORMER SHELL STATION	2210 KERN ST	NNE 1/8 - 1/4 (0.195 mi.)	W123	74
AMERICAN & FOREIGN	603 BROADWAY	SSE 1/8 - 1/4 (0.211 mi.)	Z139	83
SECURITY BANK GARAGE	1060 FULTON MALL	NW 1/8 - 1/4 (0.211 mi.)	AA142	86
HAL'S TRUCK RENTAL	621 VAN NESS	ESE 1/8 - 1/4 (0.213 mi.)	AB147	89
STANDARD BRANDS PAINT-#8	2010 VENTURA	SE 1/8 - 1/4 (0.219 mi.)	AC150	91
SNAPPY'S FOOD & LIQUOR	2111 VENTURA	ESE 1/8 - 1/4 (0.234 mi.)	AB165	102
GOLDEN STATE PLAZA	2220 TULARE	N 1/8 - 1/4 (0.243 mi.)	AG171	107
SELMORE ACCESSORIES DBA HALWOO	2149 VENTURA	ESE 1/8 - 1/4 (0.248 mi.)	AF176	114
Lower Elevation	Address	Direction / Distance	Map ID	Page
HOBBS PARSONS PRODUCE	951 H ST	W 1/8 - 1/4 (0.166 mi.)	S94	56
GREYHOUND LINES INC.	1033 BROADWAY	WNW 1/8 - 1/4 (0.227 mi.)	AE159	95

Other Ascertainable Records

CA BOND EXP. PLAN: Department of Health Services developed a site-specific expenditure plan as the basis for an appropriation of Hazardous Substance Cleanup Bond Act funds. It is not updated.

A review of the CA BOND EXP. PLAN list, as provided by EDR, and dated 01/01/1989 has revealed that there is 1 CA BOND EXP. PLAN site within approximately 1 mile of the target property.

Equal/Higher Elevation	Address	Direction / Distance	Map ID	Page
FRESNO COUNTY EMPLOYEES CREDIT	2211 MERCED STREET	NNW 1/4 - 1/2 (0.469 mi.)	AU220	199

HIST CORTESE: The sites for the list are designated by the State Water Resource Control Board [LUST], the Integrated Waste Board [SWF/LS], and the Department of Toxic Substances Control [CALSITES]. This listing is no longer updated by the state agency.

A review of the HIST CORTESE list, as provided by EDR, and dated 04/01/2001 has revealed that there are 21 HIST CORTESE sites within approximately 0.5 miles of the target property.

Equal/Higher Elevation	Address	Direction / Distance	Map ID	Page
ARCHIVES RECORD STORAGE	742 FULTON ST	ESE 0 - 1/8 (0.083 mi.)	B12	16
VAN NESS & INYO PARKING LOT	750 VAN NESS AVE	E 0 - 1/8 (0.123 mi.)	144	37
PETERSON INVESTMENTS	850 L ST	NE 1/8 - 1/4 (0.177 mi.)	U103	64
ACE S/S	565 BROADWAY	SSE 1/4 - 1/2 (0.252 mi.)	AI180	122
HARON MOTOR SALES, INC	2222 VENTURA ST	E 1/4 - 1/2 (0.290 mi.)	AK186	130
ABANDONED SERVICE STATION	655 G ST	SSW 1/4 - 1/2 (0.305 mi.)	188	132
TRINI'S BEACON	603 G ST	S 1/4 - 1/2 (0.332 mi.)	AL190	136
FELIX AUTO MECHANIC	804 F ST	SW 1/4 - 1/2 (0.333 mi.)	AM191	140
S & J MINI MART	476 H ST	SSE 1/4 - 1/2 (0.349 mi.)	193	143
FRESNO CITY POLICE DEPT.	2323 MARIPOSA	N 1/4 - 1/2 (0.364 mi.)	AN194	145
BLUES AUTO	620 F ST	SSW 1/4 - 1/2 (0.383 mi.)	200	159
FRESNO COUNTY JAIL	1155 M	N 1/4 - 1/2 (0.397 mi.)	AP202	161
KALASHIAN PACKING CO.	401 H ST	SSE 1/4 - 1/2 (0.412 mi.)	210	182
FIRE DEPARTMENT HEADQUARTERS	450 M ST	ESE 1/4 - 1/2 (0.417 mi.)	AS212	187

Equal/Higher Elevation	Address Direction / Distance		Map ID	Page	
FRESNO CO. CREDIT UNION	2211 MERCED	NNW 1/4 - 1/2 (0.469 mi.)	AU218	197	
Lower Elevation	Address	Direction / Distance	Map ID	Page	
GREYHOUND BUS DEPOT	1033 BROADWAY	WNW 1/8 - 1/4 (0.227 mi.)	AE158	95	
DEL MONTE FOODS PARKING LOT	1626 TULARE ST	W 1/4 - 1/2 (0.286 mi.)	AJ182	124	
DEL MONTE	1625 TULARE	W 1/4 - 1/2 (0.287 mi.)	AJ184	128	
JENSEN AND PILEGARD	1111 G ST	W 1/4 - 1/2 (0.365 mi.)	AO196	149	
PG&E MANUF GAS PLANT (ABANDONE	1131 G ST	W 1/4 - 1/2 (0.377 mi.)	AO199	155	
FRANKS EXXON	1060 E ST	WSW 1/4 - 1/2 (0.459 mi.)	AT214	192	

CUPA Listings: A listing of sites included in the county?s Certified Unified Program Agency database. California?s Secretary for Environmental Protection established the unified hazardous materials and hazardous waste regulatory program as required by chapter 6.11 of the California Health and Safety Code. The Unified Program consolidates the administration, permits, inspections, and enforcement activities.

A review of the CUPA Listings list, as provided by EDR, has revealed that there are 45 CUPA Listings sites within approximately 0.25 miles of the target property.

Equal/Higher Elevation	Address	Direction / Distance	Map ID	Page
PARNELLI JONES-STORE #47	760 FULTON ST	ESE 0 - 1/8 (0.068 mi.)	B6	11
GOODYEAR TIRE	745 FULTON	ESE 0 - 1/8 (0.080 mi.)	B9	13
ARCHIVES RECORD STORAGE	742 FULTON	ESE 0 - 1/8 (0.083 mi.)	B11	13
BROADWAY FURNITURE PARKING LOT	755 BROADWAY	S 0 - 1/8 (0.087 mi.)	C13	17
T-MOBILE CELL SITE SCO8734A	803 VAN NESS AVE	ENE 0 - 1/8 (0.100 mi.)	F20	21
TUTELIAN & COMPANY	812 VAN NESS AVE	ENE 0 - 1/8 (0.101 mi.)	E23	24
FC BLDG/MAINT PARKING GARAGE	862 VAN NESS	NNE 0 - 1/8 (0.104 mi.)	E25	26
BASKINS AUTO SUPPLY	729 BROADWAY	SSE 0 - 1/8 (0.106 mi.)	G27	28
PEP BOYS #624	716 BROADWAY	SSE 0 - 1/8 (0.114 mi.)	G34	32
WILSHIRE PAINT COMPANY	701 FULTON ST	SE 0 - 1/8 (0.118 mi.)	D39	34
PARKING LOT	750 VAN NESS AVE	E 0 - 1/8 (0.123 mi.)	143	36
UNITED SECURITY BANK	2126 INYO ST	ENE 0 - 1/8 (0.123 mi.)	F45	38
CITY OF FRESNO	844 BROADWAY	SW 1/8 - 1/4 (0.130 mi.)	K50	40
VAN NESS & INYO PARKING LOT	732 VAN NESS	E 1/8 - 1/4 (0.132 mi.)	159	43
NAMANS PROPERTY	730 VAN NESS ST	E 1/8 - 1/4 (0.134 mi.)	163	45
CITY OF FRESNO CONSTRUCTION TR	752 H ST	SSW 1/8 - 1/4 (0.146 mi.)	N67	46
ROWELL COMPANY PROPERTY	2148 KERN	NNE 1/8 - 1/4 (0.150 mi.)	P75	48
DENSMORE ENGINES	665 FULTON	SE 1/8 - 1/4 (0.153 mi.)	L81	50
KCG INVESTMENT	2034 TULARE ST	NNW 1/8 - 1/4 (0.164 mi.)	90	54
ADVANTAGE TIRE SERVICE	650 FULTON	SE 1/8 - 1/4 (0.165 mi.)	91	54
CALTRANS	826/850 L ST	NE 1/8 - 1/4 (0.174 mi.)	U101	61
ARROW ELECTRIC MOTOR SERVICE	645 BROADWAY ST	SSE 1/8 - 1/4 (0.176 mi.)	T102	62
PETERSON INVESTMENTS	850 L ST	NE 1/8 - 1/4 (0.177 mi.)	U103	64
SCHEDLER'S ENGINE REBUILDING &	626 BROADWAY	SSE 1/8 - 1/4 (0.190 mi.)	T109	69
ROWELL COMPANY PROPERTY	917 L ST	NNE 1/8 - 1/4 (0.191 mi.)	W111	70
THOMAS RADIATOR MANUFACTURING	627 BROADWAY	SSE 1/8 - 1/4 (0.191 mi.)	T113	71
SHELL	2210 KERN	NNE 1/8 - 1/4 (0.195 mi.)	W121	74
MASTER RADIATOR WORKS	616 BROADWAY	SSE 1/8 - 1/4 (0.199 mi.)	Z129	78
DALE BELCHER AUTO MACHINE	617 BROADWAY	SSE 1/8 - 1/4 (0.199 mi.)	Z131	79
SECURITY PACIFIC BANK BUILDING	1058 FULTON MALL	NW 1/8 - 1/4 (0.209 mi.)	AA136	81
CENTRAL VALLEY TRANSMISSION	602 BROADWAY AVE	SSE 1/8 - 1/4 (0.210 mi.)	Z137	81
AMERICAN & FOREIGN	603 BROADWAY	SSE 1/8 - 1/4 (0.211 mi.)	Z139	83
HAUS TRUCK RENTAL	621 VAN NESS	ESE 1/8 - 1/4 (0.213 mi.)	AB149	91
STANDARD BRANDS PAINT-#8	2010 VENTURA	SE 1/8 - 1/4 (0.219 mi.)	AC150	91

Equal/Higher Elevation	Address	Direction / Distance		Page	
JAKE'S AUTO BODY	1920 VENTURA	SSE 1/8 - 1/4 (0.220 mi.)	AD153	93	
XPEDX PAPER & GRAPHICS #329	630 H ST	S 1/8 - 1/4 (0.223 mi.)	155	94	
CITY OF FRESNO	2048 VENTURA ST	ESE 1/8 - 1/4 (0.226 mi.)	156	94	
SNAPPY'S FOOD & LIQUOR	2111 VENTURA	ESE 1/8 - 1/4 (0.234 mi.)	AB165	102	
GOLDEN STATE PLAZA	2220 TULARE	N 1/8 - 1/4 (0.243 mi.)	AG171	107	
SELMORE ACCESSORIES DBA HALWO	O 2149 VENTURA	ESE 1/8 - 1/4 (0.248 mi.)	AF176	114	
Lower Elevation	Address	Direction / Distance	Map ID	Page	
FRESNO CITY FIRE DEPARTMENT HQ	911 H ST	WSW 1/8 - 1/4 (0.150 mi.)	073	47	
POLICE DRESSING STATION	940 BROADWAY	W 1/8 - 1/4 (0.161 mi.)	O89	54	
HOBBS PARSON PRODUCE	951 H ST	W 1/8 - 1/4 (0.166 mi.)	S92	55	
FRESNO AAA BALLPARK	1800 TULARE ST	W 1/8 - 1/4 (0.195 mi.)	Y124	76	
GREYHOUND LINES INC.	1033 BROADWAY	WNW 1/8 - 1/4 (0.227 mi.)	AE159		

Notify 65: Listings of all Proposition 65 incidents reported to counties by the State Water Resources Control Board and the Regional Water Quality Control Board. This database is no longer updated by the reporting agency.

A review of the Notify 65 list, as provided by EDR, and dated 10/21/1993 has revealed that there is 1 Notify 65 site within approximately 1 mile of the target property.

Equal/Higher Elevation	Address	Direction / Distance	Map ID	Page
ACE SERVICE INC.	BROADWAY & VENTURA	SSE 1/8 - 1/4 (0.189 mi.)	108	68

HWP: Detailed information on permitted hazardous waste facilities and corrective action ("cleanups") tracked in EnviroStor.

A review of the HWP list, as provided by EDR, and dated 02/25/2013 has revealed that there are 2 HWP sites within approximately 1 mile of the target property.

Lower Elevation	Address	Address Direction / Distance		Page	
VOPAK USA INCORPORATED	1152 G STREET	W 1/4 - 1/2 (0.401 mi.)	AQ204	164	
SOURCE ONE HEALTHCARE TECHNOLO	223 BROADWAY	SE 1/2 - 1 (0.559 mi.)	223	204	

EDR HIGH RISK HISTORICAL RECORDS

EDR Exclusive Records

EDR MGP: The EDR Proprietary Manufactured Gas Plant Database includes records of coal gas plants (manufactured gas plants) compiled by EDR's researchers. Manufactured gas sites were used in the United States from the 1800's to 1950's to produce a gas that could be distributed and used as fuel. These plants used whale oil, rosin, coal, or a mixture of coal, oil, and water that also produced a significant amount of waste. Many of the byproducts of the gas production, such as coal tar (oily waste containing volatile and non-volatile chemicals), sludges, oils and other compounds are potentially hazardous to human health and the environment. The byproduct from this process was frequently disposed of directly at the plant site and can remain or spread slowly, serving as a continuous source of soil and groundwater contamination.

A review of the EDR MGP list, as provided by EDR, has revealed that there is 1 EDR MGP site within

approximately 1 mile of the target property.

Lower Elevation	Address	Direction / Distance	Map ID	Page
PG AND E MANUFACTURED GAS PLAN	BLOCK OF F,G, FRESNO AN	W 1/4 - 1/2 (0.405 mi.)	AR207	178

EDR US Hist Auto Stat: EDR has searched selected national collections of business directories and has collected listings of potential gas station/filling station/service station sites that were available to EDR researchers. EDR's review was limited to those categories of sources that might, in EDR's opinion, include gas station/filling station/service station establishments. The categories reviewed included, but were not limited to gas, gas station, gasoline station, filling station, auto, automobile repair, auto service station, service station, etc. This database falls within a category of information EDR classifies as "High Risk Historical Records", or HRHR. EDR's HRHR effort presents unique and sometimes proprietary data about past sites and operations that typically create environmental concerns, but may not show up in current government records searches.

A review of the EDR US Hist Auto Stat list, as provided by EDR, has revealed that there are 85 EDR US Hist Auto Stat sites within approximately 0.25 miles of the target property.

Equal/Higher Elevation	Address	Direction / Distance	Map ID	Page
SCHULTZ KAI	1920 INYO ST	S 0 - 1/8 (0.033 mi.)	A2	8
Not reported	760 FULTON ST	ESE 0 - 1/8 (0.068 mi.)	B4	9
PERACCHI J D	761 BROADWAY	S 0 - 1/8 (0.082 mi.)	C10	13
LYNCH S SHELL SERVICE	755 BROADWAY ST	S 0 - 1/8 (0.087 mi.)	C14	19
MISSIRLIAN LEON	727 FULTON ST	SE 0 - 1/8 (0.096 mi.)	D16	19
ACME RADIATOR CO	740 BROADWAY ST	S 0 - 1/8 (0.096 mi.)	C17	20
WESLEY L C	835 VAN NESS AVE	NE 0 - 1/8 (0.098 mi.)	E18	20
THOMAS E H	801 VAN NESS AV	ENE 0 - 1/8 (0.100 mi.)	F21	23
BRAMHALL G A	838 VAN NESS AVE	NE 0 - 1/8 (0.100 mi.)	E22	23
MORRIS R EARL REAR	862 VAN NESS AVE	NNE 0 - 1/8 (0.105 mi.)	E26	27
Not reported	729 BROADWAY ST	SSE 0 - 1/8 (0.106 mi.)	G28	28
ALLEN & SPITZ	780 VAN NESS	ENE 0 - 1/8 (0.108 mi.)	F29	28
BROADWAY GARAGE	722 BROADWAY	SSE 0 - 1/8 (0.111 mi.)	G32	31
BASKIN H	717 BROADWAY ST	SSE 0 - 1/8 (0.115 mi.)	G36	34
HEDY S BROADWAY SERVICE	715 BROADWAY ST	SSE 0 - 1/8 (0.117 mi.)	G37	34
GOMEZ JOS MENDOTA GOODMAN BROS	701-721 FULTON ST	SE 0 - 1/8 (0.118 mi.)	D38	34
HERZOG C C	758 VAN NESS AV	E 0 - 1/8 (0.118 mi.)	140	35
R & L RICHFIELD SERVICE	2135 INYO ST	ENE 1/8 - 1/4 (0.128 mi.)	47	39
CENTRAL CITY GARAGE	836 BROADWAY ST	SW 1/8 - 1/4 (0.129 mi.)	K48	39
Not reported	844 BROADWAY ST	SW 1/8 - 1/4 (0.130 mi.)	K51	40
SCHWARZ GARAGE	806 BROADWAY ST	SW 1/8 - 1/4 (0.130 mi.)	H52	41
NATIONAL RADIATOR WORKS	802 BROADWAY ST	SW 1/8 - 1/4 (0.130 mi.)	H53	41
SEQUOIA GARAGE	920 VAN NESS AVE	N 1/8 - 1/4 (0.131 mi.)	J54	42
MC FARLAND H B	734 VAN NESS	E 1/8 - 1/4 (0.131 mi.)	156	42
MC FARLAND H B	734 VAN NESS AVE	E 1/8 - 1/4 (0.131 mi.)	158	43
JACOBS GARAGE	732 VAN NESS AV	E 1/8 - 1/4 (0.132 mi.)	160	43
GOLDEN STATE GARAGE	730 VAN NESS AVE	E 1/8 - 1/4 (0.134 mi.)	162	44
MC FARLAND H B	721 VAN NESS AVE	E 1/8 - 1/4 (0.138 mi.)	M64	45
EDE G D	717 VAN NESS AVE	E 1/8 - 1/4 (0.141 mi.)	M65	45
Not reported	762 H ST	SSW 1/8 - 1/4 (0.142 mi.)	N66	46
PARKS LESTER MOTORS	708 VAN NESS AV	E 1/8 - 1/4 (0.147 mi.)	M68	46
PARKS LESTER MOTORS	707 VAN NESS AV	E 1/8 - 1/4 (0.148 mi.)	M69	46
PARKS LESTER MOTORS	706 VAN NESS AV	E 1/8 - 1/4 (0.149 mi.)	M70	47
PARKS LESTER MOTORS	705 VAN NESS AV	E 1/8 - 1/4 (0.149 mi.)	M71	47
PARKS LESTER MOTORS	704 VAN NESS AV	E 1/8 - 1/4 (0.150 mi.)	M72	47
PARKS LESTER MOTORS	703 VAN NESS AV	E 1/8 - 1/4 (0.150 mi.)	M74	48
FENNELL S SUNLAND SERVICE	2148 KERN ST	NNE 1/8 - 1/4 (0.150 mi.)	P76	48

953 BROADWAY ST

Equal/Higher Elevation

STANDARD STATIONS INC

Equal/Higher Elevation	Address	Direction / Distance	Map ID	Page
H & H SUNLAND SERVICE	2148 KERN	NNE 1/8 - 1/4 (0.151 mi.)	P77	48
PARKS LESTER MOTORS	702 VAN NESS AV	E 1/8 - 1/4 (0.151 mi.)	M78	49
BECKETT FRANK E CO	701 VAN NESS AV	E 1/8 - 1/4 (0.152 mi.)	M79	49
FRESNO MOTOR SALES	700 VAN NESS AVE	E 1/8 - 1/4 (0.153 mi.)	M80	49
Not reported	665 FULTON ST	SE 1/8 - 1/4 (0.153 mi.)	L82	50
Not reported	728 H ST	SSW 1/8 - 1/4 (0.157 mi.)	Q86	53
VLACICH WM	1832 MONO	S 1/8 - 1/4 (0.158 mi.)	R87	53
FRESNO MOTOR CENTER	1826-28 MONO	S 1/8 - 1/4 (0.161 mi.)	R88	53
Not reported	704 H ST	S 1/8 - 1/4 (0.170 mi.)	Q97	60
KUYUDJIAN ARACA	651 BROADWAY	SSE 1/8 - 1/4 (0.171 mi.)	T98	60
Not reported	702 H ST	S 1/8 - 1/4 (0.171 mi.)	Q100	61
VOLPA S GARAGE & BODY WORKS	635 BROADWAY ST	SSE 1/8 - 1/4 (0.184 mi.)	T106	68
Not reported	626 BROADWAY ST	SSE 1/8 - 1/4 (0.190 mi.)	T110	69
THOMAS RADIATOR MFG CO	627 BROADWAY ST	SSE 1/8 - 1/4 (0.191 mi.)	T112	70
Not reported	627 BROADWAY ST	SSE 1/8 - 1/4 (0.191 mi.)	T114	71
SCHEDLER S ART ENGINE REBUILDI	624-626 BROADWAY ST	SSE 1/8 - 1/4 (0.192 mi.)	T115	72
EVANS L E	625 BROADWAY ST	SSE 1/8 - 1/4 (0.192 mi.)	T116	72
Not reported	618 FULTON ST	SE 1/8 - 1/4 (0.193 mi.)	X117	72
DICK S SERVICE STATION	2210 KERN	NNE 1/8 - 1/4 (0.193 mi.)	W118	72
FREUND L G	2220 INYO ST	ENE 1/8 - 1/4 (0.193 mi.)	119	73
DICK S SERVICE STATION	2210 KERN ST	NNE 1/8 - 1/4 (0.195 mi.)	W122	74
Not reported	615 FULTON ST	SE 1/8 - 1/4 (0.196 mi.)	X125	77
SHANOIAN J B	620 BROADWAY	SSE 1/8 - 1/4 (0.197 mi.)	Z127	77
MASTER RADIATOR WORKS	616 BROADWAY ST	SSE 1/8 - 1/4 (0.199 mi.)	Z128	78
MASTER RADIATOR WORKS	616 BROADWAY	SSE 1/8 - 1/4 (0.199 mi.)	Z130	79
Not reported	617 BROADWAY ST	SSE 1/8 - 1/4 (0.199 mi.)	Z132	80
BURLEY & WALKER	612 BROADWAY ST	SSE 1/8 - 1/4 (0.202 mi.)	Z134	80
Not reported	633 VAN NESS AVE	ESE 1/8 - 1/4 (0.203 mi.)	V135	81
Not reported	602 BROADWAY ST	SSE 1/8 - 1/4 (0.210 mi.)	Z138	82
Not reported	603 BROADWAY ST	SSE 1/8 - 1/4 (0.211 mi.)	Z140	85
VIC S FLYING A SERVICE	603 BROADWAY ST	SSE 1/8 - 1/4 (0.211 mi.)	Z141	86
JAMGOTCHIAN JOHN	2015 VENTURA ST	SE 1/8 - 1/4 (0.211 mi.)	X144	88
JAMGOTCHIAN J M	2015 VENTURA AV	SE 1/8 - 1/4 (0.212 mi.)	X145	88
BIXEL J L	601 BROADWAY ST	SSE 1/8 - 1/4 (0.212 mi.)	Z146	88
Not reported	1920 VENTURA ST	SSE 1/8 - 1/4 (0.220 mi.)	AD152	93
HARRINGTON L A	2026 VENTURA AV	SE 1/8 - 1/4 (0.220 mi.)	AC154	93
BEEBE CHEVRON STATION	603 VAN NESS AVE	ESE 1/8 - 1/4 (0.226 mi.)	AB157	94
GOODE GEO	602 VAN NESS AV	ESE 1/8 - 1/4 (0.227 mi.)	AB162	102
PERACCHI JOE MOBIL SERVICE	2111 VENTURA ST	ESE 1/8 - 1/4 (0.234 mi.)	AB166	104
ILAIWOOD UNION SERVICE	2125 VENTURA ST	ESE 1/8 - 1/4 (0.239 mi.)	AF168	106
HEDYS SHELL SERVICE	2110 VENTURA ST	ESE 1/8 - 1/4 (0.243 mi.)	AF169	106
Not reported	637 L ST	E 1/8 - 1/4 (0.246 mi.)	AH172	110
FRESNO MOTOR EXCHANGE	637 L ST	E 1/8 - 1/4 (0.246 mi.)	AH173	111
HALWOOD S AUTOMOTIVE GARAGE	2149 VENTURA ST	ESE 1/8 - 1/4 (0.248 mi.)	AF175	112
DAY DAN A A A TOWING	819 M ST	NE 1/8 - 1/4 (0.250 mi.)	177	117
Lower Elevation	Address	Direction / Distance	Map ID	Page
DOWNTOWN DAY N NITE GARAGE	926 H ST	W 1/8 - 1/4 (0.155 mi.)	O84	52
ANGELICH M J	925 BROADWAY ST	W 1/8 - 1/4 (0.156 mi.)	O85	52
			000	

W 1/8 - 1/4 (0.167 mi.)

S95

58

EDR US Hist Cleaners: EDR has searched selected national collections of business directories and has collected listings of potential dry cleaner sites that were available to EDR researchers. EDR's review was limited to those categories of sources that might, in EDR's opinion, include dry cleaning establishments. The categories reviewed included, but were not limited to dry cleaners, cleaners, laundry, laundromat, cleaning/laundry, wash & dry etc. This database falls within a category of information EDR classifies as "High Risk Historical Records", or HRHR. EDR's HRHR effort presents unique and sometimes proprietary data about past sites and operations that typically create environmental concerns, but may not show up in current government records searches.

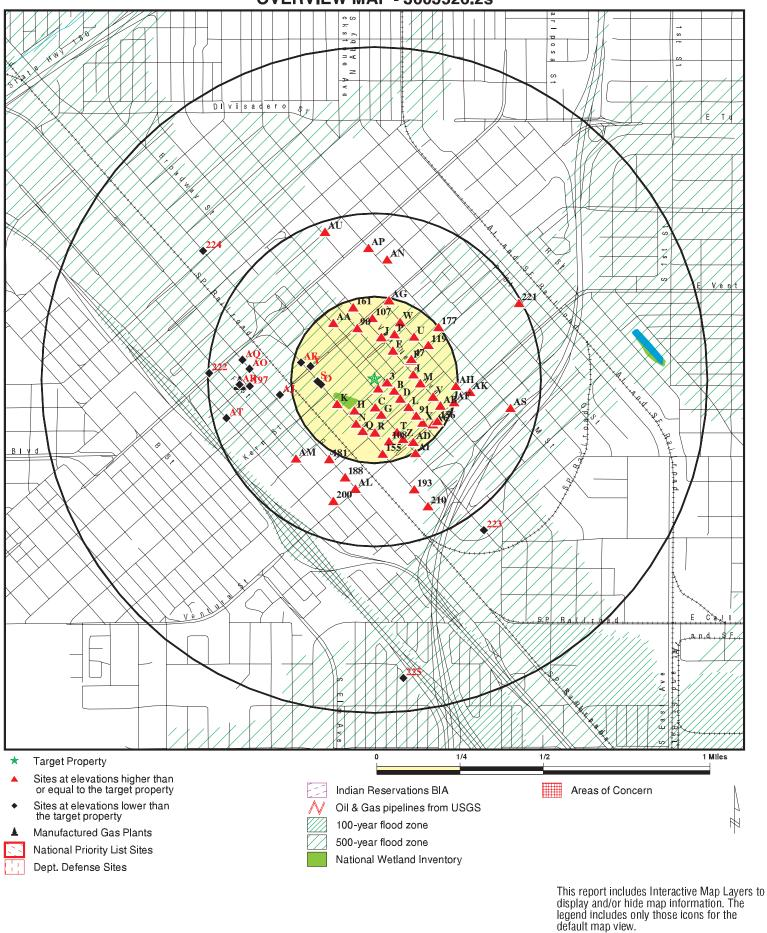
A review of the EDR US Hist Cleaners list, as provided by EDR, has revealed that there are 17 EDR US Hist Cleaners sites within approximately 0.25 miles of the target property.

Equal/Higher Elevation	Address	Address Direction / Distance		Page
NEW YORK HATTERS	1937 INYO ST	SSE 0 - 1/8 (0.028 mi.)	A1	8
VARTANIAN J G	818 FULTON ST	ESE 0 - 1/8 (0.068 mi.)	B8	13
CALIFORNIAN VALET SERVICE	843 VAN NESS AVE	NE 0 - 1/8 (0.099 mi.)	E19	21
HOONANIAN CARNEY	844 VAN NESS AVE	NE 0 - 1/8 (0.101 mi.)	E24	26
FRESNO STEAM LAUNDRY	1830 INYO ST	SSW 0 - 1/8 (0.109 mi.)	H31	31
KAY S CLEANERS & LAUNDRY	2123 INYO ST	ENE 0 - 1/8 (0.119 mi.)	F41	35
SIMON & SON CLEANERS	907 VAN NESS AVE	NNE 0 - 1/8 (0.122 mi.)	J42	35
HOONANIAN C C	911 VAN NESS AVE	NNE 0 - 1/8 (0.124 mi.)	J46	38
PAUL S CLEANERS	738 VAN NESS AVE	E 1/8 - 1/4 (0.129 mi.)	149	39
KAVOIAN H N	827 BROADWAY ST	SW 1/8 - 1/4 (0.131 mi.)	K55	42
CLOVIS STEAM LAUNDRY	690 FULTON ST	SE 1/8 - 1/4 (0.131 mi.)	L57	42
SIMON & SON	853 BROADWAY ST	WSW 1/8 - 1/4 (0.132 mi.)	K61	44
NAMAN S CLEANING WORKS	1055 VAN NESS AVE	NNW 1/8 - 1/4 (0.227 mi.)	161	101
ISAAKOOLIAN B V	595 BROADWAY ST	SSE 1/8 - 1/4 (0.228 mi.)	AD163	102
Lower Elevation	Address	Direction / Distance	Map ID	Page
ISAKOOLIAN B V	959 BROADWAY ST	W 1/8 - 1/4 (0.171 mi.)	S99	61
IDEAL CLEANERS	1815 TULARE ST	WNW 1/8 - 1/4 (0.196 mi.)	Y126	77
KAROGLANIAN VASKE	1805 TULARE ST	W 1/8 - 1/4 (0.201 mi.)	Y133	80

Due to poor or inadequate address information, the following sites were not mapped. Count: 25 records.

Site Name	Database(s)
CALTRANS	CUPA Listings
CALTRANS	CUPA Listings
DAVID TOLMACHOFF	CUPA Listings
SOUTHERN PACIFIC RAILROAD	CUPA Listings, SAN JOSE HAZMAT
VACANT LOT	CUPA Listings
CITY OF FRESNO/PROPOSED STADIUM	CUPA Listings
BEKINS MOVING & STORAGE	CUPA Listings
	SLIC, CHMIRS
PACIFIC AIRMOTIVE	CERC-NFRAP
CHATEAU FRESNO LDFL	CERC-NFRAP
SIERRA NAT FOREST	CERC-NFRAP
NICK'S TRUCKING, INC.	SWF/LF
BASIN-II-2 DISPOSAL SITE	SWF/LF
NIELSON AVE DUMPSITE	SWF/LF
SNAKE ROAD DISP SITE	SWF/LF
NICK'S TRUCKING	SWF/LF
CALTRANS	LUST
CALTRANS	LUST
PACIFIC BELL - SB026	UST
CIRCLE 6 FOOD STORE #3	UST
FORMER FRESNO 2 MANUFACTURED GAS P	VCP, ENVIROSTOR
	AST
AB PARKING FACILITY LLC	HAZNET
SHELL OIL CO/WCD PIPELINES	RCRA-SQG, FINDS
SOUTH FRESNO VOC DISCOVERY PROJECT	ENVIROSTOR

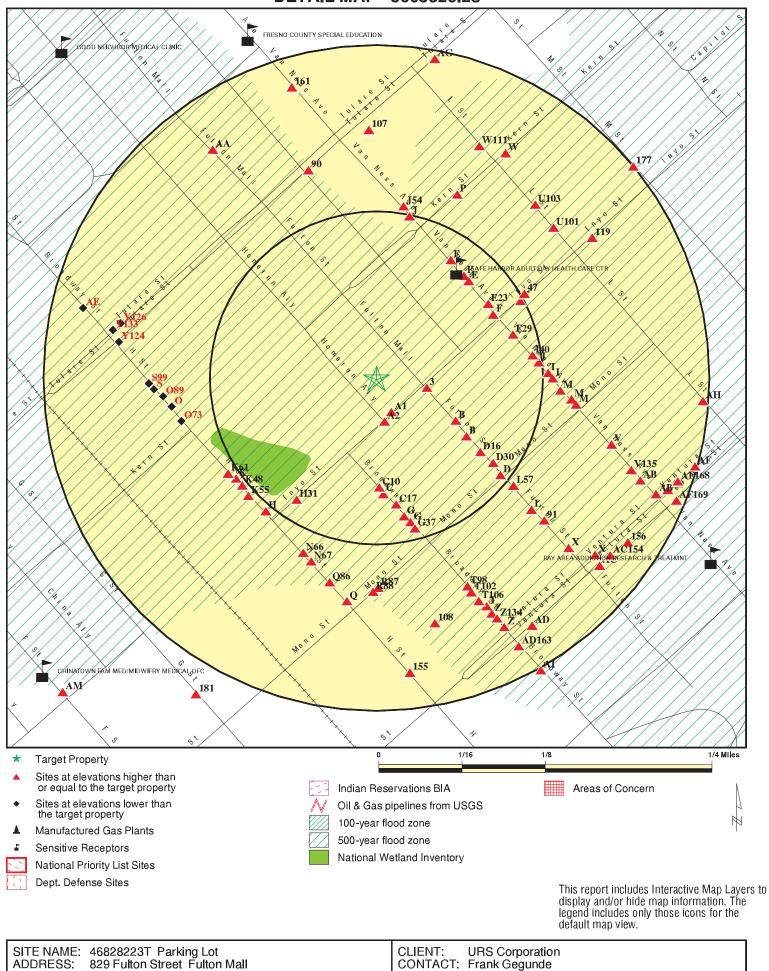
OVERVIEW MAP - 3603526.2s



SITE NAME: 46828223T Parking Lot ADDRESS: 829 Fulton Street Fulton Mall Fresno CA 93721 LAT/LONG: 36.732 / 119.7886 CLIENT: URS Corporation CONTACT: Frank Gegunde INQUIRY #: 3603526.2s DATE: May 10, 2013 2:05 pm

Copyright © 2013 EDR, Inc. © 2010 Tele Atlas Rel. 07/2009.

DETAIL MAP - 3603526.2s



II	CONTACT: INQUIRY #:	Frank Gegunde 3603526.2s May 10, 2013 2:08 pm
	Copyrigh	t © 2013 EDR, Inc. © 2010 Tele Atlas Rel. 07/2009.

Fresno CA 93721

36.732 / 119.7886

LAT/LONG:

Database	Search Distance (Miles)	Target Property	< 1/8	1/8 - 1/4	1/4 - 1/2	1/2 - 1	> 1	Total Plotted
STANDARD ENVIRONMEN	TAL RECORDS							
Federal NPL site list								
NPL Proposed NPL NPL LIENS	1.000 1.000 TP		0 0 NR	0 0 NR	0 0 NR	0 0 NR	NR NR NR	0 0 0
Federal Delisted NPL sit	te list							
Delisted NPL	1.000		0	0	0	0	NR	0
Federal CERCLIS list								
CERCLIS FEDERAL FACILITY	0.500 0.500		0 0	0 0	3 0	NR NR	NR NR	3 0
Federal CERCLIS NFRA	P site List							
CERC-NFRAP	0.500		1	0	1	NR	NR	2
Federal RCRA CORRAC	TS facilities li	st						
CORRACTS	1.000		0	0	0	0	NR	0
Federal RCRA non-COR	RACTS TSD fa	acilities list						
RCRA-TSDF	0.500		0	0	1	NR	NR	1
Federal RCRA generato	rs list							
RCRA-LQG RCRA-SQG RCRA-CESQG	0.250 0.250 0.250		0 1 0	0 2 0	NR NR NR	NR NR NR	NR NR NR	0 3 0
Federal institutional cor engineering controls reg								
US ENG CONTROLS US INST CONTROL LUCIS	0.500 0.500 0.500		0 0 0	0 0 0	0 0 0	NR NR NR	NR NR NR	0 0 0
Federal ERNS list								
ERNS	TP		NR	NR	NR	NR	NR	0
State- and tribal - equiva	alent NPL							
RESPONSE	1.000		0	0	0	0	NR	0
State- and tribal - equiva	alent CERCLIS	;						
ENVIROSTOR	1.000		0	0	5	2	NR	7
State and tribal landfill a solid waste disposal site								
SWF/LF	0.500		0	0	0	NR	NR	0
State and tribal leaking	storage tank li	ists						
LUST	0.500		7	2	27	NR	NR	36

Database	Search Distance (Miles)	Target Property	< 1/8	1/8 - 1/4	1/4 - 1/2	1/2 - 1	> 1	Total Plotted
SLIC INDIAN LUST	0.500 0.500		0 0	1 0	2 0	NR NR	NR NR	3 0
State and tribal register	red storage tal	nk lists						
UST AST INDIAN UST FEMA UST	0.250 0.250 0.250 0.250		0 0 0	1 0 0 0	NR NR NR NR	NR NR NR NR	NR NR NR NR	1 0 0 0
State and tribal volunta	ry cleanup sit	es						
VCP INDIAN VCP	0.500 0.500		0 0	0 0	1 0	NR NR	NR NR	1 0
ADDITIONAL ENVIRONME	NTAL RECORD	<u>s</u>						
Local Brownfield lists								
US BROWNFIELDS	0.500		0	0	0	NR	NR	0
Local Lists of Landfill / Waste Disposal Sites	Solid							
ODI DEBRIS REGION 9 WMUDS/SWAT SWRCY HAULERS INDIAN ODI	0.500 0.500 0.500 0.500 TP 0.500		0 0 0 NR 0	0 0 0 NR 0	0 0 1 NR 0	NR NR NR NR NR	NR NR NR NR NR	0 0 1 0 0
Local Lists of Hazardou Contaminated Sites	us waste /							
US CDL HIST Cal-Sites SCH Toxic Pits CDL US HIST CDL	TP 1.000 0.250 1.000 TP TP		NR 0 0 NR NR	NR 0 0 NR NR	NR 1 NR 0 NR NR	NR 0 NR 0 NR NR	NR NR NR NR NR	0 1 0 0 0 0
Local Lists of Registere	ed Storage Tai	nks						
CA FID UST HIST UST SWEEPS UST	0.250 0.250 0.250		4 2 4	11 10 14	NR NR NR	NR NR NR	NR NR NR	15 12 18
Local Land Records								
LIENS 2 LIENS DEED	TP TP 0.500		NR NR 0	NR NR 0	NR NR 0	NR NR NR	NR NR NR	0 0 0
Records of Emergency	Release Repo	orts						
HMIRS CHMIRS LDS	TP TP TP		NR NR NR	NR NR NR	NR NR NR	NR NR NR	NR NR NR	0 0 0

MCS TP NR	Database	Search Distance (Miles)	Target Property	< 1/8	1/8 - 1/4	1/4 - 1/2	1/2 - 1	> 1	Total Plotted
RCRA NonGen / NLR 0.250 0 0 NR NR NR NR NR NR NR NR NR 0 DOD 1.000 0 0 0 0 0 NR 0 FUDS 1.000 0 0 0 0 NR 0 CONSENT 1.000 0 0 0 NR NR 0 CONSENT 1.000 0 0 0 NR NR 0 UMTRA 0.500 0 0 NR NR NR NR 0 TSCA TP NR NR NR NR NR NR 0 STS TP NR NR NR NR NR 0 0 0 N NR 0 STS TP NR NR NR NR NR 0 0 0 0 0 0 NR 0									
DOT OPS TP NR O DOD 1.000 0 0 0 0 0 0 NR 0 CONSENT 1.000 0 0 0 0 0 NR 0 MODE 1.000 0 0 0 NR NR 0 UMTRA 0.500 0 0 NR NR NR NR NR 0 TISS TP NR NR NR NR NR NR 0 TSCA TP NR NR NR NR NR NR NR 0 SSTS TP NR NR NR NR NR NR NR 0 PADS TP NR NR NR NR NR NR 0 RADINFO TP NR	Other Ascertainable Rec	cords							
DOT OPS TP NR NR NR NR NR NR NR O DOD 1.000 0 0 0 0 0 NR 0 CONSENT 1.000 0 0 0 0 NR 0 CONSENT 1.000 0 0 0 NR NR 0 UMTRA 0.500 0 0 NR NR NR NR NR 0 US MINES 0.250 0 0 NR NR NR NR NR NR 0 TSCA TP NR NR NR NR NR NR NR 0 SSTS TP NR NR NR NR NR NR NR 0 MLTS TP NR NR NR NR NR 0 RADINFO TP NR NR NR NR NR 0	RCRA NonGen / NLR	0.250		0	0	NR	NR	NR	0
FUDS 1.000 0 0 0 0 NR 0 CONSENT 1.000 0 0 0 0 NR 0 UMTRA 0.500 0 0 0 NR NR 0 USMINES 0.250 0 0 NR NR NR NR TRIS TP NR NR NR NR NR NR 0 TSCA TP NR NR NR NR NR 0 FITS TP NR NR NR NR NR 0 SSTS TP NR NR NR NR NR 0 MLTS TP NR NR NR NR NR 0 RADINFO TP NR NR NR NR NR 0 CA BOND EXP. PLAN 1.000 0 0 1 0 NR 1 N	DOT OPS	TP			NR	NR	NR	NR	0
CONSENT 1.000 0 0 0 0 NR 0 ROD 1.000 0 0 0 0 NR NR 0 US MINES 0.250 0 0 0 NR NR NR 0 TRIS TP NR NR NR NR NR NR 0 FTTS TP NR NR NR NR NR NR 0 STS TP NR NR NR NR NR 0 PADS TP NR NR NR NR NR 0 FINDS TP NR NR NR NR NR 0 RADINFO TP NR NR NR NR NR 0 RATS TP NR NR NR NR NR 0 RATS TP NR NR NR NR 0		1.000		0	0	0	0	NR	0
ROD 1.000 0 0 0 0 NR NR 0 UMTRA 0.500 0 0 0 NR NR NR 0 TRIS TP NR NR NR NR NR NR 0 TSCA TP NR NR NR NR NR NR 0 FTSS TP NR NR NR NR NR NR 0 FTTS TP NR NR NR NR NR 0 SSTS TP NR NR NR NR NR 0 MLTS TP NR NR NR NR NR 0 RAJINFO TP NR NR NR NR NR 0 RATS TP NR NR NR NR NR 0 CABOND EXP. PLAN 1.000 0 0 1 0									
UMTRA 0.500 0 0 0 NR NR NR 0 US MINES 0.250 0 0 0 NR NR NR NR 0 TRIS TP NR NR NR NR NR NR NR 0 FTTS TP NR NR NR NR NR NR 0 SITS TP NR NR NR NR NR NR 0 ICIS TP NR NR NR NR NR NR 0 PADS TP NR NR NR NR NR 0 RATS TP NR									
US MINES 0.250 0 0 NR QIIIIIIIIIIIIIIIIIIIIIIIIIIIIIIIIIII							-		
TRIS TP NR N					-	-			
TSCA TP NR N									
FTTS TP NR N									
HIST FITS TP NR									
ICIS TP NR N	HIST FTTS	TP		NR	NR	NR	NR	NR	
PADS TP NR O O O </td <td></td> <td></td> <td></td> <td></td> <td></td> <td></td> <td></td> <td></td> <td></td>									
MLTS TP NR N									
RADINFO TP NR O LUC TP NR NR <td< td=""><td>-</td><td></td><td></td><td></td><td></td><td></td><td></td><td></td><td></td></td<>	-								
FINDS TP NR O LUC TP NR NR NR NR NR NR O O O O NR NR NR O O O O O O O O O O O O O O O O O O<	-								
RAATS TP NR O VIC TP NR NR NR NR NR NR NR O </td <td>-</td> <td></td> <td></td> <td></td> <td></td> <td></td> <td></td> <td></td> <td></td>	-								
RMP TP NR 1 UIC TP NR O O O ND O O ND O O NR NR NR NR NR O	_								
CA BOND EXP. PLAN 1.000 0 0 1 0 NR 1 UIC TP NR NR NR NR NR NR NR 0 NPDES TP NR NR NR NR NR NR 0 Cortese 0.500 0 0 0 NR NR NR 0 CUPA Listings 0.250 12 33 NR NR NR 45 Notify 65 1.000 0 1 0 0 NR 1 DRYCLEANERS 0.250 0 0 NR NR NR 0 WIP 0.250 0 0 NR NR NR NR 0 HAZNET TP NR NR NR NR NR 0 INDIAN RESERV 1.000 0 0 0 NR NR 0 COAL ASH DOE TP NR NR	-								
NPDES TP NR NR NR NR NR NR NR NR NR 0 Cortese 0.500 0 0 0 NR NR 0 HIST CORTESE 0.500 2 2 17 NR NR 21 CUPA Listings 0.250 12 33 NR NR NR 45 Notify 65 1.000 0 1 0 0 NR 1 DRYCLEANERS 0.250 0 0 NR NR NR NR 0 WIP 0.250 0 0 NR NR NR NR 0 ENF TP NR NR NR NR NR NR 0 INDIAN RESERV 1.000 0 0 0 NR NR NR 0 COAL ASH DOE TP NR NR NR NR NR 0 HWP								NR	
Cortese 0.500 0 0 0 NR NR 0 HIST CORTESE 0.500 2 2 17 NR NR 21 CUPA Listings 0.250 12 33 NR NR NR 45 Notify 65 1.000 0 1 0 0 NR 1 DRYCLEANERS 0.250 0 0 NR NR NR 0 WIP 0.250 0 0 NR NR NR 0 ENF TP NR NR NR NR NR 0 HAZNET TP NR NR NR NR NR 0 INDIAN RESERV 1.000 0 0 0 NR NR 0 SCRD DRYCLEANERS 0.500 0 0 0 NR NR 0 COAL ASH DOE TP NR NR NR NR 0									0
HIST CORTESE 0.500 2 2 17 NR NR 21 CUPA Listings 0.250 12 33 NR NR NR NR 45 Notify 65 1.000 0 1 0 0 NR NR 1 DRYCLEANERS 0.250 0 0 NR NR NR 0 WIP 0.250 0 0 NR NR NR 0 ENF TP NR NR NR NR NR NR 0 HAZNET TP NR NR NR NR NR NR 0 EMI TP NR NR NR NR NR 0 SCRD DRYCLEANERS 0.500 0 0 0 NR NR 0 COAL ASH DOE TP NR NR NR NR 0 HWP 1.000 0 0 NR NR <td>NPDES</td> <td></td> <td></td> <td></td> <td></td> <td></td> <td></td> <td></td> <td></td>	NPDES								
CUPA Listings 0.250 12 33 NR NR NR 45 Notify 65 1.000 0 1 0 0 NR 1 DRYCLEANERS 0.250 0 0 NR NR NR NR 0 WIP 0.250 0 0 NR NR NR NR 0 ENF TP NR NR NR NR NR NR 0 HAZNET TP NR NR NR NR NR 0 INDIAN RESERV 1.000 0 0 0 0 NR 0 SCRD DRYCLEANERS 0.500 0 0 0 NR NR 0 COAL ASH DOE TP NR NR NR NR NR 0 HWT 0.250 0 0 0 NR NR NR 0 HWP 1.000 0 0 1									
Notify 65 1.000 0 1 0 0 NR 1 DRYCLEANERS 0.250 0 0 0 NR NR NR 0 WIP 0.250 0 0 0 NR NR NR 0 ENF TP NR NR NR NR NR NR 0 HAZNET TP NR NR NR NR NR NR 0 EMI TP NR NR NR NR NR 0 INDIAN RESERV 1.000 0 0 0 NR NR 0 SCRD DRYCLEANERS 0.500 0 0 0 NR NR 0 COAL ASH DOE TP NR NR NR NR NR 0 HWT 0.250 0 0 NR NR NR 0 HWP 1.000 0 0 1 1 </td <td></td> <td></td> <td></td> <td></td> <td></td> <td></td> <td></td> <td></td> <td></td>									
DRYCLEANERS 0.250 0 0 NR NR NR NR 0 WIP 0.250 0 0 0 NR NR NR NR 0 ENF TP NR NR NR NR NR NR NR 0 HAZNET TP NR NR NR NR NR NR NR 0 EMI TP NR NR NR NR NR 0									
WIP 0.250 0 0 NR NR NR NR 0 ENF TP NR NR NR NR NR NR 0 HAZNET TP NR NR NR NR NR NR NR 0 EMI TP NR NR NR NR NR NR 0 INDIAN RESERV 1.000 0 0 0 0 NR NR 0 SCRD DRYCLEANERS 0.500 0 0 0 NR NR NR 0 COAL ASH DOE TP NR NR NR NR NR 0 COAL ASH EPA 0.500 0 0 0 NR NR 0 HWT 0.250 0 0 0 NR NR 0 HWP 1.000 0 0 1 1 NR 2 Financial Assurance TP									
ENFTPNRNRNRNRNRNRNRNR0HAZNETTPNRNRNRNRNRNRNR0EMITPNRNRNRNRNRNR0INDIAN RESERV1.00000000NR0SCRD DRYCLEANERS0.500000NRNR0COAL ASH DOETPNRNRNRNRNR0COAL ASH EPA0.500000NRNR0HWT0.250000NRNR0HWP1.0000011NR2Financial AssuranceTPNRNRNRNRNR0LEAD SMELTERSTPNRNRNRNRNR0US AIRSTPNRNRNRNRNR0WDSTPNRNRNRNRNR0									
EMI TP NR NR NR NR NR NR NR NR NR 0 INDIAN RESERV 1.000 0 0 0 0 0 NR 0 SCRD DRYCLEANERS 0.500 0 0 0 NR NR NR 0 COAL ASH DOE TP NR NR NR NR NR NR 0 COAL ASH EPA 0.500 0 0 0 NR NR NR 0 HWT 0.250 0 0 0 NR NR NR 0 HWP 1.000 0 0 1 1 NR 2 Financial Assurance TP NR NR NR NR NR 0 LEAD SMELTERS TP NR NR NR NR 0 US AIRS TP NR NR NR NR 0 VDS TP </td <td></td> <td></td> <td></td> <td>-</td> <td>-</td> <td></td> <td></td> <td></td> <td></td>				-	-				
INDIAN RESERV 1.000 0 0 0 0 NR 0 SCRD DRYCLEANERS 0.500 0 0 0 0 NR NR 0 COAL ASH DOE TP NR NR NR NR NR 0 COAL ASH EPA 0.500 0 0 0 NR NR NR 0 HWT 0.250 0 0 0 NR NR NR 0 HWP 1.000 0 0 1 1 NR 2 Financial Assurance TP NR NR NR NR NR 0 LEAD SMELTERS TP NR NR NR NR NR 0 2020 COR ACTION 0.250 0 0 NR NR NR 0 US AIRS TP NR NR NR NR 0 0 VDS TP NR NR NR	HAZNET				NR	NR	NR	NR	0
SCRD DRYCLEANERS 0.500 0 0 0 NR 0 COAL ASH EPA 0.500 0 0 0 0 NR NR NR 0 HWT 0.250 0 0 0 NR NR NR 0 HWP 1.000 0 0 1 1 NR 2 Financial Assurance TP NR NR NR NR NR 0 LEAD SMELTERS TP NR NR NR NR NR 0 2020 COR ACTION 0.250 0 0 NR NR NR 0 US AIRS TP NR NR NR NR NR 0 VDS TP NR NR NR NR NR 0									
COAL ASH DOE TP NR O COAL ASH EPA 0.500 0 0 0 NR NR NR 0 HWT 0.250 0 0 0 NR NR NR NR 0 HWP 1.000 0 0 0 1 1 NR 2 Financial Assurance TP NR NR NR NR NR 0 LEAD SMELTERS TP NR NR NR NR NR 0 2020 COR ACTION 0.250 0 0 0 NR NR NR 0 US AIRS TP NR NR NR NR NR 0 VDS TP NR NR NR NR NR 0 <									
COAL ASH EPA 0.500 0 0 0 NR NR 0 HWT 0.250 0 0 NR NR NR 0 HWP 1.000 0 0 1 1 NR 2 Financial Assurance TP NR NR NR NR NR 0 LEAD SMELTERS TP NR NR NR NR NR 0 2020 COR ACTION 0.250 0 0 NR NR NR 0 US AIRS TP NR NR NR NR 0 VDS TP NR NR NR NR 0					-	-			
HWT 0.250 0 0 NR NR NR 0 HWP 1.000 0 0 1 1 NR 2 Financial Assurance TP NR NR NR NR NR NR 0 LEAD SMELTERS TP NR NR NR NR NR 0 2020 COR ACTION 0.250 0 0 NR NR NR 0 US AIRS TP NR NR NR NR NR 0 VDS TP NR NR NR NR NR 0									
HWP 1.000 0 0 1 1 NR 2 Financial Assurance TP NR NR NR NR NR NR 0 LEAD SMELTERS TP NR NR NR NR NR NR 0 2020 COR ACTION 0.250 0 0 NR NR NR 0 US AIRS TP NR NR NR NR NR 0 PRP TP NR NR NR NR NR 0 WDS TP NR NR NR NR NR 0						-			-
Financial AssuranceTPNRNRNRNRNRNR0LEAD SMELTERSTPNRNRNRNRNRNR02020 COR ACTION0.25000NRNRNR0US AIRSTPNRNRNRNRNR0PRPTPNRNRNRNRNR0WDSTPNRNRNRNRNR0									
2020 COR ACTION 0.250 0 0 NR NR NR 0 US AIRS TP NR NR NR NR NR 0 PRP TP NR NR NR NR NR 0 WDS TP NR NR NR NR NR 0	Financial Assurance			-	-				
US AIRSTPNRNRNRNR0PRPTPNRNRNRNRNR0WDSTPNRNRNRNRNR0	LEAD SMELTERS	TP		NR	NR	NR	NR	NR	0
PRP TP NR NR NR NR NR 0 WDS TP NR NR NR NR NR 0									
WDS TP NR NR NR NR 0									
									-
US FIN ASSUR TP NR NR NR NR NR 0									
PCB TRANSFORMER TP NR NR NR NR NR 0									

Database	Search Distance (Miles)	Target Property	< 1/8	1/8 - 1/4	1/4 - 1/2	1/2 - 1	> 1	Total Plotted
PROC MWMP	0.500 0.250		0 0	0 0	0 NR	NR NR	NR NR	0 0
EDR HIGH RISK HISTORICAL								
EDR Exclusive Records								
EDR MGP EDR US Hist Auto Stat EDR US Hist Cleaners	1.000 0.250 0.250		0 17 8	0 68 9	1 NR NR	0 NR NR	NR NR NR	1 85 17

NOTES:

TP = Target Property

NR = Not Requested at this Search Distance

Sites may be listed in more than one database

Man ID		MAP FINDINGS	
Map ID Direction Distance			EDR ID Number
Elevation	Site	Database(s)	EPA ID Number
A1 SSE < 1/8	NEW YORK HATTERS 1937 INYO ST FRESNO, CA	EDR US Hist Cleaners	1009189745 N/A
0.028 mi. 148 ft.	Site 1 of 2 in cluster A		
Relative: Higher	EDR Historical Cleaners: Name:	NEW YORK HATTERS	
Actual:	Year: Type:	1958 HAT CLEANERS AND BLOCKERS	
291 ft.	Name:	NEW YORK HATTERS	
	Year:	1962	
	Туре:	HAT CLEANERS AND BLOCKERS	
	Name: Year:	NEW YORK HATTERS 1965	
	Туре:	HAT CLEANERS AND BLOCKERS	
A2 South < 1/8	SCHULTZ KAI 1920 INYO ST FRESNO, CA	EDR US Hist Auto Stat	1009086705 N/A
0.033 mi. 176 ft.	Site 2 of 2 in cluster A		
Relative: Higher	EDR Historical Auto Static Name:	ons: SCHULTZ KAI	
Actual:	Year:	1922	
	Type	ALITOMOBILE REPAIRERS	
291 ft.	Туре:	AUTOMOBILE REPAIRERS	
	Type: WILSHIRE PAINT CO 701 & 712 FULTON ST FRESNO, CA 93721	AUTOMOBILE REPAIRERS	1004654693 CAD028211076
291 ft. 3 East < 1/8 0.039 mi. 204 ft. Relative:	WILSHIRE PAINT CO 701 & 712 FULTON ST FRESNO, CA 93721 CERC-NFRAP:	CERC-NFRAP	
291 ft. 3 East < 1/8 0.039 mi. 204 ft. Relative: Higher	WILSHIRE PAINT CO 701 & 712 FULTON ST FRESNO, CA 93721 CERC-NFRAP: Site ID: Federal Facility:	0901265 Not a Federal Facility	
291 ft. 3 East < 1/8 0.039 mi. 204 ft. Relative:	WILSHIRE PAINT CO 701 & 712 FULTON ST FRESNO, CA 93721 CERC-NFRAP: Site ID:	0901265	
291 ft. 3 East < 1/8 0.039 mi. 204 ft. Relative: Higher Actual:	WILSHIRE PAINT CO 701 & 712 FULTON ST FRESNO, CA 93721 CERC-NFRAP: Site ID: Federal Facility: NPL Status:	0901265 Not a Federal Facility Not on the NPL NFRAP-Site does not qualify for the NPL based on existing information	
291 ft. 3 East < 1/8 0.039 mi. 204 ft. Relative: Higher Actual:	WILSHIRE PAINT CO 701 & 712 FULTON ST FRESNO, CA 93721 CERC-NFRAP: Site ID: Federal Facility: NPL Status: Non NPL Status: CERCLIS-NFRAP Site Co Contact Sequence ID:	0901265 Not a Federal Facility Not on the NPL NFRAP-Site does not qualify for the NPL based on existing information	
291 ft. 3 East < 1/8 0.039 mi. 204 ft. Relative: Higher Actual:	WILSHIRE PAINT CO 701 & 712 FULTON ST FRESNO, CA 93721 CERC-NFRAP: Site ID: Federal Facility: NPL Status: Non NPL Status: CERCLIS-NFRAP Site Co Contact Sequence ID: Person ID: Contact Sequence ID:	0901265 Not a Federal Facility Not on the NPL NFRAP-Site does not qualify for the NPL based on existing information Intact Details: 13051094.00000 9271184.00000 13290048.00000	
291 ft. 3 East < 1/8 0.039 mi. 204 ft. Relative: Higher Actual:	WILSHIRE PAINT CO 701 & 712 FULTON ST FRESNO, CA 93721 CERC-NFRAP: Site ID: Federal Facility: NPL Status: Non NPL Status: CERCLIS-NFRAP Site Co Contact Sequence ID: Person ID: Contact Sequence ID: Person ID: Contact Sequence ID:	0901265 Not a Federal Facility Not on the NPL NFRAP-Site does not qualify for the NPL based on existing information Intact Details: 13051094.00000 9271184.00000 13290048.00000 13295643.00000	

B4

ESE

< 1/8

0.068 mi. 357 ft.

MAP FINDINGS

Database(s)

EDR ID Number EPA ID Number

WILSHIRE PAINT CO (Continu	ed)	1004654693
Date Started: Date Completed: Priority Level:	/ / 04/01/86 Not reported	
Action: Date Started: Date Completed: Priority Level:	ARCHIVE SITE / / 11/01/86 Not reported	
Action: Date Started: Date Completed: Priority Level:	PRELIMINARY ASSESSMENT / / 11/01/86 NFRAP-Site does not qualify for the NPL based on existing information	
760 FULTON ST FRESNO, CA 93721	EDR US Hist Auto Stat	1015627490 N/A
Site 1 of 8 in cluster B EDR Historical Auto Stations:		

Relative: Higher Actual: 291 ft.	EDR Historical Auto Statio Name: Year: Address:	ons: DOWNTOWN AUTO CARE 1999 760 FULTON ST
291 ft.	Name: Year: Address:	DOWNTOWN AUTO CARE 2000 760 FULTON ST
	Name: Year: Address:	DOWNTOWN AUTO CARE 2001 760 FULTON ST
	Name: Year: Address:	DOWNTOWN AUTO CARE 2002 760 FULTON ST
	Name: Year: Address:	DOWNTOWN AUTO CARE 2003 760 FULTON ST
	Name: Year: Address:	DOWNTOWN AUTO CARE 2005 760 FULTON ST
	Name: Year: Address:	DOWNTOWN AUTO CARE 2006 760 FULTON ST
	Name: Year: Address:	DOWNTOWN AUTO CARE 2007 760 FULTON ST
	Name: Year: Address:	DOWNTOWN AUTO CARE 2008 760 FULTON ST
	Name:	DOWNTOWN AUTO CARE

Database(s)

EDR ID Number EPA ID Number

1015627490

(Continued)	
Year:	2009
Address:	760 FULTON ST
Name:	DOWNTOWN AUTO CARE
Year:	2010
Address:	760 FULTON ST
Name:	DOWNTOWN AUTO CARE
Year:	2011
Address:	760 FULTON ST
Name:	DOWNTOWN AUTO CARE
Year:	2012
Address:	760 FULTON ST

B5 GOTTSCHALKS

вэ ESE < 1/8 0.068 mi.	760 FULTON MALL FRESNO, CA 93721	
357 ft.	Site 2 of 8 in cluster B	
Relative: Higher Actual: 291 ft.	Regulated By: Regulated ID: Cortese Code: SIC Code: Facility Phone: Mail To: Mailing Address: Mailing Address 2: Mailing City,St,Zip: Contact: Contact Phone: DUNs Number: EPA ID:	10001568 JTNKI D0013980 Not reported Not reported Not reported PO BOX Not reported FRESNO 93721 Not reported Not reported
	Status:	nactive
	SWEEPS UST: Status: Comp Number: Number: Board Of Equalization Referral Date: Action Date: Created Date: Tank Status: Owner Tank Id: Swrcb Tank Id: Actv Date: Capacity: Tank Use: Stg: Content:	Not reported 13980 Not reported : 44-003752 Not reported Not reported Not reported Not reported Not reported 10-000-013980-000001 Not reported 500 OIL WASTE WASTE OIL

Number Of Tanks:

3

CA FID UST S101630133 SWEEPS UST N/A

MAP FINDINGS

Database(s)

EDR ID Number EPA ID Number

GOTTSCHALKS (Continued)

Status:	Not reported
Comp Number:	13980
Number:	Not reported
Board Of Equalization:	44-003752
Referral Date:	Not reported
Action Date:	Not reported
Created Date:	Not reported
Tank Status:	Not reported
Owner Tank Id:	Not reported
Swrcb Tank Id:	10-000-013980-000002
Actv Date:	Not reported
Capacity:	1000
Tank Use:	M.V. FUEL
Stg:	PRODUCT
Content:	PRM UNLEADED
Number Of Tanks:	Not reported
Status:	Not reported
Comp Number:	13980
Number:	Not reported
Board Of Equalization:	44-003752
Referral Date:	Not reported
Action Date:	Not reported
Created Date:	Not reported
Tank Status:	Not reported
Owner Tank Id:	Not reported
Swrcb Tank Id:	10-000-013980-000003
Actv Date:	Not reported
Capacity:	1000
Tank Use:	M.V. FUEL
Stg:	PRODUCT
Content:	REG UNLEADED
Number Of Tanks:	Not reported
	Not reported

B6 ESE < 1/8 0.068 mi. 357 ft.	PARNELLI JONES-STORE #47 760 FULTON ST FRESNO, CA 93721 Site 3 of 8 in cluster B	
357 IL.	Site 5 01 8 in cluster B	
Relative:	CUPA FRESNO:	
Higher	Region:	FRESNO
-	Facility ID:	FA0268384
Actual:	Cross Street:	Not reported
291 ft.	APM Number:	Not reported
	CERS Id:	Not reported
	SWIS Number:	Not reported
	GIS Latitude:	Not reported
	GIS Longitude:	Not reported
	Program Element:	UST REMOVAL/CLOSURE W/3 TANKS
	Region:	FRESNO
	Facility ID:	FA0268384
	Cross Street:	Not reported
	APM Number:	Not reported
	CERS Id:	Not reported
	SWIS Number:	Not reported
	GIS Latitude:	Not reported

ntinued)

S101630133

CUPA Listings S104869000 N/A

Database(s)

EDR ID Number EPA ID Number

PARNELLI JONES-STORE #47 (Continued)

Type of Fuel:

Leak Detection:

Tank Construction: 1/4 inches

UNLEADED

Stock Inventor

GIS Longitude:	Not reported
Program Element:	HAZARDOUS WASTE GENERATOR (SQG)
Region:	FRESNO
Facility ID:	FA0268384
Cross Street:	Not reported
APM Number:	Not reported
CERS Id:	Not reported
SWIS Number:	Not reported
GIS Latitude:	Not reported
GIS Longitude:	Not reported
Program Element:	HAZ MAT DISCLOSURE-BELOW REPORTING QUANTITY

B7 ESE < 1/8 0.068 mi.	GOTTSCHALKS AUTO (760 FULTON ST FRESNO, CA 93718	ENTER	HIST UST	U001592335 N/A
357 ft.	Site 4 of 8 in cluster B			
357 ft. Relative: Higher Actual: 291 ft.	Site 4 of 8 in cluster B HIST UST: Region: Facility ID: Facility Type: Other Type: Total Tanks: Contact Name: Telephone: Owner Name: Owner Address: Owner Address: Owner City,St,Zip: Tank Num: Container Num: Year Installed: Tank Capacity: Tank Used for: Type of Fuel: Tank Construction: Leak Detection: Tank Num: Container Num:	STATE 00000013980 Other TBA TIRE CENTER 0003 FRANK RUEGERO 2092379178 E. GOTTSCHALKS CO. INC. P.O. BOX 1872 FRESNO, CA 93718 001 1-001 1979 00000500 WASTE WASTE OIL 1/4 inches None 002 1-003		
	Year Installed: Tank Capacity: Tank Used for: Type of Fuel: Tank Construction: Leak Detection: Tank Num: Container Num: Year Installed: Tank Capacity: Tank Used for:	1982 00010000 PRODUCT REGULAR 1/4 inches Stock Inventor 003 1-002 1982 00001000 PRODUCT		

			7	
Map ID Direction		MAP FINDINGS		
Distance	0.14			EDR ID Number
Elevation	Site		Database(s)	EPA ID Number
B8 ESE < 1/8 0.068 mi.	VARTANIAN J G 818 FULTON ST FRESNO, CA		EDR US Hist Cleaners	1009190770 N/A
359 ft.	Site 5 of 8 in cluster B			
Relative: Higher	EDR Historical Cleaners: Name: Year:	VARTANIAN J G 1937		
Actual: 291 ft.	Туре:	CLOTHES PRESSERS AND CLEANERS		
B9 ESE < 1/8 0.080 mi.	GOODYEAR TIRE 745 FULTON FRESNO, CA 93721		CUPA Listings	S106175441 N/A
425 ft.	Site 6 of 8 in cluster B			
Relative: Higher	CUPA FRESNO: Region: Facility ID:	FRESNO FA0266885		
Actual: 291 ft.	Cross Street: APM Number: CERS Id: SWIS Number: GIS Latitude: GIS Longitude: Program Element:	Not reported Not reported Not reported Not reported Not reported UST REMOVAL/CLOSURE W/1 TANK		
C10 South < 1/8 0.082 mi. 434 ft.	PERACCHI J D 761 BROADWAY FRESNO, CA Site 1 of 5 in cluster C	E	EDR US Hist Auto Stat	1009074789 N/A
Relative: Higher	EDR Historical Auto Static Name:	PERACCHI J D		
Actual: 291 ft.	Year: Type:	1947 GASOLINE AND OIL SERVICE STATIONS		
B11 ESE < 1/8 0.083 mi. 437 ft.	ARCHIVES RECORD STOR 742 FULTON FRESNO, CA 93721 Site 7 of 8 in cluster B	AGE	LUST CUPA Listings	S106174622 N/A
Relative:	LUST:			
Higher	Region:	STATE T0601900385		
Actual: 291 ft.	Global Id: Latitude: Longitude: Case Type: Status: Status Date: Lead Agency: Case Worker: Local Agency: RB Case Number:	T0601900385 36.7314331 -119.7871946 LUST Cleanup Site Open - Site Assessment 09/04/1992 CENTRAL VALLEY RWQCB (REGION 5F KDJ Not reported 5T10000394)	

Database(s)

EDR ID Number EPA ID Number

ARCHIVES RECORD STORAGE (Continued)

S106174622

Fi Po	OC Case Number: ile Location: Potential Media Affect: Potential Contaminants of Concern:	FA0268373 Regional Board Under Investigation Diesel
	Site History:	The case was opened following an unauthorized release from an underground storage tank system at the subject site. Corrective action is underway as directed by the CVRWQCB. Corrective action may consist of preliminary site investigation, planning and implementation of remedial action, verification monitoring, or a combination thereof. A summary of the site history is available by clicking on either the "Cleanup Status History", "Regulatory Activities" or the "Site Maps/Documents" tab. For a complete site history the case file at the CVRWQCB should be consulted.

Click here to access the California GeoTracker records for this facility:

Contact:

Global Id:	T0601900385
Contact Type:	Regional Board Caseworker
Contact Name:	KENNETH D. JONES
Organization Name:	CENTRAL VALLEY RWQCB (REGION 5F)
Address:	1685 E STREET
City:	FRESNO
Email:	kjones@waterboards.ca.gov
Phone Number:	Not reported
Regulatory Activities: Global Id: Action Type: Date: Action:	T0601900385 ENFORCEMENT 05/13/2009 Staff Letter
Global Id:	T0601900385
Action Type:	ENFORCEMENT
Date:	03/05/2008
Action:	File review
Global Id:	T0601900385
Action Type:	RESPONSE
Date:	02/25/2009
Action:	Other Workplan
Global Id:	T0601900385
Action Type:	ENFORCEMENT
Date:	03/10/2010
Action:	Staff Letter
Global Id:	T0601900385
Action Type:	RESPONSE
Date:	09/14/2009
Action:	Other Report / Document
Global Id:	T0601900385
Action Type:	ENFORCEMENT
Date:	11/25/2008
Action:	Staff Letter

Database(s)

EDR ID Number EPA ID Number

ARCHIVES RECORD STORAGE (Continued)

TIVES RECORD STORAGE (COIL	inacaj
Global Id:	T0601900385
	Other
Action Type:	
Date:	01/01/1950
Action:	Leak Reported
Global Id:	T0601900385
Action Type:	RESPONSE
Date:	12/09/2008
Action:	Preliminary Site Assessment Report
Action.	Freiminary Site Assessment Report
Global Id:	T0601900385
Action Type:	RESPONSE
Date:	09/15/2008
Action:	Preliminary Site Assessment Workplan
Global Id:	T0601900385
Action Type:	RESPONSE
Date:	09/15/2008
Action:	Other Report / Document
Global Id:	T0601900385
Action Type:	ENFORCEMENT
Date:	02/22/2008
Action:	Referral to Regional Board
Action.	Referratio Regional Board
Global Id:	T0601900385
Action Type:	ENFORCEMENT
Date:	01/05/2012
Action:	Notice of Violation
Olahalud	T0004000005
Global Id:	T0601900385
Action Type:	RESPONSE
Date:	02/06/2012
Action:	Correspondence
Global Id:	T0601900385
Action Type:	ENFORCEMENT
Date:	05/13/2008
Action:	Technical Correspondence / Assistance / Other
Global Id:	T0601900385
Action Type:	Other
Date:	01/01/1950
Action:	Leak Discovery
Clabal Idi	T0601000285
Global Id:	T0601900385
Action Type:	RESPONSE
Date:	05/20/2010
Action:	Corrective Action Plan / Remedial Action Plan
Global Id:	T0601900385
Action Type:	ENFORCEMENT
Date:	09/09/2008
Action:	Staff Letter
Global Id:	T0601900385
Action Type:	Other

S106174622

TC3603526.2s Page 15

Database(s)

	ARCHIVES RECORD STORAGE (Continued)				S106174622	
	Date: Action:		01/01/1950 Leak Stopped			
	CUPA FRESNO: Region: Facility ID: Cross Street: APM Number: CERS Id: SWIS Number: GIS Latitude: GIS Longitude: Program Elemen Region: Facility ID: Cross Street: APM Number: CERS Id: SWIS Number: GIS Latitude: GIS Longitude: Program Elemen		FRESNO FA0268373 Not reported 468-256-08 Not reported Not reported Not reported UST REMOVAL/CLOSURE W/1 TANK FRESNO FA0268373 Not reported 468-256-08 Not reported Not reported Not reported Not reported Not reported Not reported Not reported Not reported CONTAMINATED UST SITE/RWQCB LEAD AGENCY			
B12 ESE < 1/8 0.083 mi. 437 ft. Relative: Higher Actual: 291 ft.	ARCHIVES RECORD 742 FULTON ST FRESNO, CA 93721 Site 8 of 8 in cluster 1 CORTESE: Region: Facility County C Reg By:	В	CORTESE 10 LTNKA	HIST CORTESE LUST CA FID UST SWEEPS UST	S101581369 N/A	
231 11.	Reg Id: LUST REG 5: Region: Status: Case Number: Case Type: Substance: Staff Initials: Lead Agency: Program: MTBE Code:	5 Leak being 5T1000039 Undefined DIESEL JDW Regional LUST N/A				
	CA FID UST: Facility ID: Regulated By: Regulated ID: Cortese Code: SIC Code: Facility Phone: Mail To:	1000035 UTNKI Not repo Not repo Not repo Not repo	orted orted orted orted			

Database(s)

EDR ID Number EPA ID Number

RCHIVES RECORD STO	ORAGE (Continued)
Mailing Address: Mailing Address 2: Mailing City,St,Zip: Contact: Contact Phone: DUNs Number: NPDES Number: EPA ID: Comments: Status:	103 S ACADEMY Not reported FRESNO 93721 Not reported Not reported Not reported Not reported Not reported Not reported Inactive
SWEEPS UST: Status: Comp Number: Number: Board Of Equalization Referral Date: Action Date: Created Date: Tank Status: Owner Tank Id: Swrcb Tank Id: Actv Date: Capacity:	Not reported 2882 Not reported Not reported Not reported Not reported Not reported Not reported Not reported 10-000-002882-000001 Not reported 300

Tank Use:

Number Of Tanks:

Stg: Content:

755 BROADWAY

Site History:

C13

South

S101581369

< 1/8 0.087 mi.	FRESNO, CA 93721	
461 ft.	Site 2 of 5 in cluster C	
Relative:	LUST:	
Higher	Region:	STATE
-	Global Id:	T0601989283
Actual:	Latitude:	36.7309129
291 ft.	Longitude:	-119.7887012
	Case Type:	LUST Cleanup Site
	Status:	Completed - Case Closed
	Status Date:	10/06/2004
	Lead Agency:	FRESNO COUNTY
	Case Worker:	STR
	Local Agency:	FRESNO COUNTY
	RB Case Number:	5T10000837
	LOC Case Number:	FA0277130
	File Location:	Not reported
	Potential Media Affect:	Soil

UNKNOWN PRODUCT

Not reported

BROADWAY FURNITURE PARKING LOT (FORMER SERVICE STATION)

1

Click here to access the California GeoTracker records for this facility:

Not reported

Contact:	
Global Id:	T0601989283
Contact Type:	Local Agency Caseworker

Potential Contaminants of Concern: Gasoline, Diesel

LUST

CUPA Listings

S106487465

N/A

EDR ID Number Database(s) EPA ID Number

Contact Name:	STEVEN T RHODES	
Organization Name:	FRESNO COUNTY	
Address:	P O BOX 11867	
City:	FRESNO	
Email:	srhodes@co.fresno.ca.us	
Phone Number:	Not reported	
Regulatory Activities:		
Global Id:	T0601989283	
Action Type:	Other	
Date:	01/01/1950	
Action:	Leak Reported	
Global Id:	T0601989283	
Action Type:	ENFORCEMENT	
Date:	10/06/2004	
Action:	Closure/No Further Action Letter	
Global Id:	T0601989283	
Action Type:	REMEDIATION	
Date:	01/01/1950	
Action:	Not reported	
Global Id:	T0601989283	
Action Type:	Other	
Date:	01/01/1950	
Action:	Leak Discovery	
CUPA FRESNO:	525010	
Region:	FRESNO	
Facility ID:	FA0277130	
Cross Street:	Not reported	
APM Number:	468-286-03	
CERS Id: SWIS Number:	Not reported	
	Not reported	
GIS Latitude:	Not reported Not reported	
GIS Longitude: Program Element:	MISCELLANEOUS SITE ASSESSMENT	
Region:	FRESNO	
Facility ID:	FA0277130	
Cross Street:	Not reported	
APM Number:	468-286-03	
CERS Id:	Not reported	
SWIS Number:	Not reported	
GIS Latitude:	Not reported	
GIS Longitude:	Not reported	
Program Element:	FORMER CONTAMINATED SITE/NO FURTHER ACTION	

7465

Map ID Direction		MAP FINDINGS		
Distance				EDR ID Number
Elevation	Site		Database(s)	EPA ID Number

C14 South < 1/8 0.087 mi.	LYNCH S SHELL SEF 755 BROADWAY ST FRESNO, CA	r	EDR US Hist Auto Stat	1009076363 N/A
461 ft.	Site 3 of 5 in cluster	C		
Relative: Higher	EDR Historical Auto Name: Year:	LYNCH S SHELL SERVICE 1958		
Actual: 291 ft.	Type:	GASOLINE STATIONS		
	Name: Year: Type:	_YNCH S SHELL SERVICE 1965 GASOLINE STATIONS		
C15 South < 1/8 0.087 mi. 461 ft.	BROADWAY FURNIT 755 BROADWAY FRESNO, CA 93721 Site 4 of 5 in cluster (URE PARKING LOT (FORMER SERVICE STA	LUST	S106567719 N/A
		-		
Relative: Higher	LUST REG 5: Region: Status:	5 Case Closed		
Actual: 291 ft.	Case Number: Case Type: Substance: Staff Initials: Lead Agency: Program: MTBE Code:	5T10000837 Soil only Not reported DAM Local LUST N/A		
D16 SE < 1/8 0.096 mi.	MISSIRLIAN LEON 727 FULTON ST FRESNO, CA		EDR US Hist Auto Stat	1009076372 N/A
506 ft.	Site 1 of 4 in cluster	D		
Relative:	EDR Historical Auto	o Stations:		
Higher	Name:	MISSIRLIAN LEON		
Actual	Year:			
Actual: 291 ft.	Type:	AUTOMOBILE REPAIRING		
	Name:	MISSIRLIAN LEON		
	Year:			
	Туре:	AUTOMOBILE REPAIRING		
	Name:	MISSIRLIAN LEON		
	Year:	1965		
	Type:	AUTOMOBILE REPAIRING		
	Name:	MISSIRLIAN LEON		
	Year:	1970		
	Type:	AUTOMOBILE REPAIRING		

Map ID		MAP FINDINGS		
Direction Distance Elevation	Site	ц	Database(s)	EDR ID Number EPA ID Number
	MISSIRLIAN LEON (Con	tinued)		1009076372
	Name:	PARKING LOT		
	Year: Type:	1980 AUTOMOBILE REPAIRING		
047				4000445005
C17 South < 1/8 0.096 mi.	ACME RADIATOR CO 740 BROADWAY ST FRESNO, CA		EDR US Hist Auto Stat	1009115335 N/A
508 ft.	Site 5 of 5 in cluster C			
Relative:	EDR Historical Auto Sta	ations:		
Higher	Name:	ACME RADIATOR CO		
Actual: 292 ft.	Year: Type:	1958 AUTOMOBILE RADIATOR REPAIRING		
E18 NE < 1/8	WESLEY L C 835 VAN NESS AVE FRESNO, CA		EDR US Hist Auto Stat	1009076828 N/A
0.098 mi. 519 ft.	Site 1 of 7 in cluster E			
Relative:	EDR Historical Auto Sta	ations:		
Higher	Name:	BRAMHALL G A		
Actual:	Year: Type:	1927 AUTOMOBILE GARAGES		
292 ft.				
	Name: Year:	BELCHER 0 J FRIANT BENKERT 1932		
	Type:	AUTOMOBILE GARAGES		
	Name: Year:	HOEFFLER CHAS 1937		
	Туре:	AUTOMOBILE REPAIRING		
	Nome			
	Name: Year:	WESLEY L C 1937		
	Туре:	AUTOMOBILE GARAGES		
	Name:	WESLEY L C		
	Year:	1942		
	Type:	AUTOMOBILE GARAGES		
	Name:	BEARD R E		
	Year:	1947		
	reall			
	Туре:	AUTOMOBILE GARAGES		
		AUTOMOBILE GARAGES		
	Туре:			

Map ID Direction		MAP FINDINGS		
Distance				EDR ID Number
Elevation	Site		Database(s)	EPA ID Number

E19 NE < 1/8 0.099 mi.	CALIFORNIAN VALET SER 843 VAN NESS AVE FRESNO, CA	VICE EI	DR US Hist Cleaners	1009183544 N/A
523 ft.	Site 2 of 7 in cluster E			
Relative: Higher Actual:	EDR Historical Cleaners: Name: Year: Type:	REHN H C 1942 CLOTHES PRESSERS AND CLEANERS		
292 ft.	Name: Year: Type: Name: Year: Type: Name: Year: Type: Name: Year: Type:	SIMON O V MRS 1947 CLOTHES PRESSERS AND CLEANERS CALIFORNIA VALET SERVICE 1958 CLEANERS AND DYERS CALIFORNIAN VALET SERVICE 1962 CLEANERS AND DYERS CALIFORNIAN VALET SERVICE 1965 CLEANERS AND DYERS		
F20 ENE < 1/8 0.100 mi. 527 ft.	T-MOBILE CELL SITE SCO 803 VAN NESS AVE FRESNO, CA 93721 Site 1 of 5 in cluster F	8734A	CUPA Listings EMI	S106920486 N/A
Relative: Higher	CUPA FRESNO: Region:	FRESNO		
Actual: 292 ft.	Facility ID: Cross Street: APM Number: CERS Id: SWIS Number: GIS Latitude: GIS Longitude: Program Element:	FA0281522 Not reported 468-255-11T Not reported Not reported Not reported Not reported HAZ MAT DISCLOSURE-BELOW REPORTING Q	UANTITY	
	EMI: Year: County Code: Air Basin: Facility ID: Air District Name: SIC Code:	2003 10 SJV 3884 SJU 4941	4505	

Air District Name:

Community Health Air Pollution Info System: Consolidated Emission Reporting Rule: Total Organic Hydrocarbon Gases Tons/Yr: Reactive Organic Gases Tons/Yr:

Carbon Monoxide Emissions Tons/Yr:

NOX - Oxides of Nitrogen Tons/Yr:

SOX - Oxides of Sulphur Tons/Yr:

SAN JOAQUIN VALLEY UNIFIED APCD

Not reported

Not reported

0 0

0

0

0

Database(s)

EDR ID Number EPA ID Number

T-MOBILE CELL SITE SCO8734A (Continued)

Particulate Matter Tons/Yr: 0 Part. Matter 10 Micrometers & Smllr Tons/Yr: 0 2004 Year: County Code: 10 Air Basin: SJV Facility ID: 3884 Air District Name: SJU SIC Code: 4941 Air District Name: SAN JOAQUIN VALLEY UNIFIED APCD Community Health Air Pollution Info System: Not reported Not reported Consolidated Emission Reporting Rule: Total Organic Hydrocarbon Gases Tons/Yr: 0.020808123 Reactive Organic Gases Tons/Yr: 0.001901862 Carbon Monoxide Emissions Tons/Yr: 0.005026351 NOX - Oxides of Nitrogen Tons/Yr: 0.063984086 SOX - Oxides of Sulphur Tons/Yr: 2.55787E-05 Particulate Matter Tons/Yr: 0.000428885 Part. Matter 10 Micrometers & Smllr Tons/Yr: 0.000426312 Year: 2005 County Code: 10 Air Basin: SJV Facility ID: 3884 Air District Name: SJU SIC Code: 4941 Air District Name: SAN JOAQUIN VALLEY UNIFIED APCD Community Health Air Pollution Info System: Not reported Consolidated Emission Reporting Rule: Not reported .0208081228346107221 Total Organic Hydrocarbon Gases Tons/Yr: Reactive Organic Gases Tons/Yr: .00190186242708342 Carbon Monoxide Emissions Tons/Yr: .00502635070112347 NOX - Oxides of Nitrogen Tons/Yr: .0639840859517937 SOX - Oxides of Sulphur Tons/Yr: .0000255787298083305 .0004288854763301569 Particulate Matter Tons/Yr: Part. Matter 10 Micrometers & Smllr Tons/Yr: .000426312163472176 Year: 2006 County Code: 10 SJV Air Basin: Facility ID: 3884 Air District Name: SJU SIC Code: 4941 SAN JOAQUIN VALLEY UNIFIED APCD Air District Name: Community Health Air Pollution Info System: Not reported Consolidated Emission Reporting Rule: Not reported Total Organic Hydrocarbon Gases Tons/Yr: .0208081228346107221 Reactive Organic Gases Tons/Yr: .00190186242708342 Carbon Monoxide Emissions Tons/Yr: .00502635070112347 NOX - Oxides of Nitrogen Tons/Yr: .0639840859517937 SOX - Oxides of Sulphur Tons/Yr: .0000255787298083305 Particulate Matter Tons/Yr: .0004288854763301569 Part. Matter 10 Micrometers & Smllr Tons/Yr: .000426312163472176 Year: 2007 County Code: 10 Air Basin: SJV

F21

ENE

< 1/8 0.100 mi. 529 ft.

Relative:

Higher

Actual:

292 ft.

E22

NE

< 1/8 0.100 mi. 530 ft.

Relative:

Higher

Actual: 292 ft.

MAP FINDINGS

EDR ID Number Database(s) **EPA ID Number**

T-MOBILE CELL SITE SCO8734A (Continued) S106920486 Facility ID: 3884 Air District Name: SJU 4941 SIC Code: Air District Name: SAN JOAQUIN VALLEY UNIFIED APCD Community Health Air Pollution Info System: Not reported Not reported Consolidated Emission Reporting Rule: Total Organic Hydrocarbon Gases Tons/Yr: .0208081228346107221 Reactive Organic Gases Tons/Yr: .00190186242708342 Carbon Monoxide Emissions Tons/Yr: .00502635070112347 NOX - Oxides of Nitrogen Tons/Yr: .0639840859517937 SOX - Oxides of Sulphur Tons/Yr: .0000255787298083305 Particulate Matter Tons/Yr: .0004288854763301569 Part. Matter 10 Micrometers & Smllr Tons/Yr: .000426312163472176 Year: 2007 County Code: 10 Air Basin: SJV Facility ID: 3884 Air District Name: SJU SIC Code: 9199 Air District Name: SAN JOAQUIN VALLEY UNIFIED APCD Community Health Air Pollution Info System: Not reported Consolidated Emission Reporting Rule: Not reported Total Organic Hydrocarbon Gases Tons/Yr: .0037703369541350437 Reactive Organic Gases Tons/Yr: .000344608797607943 Carbon Monoxide Emissions Tons/Yr: .00162999738868559 NOX - Oxides of Nitrogen Tons/Yr: .0118705999176018 SOX - Oxides of Sulphur Tons/Yr: .0000079229999450035 Particulate Matter Tons/Yr: .0000294221325925508 Part. Matter 10 Micrometers & Smllr Tons/Yr: .0000292455997969955 THOMAS E H **EDR US Hist Auto Stat** 1009074910 801 VAN NESS AV N/A FRESNO, CA Site 2 of 5 in cluster F EDR Historical Auto Stations: Name: THOMAS E H Year: 1947 GASOLINE AND OIL SERVICE STATIONS Type: 1009076817 **BRAMHALL G A EDR US Hist Auto Stat** 838 VAN NESS AVE N/A FRESNO, CA Site 3 of 7 in cluster E EDR Historical Auto Stations: BRAMHALL G A Name: 1937 Year:

Type:	AUTOMOBILE GARAGES
Name: Year:	GOLDEN WEST GARAGE 1942
Type:	AUTOMOBILE GARAGES

Database(s)

	BRAMHALL G A (Continue	d)	1009076817
	Name: Year: Type:	GOLDEN WEST GARAGE 1947 AUTOMOBILE GARAGES	
E23 ENE < 1/8 0.101 mi. 532 ft.	TUTELIAN & COMPANY 812 VAN NESS AVE FRESNO, CA 93721 Site 4 of 7 in cluster E	LUST CUPA Listings	S109348737 N/A
0.101 ml. 532 ft. Relative: Higher Actual: 292 ft.	LUST: Region: Global Id: Latitude: Longitude: Case Type: Status: Status Date: Lead Agency: Case Worker: Local Agency: RB Case Number: LOC Case Number: File Location: Potential Media Affect: Potential Contaminants Site History:	STATE T1000001303 36.733202 -119.786743 LUST Cleanup Site Completed - Case Closed 04/14/2010 CENTRAL VALLEY RWQCB (REGION 5F) WWG FRESNO COUNTY 5T10000902 Not reported Regional Board Aquifer used for drinking water supply, Soil of Concern: Heating Oil / Fuel Oil Sample results from beneath the underground storage tank indicate that an unauthorized release of fuel oil petroleum hydrocarbons occurred. Jurisdiction for clean up oversight belongs to the Regional Water Quality Control Board, Central Valley Region, Fresno office. The case will be referred to the Board as soon as possible for further action.	
	Click here to access the Contact: Global Id: Contact Type: Contact Name: Organization Name: Address: City: Email: Phone Number:	e California GeoTracker records for this facility: T10000001303 Regional Board Caseworker JOHN WHITING CENTRAL VALLEY RWQCB (REGION 5F) 1685 E STREET FRESNO jwhiting@waterboards.ca.gov Not reported	
	Regulatory Activities: Global Id: Action Type: Date: Action: Global Id: Action Type: Date: Action: Global Id: Action Type:	T10000001303 ENFORCEMENT 07/23/2009 Referral to Regional Board T10000001303 RESPONSE 12/10/2008 Tank Removal Report / UST Sampling Report T10000001303	

EDR ID Number Database(s) **EPA ID Number**

TUTELIAN & COMPANY (Continued)

ELIAN & COMPANY (Continued)	
Date:	02/11/2010
Action:	Technical Correspondence / Assistance / Other
Global Id:	T1000001303
Action Type:	ENFORCEMENT
Date:	12/07/2009
Action:	Staff Letter
Action.	
	T 10000001000
Global Id:	T1000001303
Action Type:	RESPONSE
Date:	01/04/2010
Action:	Other Report / Document
Global Id:	T1000001303
Action Type:	RESPONSE
Date:	04/07/2010
Action:	Risk Assessment Report
Global Id:	T1000001303
Action Type:	ENFORCEMENT
Date:	07/22/2009
Action:	Unauthorized Release Form
Global Id:	T1000001303
Action Type:	Other
Date:	01/01/1950
Action:	Leak Reported
	Louit Reported
Global Id:	T1000001303
Action Type:	Other
Date:	01/01/1950
Action:	Leak Stopped
Global Id:	T1000001303
Action Type:	ENFORCEMENT
Date:	11/14/2008
Action:	Site Visit / Inspection / Sampling
Global Id:	T1000001303
Action Type:	ENFORCEMENT
Date:	04/14/2010
Action:	Closure/No Further Action Letter
Global Id:	T1000001303
Action Type:	ENFORCEMENT
Date:	08/12/2009
Action:	File review
Global Id:	T1000001303
Action Type:	ENFORCEMENT
Date:	09/29/2009
Action:	Staff Letter
Clabalist	T10000001000
Global Id:	T1000001303
Action Type:	RESPONSE
Date:	02/02/2010
Action:	Preliminary Site Assessment Workplan
	. '

S109348737

MAP FINDINGS

Database(s)

	TUTELIAN & COMPANY (C	Continued)	S109348737
	Global Id:	T1000001303	
	Action Type:	Other	
	Date:	01/01/1950	
	Action:	Leak Discovery	
	CUPA FRESNO:		
	Region:	FRESNO	
	Facility ID:	FA0280879	
	Cross Street:	Not reported	
	APM Number:	468-252-05	
	CERS Id: SWIS Number:	Not reported	
	GIS Latitude:	Not reported Not reported	
	GIS Longitude:	Not reported	
	Program Element:	UST REMOVAL/CLOSURE W/1 TANK	
	Region:	FRESNO	
	Facility ID:	FA0280879	
	Cross Street:	Not reported	
	APM Number:	468-252-05	
	CERS Id:	Not reported	
	SWIS Number:	Not reported	
	GIS Latitude: GIS Longitude:	Not reported Not reported	
	Program Element:	FORMER CONTAMINATED SITE/NO FURTHER ACTION	
E24 NE < 1/8 0.101 mi. 534 ft.	HOONANIAN CARNEY 844 VAN NESS AVE FRESNO, CA Site 5 of 7 in cluster E	EDR US Hist Cleaners	1009183426 N/A
NE < 1/8 0.101 mi.	844 VAN NESS AVE FRESNO, CA Site 5 of 7 in cluster E EDR Historical Cleaners: Name:	HOONANIAN CARNEY	
NE < 1/8 0.101 mi. 534 ft. Relative: Higher	844 VAN NESS AVE FRESNO, CA Site 5 of 7 in cluster E EDR Historical Cleaners: Name: Year:	HOONANIAN CARNEY 1942	
NE < 1/8 0.101 mi. 534 ft. Relative:	844 VAN NESS AVE FRESNO, CA Site 5 of 7 in cluster E EDR Historical Cleaners: Name:	HOONANIAN CARNEY	
NE < 1/8 0.101 mi. 534 ft. Relative: Higher Actual:	844 VAN NESS AVE FRESNO, CA Site 5 of 7 in cluster E EDR Historical Cleaners: Name: Year:	HOONANIAN CARNEY 1942	
NE < 1/8 0.101 mi. 534 ft. Relative: Higher Actual:	844 VAN NESS AVE FRESNO, CA Site 5 of 7 in cluster E EDR Historical Cleaners: Name: Year: Type: Name: Year:	HOONANIAN CARNEY 1942 CLOTHES PRESSERS AND CLEANERS HOONANIAN CARNEY 1947	
NE < 1/8 0.101 mi. 534 ft. Relative: Higher Actual:	844 VAN NESS AVE FRESNO, CA Site 5 of 7 in cluster E EDR Historical Cleaners: Name: Year: Type: Name:	HOONANIAN CARNEY 1942 CLOTHES PRESSERS AND CLEANERS HOONANIAN CARNEY	
NE < 1/8 0.101 mi. 534 ft. Relative: Higher Actual: 292 ft. 292 ft. E25 NNE < 1/8 0.104 mi. 548 ft. Relative:	844 VAN NESS AVE FRESNO, CA Site 5 of 7 in cluster E EDR Historical Cleaners: Name: Year: Type: Name: Year: Type: FC BLDG/MAINT PARKING 862 VAN NESS FRESNO, CA 93702 Site 6 of 7 in cluster E CUPA FRESNO:	HOONANIAN CARNEY 1942 CLOTHES PRESSERS AND CLEANERS HOONANIAN CARNEY 1947 CLOTHES PRESSERS AND CLEANERS GARAGE CUPA Listings	
NE < 1/8 0.101 mi. 534 ft. Relative: Higher Actual: 292 ft. 292 ft. E25 NNE < 1/8 0.104 mi. 548 ft.	844 VAN NESS AVE FRESNO, CA Site 5 of 7 in cluster E EDR Historical Cleaners: Name: Year: Type: Name: Year: Type: FC BLDG/MAINT PARKING 862 VAN NESS FRESNO, CA 93702 Site 6 of 7 in cluster E CUPA FRESNO: Region:	HOONANIAN CARNEY 1942 CLOTHES PRESSERS AND CLEANERS HOONANIAN CARNEY 1947 CLOTHES PRESSERS AND CLEANERS GARAGE CUPA Listings	N/A S106175224
NE < 1/8 0.101 mi. 534 ft. Relative: Higher Actual: 292 ft. 292 ft. E25 NNE < 1/8 0.104 mi. 548 ft. Relative:	844 VAN NESS AVE FRESNO, CA Site 5 of 7 in cluster E EDR Historical Cleaners: Name: Year: Type: Name: Year: Type: FC BLDG/MAINT PARKING 862 VAN NESS FRESNO, CA 93702 Site 6 of 7 in cluster E CUPA FRESNO:	HOONANIAN CARNEY 1942 CLOTHES PRESSERS AND CLEANERS HOONANIAN CARNEY 1947 CLOTHES PRESSERS AND CLEANERS GARAGE CUPA Listings	N/A S106175224
NE < 1/8 0.101 mi. 534 ft. Relative: Higher Actual: 292 ft. 292 ft. E25 NNE < 1/8 0.104 mi. 548 ft. Relative: Higher	844 VAN NESS AVE FRESNO, CA Site 5 of 7 in cluster E EDR Historical Cleaners: Name: Year: Type: Name: Year: Type: FC BLDG/MAINT PARKING 862 VAN NESS FRESNO, CA 93702 Site 6 of 7 in cluster E CUPA FRESNO: Region: Facility ID:	HOONANIAN CARNEY 1942 CLOTHES PRESSERS AND CLEANERS HOONANIAN CARNEY 1947 CLOTHES PRESSERS AND CLEANERS GARAGE CUPA Listings	N/A S106175224
NE < 1/8 0.101 mi. 534 ft. Relative: Higher Actual: 292 ft. E25 NNE < 1/8 0.104 mi. 548 ft. Relative: Higher Actual:	844 VAN NESS AVE FRESNO, CA Site 5 of 7 in cluster E EDR Historical Cleaners: Name: Year: Type: Name: Year: Type: FC BLDG/MAINT PARKING 862 VAN NESS FRESNO, CA 93702 Site 6 of 7 in cluster E CUPA FRESNO: Region: Facility ID: Cross Street: APM Number: CERS Id:	HOONANIAN CARNEY 1942 CLOTHES PRESSERS AND CLEANERS HOONANIAN CARNEY 1947 CLOTHES PRESSERS AND CLEANERS GARAGE CUPA Listings	N/A S106175224
NE < 1/8 0.101 mi. 534 ft. Relative: Higher Actual: 292 ft. E25 NNE < 1/8 0.104 mi. 548 ft. Relative: Higher Actual:	844 VAN NESS AVE FRESNO, CA Site 5 of 7 in cluster E EDR Historical Cleaners: Name: Year: Type: Name: Year: Type: FC BLDG/MAINT PARKING 862 VAN NESS FRESNO, CA 93702 Site 6 of 7 in cluster E CUPA FRESNO: Region: Facility ID: Cross Street: APM Number: CERS Id: SWIS Number:	HOONANIAN CARNEY 1942 CLOTHES PRESSERS AND CLEANERS HOONANIAN CARNEY 1947 CLOTHES PRESSERS AND CLEANERS GARAGE CUPA Listings	N/A S106175224
NE < 1/8 0.101 mi. 534 ft. Relative: Higher Actual: 292 ft. E25 NNE < 1/8 0.104 mi. 548 ft. Relative: Higher Actual:	844 VAN NESS AVE FRESNO, CA Site 5 of 7 in cluster E EDR Historical Cleaners: Name: Year: Type: Name: Year: Type: FC BLDG/MAINT PARKING 862 VAN NESS FRESNO, CA 93702 Site 6 of 7 in cluster E CUPA FRESNO: Region: Facility ID: Cross Street: APM Number: CERS Id:	HOONANIAN CARNEY 1942 CLOTHES PRESSERS AND CLEANERS HOONANIAN CARNEY 1947 CLOTHES PRESSERS AND CLEANERS GARAGE CUPA Listings	N/A S106175224

Map ID Direction		MAP FINDINGS		
Distance				EDR ID Number
Elevation	Site		Database(s)	EPA ID Number
	FC BLDG/MAINT PARKIN GIS Longitude:	G GARAGE (Continued) Not reported		S106175224
	Program Element:	UST REMOVAL/CLOSURE W/14 TANKS		
E26 NNE < 1/8 0.105 mi.	MORRIS R EARL REAR 862 VAN NESS AVE FRESNO, CA		EDR US Hist Auto Stat	1009076818 N/A
552 ft.	Site 7 of 7 in cluster E			
Relative:	EDR Historical Auto Stat	ions:		
Higher	Name:	COOK C C		
-	Year:			
Actual: 292 ft.	Туре:	GASOLINE AND OIL SERVICE STATIONS		
	Name:	HILLS & HUGHES		
	Year:	1937		
	Type:	AUTOMOBILE LAUNDRIES		
	Name:	RICHFIELD SUPER GARAGE		
	Year:	1937		
	Type:	AUTOMOBILE GARAGES		
	Name:	RICHFIELD SUPER GARAGE		
	Year:	1942		
	Туре:	AUTOMOBILE GARAGES		
	Name:	MORRIS R E		
	Year:	1942		
	Type:	AUTOMOBILE REPAIRING		
	Name:	HUGHES A N		
	Year:	1942		
	Type:	AUTOMOBILE LAUNDRIES		
	Name:	HUGHES F A		
	Year:	1947		
	Type:	AUTOMOBILE LAUNDRIES		
	Name:	RICHFIELD SUPER GARAGE		
	Year:	1947		
	Type:	AUTOMOBILE GARAGES		
	Name:	MORRIS R E		
	Year:	1947		
	Туре:	AUTOMOBILE REPAIRING		
	Name:	MORRIS R EARL REAR		
	Year:	1958		
	Туре:	AUTOMOBILE REPAIRING		

Map ID Direction		MAP FINDINGS]	
Distance Elevation	Site		Database(s)	EDR ID Number EPA ID Number
G27 SSE < 1/8 0.106 mi.	BASKINS AUTO SUPPLY 729 BROADWAY FRESNO, CA 93721		CUPA Listings	S104867715 N/A
560 ft.	Site 1 of 8 in cluster G			
Relative: Higher Actual: 292 ft.	CUPA FRESNO: Region: Facility ID: Cross Street: APM Number:	FRESNO FA0271552 Not reported Not reported		
	CERS Id: SWIS Number: GIS Latitude: GIS Longitude: Program Element:	Not reported Not reported Not reported Not reported HAZ MAT DISCLOSURE-BELOW REPORTING C	DUANTITY	
G28 SSE < 1/8	729 BROADWAY ST FRESNO, CA 93721	E	DR US Hist Auto Stat	1015618241 N/A
0.106 mi. 560 ft.	Site 2 of 8 in cluster G			
Relative: Higher Actual: 292 ft.	EDR Historical Auto Statio Name: Year: Address:	ons: BASKINS AUTO SUPPLY & UPHLSTRY 2001 729 BROADWAY ST		
	Name: Year: Address:	BASKIN AUTO SUPPLY 2002 729 BROADWAY ST		
	Name: Year: Address:	BASKIN AUTO SUPPLY 2003 729 BROADWAY ST		
	Name: Year: Address:	BASKIN AUTO UPHOLSTERY 2004 729 BROADWAY ST		
F29 ENE < 1/8 0.108 mi.	ALLEN & SPITZ 780 VAN NESS FRESNO, CA	E	DR US Hist Auto Stat	1009088582 N/A
568 ft.	Site 3 of 5 in cluster F			
Relative: Higher	EDR Historical Auto Statio Name: Year:	ons: ALLEN & SPITZ 1922		
Actual: 292 ft.	Туре:	AUTOMOBILE REPAIRERS		

Actual: 292 ft.

TC3603526.2s Page 28

Database(s)

D30 SE < 1/8 0.109 mi.	WILSHIRE PAINT CO 712 FULTON ST FRESNO, CA 93721	R	CRA-SQG	1008194340 CAC002558981
573 ft.	Site 2 of 4 in cluster D			
Relative: Higher Actual: 291 ft.	RCRA-SQG: Date form received by agency Facility name: Facility address: EPA ID: Mailing address: Contact: Contact address: Contact country: Contact telephone: Contact telephone: Contact email: EPA Region: Classification: Description:	 (:03/05/2004 WILSHIRE PAINT CO 712 FULTON ST FRESNO, CA 93721 CAC002558981 745 FULTON ST FRESNO, CA 93721 DARRELL EDWARDS Not reported Not reported Not reported (559) 240-8002 Not reported 09 Small Small Quantity Generator Handler: generates more than 100 and less than 1000 kg of h waste during any calendar month and accumulates less than hazardous waste at any time; or generates 100 kg or less of h waste during any calendar month, and accumulates more than 	6000 kg of hazardous	
	Owner/Operator Summary: Owner/operator name: Owner/operator address: Owner/operator country: Owner/operator telephone: Legal status: Owner/Operator Type: Owner/Op start date: Owner/Op end date:	hazardous waste at any time DARRELL EDWARDS 745 FULTON ST FRESNO, CA 93721 US Not reported Private Owner 01/15/1999 Not reported		
	Owner/operator name: Owner/operator address: Owner/operator country: Owner/operator telephone: Legal status: Owner/Operator Type: Owner/Op start date: Owner/Op end date: Handler Activities Summary: U.S. importer of hazardous w Mixed waste (haz. and radioa Recycler of hazardous waste: Transporter of hazardous waste:	ctive): No : No		
	Treater, storer or disposer of Underground injection activity On-site burner exemption: Furnace exemption:			

Database(s)

EDR ID Number EPA ID Number

ILSHIRE PAINT CO (Continue	ed) 1008194340
Used oil fuel burner:	No
Used oil processor:	No
User oil refiner:	No
Used oil fuel marketer to bu	rner: No
Used oil Specification marke	eter: No
Used oil transfer facility:	No
Used oil transporter:	No
Historical Generators:	
Date form received by agen	icy: 03/05/2004
Facility name:	WILSHIRE PAINT CO
Classification:	Large Quantity Generator
Hazardous Waste Summary:	
Waste code:	D001
Waste name:	IGNITABLE HAZARDOUS WASTES ARE THOSE WASTES WHICH HAVE A FLASHPOINT O
	LESS THAN 140 DEGREES FAHRENHEIT AS DETERMINED BY A PENSKY-MARTENS CLOSED CUP FLASH POINT TESTER. ANOTHER METHOD OF DETERMINING THE FLASH POINT OF A WASTE IS TO REVIEW THE MATERIAL SAFETY DATA SHEET, WHICH CAN BE OBTAINED FROM THE MANUFACTURER OR DISTRIBUTOR OF THE MATERIAL. LACQUER THINNER IS AN EXAMPLE OF A COMMONLY USED SOLVENT WHICH WOULD BE CONSIDERED AS IGNITABLE HAZARDOUS WASTE.
Waste code:	D002
Waste name:	A WASTE WHICH HAS A PH OF LESS THAN 2 OR GREATER THAN 12.5 IS CONSIDERED TO BE A CORROSIVE HAZARDOUS WASTE. SODIUM HYDROXIDE, A CAUSTIC SOLUTION WITH A HIGH PH, IS OFTEN USED BY INDUSTRIES TO CLEAN OR DEGREASE PARTS. HYDROCHLORIC ACID, A SOLUTION WITH A LOW PH, IS USED BY MANY INDUSTRIES TO CLEAN METAL PARTS PRIOR TO PAINTING. WHEN THESE CAUSTIC OR ACID SOLUTIONS BECOME CONTAMINATED AND MUST BE
	DISPOSED, THE WASTE WOULD BE A CORROSIVE HAZARDOUS WASTE.
Waste code:	D005
Waste name:	BARIUM
Waste code:	D007
Waste name:	CHROMIUM
Waste code:	D008
Waste name:	LEAD
Waste code:	F003
Waste name:	THE FOLLOWING SPENT NON-HALOGENATED SOLVENTS: XYLENE, ACETONE, ETHYL ACETATE, ETHYL BENZENE, ETHYL ETHER, METHYL ISOBUTYL KETONE, N-BUTYL ALCOHOL, CYCLOHEXANONE, AND METHANOL; ALL SPENT SOLVENT
	MIXTURES/BLENDS CONTAINING, BEFORE USE, ONLY THE ABOVE SPENT NON-HALOGENATED SOLVENTS; AND ALL SPENT SOLVENT MIXTURES/BLENDS CONTAINING, BEFORE USE, ONE OR MORE OF THE ABOVE NON-HALOGENATED SOLVENTS, AND, A TOTAL OF TEN PERCENT OR MORE (BY VOLUME) OF ONE OR MORE OF THOSE SOLVENTS LISTED IN F001, F002, F004, AND F005, AND STILL BOTTOMS FROM THE RECOVERY OF THESE SPENT SOLVENTS AND SPENT SOLVENT MIXTURES.
Waste code:	F005
Waste name:	THE FOLLOWING SPENT NON-HALOGENATED SOLVENTS: TOLUENE, METHYL ETHYL

THE FOLLOWING SPENT NON-HALOGENATED SOLVENTS: TOLUENE. METHYL ETHYL KETONE, CARBON DISULFIDE, ISOBUTANOL, PYRIDINE, BENZENE,

Map ID Direction			MAP F	INDINGS			
Distance							EDR ID Number
Elevation	Site					Database(s)	EPA ID Number
	WILSHIRE PAINT CO (Co	ontinued)					1008194340
				L, AND 2-NITROPROF			
				ORE USE, A TOTAL O THE ABOVE NON-HA			
		LIS	TED IN F001, F0	02, OR F004; AND ST VENTS AND SPENT S	ILL BOTTO	OMS FROM THE RE	
	Violation Status:	No	violations found				
H31 SSW	FRESNO STEAM LAUND	RY			EDR	US Hist Cleaners	1009190184
< 1/8	1830 INYO ST FRESNO, CA						N/A
0.109 mi.							
577 ft.	Site 1 of 3 in cluster H						
Relative: Higher	EDR Historical Cleaners Name: Year:		LAUNDRY				
Actual:	Туре:		IES STEAM				
291 ft.	Name:	FRESNO	STEAM LAUND	RY			
	Year:	1958					
	Type:	LAUNDR	IES				
G32 SSE	BROADWAY GARAGE 722 BROADWAY				EDR	US Hist Auto Stat	1009076830 N/A
< 1/8	FRESNO, CA						N/A
0.111 mi.							
588 ft.	Site 3 of 8 in cluster G						
Relative:	EDR Historical Auto Stat						
Higher	Name: Year:	1947	VAY GARAGE				
Actual:	Type:	AUTOMO	BILE GARAGES				
292 ft.							
G33 SSE	PEP BOYS #624 716 BROADWAY					CA FID UST	S101581544 N/A
33⊑ < 1/8	FRESNO, CA 93721						N/A
0.114 mi.							
603 ft.	Site 4 of 8 in cluster G						
Relative:	CA FID UST:	40004074					
Higher	•	10001971 UTNKA					
Actual:		00013452					
292 ft.		Not reported					
		Not reported 2092643029					
	-	Not reported					
		•	EGHENY AVE				
	Mailing Address 2:	Not reported					
	0,1	FRESNO 93					
		Not reported Not reported					
		Not reported					
	NPDES Number:	Not reported					
	EPA ID:	Not reported					

Map ID		MAP FINDINGS		
Direction Distance		ų		EDR ID Number
Elevation	Site		Database(s)	EPA ID Number
	PEP BOYS #624 (Conti	nued)		S101581544
	Comments: Status:	Not reported Active		
G34 SSE < 1/8 0.114 mi.	PEP BOYS #624 716 BROADWAY FRESNO, CA 93721		CUPA Listings SWEEPS UST	U003941078 N/A
603 ft.	Site 5 of 8 in cluster G			
Relative: Higher	CUPA FRESNO: Region: Facility ID:	FRESNO FA0169028		
Actual:	Cross Street:	INYO		
292 ft.	APM Number: CERS Id:	468-283-15 Not reported		
	SWIS Number:	Not reported		
	GIS Latitude:	Not reported		
	GIS Longitude: Program Element:	Not reported UST REMOVAL/CLOSURE W/1 TANK		
	Region:	FRESNO		
	Facility ID:	FA0169028		
	Cross Street:	INYO		
	APM Number:	468-283-15		
	CERS Id: SWIS Number:	Not reported		
	GIS Latitude:	Not reported Not reported		
	GIS Longitude:	Not reported		
	Program Element:	AUTO REPAIR/MAINTENANCE MODEL PLAN		
	Region:	FRESNO		
	Facility ID:	FA0169028		
	Cross Street:	INYO 468-283-15		
	APM Number: CERS Id:	Not reported		
	SWIS Number:	Not reported		
	GIS Latitude:	Not reported		
	GIS Longitude:	Not reported		
	Program Element:	HAZARDOUS WASTE GENERATOR (SQG)		
	Region:	FRESNO		
	Facility ID:	FA0169028		
	Cross Street: APM Number:	INYO 468-283-15		
	CERS Id:	Not reported		
	SWIS Number:	Not reported		
	GIS Latitude:	Not reported		
	GIS Longitude:	Not reported		
	Program Element:	UST REMOVAL/CLOSURE W/1 TANK		
	Region:	FRESNO		
	Facility ID:	FA0169028		
	Cross Street: APM Number:	INYO 468-283-15		
	CERS Id:	Approx 12 Not reported		
	SWIS Number:	Not reported		
	GIS Latitude:	Not reported		
	GIS Longitude:	Not reported		

Database(s)

EDR ID Number **EPA ID Number**

U003941078

PEP BOYS #624 (Continued)

```
Program Element:
```

USED OIL COLLECTION CENTER

SWEEPS UST:

Status:	Active
Comp Number:	13452
Number:	1
Board Of Equalization:	44-003742
Referral Date:	07-28-92
Action Date:	01-29-93
Created Date:	02-29-88
Tank Status:	A
Owner Tank Id:	Not reported
Swrcb Tank Id:	10-000-013452-000001
Actv Date:	07-28-92
Capacity:	550
Tank Use:	OIL
Stg:	W
Content:	WASTE OIL
Number Of Tanks:	1

G35 PEP BOYS-FRESNO #24 SSE 716 BROADWAY ST FRESNO, CA 93721 < 1/8

0.114 mi. 603 ft. Site 6 of 8 in cluster G HIST UST: **Relative:** Region: STATE Higher Facility ID: 0000013452 Actual: Facility Type: Other 292 ft. Other Type: WASTE TANK Total Tanks: 0002 Contact Name: DWAIN RAGSDALE 2137485751 Telephone: Owner Name: PEP BOYS-MANNY, MOE & JACK Owner Address: 1124 W. WASHINGTON BLVD. LOS ANGELES, CA 90015 Owner City, St, Zip: 001 Tank Num: Container Num: 1 Year Installed: Not reported 00000550 Tank Capacity: Tank Used for: WASTE Type of Fuel: WASTE OIL Tank Construction: Not reported Leak Detection: Visual Tank Num: 002 Container Num: 1 Year Installed: Not reported Tank Capacity: 00000550 Tank Used for: WASTE WASTE OIL Type of Fuel:

Tank Construction:

Leak Detection:

Not reported

Visual

HIST UST 1000105164

N/A

Map ID		MAP FINDINGS		
Direction Distance		Ч		EDR ID Number
Elevation	Site		Database(s)	EPA ID Number
G36 SSE < 1/8 0.115 mi.	BASKIN H 717 BROADWAY ST FRESNO, CA		EDR US Hist Auto Stat	1009077204 N/A
608 ft.	Site 7 of 8 in cluster G			
Relative: Higher	EDR Historical Auto Stati Name:	BASKIN H		
Actual: 292 ft.	Year: Type:	1932 AUTOMOBILE REPAIRING		
G37 SSE < 1/8 0.117 mi. 616 ft.	HEDY S BROADWAY SER 715 BROADWAY ST FRESNO, CA Site 8 of 8 in cluster G	VICE	EDR US Hist Auto Stat	1009078506 N/A
Relative:	EDR Historical Auto Stati	ons:		
Higher	Name: Year:	HEDY S BROADWAY SERVICE 1965		
Actual: 292 ft.	Туре:	GASOLINE STATIONS		
D38 SE < 1/8 0.118 mi. 625 ft.	GOMEZ JOS MENDOTA G 701-721 FULTON ST FRESNO, CA Site 3 of 4 in cluster D	OODMAN BROS INC	EDR US Hist Auto Stat	1009079013 N/A
Relative: Higher	EDR Historical Auto Stati Name:	ons: GOMEZ JOS MENDOTA GOODMAN BROS INC 1937		
Actual: 291 ft.	Year: Type:	AUTOMOBILE REPAIRING		
D39 SE < 1/8 0.118 mi. 625 ft.	WILSHIRE PAINT COMPAI 701 FULTON ST FRESNO, CA 93721 Site 4 of 4 in cluster D	٩Y	CUPA Listings	1002850499 N/A
Relative:	CUPA FRESNO:			
Higher	Region: Facility ID:	FRESNO FA0169665		
Actual: 291 ft.	Cross Street: APM Number: CERS Id: SWIS Number: GIS Latitude: GIS Longitude: Program Element:	MONO 468-283-04 Not reported Not reported Not reported UST REMOVAL/CLOSURE W/1 TANK		
	Region: Facility ID: Cross Street: APM Number: CERS Id: SWIS Number: GIS Latitude:	FRESNO FA0169665 MONO 468-283-04 Not reported Not reported Not reported		

			_	
Map ID Direction		MAP FINDINGS		
Distance Elevation	Site		Database(s)	EDR ID Number EPA ID Number
	WILSHIRE PAINT COMPAN			1002850499
	GIS Longitude: Program Element:	Not reported HAZ MAT DISCLOSURE/CLOSED SITE		
	Region:	FRESNO		
	Facility ID:	FA0169665		
	Cross Street: APM Number:	MONO 468-283-04		
	CERS Id:	Not reported		
	SWIS Number:	Not reported		
	GIS Latitude:	Not reported		
	GIS Longitude:	Not reported		
	Program Element:	HAZARDOUS WASTE GENERATOR (CESQG)	
I40 East < 1/8	HERZOG C C 758 VAN NESS AV FRESNO, CA		EDR US Hist Auto Stat	1009074821 N/A
0.118 mi. 625 ft.	Site 1 of 10 in cluster I			
Relative:	EDR Historical Auto Statio			
Higher	Name: Year:	HERZOG C C 1947		
Actual:	Type:	GASOLINE AND OIL SERVICE STATIONS		
292 ft.				
F41 ENE < 1/8	KAY S CLEANERS & LAUN 2123 INYO ST FRESNO, CA	DRY	EDR US Hist Cleaners	1009188956 N/A
0.119 mi. 630 ft.	Site 4 of 5 in cluster F			
Relative:	EDR Historical Cleaners:			
Higher	Name:	KAY S CLEANERS & LAUNDRY		
Actual:	Year:	1965 CLEANERS AND DYERS		
292 ft.	Туре:	CLEANERS AND DIERS		
	Name:	KAY S CLEANERS & LAUNDRY		
	Year:	1970 CLEANERS AND DYERS		
	Туре:	CLEANERS AND DIERS		
	Name:	KAY S CLEANERS & LAUNDRY		
	Year:	1980 01 5 ANE DO AND DVEDO		
	Туре:	CLEANERS AND DYERS		
J42	SIMON & SON CLEANERS		EDR US Hist Cleaners	1009188449
NNE < 1/8	907 VAN NESS AVE FRESNO, CA			N/A
0.122 mi. 644 ft.	Site 1 of 3 in cluster J			
Relative:	EDR Historical Cleaners:			
Higher	Name:	SIMON & SON CLEANERS		
-	Year:	1970		
Actual: 293 ft.	Туре:	CLEANERS AND DYERS		
	Name:	SIMON & SON CLEANERS		

Database(s)

	SIMON & SON CLEANERS	(Continued))		1009188449
	Year:	1980			
	Type:	CLEANERS	S AND DYERS		
	Name:		ON CLEANERS		
	Year:	1986	ON CLEANERS		
	Туре:		S AND DYERS		
	Name:		ON CLEANERS		
	Year:	1990	ION GELANERS		
	Type:	CLEANERS	S AND DYERS		
143	PARKING LOT			LUST	S106176758
East < 1/8	750 VAN NESS AVE			CUPA Listings	N/A
< 1/6 0.123 mi.	FRESNO, CA 93721				
647 ft.	Site 2 of 10 in cluster I				
Relative:	LUST:				
Higher	Region:		STATE		
	Global Id:		T0601900053		
Actual: 292 ft.	Latitude:		36.73263		
252 11.	Longitude: Case Type:		-119.7864 LUST Cleanup Site		
	Status:		Completed - Case Closed		
	Status Date:		10/12/1999		
	Lead Agency:		CENTRAL VALLEY RWQCB (REGION 5F)		
	Case Worker:		DAM		
	Local Agency:		FRESNO COUNTY		
	RB Case Number:		5T10000054		
	LOC Case Number:		FA0273312		
	File Location:		Not reported		
	Potential Media Affect:	of Concerns	Aquifer used for drinking water supply		
	Potential Contaminants Site History:	or concern.	Not reported		
	Click here to access the	California G	eoTracker records for this facility:		
	Contact:	California			
	Global Id:		T0601900053		
	Contact Type:		Local Agency Caseworker		
	Contact Name:		STEVEN T RHODES		
	Organization Name:		FRESNO COUNTY		
	Address:		P O BOX 11867		
	City:		FRESNO		
	Email:		srhodes@co.fresno.ca.us		
	Phone Number:		Not reported		
	Regulatory Activities:				
	Global Id:		T0601900053		
	Action Type:		Other		
	Date:		01/01/1950		
	Action:		Leak Reported		
	Global Id:		T0601900053		
	Action Type:		Other		
	Date:		01/01/1950		
	Action:		Leak Discovery		

144

East

< 1/8

0.123 mi.

MAP FINDINGS

Database(s)

EDR ID Number EPA ID Number

PARKING LOT (Continued)

CUPA FRESNO:	
Region:	FRESNO
Facility ID:	FA0170337
Cross Street:	INYO
APM Number:	Not reported
CERS Id:	Not reported
SWIS Number:	Not reported
GIS Latitude:	Not reported
GIS Longitude:	Not reported
Program Element:	UST REMOVAL/CLOSURE W/1 TANK
Region:	FRESNO
Facility ID:	FA0170337
Cross Street:	INYO
APM Number:	Not reported
CERS Id:	Not reported
SWIS Number:	Not reported
GIS Latitude:	Not reported
GIS Longitude:	Not reported
Program Element:	CONTAMINATED UST SITE/RWQCB LEAD AGENCY
VAN NESS & INYO PARKING LO	T F
750 VAN NESS AVE	
FRESNO, CA 93721	

HIST CORTESE S101581303 LUST N/A CA FID UST SWEEPS UST

647 ft.	Site 3 of 10 in cluster I	
Relative: Higher Actual:	CORTESE: Region: Facility County Code: Reg By:	CORTESE 10 LTNKA
292 ft.	Reg Id:	5T10000054

LUST REG 5:

Region:	5
Status:	Case Closed
Case Number:	5T1000054
Case Type:	Drinking Water Aquifer affected
Substance:	GASOLINE
Staff Initials:	DAM
Lead Agency:	Regional
Program:	LUST
MTBE Code:	1
MTBE Code:	1

CA FID UST:

Facility ID:	10000072
Regulated By:	UTNKI
Regulated ID:	Not reported
Cortese Code:	Not reported
SIC Code:	Not reported
Facility Phone:	Not reported
Mail To:	Not reported
Mailing Address:	2460 W MENLO
Mailing Address 2:	Not reported
Mailing City,St,Zip:	FRESNO 93721
Contact:	Not reported

Database(s)

EDR ID Number EPA ID Number

S101581303

	SWEEPS UST: Status: Comp Number: Number: Board Of Equalization: Referral Date: Action Date: Created Date: Tank Status: Owner Tank Id: Swrcb Tank Id: Actv Date: Capacity: Tank Use: Stg: Content: Number Of Tanks:	Not reported 551 Not reported Not reported Not reported Not reported Not reported Not reported 10-000-000551-000001 Not reported 500 M.V. FUEL PRODUCT LEADED 1		
F45 ENE < 1/8 0.123 mi. 647 ft.	UNITED SECURITY BANK 2126 INYO ST FRESNO, CA 93721 Site 5 of 5 in cluster F		CUPA Listings	S108223749 N/A
Relative: Higher Actual: 292 ft.	CUPA FRESNO: Region: Facility ID: Cross Street: APM Number: CERS Id: SWIS Number: GIS Latitude: GIS Longitude: Program Element:	FRESNO FA0273720 Not reported Not reported Not reported Not reported Not reported UST REMOVAL/CLOSURE W/1 TANK		
J46 NNE < 1/8 0.124 mi. 654 ft.	HOONANIAN C C 911 VAN NESS AVE FRESNO, CA Site 2 of 3 in cluster J		EDR US Hist Cleaners	1009190772 N/A
Relative: Higher Actual: 293 ft.	EDR Historical Cleaners: Name: Year: Type:	HOONANIAN C C 1937 CLOTHES PRESSERS AND CLEANERS		

VAN NESS & INYO PARKING LOT (Continued)

Not reported Not reported

Not reported Not reported Not reported

Inactive

Contact Phone:

DUNs Number: NPDES Number:

EPA ID: Comments:

Status:

TC3603526.2s Page 38

EL atabaso(s) EE

			7	
Map ID Direction		MAP FINDINGS		
Distance	0.44			EDR ID Number
Elevation	Site		Database(s)	EPA ID Number
47	R & L RICHFIELD SERVICE		EDR US Hist Auto Stat	1009076502
ENE 1/8-1/4	2135 INYO ST FRESNO, CA			N/A
0.128 mi.	TRESNO, CA			
675 ft.				
Relative:	EDR Historical Auto Statio			
Higher	Name: Year:	R & L RICHFIELD SERVICE 1958		
Actual: 292 ft.	Type:	GASOLINE STATIONS		
292 11.				
K 40				4000075000
K48 SW	CENTRAL CITY GARAGE 836 BROADWAY ST		EDR US Hist Auto Stat	1009075683 N/A
1/8-1/4	FRESNO, CA			
0.129 mi. 681 ft.	Site 1 of 5 in cluster K			
Relative:	EDR Historical Auto Statio	ns:		
Higher	Name:	LEAVITT T P		
Actual:	Year: Type:	1927 AUTOMOBILE REPAIRING AND SERVICE STATIONS	5	
291 ft.				
	Name: Year:	BECKER G E 1932		
	Туре:	AUTOMOBILE GARAGES		
	Name:	CENTRAL CITY GARAGE		
	Year:	1958		
	Туре:	AUTOMOBILE REPAIRING		
	Name:	CENTRAL CITY GARAGE		
	Year: Type:	1962 AUTOMOBILE REPAIRING		
I49 East	PAUL S CLEANERS 738 VAN NESS AVE		EDR US Hist Cleaners	1009183436 N/A
1/8-1/4	FRESNO, CA			N/A
0.129 mi. 681 ft.	Site 4 of 10 in cluster I			
	EDR Historical Cleaners:			
Relative: Higher	Name:	NAJIMIAN PAUL		
Actual:	Year: Type:	1937 CLOTHES PRESSERS AND CLEANERS		
292 ft.				
	Name: Year:	NAJIMIAN PAUL 1942		
	Туре:	CLOTHES PRESSERS AND CLEANERS		
	Name:	NAJIMIAN PAUL		
	Year:	1947		
	Туре:	CLOTHES PRESSERS AND CLEANERS		
	Name:	PAUL A CLEANERS		
	Year:	1958 CLEANERS AND DVERS		
	Туре:	CLEANERS AND DYERS		
	Name:	PAUL S CLEANERS		

Database(s)

	PAUL S CLEANERS (Continued)			1009183436	
	Year:	1965			
	Туре:	CLEANERS AND DYERS			
	Name:	PAUL S CLEANERS			
	Year:	1970			
	Туре:	CLEANERS AND DYERS			
	Name:	PAUL S CLEANERS & HATTERS			
	Year:	1980			
	Туре:	CLEANERS AND DYERS			
	Name:	PAUL S CLEANERS & HATTERS			
	Year:	1986			
	Туре:	CLEANERS AND DYERS			
K50 SW 1/8-1/4 0.130 mi.	CITY OF FRESNO 844 BROADWAY FRESNO, CA 93721		CUPA Listings	U003788745 N/A	
684 ft.	Site 2 of 5 in cluster K				
Relative: Higher Actual: 291 ft.	CUPA FRESNO: Region: Facility ID: Cross Street: APM Number: CERS Id: SWIS Number: GIS Latitude: GIS Longitude: Program Element:	FRESNO FA0272857 Not reported Not reported Not reported Not reported Not reported UST REMOVAL/CLOSURE W/1 TANK			
K51 SW 1/8-1/4 0.130 mi.	844 BROADWAY ST FRESNO, CA 93721		EDR US Hist Auto Stat	1009075545 N/A	
684 ft.	Site 3 of 5 in cluster K				
Relative: Higher	EDR Historical Auto Stati Name: Year:	ons: T & H AUTO SERVICE 1986			
Actual: 291 ft.	Туре:	AUTOMOBILE REPAIRING			
	Name:	T & H AUTO SERVICE			
	Year:	2002			
	Address:	844 BROADWAY ST			

	Database(s)	EDR ID Number EPA ID Number
EDR US H	list Auto Stat	1009077378

H52 SW 1/8-1/4 0.130 mi.	SCHWARZ GARAGE 806 BROADWAY ST FRESNO, CA		EDR US Hist Auto Stat	1009077378 N/A
687 ft.	Site 2 of 3 in cluster H			
687 ft. Relative: Higher Actual: 291 ft.	Site 2 of 3 in cluster H EDR Historical Auto Stati Name: Year: Type: Name: Year: Type: Name: Year: Type: Name: Year:	ons: JORGENSEN & OLDHAM 1932 AUTOMOBILE REPAIRING ANGELO S BRAKE SERVICE 1958 AUTOMOBILE REPAIRING FRESNO SPEEDOMETER & ELECTRIC SHOP 1958 AUTOMOBILE REPAIRING SCHWARZ GARAGE		
	Year: Type:	1958 AUTOMOBILE REPAIRING		
	Name: Year: Type:	FRESNO SPEEDOMETER & ELECTRIC SHOP 1962 AUTOMOBILE REPAIRING		
	Name: Year: Type:	ANGELO S BRAKE SERVICE 1962 AUTOMOBILE REPAIRING		
	Name: Year: Type:	SCHWARZ GARAGE 1962 AUTOMOBILE REPAIRING		

H53 SW 1/8-1/4 0.130 mi.	NATIONAL RADIATOR WC 802 BROADWAY ST FRESNO, CA	RKS	EDR US Hist Auto Stat	1009077268 N/A
689 ft.	Site 3 of 3 in cluster H			
Relative: Higher	EDR Historical Auto Stati Name: Year:	ons: BAKALIAN JACK 1932		
Actual: 291 ft.	Туре:	RADIATOR REPAIRS AUTOMOBILE		
	Name:	NATIONAL RADIATOR WORKS		
	Year:	1958		
	Туре:	AUTOMOBILE RADIATOR REPAIRING		
	Name: Year: Type:	NATIONAL RADIATOR WORKS 1962 AUTOMOBILE RADIATOR REPAIRERS		

Map ID		MAP FINDINGS	7	
Direction Distance				EDR ID Number
Elevation	Site		Database(s)	EPA ID Number
J54 North 1/8-1/4 0.131 mi.	SEQUOIA GARAGE 920 VAN NESS AVE FRESNO, CA		EDR US Hist Auto Stat	1009078633 N/A
690 ft.	Site 3 of 3 in cluster J			
Relative: Higher	EDR Historical Auto Statio Name: Year:	ns: SEQUOIA GARAGE 1937		
Actual: 293 ft.	Туре:	AUTOMOBILE GARAGES		
	Name: Year: Type:	SEQUOIA GARAGE 1942 AUTOMOBILE GARAGES		
K55 SW 1/8-1/4 0.131 mi.	KAVOIAN H N 827 BROADWAY ST FRESNO, CA		EDR US Hist Cleaners	1009188244 N/A
690 ft.	Site 4 of 5 in cluster K			
Relative: Higher	EDR Historical Cleaners: Name: Year:	KAVOIAN H N 1927		
Actual: 291 ft.	Туре:	CLOTHES PRESSERS CLEANERS AND REPAIRER	S	
l56 East 1/8-1/4 0.131 mi.	MC FARLAND H B 734 VAN NESS FRESNO, CA		EDR US Hist Auto Stat	1009087764 N/A
690 ft.	Site 5 of 10 in cluster I EDR Historical Auto Statio	ine.		
Relative: Higher	Name: Year:	MC FARLAND H B 1922		
Actual: 292 ft.	Туре:	AUTOMOBILE REPAIRERS		
L57 SE 1/8-1/4 0.131 mi.	CLOVIS STEAM LAUNDRY 690 FULTON ST FRESNO, CA		EDR US Hist Cleaners	1009190659 N/A
691 ft. Relative:	Site 1 of 4 in cluster L EDR Historical Cleaners:			
Higher	Name: Year:	CLOVIS STEAM LAUNDRY 1932		
Actual: 291 ft.	Туре:	LAUNDRIES STEAM		
	Name: Year: Type:	CLOVIS STEAM LAUNDRY 1937 LAUNDRIES STEAM		

			-	
Map ID		MAP FINDINGS		
Direction Distance				EDR ID Number
Elevation	Site		Database(s)	EPA ID Number
I58 East	MC FARLAND H B 734 VAN NESS AVE		EDR US Hist Auto Stat	1009075685 N/A
1/8-1/4	FRESNO, CA			N/A
0.131 mi.				
693 ft.	Site 6 of 10 in cluster I			
Relative:	EDR Historical Auto Statio			
Higher	Name: Year:	MC FARLAND H B 1927		
Actual:	Type:	AUTOMOBILE REPAIRING AND SERVICE STATION	S	
292 ft.				
159 Fact	VAN NESS & INYO PARKIN	G LOT	CUPA Listings	S106176757
East 1/8-1/4	732 VAN NESS FRESNO, CA 93721		SWEEPS UST	N/A
0.132 mi.	·			
699 ft.	Site 7 of 10 in cluster I			
Relative:	CUPA FRESNO:			
Higher	Region: Facility ID:	FRESNO FA0272706		
Actual:	Cross Street:	Not reported		
292 ft.	APM Number: CERS Id:	Not reported		
	SWIS Number:	Not reported Not reported		
	GIS Latitude:	Not reported		
	GIS Longitude:	Not reported UST REMOVAL/CLOSURE W/1 TANK		
	Program Element:	UST REMOVAL/CLOSURE W/T TANK		
	SWEEPS UST:			
	Status:	Not reported		
	Comp Number: Number:	552 Not reported		
	Board Of Equalization:	Not reported Not reported		
	Referral Date:	Not reported		
	Action Date: Created Date:	Not reported Not reported		
	Tank Status:	Not reported		
	Owner Tank Id:	Not reported		
	Swrcb Tank Id: Actv Date:	10-000-000552-000001 Not reported		
	Capacity:	5000		
	Tank Use:	M.V. FUEL		
	Stg: Content:	PRODUCT GASOLINE		
	Number Of Tanks:	1		
l60 East	JACOBS GARAGE 732 VAN NESS AV		EDR US Hist Auto Stat	1009076783 N/A
East 1/8-1/4	FRESNO, CA			
0.132 mi.				
699 ft.	Site 8 of 10 in cluster I			
Relative:	EDR Historical Auto Statio			
Higher	Name: Year:	HERROLD F E 1937		
Actual:	Туре:	AUTOMOBILE REPAIRING		
292 ft.	Name:	JACOBS GARAGE		

MAP FINDINGS

Database(s)

	JACOBS GARAGE (Contir	nued)		1009076783
	Year:	1947		
	Туре:	AUTOMOBILE GARAGES		
	Name:	JACOBS GARAGE		
	Year:	1947		
	Type:	AUTOMOBILE REPAIRING		
	Name:	JACOB S GARAGE		
	Year:	1958		
	Туре:	AUTOMOBILE REPAIRING		
	Name:	JACOBS GARAGE		
	Year:	1962		
	Туре:	AUTOMOBILE REPAIRING		
K61 WSW 1/8-1/4	SIMON & SON 853 BROADWAY ST FRESNO, CA	EDR US Hist	Cleaners	1009188307 N/A
0.132 mi. 699 ft.	Site 5 of 5 in cluster K			
	EDR Historical Cleaners:			
Relative:	Name:	SIMON & SON		
Higher	Year:	1958		
Actual:	Туре:	CLEANERS AND DYERS		
291 ft.	Name:	SIMON & SON		
	Year:	1962		
	Туре:	CLEANERS AND DYERS		
	Name:	SIMON & SON		
	Year:	1965		
	Туре:	CLEANERS AND DYERS		
l62 East 1/8-1/4	GOLDEN STATE GARAGE 730 VAN NESS AVE FRESNO, CA	EDR US Hist	Auto Stat	1009077109 N/A
0.134 mi.				
705 ft.	Site 9 of 10 in cluster I			
Relative:	EDR Historical Auto Statio			
Higher	Name:	GOLDEN STATE GARAGE		
Actual:	Year:			
292 ft.	Туре:	AUTOMOBILE GARAGES		

Map ID		MAP FINDINGS		
Direction Distance Elevation	Site		Database(s)	EDR ID Number EPA ID Number
l63 East 1/8-1/4 0.134 mi.	NAMANS PROPERTY 730 VAN NESS ST FRESNO, CA 93728		CUPA Listings	S104871526 N/A
706 ft.	Site 10 of 10 in cluster I			
Relative: Higher Actual: 292 ft.	CUPA FRESNO: Region: Facility ID: Cross Street: APM Number: CERS Id: SWIS Number: GIS Latitude: GIS Longitude: Program Element:	FRESNO FA0273312 INYO 468-253-11T Not reported Not reported Not reported Not reported CONTAMINATED UST SITE/RWQCB LEAD A	GENCY	
M64 East 1/8-1/4 0.138 mi. 731 ft.	MC FARLAND H B 721 VAN NESS AVE FRESNO, CA Site 1 of 11 in cluster M		EDR US Hist Auto Stat	1009078851 N/A
Relative:	EDR Historical Auto Static	ons:		
Higher Actual: 292 ft.	Name: Year: Type:	MC FARLAND H B 1932 RADIATOR REPAIRS AUTOMOBILE		
	Name: Year: Type:	MC FARLAND H B 1937 RADIATOR REPAIRERS AUTOMOBILE		
M65 East 1/8-1/4 0.141 mi.	EDE G D 717 VAN NESS AVE FRESNO, CA		EDR US Hist Auto Stat	1009076549 N/A
744 ft.	Site 2 of 11 in cluster M			
Relative: Higher	EDR Historical Auto Statio Name: Year:	ons: HAGAN & EDE 1932		
Actual: 292 ft.	Туре:	AUTOMOBILE REPAIRING		
	Name: Year: Type:	EDE G D 1937 AUTOMOBILE REPAIRING		

Map ID		MAP FINDINGS		
Direction Distance		ųi		EDR ID Number
Elevation	Site		Database(s)	EPA ID Number
N66 SSW 1/8-1/4 0.142 mi. 751 ft.	762 H ST FRESNO, CA 93721 Site 1 of 2 in cluster N		EDR US Hist Auto Stat	1015628174 N/A
Relative: Higher	EDR Historical Auto Static Name:	LOW COST AUTO BODY WORK		
Actual: 292 ft.	Year: Address:	2003 762 H ST		
N67 SSW 1/8-1/4 0.146 mi. 772 ft.	CITY OF FRESNO CONSTR 752 H ST FRESNO, CA 93721 Site 2 of 2 in cluster N	UCTION TRAILER	CUPA Listings	S105047383 N/A
Relative:	CUPA FRESNO:			
Higher	Region: Facility ID:	FRESNO FA0275125		
Actual: 292 ft.	Cross Street: APM Number:	Not reported Not reported		
	CERS Id:	Not reported		
	SWIS Number: GIS Latitude:	Not reported Not reported		
	GIS Longitude: Program Element:	Not reported UST REMOVAL/CLOSURE W/1 TANK		
M68 East 1/8-1/4 0.147 mi. 778 ft.	PARKS LESTER MOTORS 708 VAN NESS AV FRESNO, CA Site 3 of 11 in cluster M		EDR US Hist Auto Stat	1009076785 N/A
Relative:	EDR Historical Auto Statio	ons:		
Higher	Name: Year:	PARKS LESTER MOTORS 1947		
Actual: 292 ft.	Туре:	AUTOMOBILE REPAIRING		
M69 East 1/8-1/4 0.148 mi.	PARKS LESTER MOTORS 707 VAN NESS AV FRESNO, CA		EDR US Hist Auto Stat	1009076528 N/A
779 ft.	Site 4 of 11 in cluster M			
Relative: Higher	EDR Historical Auto Statio Name: Year:	ons: PARKS LESTER MOTORS 1947		
Actual: 292 ft.	Туре:	AUTOMOBILE REPAIRING		

Map ID Direction		MAP FINDINGS		
Distance Elevation	Site		Database(s)	EDR ID Number EPA ID Number
M70 East 1/8-1/4 0.149 mi. 785 ft.	PARKS LESTER MOTORS 706 VAN NESS AV FRESNO, CA Site 5 of 11 in cluster M	E	DR US Hist Auto Stat	1009076527 N/A
Relative: Higher	EDR Historical Auto Static Name:	ns: PARKS LESTER MOTORS		
Actual: 292 ft.	Year: Type:	1947 AUTOMOBILE REPAIRING		
M71 East 1/8-1/4 0.149 mi.	PARKS LESTER MOTORS 705 VAN NESS AV FRESNO, CA	E	DR US Hist Auto Stat	1009076526 N/A
786 ft.	Site 6 of 11 in cluster M			
Relative: Higher	EDR Historical Auto Static Name:	ns: PARKS LESTER MOTORS		
Actual: 292 ft.	Year: Type:	1947 AUTOMOBILE REPAIRING		
M72 East 1/8-1/4 0.150 mi.	PARKS LESTER MOTORS 704 VAN NESS AV FRESNO, CA	E	DR US Hist Auto Stat	1009076525 N/A
792 ft.	Site 7 of 11 in cluster M			
Relative: Higher	EDR Historical Auto Static Name: Year:	ns: PARKS LESTER MOTORS 1947		
Actual: 292 ft.	Туре:	AUTOMOBILE REPAIRING		
O73 WSW 1/8-1/4 0.150 mi.	FRESNO CITY FIRE DEPAR 911 H ST FRESNO, CA 93721	RTMENT HQ	CUPA Listings	S109280384 N/A
792 ft.	Site 1 of 4 in cluster O			
Relative: Lower	CUPA FRESNO: Region:	FRESNO		
Actual: 289 ft.	Facility ID: Cross Street: APM Number: CERS Id: SWIS Number: GIS Latitude: GIS Longitude: Program Element:	FA0280779 TULARE 467-040-24S Not reported Not reported Not reported HAZ MAT DISCLOSURE-BELOW REPORTING	QUANTITY	

Map ID		MAP FINDINGS	7	
Direction Distance		ų		EDR ID Number
Elevation	Site		Database(s)	EPA ID Number
M74 East 1/8-1/4 0.150 mi.	PARKS LESTER MOTORS 703 VAN NESS AV FRESNO, CA	I	EDR US Hist Auto Stat	1009076524 N/A
793 ft.	Site 8 of 11 in cluster M			
Relative: Higher	EDR Historical Auto Static Name: Year:	ons: PARKS LESTER MOTORS 1947		
Actual: 292 ft.	Туре:	AUTOMOBILE REPAIRING		
P75 NNE 1/8-1/4 0.150 mi. 794 ft.	ROWELL COMPANY PROP 2148 KERN FRESNO, CA 93721 Site 1 of 3 in cluster P	ERTY	CUPA Listings	S104869618 N/A
Relative:	CUPA FRESNO:			
Actual: 293 ft.	Region: Facility ID: Cross Street: APM Number: CERS Id: SWIS Number: GIS Latitude: GIS Longitude:	FRESNO FA0274156 Not reported 468-252-11 Not reported Not reported Not reported Not reported	-	
	Program Element:	CLOSED UST FACILITY/NO CLOSURE REPOR		
P76 NNE 1/8-1/4 0.150 mi.	FENNELL S SUNLAND SEF 2148 KERN ST FRESNO, CA	VICE I	EDR US Hist Auto Stat	1009078074 N/A
794 ft.	Site 2 of 3 in cluster P			
Relative: Higher Actual:	EDR Historical Auto Static Name: Year:	FENNELL S SUNLAND SERVICE		
293 ft.	Type:	1965 GASOLINE STATIONS		
	Type:	GASOLINE STATIONS		
	Type: Name: Year: Type:			
P77 NNE 1/8-1/4 0.151 mi.	Name: Year:	GASOLINE STATIONS FENNELL S SUNLAND SERVICE 1975 GASOLINE STATIONS	EDR US Hist Auto Stat	1009074767 N/A
NNE 1/8-1/4	Name: Year: Type: H & H SUNLAND SERVICE 2148 KERN	GASOLINE STATIONS FENNELL S SUNLAND SERVICE 1975 GASOLINE STATIONS	EDR US Hist Auto Stat	
NNE 1/8-1/4 0.151 mi.	Name: Year: Type: H & H SUNLAND SERVICE 2148 KERN FRESNO, CA Site 3 of 3 in cluster P EDR Historical Auto Static Name:	GASOLINE STATIONS FENNELL S SUNLAND SERVICE 1975 GASOLINE STATIONS	EDR US Hist Auto Stat	
NNE 1/8-1/4 0.151 mi. 795 ft. Relative: Higher Actual:	Name: Year: Type: H & H SUNLAND SERVICE 2148 KERN FRESNO, CA Site 3 of 3 in cluster P EDR Historical Auto Statio	GASOLINE STATIONS FENNELL S SUNLAND SERVICE 1975 GASOLINE STATIONS	EDR US Hist Auto Stat	
NNE 1/8-1/4 0.151 mi. 795 ft. Relative: Higher	Name: Year: Type: H & H SUNLAND SERVICE 2148 KERN FRESNO, CA Site 3 of 3 in cluster P EDR Historical Auto Static Name: Year:	GASOLINE STATIONS FENNELL S SUNLAND SERVICE 1975 GASOLINE STATIONS	EDR US Hist Auto Stat	

Map ID		MAP FINDINGS		
Direction Distance Elevation	Site		 Database(s)	EDR ID Number EPA ID Number
	H & H SUNLAND SERVICE	(Continued)		1009074767
	Name:	FENNELL S SUNLAND SERVICE		
	Year: Type:	1962 GASOLINE STATIONS		
	Name: Year:	YOUNG S SUNLAND SERVICE 1962		
	Туре:	GASOLINE STATIONS		
M78 East 1/8-1/4 0.151 mi.	PARKS LESTER MOTORS 702 VAN NESS AV FRESNO, CA		EDR US Hist Auto Stat	1009076523 N/A
799 ft.	Site 9 of 11 in cluster M			
Relative: Higher	EDR Historical Auto Statio Name:	DARKS LESTER MOTORS		
-	Year:	1947		
Actual: 292 ft.	Туре:	AUTOMOBILE REPAIRING		
M79 East 1/8-1/4 0.152 mi.	BECKETT FRANK E CO 701 VAN NESS AV FRESNO, CA		EDR US Hist Auto Stat	1009077093 N/A
800 ft.	Site 10 of 11 in cluster M			
Relative: Higher	EDR Historical Auto Statio Name:	ons: BECKETT FRANK E CO		
-	Year:	1937		
Actual: 292 ft.	Туре:	GASOLINE AND OIL SERVICE STATIONS		
	Name:	PARKS LESTER MOTORS		
	Year: Type:	1947 AUTOMOBILE REPAIRING		
	Name: Year:	BECKETT FRANK E CO 1947		
	Туре:	AUTOMOBILE REPAIRING		
M80 East 1/8-1/4 0.153 mi.	FRESNO MOTOR SALES 700 VAN NESS AVE FRESNO, CA		EDR US Hist Auto Stat	1009075809 N/A
807 ft.	Site 11 of 11 in cluster M			
Relative: Higher	EDR Historical Auto Static Name:	BECKETT FRANK E CO		
Actual:	Year: Type:	1942 AUTOMOBILE REPAIRING		
292 ft.	Name:	PARKS LESTER MOTORS		
	Year:	1947		
	Туре:	AUTOMOBILE REPAIRING		
	Name: Year:	FRESNO MOTOR SALES 1958		

Map ID Direction		MAP FINDINGS		
Distance Elevation	Site		Database(s)	EDR ID Number EPA ID Number
	FRESNO MOTOR SALES Type:	(Continued) AUTOMOBILE REPAIRING		1009075809
L81 SE 1/8-1/4 0.153 mi.	DENSMORE ENGINES 665 FULTON FRESNO, CA 93721		CUPA Listings	S104868998 N/A
807 ft. Relative: Higher Actual: 291 ft.	Site 2 of 4 in cluster L CUPA FRESNO: Region: Facility ID: Cross Street: APM Number: CERS Id: SWIS Number: GIS Latitude: GIS Longitude: Program Element: Region: Facility ID: Cross Street: APM Number: CERS Id: SWIS Number: GIS Latitude: GIS Latitude: GIS Longitude: Program Element:	FRESNO FA0271732 Not reported 468-291-13 Not reported Not reported Not reported HAZ MAT DISCLOSURE/CLOSED SITE FRESNO FA0271732 Not reported 468-291-13 Not reported Not reported Not reported Not reported Not reported Not reported HAZARDOUS WASTE GENERATOR (SQG)		
L82 SE 1/8-1/4 0.153 mi. 807 ft.	665 FULTON ST FRESNO, CA 93721 Site 3 of 4 in cluster L		EDR US Hist Auto Stat	1009074842 N/A
Relative: Higher Actual: 291 ft.	EDR Historical Auto Sta Name: Year: Type: Name: Year: Type: Name: Year: Type: Name: Year: Address:	tions: DENSMORE ENGINE RE NU & SUPPLY 1965 AUTOMOBILE REPAIRING DENSMORE ENGINE RE NU & SUPPLY 1970 AUTOMOBILE REPAIRING DENSMORE ENGINE RE NU & SUPPLY 1975 AUTOMOBILE REPAIRING DENSMORE ENGINES 2003 665 FULTON ST		

Database(s)

L83 SE 1/8-1/4	DENSMORE ENGINE RE-NU & SU 665 FULTON ST FRESNO, CA 93721	IPPLY	RCRA-SQG FINDS	1000383454 CAD028184281
0.153 mi. 807 ft.	Site 4 of 4 in cluster L			
807 ft. Relative: Higher Actual: 291 ft.	Site 4 of 4 in cluster L RCRA-SQG: Date form received by agency Facility name: Facility address: EPA ID: Contact: Contact address: Contact country: Contact country: Contact telephone: Contact email: EPA Region: Classification: Description:	DENSMORE ENGINE RE-NU & SUPPLY 665 FULTON ST FRESNO, CA 93721 CAD028184281 ENVIRONMENTAL MANAGER 665 FULTON ST FRESNO, CA 93721 US (209) 233-0764 Not reported 09 Small Small Quantity Generator Handler: generates more than 100 and less than 1000 kg of waste during any calendar month and accumulates less th	an 6000 kg of	
		hazardous waste at any time; or generates 100 kg or less waste during any calendar month, and accumulates more hazardous waste at any time		
	Owner/Operator Summary:			
	Owner/operator name: Owner/operator address:	NOT REQUIRED NOT REQUIRED NOT REQUIRED, ME 99999		
	Owner/operator country: Owner/operator telephone: Legal status: Owner/Operator Type: Owner/Op start date: Owner/Op end date:	Not reported (415) 555-1212 Private Operator Not reported Not reported		
	Owner/operator name: Owner/operator address:	DENSMORE NOT REQUIRED NOT REQUIRED, ME 99999		
	Owner/operator country: Owner/operator telephone: Legal status: Owner/Operator Type: Owner/Op start date: Owner/Op end date:	Not reported (415) 555-1212 Private Owner Not reported Not reported		
	Handler Activities Summary: U.S. importer of hazardous wa Mixed waste (haz. and radioad Recycler of hazardous waste: Transporter of hazardous was Treater, storer or disposer of H Underground injection activity: On-site burner exemption: Furnace exemption: Used oil fuel burner: Used oil processor:	ctive): No No te: No tW: No		

Database(s)

User oil refi	nor.	No	
	l marketer to burner:	No	
	ecification marketer:	No	
	nsfer facility:	No	
Used oil trai		No	
Violation Sta		violations found	
FINDS:			
Registry ID:	110	0002640125	
Environmen	ital Interest/Information	dous Waste Tracking System - Datamart (HWTS-DATAMART)	
		nia with information on hazardous waste shipments for	
	•	sporters, and treatment, storage, and disposal	
	facilities.		
	RCRAInfo is a n	ational information system that supports the Resource	
		nd Recovery Act (RCRA) program through the tracking of	
		ities related to facilities that generate, transport,	
		or dispose of hazardous waste. RCRAInfo allows RCRA	
		track the notification, permit, compliance, and	
	corrective action	activities required under RCRA.	
AAA ILAT			N/A
FRESNO, CA	ster O		
926 H ST FRESNO, CA Site 2 of 4 in clus EDR Historical	ster O Auto Stations:		
FRESNO, CA Site 2 of 4 in clu	Auto Stations:	DWN DAY N NITE GARAGE	
FRESNO, CA Site 2 of 4 in clu EDR Historical Name: Year:	Auto Stations: DOWNTC 1965		
FRESNO, CA Site 2 of 4 in clus EDR Historical Name:	Auto Stations: DOWNTC 1965	DWN DAY N NITE GARAGE BILE GARAGES	
FRESNO, CA Site 2 of 4 in clur EDR Historical Name: Year: Type:	Auto Stations: DOWNTC 1965	BILE GARAGES	-
FRESNO, CA Site 2 of 4 in clur EDR Historical Name: Year: Type: ANGELICH M J	Auto Stations: DOWNTC 1965 AUTOMO		10090757
FRESNO, CA Site 2 of 4 in clur EDR Historical Name: Year: Type: ANGELICH M J 925 BROADWA	Auto Stations: DOWNTC 1965 AUTOMO	BILE GARAGES	-
FRESNO, CA Site 2 of 4 in clur EDR Historical Name: Year: Type: ANGELICH M J 925 BROADWA FRESNO, CA	Auto Stations: DOWNTC 1965 AUTOMO	BILE GARAGES	10090757
FRESNO, CA Site 2 of 4 in clus EDR Historical Name: Year: Type: ANGELICH M J 925 BROADWA FRESNO, CA Site 3 of 4 in clus	Auto Stations: DOWNTC 1965 AUTOMO	BILE GARAGES	10090757
FRESNO, CA Site 2 of 4 in clur EDR Historical Name: Year: Type: ANGELICH M J 925 BROADWA FRESNO, CA Site 3 of 4 in clur EDR Historical	Auto Stations: DOWNTC 1965 AUTOMO Y ST Ster O Auto Stations:	BILE GARAGES 	10090757
FRESNO, CA Site 2 of 4 in clus EDR Historical Name: Year: Type: ANGELICH M J 925 BROADWA FRESNO, CA Site 3 of 4 in clus EDR Historical Name:	Auto Stations: DOWNTC 1965 AUTOMO AVT ST Ster O Auto Stations: ANGELIC	BILE GARAGES 	10090757
FRESNO, CA Site 2 of 4 in clur EDR Historical Name: Year: Type: ANGELICH M J 925 BROADWA FRESNO, CA Site 3 of 4 in clur EDR Historical	Auto Stations: DOWNTC 1965 AUTOMO AVT ST Ster O Auto Stations: ANGELIC 1927	BILE GARAGES 	10090757
FRESNO, CA Site 2 of 4 in clus EDR Historical Name: Year: Type: ANGELICH M J 925 BROADWA FRESNO, CA Site 3 of 4 in clus EDR Historical Name: Year: Type:	Auto Stations: DOWNTC 1965 AUTOMO AVT ST Ster O Auto Stations: ANGELIC 1927 AUTOMO	BILE GARAGES EDR US Hist Auto Stat	10090757
FRESNO, CA Site 2 of 4 in clus EDR Historical Name: Year: Type: ANGELICH M J 925 BROADWA FRESNO, CA Site 3 of 4 in clus EDR Historical Name: Year: Type: Name:	Auto Stations: DOWNTC 1965 AUTOMO AUTOMO AUTOMO Auto Stations: ANGELIC 1927 AUTOMO ANGELIC	BILE GARAGES EDR US Hist Auto Stat	10090757
FRESNO, CA Site 2 of 4 in clus EDR Historical Name: Year: Type: ANGELICH M J 925 BROADWA FRESNO, CA Site 3 of 4 in clus EDR Historical Name: Year: Type:	Auto Stations: DOWNTC 1965 AUTOMO AUTOMO AUTOMO Auto Stations: ANGELIC 1927 AUTOMO ANGELIC 1932	BILE GARAGES EDR US Hist Auto Stat	10090757
FRESNO, CA Site 2 of 4 in clus EDR Historical Name: Year: Type: ANGELICH M J 925 BROADWA FRESNO, CA Site 3 of 4 in clus EDR Historical Name: Year: Type: Name: Year:	Auto Stations: DOWNTC 1965 AUTOMO AUTOMO AUTOMO Auto Stations: ANGELIC 1927 AUTOMO ANGELIC 1932 AUTOMO	BILE GARAGES EDR US Hist Auto Stat H M J BILE REPAIRING AND SERVICE STATIONS H M J	10090757
FRESNO, CA Site 2 of 4 in clus EDR Historical Name: Year: Type: ANGELICH M J 925 BROADWA FRESNO, CA Site 3 of 4 in clus EDR Historical Name: Year: Type: Name: Year: Type:	Auto Stations: DOWNTC 1965 AUTOMO AUTOMO AUTOMO Auto Stations: ANGELIC 1927 AUTOMO ANGELIC 1932 AUTOMO	BILE GARAGES EDR US Hist Auto Stat BILE REPAIRING AND SERVICE STATIONS H M J BILE REPAIRING	10090757
FRESNO, CA Site 2 of 4 in clus EDR Historical Name: Year: Type: ANGELICH M J 925 BROADWA FRESNO, CA Site 3 of 4 in clus EDR Historical Name: Year: Type: Name: Year: Type: Name:	Auto Stations: DOWNTC 1965 AUTOMO AUTOMO AUTOMO Auto Stations: ANGELIC 1927 AUTOMO ANGELIC 1932 AUTOMO DOWNTC 1942	BILE GARAGES EDR US Hist Auto Stat BILE REPAIRING AND SERVICE STATIONS H M J BILE REPAIRING	10090757
FRESNO, CA Site 2 of 4 in clus EDR Historical Name: Year: Type: ANGELICH M J 925 BROADWA FRESNO, CA Site 3 of 4 in clus EDR Historical Name: Year: Type: Name: Year: Type: Name: Year:	Auto Stations: DOWNTC 1965 AUTOMO AUTOMO AUTOMO Auto Stations: ANGELIC 1927 AUTOMO ANGELIC 1932 AUTOMO DOWNTC 1942 AUTOMO	BILE GARAGES EDR US Hist Auto Stat BILE REPAIRING AND SERVICE STATIONS H M J BILE REPAIRING WN DAY N NITE GARAGE AND SERVICE STORE	10090757

Database(s) EF

	ANGELICH M J (Continued)				
	Year: Type:	1942 AUTOMOBILE LUBRICATION			
	Name: Year:	DOWNTOWN DAY N NITE GARAGE AND SERVICE 1942	STORE		
	Туре:	AUTOMOBILE GARAGES			
	Name: Year:	DOWNTOWN DAY N NITE GARAGE			
	Туре:	1958 AUTOMOBILE REPAIRING			
	Name: Year:	DOWNTOWN DAY N NITE GARAGE 1962			
	Туре:	AUTOMOBILE REPAIRING			
Q86 SSW 1/8-1/4 0.157 mi. 831 ft.	728 H ST FRESNO, CA 93721 Site 1 of 4 in cluster Q		EDR US Hist Auto Stat	1015618051 N/A	
Relative: Higher	EDR Historical Auto Static Name:	ons: COLIMA BODY SHOP			
Actual: 293 ft.	Year: Address:	2006 728 H ST			
R87 South 1/8-1/4 0.158 mi.	VLACICH WM 1832 MONO FRESNO, CA		EDR US Hist Auto Stat	1009075679 N/A	
832 ft.	Site 1 of 2 in cluster R				
Relative: Higher	EDR Historical Auto Static Name: Year:	ons: VLACICH WM 1927			
Actual: 293 ft.	Туре:	AUTOMOBILE REPAIRING AND SERVICE STATIO	NS		
R88 South 1/8-1/4 0.161 mi. 848 ft.	FRESNO MOTOR CENTER 1826-28 MONO FRESNO, CA Site 2 of 2 in cluster R		EDR US Hist Auto Stat	1009075808 N/A	
Relative: Higher	EDR Historical Auto Static Name:	FRESNO MOTOR CENTER			
Actual: 293 ft.	Year: Type:	1958 AUTOMOBILE REPAIRING			

Map ID		MAP FINDINGS		
Direction Distance Elevation	Site	ч] Database(s)	EDR ID Number EPA ID Number
O89 West 1/8-1/4 0.161 mi.	POLICE DRESSING STA 940 BROADWAY FRESNO, CA 93721	TION	CUPA Listings	S106176037 N/A
849 ft.	Site 4 of 4 in cluster O			
Relative: Lower	CUPA FRESNO: Region: Facility ID:	FRESNO FA0170680		
Actual: 289 ft.	Cross Street: APM Number: CERS Id: SWIS Number: GIS Latitude: GIS Longitude: Program Element:	Not reported Not reported Not reported Not reported Not reported UST REMOVAL/CLOSURE W/1 TANK		
90 NNW 1/8-1/4 0.164 mi. 867 ft.	KCG INVESTMENT 2034 TULARE ST FRESNO, CA 93721		CUPA Listings	S111258409 N/A
Relative: Higher	CUPA FRESNO: Region:	FRESNO		
Actual:	Facility ID: Cross Street:	FA0282153 VAN NESS		
293 ft.	APM Number: CERS Id:	468-254-02 Not reported		
	SWIS Number: GIS Latitude:	Not reported 36.73419700000002		
	GIS Longitude: Program Element:	-119.789141 UST REMOVAL/CLOSURE W/1 TANK		
91 SE 1/8-1/4 0.165 mi. 872 ft.	ADVANTAGE TIRE SER 650 FULTON FRESNO, CA 93721	VICE	CA FID UST CUPA Listings SWEEPS UST	S101581488 N/A
Relative: Higher	CA FID UST: Facility ID:	10001514		
Actual: 291 ft.	Regulated By: Regulated ID: Cortese Code: SIC Code: Facility Phone: Mail To: Mailing Address: Mailing Address 2: Mailing City,St,Zip: Contact: Contact Phone: DUNs Number: NPDES Number: EPA ID: Comments: Status:	UTNKI Not reported Not reported Not reported Not reported 1555 ELSON Not reported FRESNO 93721 Not reported Not reported Inactive		

Database(s)

EDR ID Number EPA ID Number

S101581488

ADVANTAGE TIRE SERVICE (Continued)

CUPA FRESNO:	
Region:	FRESNO
Facility ID:	FA0268280
Cross Street:	Not reported
APM Number:	Not reported
CERS Id:	Not reported
SWIS Number:	Not reported
GIS Latitude:	Not reported
GIS Longitude:	Not reported
Program Element:	UST REMOVAL/CLOSURE W/1 TANK

SWEEPS UST:	
Status:	Not reported
Comp Number:	31
Number:	Not reported
Board Of Equalization:	Not reported
Referral Date:	Not reported
Action Date:	Not reported
Created Date:	Not reported
Tank Status:	Not reported
Owner Tank Id:	Not reported
Swrcb Tank Id:	10-000-000031-000001
Actv Date:	Not reported
Capacity:	1000
Tank Use:	OIL
Stg:	WASTE
Content:	WASTE OIL
Number Of Tanks:	1

S92 West 1/8-1/4 0.166 mi. 878 ft.	HOBBS PARSON PRODUCE 951 H ST FRESNO, CA 93721 Site 1 of 5 in cluster S	
Relative: Lower	CUPA FRESNO: Region: Facility ID:	FRESNO FA0169730
Actual: 289 ft.	Cross Street: APM Number: CERS Id: SWIS Number: GIS Latitude: GIS Longitude: Program Element:	Not reported Not reported Not reported Not reported Not reported Not reported UST REMOVAL/CLOSURE W/4 TANKS

CUPA Listings S110653439 N/A

Database(s)

EDR ID Number EPA ID Number

3 est 3-1/4 166 mi.	HOBBS PARSONS COM 951 H ST FRESNO, CA 93721	PANY	HIST UST	U001592380 N/A
8 ft.	Site 2 of 5 in cluster S			
elative: wer stual: 9 ft.	HIST UST: Region: Facility ID: Facility Type: Other Type:	STATE 00000010563 Other Not reported		
	Total Tanks: Contact Name: Telephone: Owner Name: Owner Address: Owner City,St,Zip:	0003 RICHARD GRIFFIN 2092376111 HOBBS PARSONS COMPANY 951 H STREET FRESNO, CA 93721		
	Tank Num: Container Num: Year Installed: Tank Capacity: Tank Used for: Type of Fuel: Tank Construction: Leak Detection:	001 3 1976 00010000 PRODUCT DIESEL Not reported None		
	Tank Num: Container Num: Year Installed: Tank Capacity: Tank Used for: Type of Fuel: Tank Construction: Leak Detection:	002 2 Not reported 00002000 PRODUCT REGULAR Not reported None		
	Tank Num: Container Num: Year Installed: Tank Capacity: Tank Used for: Type of Fuel: Tank Construction: Leak Detection:	003 1 Not reported 00001000 PRODUCT UNLEADED Not reported None		
4 st	HOBBS PARSONS PRO 951 H ST	DUCE	CA FID UST SWEEPS UST	S101622184 N/A

878 ft.	
Relative:	

1/8-1/4

0.166 mi.

Site 3 of 5 in cluster S

FRESNO, CA 93721

Relative:	CA FID UST:	
Lower	Facility ID:	10001022
	Regulated By:	UTNKI
Actual:	Regulated ID:	00010563
289 ft.	Cortese Code:	Not reported
	SIC Code:	Not reported
	Facility Phone:	2092376111
	Mail To:	Not reported
	Mailing Address:	951 H ST

Database(s)

EDR ID Number EPA ID Number

HOBBS PARSONS PRODUCE (Continued)

Mailing City,St,Zip: F Contact: N Contact Phone: N DUNs Number: N NPDES Number: N EPA ID: N Comments: N	Not reported RESNO 93721 Not reported Not reported Not reported Not reported Not reported Not reported Not reported Not reported Not reported
SWEEPS UST: Status: Comp Number: Number: Board Of Equalization: Referral Date: Action Date: Created Date: Tank Status: Owner Tank Id: Swrcb Tank Id: Actv Date: Capacity: Tank Use: Stg: Content: Number Of Tanks: Status: Comp Number: Number: Board Of Equalization: Referral Date: Action Date: Created Date:	Not reported Not reported Not reported Not reported 10-000-010563-000001 Not reported 10000 M.V. FUEL PRODUCT DIESEL 4 Not reported 10563 Not reported
Tank Status:	Not reported
Owner Tank Id:	Not reported
Swrcb Tank Id:	10-000-010563-000002
Actv Date:	Not reported
Capacity:	2000
Tank Use:	M.V. FUEL
Stg:	PRODUCT
Content:	GASOLINE
Number Of Tanks:	Not reported
Status:	Not reported
Comp Number:	10563
Number:	Not reported
Board Of Equalization:	44-003646
Referral Date:	Not reported
Action Date:	Not reported
Created Date:	Not reported
Tank Status:	Not reported
Owner Tank Id:	Not reported
Swrcb Tank Id:	10-000-010563-000003
Actv Date:	Not reported
Capacity:	1000

S101622184

HOBBS PARSONS PRODUCE (Continued)

Tank Use:

Stg:

M.V. FUEL

PRODUCT

MAP FINDINGS

Database(s)

EDR ID Number EPA ID Number

	Stg:	PRODUCT	
	Content:	GASOLINE	
	Number Of Tanks:	Not reported	
	Status:	Not reported	
	Comp Number:	10563	
	Number:	Not reported	
	Board Of Equalization:	44-003646	
	Referral Date:	Not reported	
	Action Date:	Not reported	
	Created Date:	Not reported	
	Tank Status:	Not reported	
	Owner Tank Id:	Not reported	
	Swrcb Tank Id:	10-000-010563-000004	
	Actv Date:	Not reported	
	Capacity:	500	
	Tank Use:	OIL	
	Stg:	WASTE	
	Content:	WASTE OIL	
	Number Of Tanks:	Not reported	
S95	STANDARD STATIONS INC	EDR US Hist Auto Stat	1009077986
West	953 BROADWAY ST		N/A
1/8-1/4	FRESNO, CA		
0.167 mi.			
883 ft.	Site 4 of 5 in cluster S		
Relative:	EDR Historical Auto Static	ins:	
Lower	Name:	STANDARD STATIONS INC	
	Year:	1965	
Actual:	Type:	GASOLINE STATIONS	
289 ft.			
006		BCDA SOC	4000002476
Q96 South	WHEEL CREATIONS PLUS 706 H ST	RCRA-SQG FINDS	1000203476 CAD982500415
1/8-1/4	FRESNO, CA 93721	FINDS	CAD902300413
0.169 mi.	TRESNO, CA 33721		
893 ft.	Site 2 of 4 in cluster Q		
Relative:	RCRA-SQG:		
Higher	Date form received by a	agency: 03/06/1990	
	Facility name:	WHEEL CREATIONS PLUS	
Actual:	Facility address:	706 H ST	
293 ft.		FRESNO, CA 93721	
	EPA ID:	CAD982500415	
	Contact:	ENVIRONMENTAL MANAGER	
	Contact address:	706 H ST	
	O sector start	FRESNO, CA 93721	
	Contact country:	US	
	Contact telephone:	(209) 233-3654	
	Contact email:	Not reported	
	EPA Region:	09 Small Small Quantity Concentar	
	Classification:	Small Small Quantity Generator	
	Description:	Handler: generates more than 100 and less than 1000 kg of hazardous	
		waste during any calendar month and accumulates less than 6000 kg of	

hazardous waste at any time; or generates 100 kg or less of hazardous

S101622184

EDR ID Number Database(s) EPA ID Number

WHEEL CREATIONS PLUS (Continued)

waste during any calendar month, and accumulates more than 1000 kg of hazardous waste at any time

Owner/Operator Summary: Owner/operator name: Owner/operator address: Owner/operator country: Owner/operator telephone: Legal status: Owner/Operator Type: Owner/Op start date: Owner/Op end date:	WHEEL CREATIONS INC NOT REQUIRED NOT REQUIRED, ME 99999 Not reported (415) 555-1212 Private Owner Not reported Not reported
Owner/operator name: Owner/operator address:	NOT REQUIRED NOT REQUIRED NOT REQUIRED, ME 99999
Owner/operator country:	Not reported
Owner/operator telephone: Legal status:	(415) 555-1212 Private
Owner/Operator Type:	Operator
Owner/Op start date:	Not reported
Owner/Op end date:	Not reported
Handler Activities Summary: U.S. importer of hazardous wa Mixed waste (haz. and radioa Recycler of hazardous waste: Transporter of hazardous wass Treater, storer or disposer of I Underground injection activity On-site burner exemption: Furnace exemption: Used oil fuel burner: Used oil fuel burner: Used oil processor: User oil refiner: Used oil fuel marketer to burn Used oil fuel marketer to burn Used oil Specification marketer Used oil transfer facility: Used oil transporter:	ctive): No No ste: No HW: No : No No No No er: No er: No No No No No No No
Violation Status: FINDS:	No violations found
Registry ID:	110002833630

Environmental Interest/Information System

RCRAInfo is a national information system that supports the Resource Conservation and Recovery Act (RCRA) program through the tracking of events and activities related to facilities that generate, transport, and treat, store, or dispose of hazardous waste. RCRAInfo allows RCRA program staff to track the notification, permit, compliance, and corrective action activities required under RCRA.

1000203476

Database(s)

899 ft. Site 3 of 4 in cluster Q Relative: EDR Historical Auto Stations: Higher Name: CALIFORNIA AUTO REPAIR Year: 1999 Actual: Address: 704 H ST Name: CALIFORNIA AUTO REPAIR Year: 2000 Address: 704 H ST Name: CALIFORNIA AUTO REPAIR Year: 2000 Address: 704 H ST Name: CALIFORNIA AUTO REPAIR Year: 2001 Address: 704 H ST Name: CALIFORNIA AUTO REPAIR Year: 2001 Address: 704 H ST Name: CALIFORNIA AUTO REPAIR Year: 2002 Address: 704 H ST Name: C & TAUTO BODY SHOP Year: 2004 Address: 704 H ST Name: C T BODY SHOP Year: 2004 Address: 704 H ST Name: AAA AUTOMATIC TRANSMISSION Year: 2005 Addresss: 704	Q97 South 1/8-1/4 0.170 mi.	704 H ST FRESNO, CA 93721		EDR US Hist Auto Stat	1015607828 N/A
Name: Year:CALIFORNIA AUTO REPAIR 1999Actual: 293 ft.Address:704 H STName: Year: Address:CALIFORNIA AUTO REPAIR 2000 Address:CALIFORNIA AUTO REPAIR Year: 2001 Address:CALIFORNIA AUTO REPAIR Year: 2001 Address:Name: Year: Address:CALIFORNIA AUTO REPAIR 		Site 3 of 4 in cluster Q			
Year:1999Actual:Address:704 H ST293 ft.Address:704 H STName:CALIFORNIA AUTO REPAIR Year:2000 Address:Name:CALIFORNIA AUTO REPAIR Year:2001 Address:Name:CALIFORNIA AUTO REPAIR Year:2001 Address:Name:CALIFORNIA AUTO REPAIR Year:2002 Address:Name:CALIFORNIA AUTO REPAIR Year:2003 Address:Name:CALIFORNIA AUTO BODY SHOP Year:2003 Address:Name:CT BODY SHOP Year:2004 Address:Name:AAA AUTOMATIC TRANSMISSION Year:2005 Address:Name:AAA AUTOMATIC TRANSMISSION Year:2005 Address:Name:AAA AUTOMATIC TRANSMISSION Year:2005 Address:Name:AAA AUTOMATIC TRANSMISSION Year:2005 Address:Name:AAA AUTOMATIC TRANSMISSION	Relative:				
Actual: 293 ft.Address:704 H STName: Year: Address:CALIFORNIA AUTO REPAIR Year: 2000 Address:2000 Address:Name: Year: Address:CALIFORNIA AUTO REPAIR Year: 2001 Address:2001 Address:Name: Year: Year: Address:CALIFORNIA AUTO REPAIR Year: 2002 Address:2001 Address:Name: Year: Year: Address:CALIFORNIA AUTO REPAIR Year: 2002 Address:2002 Address:Name: Year: Year: Address:CALIFORNIA AUTO REPAIR Year: 2002 Address:2002 Address:Name: Year: Year: Address:C & T AUTO BODY SHOP Year: 2003 Address:2003 Address:Name: Year: Address:CT BODY SHOP Year: 2004 Address:2004 Address:Name: Year: Address:CT BODY SHOP Year: 2005 Address:2004 Address:Name: Year: Address:AAA AUTOMATIC TRANSMISSION Year: 2005 Address:AAA AUTOMATIC TRANSMISSION Year: 2005 Address:Name: Year: Year: Address:AAA AUTOMATIC TRANSMISSION Year: Address:AAA AUTOMATIC TRANSMISSION Year: Address:Name: Year: Year: Year: Address:AAA AUTOMATIC TRANSMISSION Year: Y	Higher				
293 ft. Name: CALIFORNIA AUTO REPAIR Year: 2000 Address: 704 H ST Name: CALIFORNIA AUTO REPAIR Year: 2001 Address: 704 H ST Name: CALIFORNIA AUTO REPAIR Year: 2001 Address: 704 H ST Name: CALIFORNIA AUTO REPAIR Year: 2002 Address: 704 H ST Name: C & T AUTO BODY SHOP Year: 2003 Address: 704 H ST Name: C T BODY SHOP Year: 2004 Address: 704 H ST Name: CT BODY SHOP Year: 2004 Address: 704 H ST Name: AAA AUTOMATIC TRANSMISSION Year: 2005 Address: 704 H ST Name: AAA AUTOMATIC TRANSMISSION Year: 2005 Address: 704 H ST Name: AAA AUTOMATIC TRANSMISSION	Actual				
Year:2000Address:704 H STName:CALIFORNIA AUTO REPAIRYear:2001Address:704 H STName:CALIFORNIA AUTO REPAIRYear:2002Address:704 H STName:C & T AUTO BODY SHOPYear:2003Address:704 H STName:CT BODY SHOPYear:2004Address:704 H STName:CT BODY SHOPYear:2004Address:704 H STName:AAA AUTOMATIC TRANSMISSIONYear:2005Address:704 H STName:AAA AUTOMATIC TRANSMISSION		Address:	704 H SI		
Address:T04 H STName:CALIFORNIA AUTO REPAIR Year:Address:704 H STName:CALIFORNIA AUTO REPAIR Year:Year:2002 Address:Address:704 H STName:C & T AUTO BODY SHOP Year:Year:2003 Address:Address:704 H STName:C & T AUTO BODY SHOP Year:Year:2003 Address:Address:704 H STName:CT BODY SHOP Year:Year:2004 Address:Address:704 H STName:AAA AUTOMATIC TRANSMISSION Year:Year:2005 Address:Address:704 H ST		Name:	CALIFORNIA AUTO REPAIR		
Name:CALIFORNIA AUTO REPAIR Year:Year:2001 Address:Address:704 H STName:CALIFORNIA AUTO REPAIR Year:Year:2002 Address:Address:704 H STName:C & T AUTO BODY SHOP Year:Year:2003 Address:Address:704 H STName:CT BODY SHOP Year:Year:2004 Address:Address:704 H STName:CT BODY SHOP Year:Year:2004 Address:Address:704 H STName:AAA AUTOMATIC TRANSMISSION Year:Year:2005 Address:Address:704 H STName:AAA AUTOMATIC TRANSMISSION Year:Name:AAA AUTOMATIC TRANSMISSION Year:Name:AAA AUTOMATIC TRANSMISSIONYear:2005 Address:Address:704 H STName:AAA AUTOMATIC TRANSMISSIONYear:2005 Address:Address:704 H ST		Year:	2000		
Year:2001Address:704 H STName:CALIFORNIA AUTO REPAIRYear:2002Address:704 H STName:C & T AUTO BODY SHOPYear:2003Address:704 H STName:CT BODY SHOPYear:2004Address:704 H STName:AAA AUTOMATIC TRANSMISSIONYear:2005Address:704 H ST		Address:	704 H ST		
Address:704 H STName:CALIFORNIA AUTO REPAIRYear:2002Address:704 H STName:C & T AUTO BODY SHOPYear:2003Address:704 H STName:CT BODY SHOPYear:2004Address:704 H STName:2004Address:704 H STName:AAA AUTOMATIC TRANSMISSIONYear:2005Address:704 H STName:AAA AUTOMATIC TRANSMISSION		Name:	CALIFORNIA AUTO REPAIR		
Name:CALIFORNIA AUTO REPAIRYear:2002Address:704 H STName:C & T AUTO BODY SHOPYear:2003Address:704 H STName:CT BODY SHOPYear:2004Address:704 H STName:AAA AUTOMATIC TRANSMISSIONYear:2005Address:704 H STName:AAA AUTOMATIC TRANSMISSION		Year:	2001		
Year:2002Address:704 H STName:C & T AUTO BODY SHOPYear:2003Address:704 H STName:CT BODY SHOPYear:2004Address:704 H STName:AAA AUTOMATIC TRANSMISSIONYear:2005Address:704 H STName:AAA AUTOMATIC TRANSMISSIONYear:2005Address:704 H STName:AAA AUTOMATIC TRANSMISSIONYear:2005Address:704 H STName:AAA AUTOMATIC TRANSMISSIONYear:2005Address:704 H STName:AAA AUTOMATIC TRANSMISSION		Address:	704 H ST		
Address:704 H STName:C & T AUTO BODY SHOPYear:2003Address:704 H STName:CT BODY SHOPYear:2004Address:704 H STName:2004Address:704 H STName:AAA AUTOMATIC TRANSMISSIONYear:2005Address:704 H STName:AAA AUTOMATIC TRANSMISSIONYear:2005Address:704 H STName:AAA AUTOMATIC TRANSMISSIONYear:2005Address:704 H STName:AAA AUTOMATIC TRANSMISSIONYear:2005Address:704 H ST		Name:	CALIFORNIA AUTO REPAIR		
Name:C & T AUTO BODY SHOPYear:2003Address:704 H STName:CT BODY SHOPYear:2004Address:704 H STName:AAA AUTOMATIC TRANSMISSIONYear:2005Address:704 H STName:AAA AUTOMATIC TRANSMISSIONYear:2005Address:704 H STName:AAA AUTOMATIC TRANSMISSIONYear:2005Address:704 H STName:AAA AUTOMATIC TRANSMISSIONYear:2005Address:704 H STName:AAA AUTOMATIC TRANSMISSION		Year:	2002		
Year:2003Address:704 H STName:CT BODY SHOPYear:2004Address:704 H STName:AAA AUTOMATIC TRANSMISSIONYear:2005Address:704 H STName:AAA AUTOMATIC TRANSMISSIONYear:2005Address:704 H STName:AAA AUTOMATIC TRANSMISSIONYear:2005Address:704 H STName:AAA AUTOMATIC TRANSMISSION		Address:	704 H ST		
Address:704 H STName:CT BODY SHOPYear:2004Address:704 H STName:AAA AUTOMATIC TRANSMISSIONYear:2005Address:704 H STName:AAA AUTOMATIC TRANSMISSIONYear:2005Address:704 H STName:AAA AUTOMATIC TRANSMISSIONName:AAA AUTOMATIC TRANSMISSION					
Name:CT BODY SHOPYear:2004Address:704 H STName:AAA AUTOMATIC TRANSMISSIONYear:2005Address:704 H STName:AAA AUTOMATIC TRANSMISSIONYear:2005Address:704 H STName:AAA AUTOMATIC TRANSMISSION		Year:	2003		
Year:2004Address:704 H STName:AAA AUTOMATIC TRANSMISSIONYear:2005Address:704 H STName:AAA AUTOMATIC TRANSMISSION		Address:	704 H ST		
Address:704 H STName:AAA AUTOMATIC TRANSMISSIONYear:2005Address:704 H STName:AAA AUTOMATIC TRANSMISSION		Name:	CT BODY SHOP		
Name:AAA AUTOMATIC TRANSMISSIONYear:2005Address:704 H STName:AAA AUTOMATIC TRANSMISSION		Year:	2004		
Year:2005Address:704 H STName:AAA AUTOMATIC TRANSMISSION		Address:	704 H ST		
Address: 704 H ST Name: AAA AUTOMATIC TRANSMISSION			AAA AUTOMATIC TRANSMISSION		
Name: AAA AUTOMATIC TRANSMISSION		Year:			
		Address:	704 H ST		
N/ 0000					
		Year:	2006		
Address: 704 H ST		Address:	704 H ST		

T98 SSE 1/8-1/4 0.171 mi. 901 ft.	KUYUDJIAN ARACA 651 BROADWAY FRESNO, CA Site 1 of 10 in cluster T		EDR US Hist Auto Stat	1009074599 N/A
Relative: Higher Actual: 292 ft.	EDR Historical Auto St Name: Year: Type:	ations: KUYUDJIAN ARACA 1947 RADIATOR REPAIRERS-AUTOMOBILE		

				
Map ID Direction Distance Elevation S99 West 1/8-1/4 0.171 mi. 902 ft. Relative: Lower Actual: 289 ft. Q100 South 1/8-1/4 0.171 mi. 905 ft. Relative: Higher Actual: 293 ft.		MAP FINDINGS		
Distance	Site		Database(s)	EDR ID Number EPA ID Number
West 1/8-1/4	ISAKOOLIAN B V 959 BROADWAY ST FRESNO, CA		EDR US Hist Cleaners	1009185483 N/A
	Site 5 of 5 in cluster S			aners 1009185483 N/A
Lower	EDR Historical Cleaners: Name: Year: Type:	ISAKOOLIAN B V 1927 CLOTHES PRESSERS CLEANERS AND REPAIREF	25	
	1990.			
South 1/8-1/4	702 H ST FRESNO, CA 93721		EDR US Hist Auto Stat	
-	Site 4 of 4 in cluster Q			
	EDR Historical Auto Statio Name: Year:	ons: LOS AMIGOS BODY SHOP 2001		
	Address:	702 H ST		
	Name: Year:	TOROS BODY SHOP 2003		
	Address:	702 H ST		
	Name: Year:	VARGAS AUTO REPAIR 2007		
	Address:	702 H ST		
	Name: Year:	VARGAS AUTO REPAIR 2008		
	Address:	702 H ST		
	Name: Year:	VARGAS AUTO REPAIR 2010		
	Address:	702 H ST		
U101 NE 1/8-1/4 0.174 mi.	CALTRANS 826/850 L ST FRESNO, CA 93721		CUPA Listings	
921 ft.	Site 1 of 2 in cluster U			
Relative: Higher	CUPA FRESNO: Region:	FRESNO		
Actual: 292 ft.	Facility ID: Cross Street: APM Number: CERS Id: SWIS Number: GIS Latitude: GIS Longitude:	FA0275735 Not reported Not reported Not reported Not reported Not reported Not reported		

Not reported Not reported Not reported Not reported HAZ MAT DISCLOSURE-BELOW REPORTING QUANTITY

GIS Longitude: Program Element:

Database(s)

T102 SSE 1/8-1/4 0.176 mi.	ARROW ELECTRIC MOTOR SERV 645 BROADWAY ST FRESNO, CA 93721	ICE		CUPA Listings EMI	S104575213 N/A
929 ft.	Site 2 of 10 in cluster T				
Relative: Higher Actual: 292 ft.	Facility ID: Cross Street: APM Number: CERS Id: SWIS Number: GIS Latitude: GIS Longitude:	FRESNO FA0276007 Not reported 468-294-01 & 0 Not reported Not reported Not reported Not reported SMALL HAZAE	02 RDOUS MATERIALS HANDLER		
	Region: Facility ID: Cross Street: APM Number: CERS Id: SWIS Number: GIS Latitude: GIS Longitude:	FRESNO FA0276007 Not reported 468-294-01 & 0 Not reported Not reported Not reported Not reported HAZARDOUS)2 WASTE GENERATOR (SQG)		
	EMI: Year: County Code: Air Basin: Facility ID: Air District Name: SIC Code: Air District Name: Community Health Air Pollution Consolidated Emission Reporti Total Organic Hydrocarbon Gas Reactive Organic Gases Tons/ Carbon Monoxide Emissions To NOX - Oxides of Nitrogen Tons SOX - Oxides of Sulphur Tons/ Particulate Matter Tons/Yr: Part. Matter 10 Micrometers & S Year: County Code: Air Basin: Facility ID: Air District Name: SIC Code: Air District Name: SIC Code: Air District Name: Community Health Air Pollution Consolidated Emission Reporti Total Organic Hydrocarbon Gas Reactive Organic Gases Tons/ Carbon Monoxide Emissions To NOX - Oxides of Nitrogen Tons SOX - Oxides of Sulphur Tons/	ng Rule: ses Tons/Yr: Yr: ons/Yr: s/Yr: Yr: Smllr Tons/Yr: mg Rule: ses Tons/Yr: Yr: ons/Yr: s/Yr:	2002 10 SJV 61 SJU 7629 SAN JOAQUIN VALLEY UNIFIED APO Not reported 1 1 1 0 0 0 0 2005 10 SJV 61 SJU 7629 SAN JOAQUIN VALLEY UNIFIED APO Not reported Not reported Not reported Not reported Not reported Not reported Not reported .7900159406407009887 .550399639958143236 0 .1149819979071617 .000492779991030693		

ARROW ELECTRIC MOTOR SERVICE (Continued)

Database(s)

EDR ID Number EPA ID Number

S104575213

Particulate Matter Tons/Yr: Part. Matter 10 Micrometers & Smllr Tons/Yr:	0 0
Year: County Code: Air Basin: Facility ID: Air District Name: SIC Code: Air District Name: Community Health Air Pollution Info System: Consolidated Emission Reporting Rule: Total Organic Hydrocarbon Gases Tons/Yr: Reactive Organic Gases Tons/Yr: Reactive Organic Gases Tons/Yr: Carbon Monoxide Emissions Tons/Yr: NOX - Oxides of Nitrogen Tons/Yr: SOX - Oxides of Sulphur Tons/Yr: Particulate Matter Tons/Yr: Part. Matter 10 Micrometers & Smllr Tons/Yr:	2006 10 SJV 61 SJU 7629 SAN JOAQUIN VALLEY UNIFIED APCD Not reported Not reported .7900159406407009887 .550399639958143236 0 .1149819979071617 .000492779991030693 0 0
Year: County Code: Air Basin: Facility ID: Air District Name: SIC Code: Air District Name: Community Health Air Pollution Info System: Consolidated Emission Reporting Rule: Total Organic Hydrocarbon Gases Tons/Yr: Reactive Organic Gases Tons/Yr: Reactive Organic Gases Tons/Yr: Carbon Monoxide Emissions Tons/Yr: NOX - Oxides of Nitrogen Tons/Yr: SOX - Oxides of Sulphur Tons/Yr: Particulate Matter Tons/Yr: Part. Matter 10 Micrometers & Smllr Tons/Yr:	2007 10 SJV 61 SJU 7629 SAN JOAQUIN VALLEY UNIFIED APCD Not reported Not reported .7900159406407009887 .550399639958143236 0 .1149819979071617 .000492779991030693 0 0
Year: County Code: Air Basin: Facility ID: Air District Name: SIC Code: Air District Name: Community Health Air Pollution Info System: Consolidated Emission Reporting Rule: Total Organic Hydrocarbon Gases Tons/Yr: Reactive Organic Gases Tons/Yr: Reactive Organic Gases Tons/Yr: Carbon Monoxide Emissions Tons/Yr: NOX - Oxides of Nitrogen Tons/Yr: SOX - Oxides of Sulphur Tons/Yr: Particulate Matter Tons/Yr: Part. Matter 10 Micrometers & Smllr Tons/Yr:	2007 10 SJV 61 SJU 7629 SAN JOAQUIN VALLEY UNIFIED APCD Not reported Not reported .7900159406407009887 .550399639958143236 0 .1149819979071617 .000492779991030693 0 0

Database(s)

U103 NE 1/8-1/4	PETERSON INVESTMENTS 850 L ST FRESNO, CA 93721		HIST CORTESE LUST CUPA Listings	S104869704 N/A
0.177 mi. 932 ft.	Site 2 of 2 in cluster U		SWEEPS UST	
Relative: Higher Actual: 292 ft.	CORTESE: Region: Facility County Code: Reg By: Reg Id:	CORTESE 10 LTNKA 5T10000431		
	Site History:	STATE T0601900422 36.734187 -119.78631 LUST Cleanup Site Completed - Case Closed 09/23/2002 FRESNO COUNTY STR FRESNO COUNTY STR FRESNO COUNTY 5T10000431 FA0269339 Not reported Soil acern: Waste Oil / Motor / Hydraulic / Lubricating Not reported		
	Contact: Global Id: Contact Type: Contact Name: Organization Name: Address: City: Email: Phone Number:	T0601900422 Local Agency Caseworker STEVEN T RHODES FRESNO COUNTY P O BOX 11867 FRESNO srhodes@co.fresno.ca.us Not reported		
	Regulatory Activities: Global Id: Action Type: Date: Action: Global Id: Action Type: Date: Action: Global Id: Action Type: Date: Action Type: Date: Action: Global Id:	T0601900422 Other 01/01/1950 Leak Reported T0601900422 Other 01/01/1950 Leak Discovery T0601900422 ENFORCEMENT 09/23/2002 Closure/No Further Action Letter T0601900422		

Database(s)

Action Type:	Other	
Date:	01/01/1950	
Action:	Leak Stopped	
LUST REG 5:		
0		
	5T10000431	
	Soil only NASTE OIL	
	DAM	
	Local	
	LUST	
	V/A	
CUPA FRESNO:		
Region:	FRESNO	
Facility ID: Cross Street:	FA0269339	
APM Number:	Not reported Not reported	
CERS Id:	Not reported	
SWIS Number:	Not reported	
GIS Latitude:	Not reported	
GIS Longitude:	Not reported	
Program Element:	UST REMOVAL/CLOSURE W/2 TANKS	
Region:	FRESNO	
Facility ID:	FA0269339	
Cross Street:	Not reported	
APM Number:	Not reported	
CERS Id: SWIS Number:	Not reported Not reported	
GIS Latitude:	Not reported	
GIS Longitude:	Not reported	
Program Element:	FORMER CONTAMINATED SITE/NO FURTHER ACTION	
0		
SWEEPS UST:	Netroported	
Status: Comp Number:	Not reported 1228	
Number:	Not reported	
Board Of Equalizat		
Referral Date:	Not reported	
Action Date:	Not reported	
Created Date:	Not reported	
Tank Status:	Not reported	
Owner Tank Id:	Not reported	
Swrcb Tank Id:	10-000-001228-000001	
Actv Date:	Not reported	
Capacity:	600 01	
Tank Use:	OIL	
Stg: Content:	WASTE WASTE OIL	
Number Of Tanks:	2	
	2	
Status:	Not reported	

Database(s)

EDR ID Number EPA ID Number

PETERSON INVESTMENTS (Continued)

Comp Number: Number: Board Of Equalization: Referral Date: Action Date: Created Date: Tank Status: Owner Tank Id: Swrcb Tank Id: Actv Date: Capacity: Tank Use: Stg: Content:	1228 Not reported Not reported Not reported Not reported Not reported Not reported 10-000-001228-000002 Not reported 600 OIL WASTE WASTE OIL
Stg: Content: Number Of Tanks:	WASTE WASTE OIL Not reported
	•

V104 FRESNO OFFICE MACHINES ESE 660 VAN NESS AVE FRESNO CA 93721

1/8-1/4 0.184 mi 969 ft.

1/8-1/4 0.184 mi.	FRESNO, CA 93721	
969 ft.	Site 1 of 3 in cluster V	
Relative:	HIST UST:	
Higher	Region:	STATE
Actual:	Facility ID:	00000058831
292 ft.	Facility Type:	Other OFFICE MACHINE REPAI
	Other Type: Total Tanks:	0002
	Contact Name:	ROBERT RYAN
	Telephone:	2092644667
	Owner Name:	ROBERT RYAN
	Owner Address:	660 VAN NESS
	Owner City,St,Zip:	FRESNO, CA 93721
	Tank Num:	001
	Container Num:	1
	Year Installed:	1964
	Tank Capacity:	0000000
	Tank Used for:	PRODUCT
	Type of Fuel: Tank Construction:	Not reported 3/16 inches
	Leak Detection:	Visual
	Tank Num:	002
	Container Num:	2
	Year Installed:	1952
	Tank Capacity:	00000025
	Tank Used for:	PRODUCT Not reported
	Type of Fuel: Tank Construction:	Not reported 3/16 inches
		3/10/110/163

Visual

Leak Detection:

HIST UST U001592367 N/A

TC3603526.2s Page 66

Database(s)

V105 ESE 1/8-1/4 0.184 mi.	FRESNO OFFICE MACHIN 660 VAN NESS FRESNO, CA 93721	IES	CA FID UST SWEEPS UST	S101622176 N/A
969 ft.	Site 2 of 3 in cluster V			
Relative: Higher Actual: 292 ft.	Regulated By: Regulated ID: Cortese Code: SIC Code: Facility Phone: Mail To: Mailing Address: Mailing Address 2: Mailing City,St,Zip: Contact: Contact Phone: DUNs Number: NPDES Number: EPA ID: Comments:	10003747 JTNKA D0058831 Not reported Not reported 2092644667 Not reported 660 VAN NESS Not reported FRESNO 93721 Not reported Not reported Not reported Not reported Not reported Not reported Not reported Not reported Not reported Not reported		
	Status.			
	SWEEPS UST: Status: Comp Number: Number: Board Of Equalization Referral Date: Action Date: Created Date: Tank Status: Owner Tank Id: Swrcb Tank Id: Actv Date: Capacity: Tank Use: Stg: Content: Number Of Tanks:	07-01-85 Not reported 02-29-88 A 1 10-000-058831-000001 07-01-85 Not reported UNKNOWN P Not reported 2 Active 58831		
	Number: Board Of Equalization Referral Date: Action Date: Created Date: Tank Status: Owner Tank Id: Swrcb Tank Id: Actv Date: Capacity: Tank Use: Stg: Content: Number Of Tanks:	9		

Map ID Direction Distance Elevation	Site	MAP FINDINGS	Patabase(s)	EDR ID Number EPA ID Number
T106 SSE 1/8-1/4 0.184 mi.	VOLPA S GARAGE & BODY W 635 BROADWAY ST FRESNO, CA	VORKS EDR US His	t Auto Stat	1009075201 N/A
973 ft.	Site 3 of 10 in cluster T			
Relative: Higher	EDR Historical Auto Stations: Name: H	: OLLINGSWORTH L A		
-		932		
Actual: 292 ft.	Туре: А	UTOMOBILE REPAIRING		
	Name: V	OLPA S GARAGE & BODY WORKS		
		958		
	Type: A	UTOMOBILE REPAIRING		
107 North 1/8-1/4 0.186 mi. 984 ft.	FMFCD - NURP 2100 TULARE ST, ROWELL B FRESNO, CA 93721	LDG#300	SLIC	S106486252 N/A
Relative: Higher	SLIC: Region: Facility Status:	STATE Completed - Case Closed		
Actual: 293 ft.	Status Date: Global Id: Lead Agency: Lead Agency Case Number Latitude: Longitude: Case Type: Case Worker: Local Agency: RB Case Number: File Location: Potential Media Affected: Potential Contaminants of Site History:	02/10/1989 SLT5FT234498 CENTRAL VALLEY RWQCB (REGION 5F) er: Not reported 36.8115 -119.7692 Cleanup Program Site JYH Not reported SLT5FT023 Not reported Soil	_	
108 SSE 1/8-1/4 0.189 mi. 1000 ft	ACE SERVICE INC. BROADWAY & VENTURA FRESNO, CA 92028		Notify 65	U000050461 N/A

Relative: Higher	Notify 65: Date Reported: Staff Initials:	Not reported Not reported
Actual: 293 ft.	Board File Number: Facility Type: Discharge Date: Incident Description:	Not reported Not reported Not reported 92028

1000 ft.

Map ID Direction		MAP FINDINGS		
Distance				EDR ID Number
Elevation	Site		Database(s)	EPA ID Number

T109 SSE 1/8-1/4	SCHEDLER'S ENGINE RE 626 BROADWAY FRESNO, CA 93721	BUILDING & SUPL CUPA Listings	S104867713 N/A
0.190 mi. 1005 ft.	Site 4 of 10 in cluster T		
Relative: Higher Actual:	CUPA FRESNO: Region: Facility ID: Cross Street:	FRESNO FA0271550 Not reported	
292 ft.	APM Number: CERS Id: SWIS Number: GIS Latitude: GIS Longitude: Brogrom Element:	468-291-09 Not reported Not reported Not reported Not reported MV FUEL/OIL/PROPANE ONLY IN AGST/UST MODEL PL	
	Program Element: Region: Facility ID: Cross Street: APM Number: CERS Id: SWIS Number: GIS Latitude: GIS Longitude: Program Element:	FRESNO FA0271550 Not reported 468-291-09 Not reported Not reported Not reported Not reported HAZARDOUS WASTE GENERATOR (CESQG)	
T110 SSE 1/8-1/4 0.190 mi. 1005 ft.	626 BROADWAY ST FRESNO, CA 93721 Site 5 of 10 in cluster T	EDR US Hist Auto Stat	1015582260 N/A
Relative: Higher	EDR Historical Auto Stati Name: Year:	ions: SCHEDLERS ENGINE REBUILDING AND SUPPLY INCORPORATED 1999	
Actual: 292 ft.	Address:	626 BROADWAY ST	
	Name: Year: Address: Name: Year: Address: Name: Year: Address: Name:	SCHEDLERS ENGINE REBUILDING AND SUPPLY INCORPORATED 2000 626 BROADWAY ST SCHEDLERS ENGINE RBLDNG & SPLY 2004 626 BROADWAY ST SCHEDLERS ENGINE REBUILDING 2005 626 BROADWAY ST SCHEDLERS ENGINE REBUILDING & SUPPL	
	Year: Address: Name:	2008 626 BROADWAY ST SCHEDLERS ENGINE REBUILDING & SUPPL	
	Year: Address: Name:	2009 626 BROADWAY ST SCHEDLERS ENGINE REBUILDING	
	Year:	2010	

Database(s)

	(Continued)		1015582260
	Address:	626 BROADWAY ST	
	Name: Year:	SCHEDLERS ENGINE REBUILDING & SUP	
	Address:	626 BROADWAY ST	
	Name: Year:	SCHEDLERS ENGINE REBUILDING & SUP 2012	
	Address:	626 BROADWAY ST	
W111 NNE 1/8-1/4 0.191 mi.	ROWELL COMPANY PRO 917 L ST FRESNO, CA 93721	OPERTY CUPA Listings	S104869706 N/A
1006 ft.	Site 1 of 6 in cluster W		
Relative: Higher	CUPA FRESNO: Region: Facility ID:	FRESNO FA0274155	
Actual: 293 ft.	Cross Street: APM Number: CERS Id:	Not reported 486-251-13 Not reported	
	SWIS Number: GIS Latitude:	Not reported Not reported	
	GIS Longitude: Program Element:	Not reported CLOSED UST FACILITY/NO CLOSURE REPORT	
T112 SSE 1/8-1/4	THOMAS RADIATOR MFC 627 BROADWAY ST FRESNO, CA	G CO EDR US Hist Auto Stat	1009074861 N/A
SSE	627 BROADWAY ST	G CO EDR US Hist Auto Stat	
SSE 1/8-1/4 0.191 mi. 1008 ft.	627 BROADWAY ST FRESNO, CA		
SSE 1/8-1/4 0.191 mi.	627 BROADWAY ST FRESNO, CA Site 6 of 10 in cluster T EDR Historical Auto Stat Name:	tions: THOMAS RADIATOR WORKS	
SSE 1/8-1/4 0.191 mi. 1008 ft. Relative: Higher Actual:	627 BROADWAY ST FRESNO, CA Site 6 of 10 in cluster T EDR Historical Auto Stat	tions:	
SSE 1/8-1/4 0.191 mi. 1008 ft. Relative: Higher	627 BROADWAY ST FRESNO, CA Site 6 of 10 in cluster T EDR Historical Auto Stat Name: Year: Type: Name:	tions: THOMAS RADIATOR WORKS 1958 AUTOMOBILE RADIATOR REPAIRING THOMAS RADIATOR WORKS	
SSE 1/8-1/4 0.191 mi. 1008 ft. Relative: Higher Actual:	627 BROADWAY ST FRESNO, CA Site 6 of 10 in cluster T EDR Historical Auto Stat Name: Year: Type:	tions: THOMAS RADIATOR WORKS 1958 AUTOMOBILE RADIATOR REPAIRING	
SSE 1/8-1/4 0.191 mi. 1008 ft. Relative: Higher Actual:	627 BROADWAY ST FRESNO, CA Site 6 of 10 in cluster T EDR Historical Auto Stat Name: Year: Type: Name: Year: Type: Name: Name:	tions: THOMAS RADIATOR WORKS 1958 AUTOMOBILE RADIATOR REPAIRING THOMAS RADIATOR WORKS 1962 AUTOMOBILE RADIATOR REPAIRERS THOMAS RADIATOR WORKS	
SSE 1/8-1/4 0.191 mi. 1008 ft. Relative: Higher Actual:	627 BROADWAY ST FRESNO, CA Site 6 of 10 in cluster T EDR Historical Auto Stat Name: Year: Type: Name: Year: Type: Type:	tions: THOMAS RADIATOR WORKS 1958 AUTOMOBILE RADIATOR REPAIRING THOMAS RADIATOR WORKS 1962 AUTOMOBILE RADIATOR REPAIRERS	
SSE 1/8-1/4 0.191 mi. 1008 ft. Relative: Higher Actual:	627 BROADWAY ST FRESNO, CA Site 6 of 10 in cluster T EDR Historical Auto Stat Name: Year: Type: Name: Year: Type: Name: Year: Type: Name: Year: Type:	tions: THOMAS RADIATOR WORKS 1958 AUTOMOBILE RADIATOR REPAIRING THOMAS RADIATOR WORKS 1962 AUTOMOBILE RADIATOR REPAIRERS THOMAS RADIATOR WORKS 1965 AUTOMOBILE RADIATOR REPAIRERS	
SSE 1/8-1/4 0.191 mi. 1008 ft. Relative: Higher Actual:	627 BROADWAY ST FRESNO, CA Site 6 of 10 in cluster T EDR Historical Auto Stat Name: Year: Type: Name: Year: Type: Name: Year: Type: Name: Year: Type: Name: Year: Type:	tions: THOMAS RADIATOR WORKS 1958 AUTOMOBILE RADIATOR REPAIRING THOMAS RADIATOR WORKS 1962 AUTOMOBILE RADIATOR REPAIRERS THOMAS RADIATOR WORKS 1965 AUTOMOBILE RADIATOR REPAIRERS THOMAS RADIATOR WORKS 1970	
SSE 1/8-1/4 0.191 mi. 1008 ft. Relative: Higher Actual:	627 BROADWAY ST FRESNO, CA Site 6 of 10 in cluster T EDR Historical Auto Stat Name: Year: Type: Name: Year: Type: Name: Year: Type: Name: Year: Type: Name: Year: Type: Name:	tions: THOMAS RADIATOR WORKS 1958 AUTOMOBILE RADIATOR REPAIRING THOMAS RADIATOR WORKS 1962 AUTOMOBILE RADIATOR REPAIRERS THOMAS RADIATOR WORKS 1965 AUTOMOBILE RADIATOR REPAIRERS THOMAS RADIATOR WORKS	
SSE 1/8-1/4 0.191 mi. 1008 ft. Relative: Higher Actual:	627 BROADWAY ST FRESNO, CA Site 6 of 10 in cluster T EDR Historical Auto Stat Name: Year: Type: Name: Year: Type: Name: Year: Type: Name: Year: Type: Name: Year: Type: Name: Year: Type: Name: Year:	tions: THOMAS RADIATOR WORKS 1958 AUTOMOBILE RADIATOR REPAIRING THOMAS RADIATOR WORKS 1962 AUTOMOBILE RADIATOR REPAIRERS THOMAS RADIATOR WORKS 1965 AUTOMOBILE RADIATOR REPAIRERS THOMAS RADIATOR WORKS 1970 AUTOMOBILE RADIATOR REPAIRERS THOMAS RADIATOR MFG CO	
SSE 1/8-1/4 0.191 mi. 1008 ft. Relative: Higher Actual:	627 BROADWAY ST FRESNO, CA Site 6 of 10 in cluster T EDR Historical Auto Stat Name: Year: Type: Name: Year: Type: Name: Year: Type: Name: Year: Type: Name: Year: Type:	tions: THOMAS RADIATOR WORKS 1958 AUTOMOBILE RADIATOR REPAIRING THOMAS RADIATOR WORKS 1962 AUTOMOBILE RADIATOR REPAIRERS THOMAS RADIATOR WORKS 1965 AUTOMOBILE RADIATOR REPAIRERS THOMAS RADIATOR WORKS 1970 AUTOMOBILE RADIATOR REPAIRERS	
SSE 1/8-1/4 0.191 mi. 1008 ft. Relative: Higher Actual:	627 BROADWAY ST FRESNO, CA Site 6 of 10 in cluster T EDR Historical Auto Stat Name: Year: Type: Name: Year: Type: Name: Year: Type: Name: Year: Type: Name: Year: Type: Name: Year: Type:	tions: THOMAS RADIATOR WORKS 1958 AUTOMOBILE RADIATOR REPAIRING THOMAS RADIATOR WORKS 1962 AUTOMOBILE RADIATOR REPAIRERS THOMAS RADIATOR WORKS 1965 AUTOMOBILE RADIATOR REPAIRERS THOMAS RADIATOR WORKS 1970 AUTOMOBILE RADIATOR REPAIRERS THOMAS RADIATOR MFG CO 1975	

Direction Distance		4	EDR ID Number
Elevation	Site	Database(
	THOMAS RADIATOR MFG	G CO (Continued)	1009074861
	Туре:	AUTOMOBILE RADIATOR REPAIRERS	
	Name:	THOMAS RADIATOR MFG CO	
	Year:		
	Туре:	AUTOMOBILE RADIATOR REPAIRERS	
	Name:	THOMAS RADIATOR MANUFACTURING CO	
	Year:		
	Type:	AUTOMOBILE RADIATOR REPAIRERS	
T449			no 5103915640
T113 SSE	THOMAS RADIATOR MAI 627 BROADWAY	NUFACTURING CUPA Listing	gs S102815640 N/A
1/8-1/4	FRESNO, CA 93721		
0.191 mi. 1008 ft.	Site 7 of 10 in cluster T		
Relative:	CUPA FRESNO:		
Higher	Region:	FRESNO	
	Facility ID:	FA0271551	
Actual:	Cross Street:	Not reported	
292 ft.	APM Number:	Not reported	
	CERS Id:	Not reported	
	SWIS Number:	Not reported	
	GIS Latitude:	Not reported	
	GIS Longitude:	Not reported	
	Program Element:	HAZ MAT DISCLOSURE-BELOW REPORTING QUANTITY	
T114 SSE	COT BROADWAY CT	EDR US Hist Auto St	
55⊑ 1/8-1/4	627 BROADWAY ST		N/A
0.191 mi.	FRESNO, CA 93721		
1008 ft.	Site 8 of 10 in cluster T		
Relative:	EDR Historical Auto Stat	tions:	
Higher	Name:	DANIELS PAUL	
	Year:	1947	
Actual: 292 ft.	Type:	RADIATOR REPAIRERS-AUTOMOBILE	
	Name:	THOMAS RADIATOR WORKS	
	Year:		
	Address:	627 BROADWAY ST	
	Name:	THOMAS RADIATOR WORKS	
	Year:	2000	
	A 1 1		

Address: 627 BROADWAY ST

Map ID		MAP FINDINGS		
Direction Distance		Ц	_	EDR ID Number
Elevation	Site		Database(s)	EPA ID Number
T115 SSE 1/8-1/4 0.192 mi. 1014 ft.	SCHEDLER S ART ENGINE 624-626 BROADWAY ST FRESNO, CA Site 9 of 10 in cluster T	REBUILDING & SUPPLY	EDR US Hist Auto Stat	1009077810 N/A
Relative: Higher	EDR Historical Auto Static Name: Year:	INS: SCHEDLER S ART ENGINE REBUILDING & SUPPL' 1965	ſ	
Actual: 292 ft.	Туре:	AUTOMOBILE REPAIRING		
T116 SSE 1/8-1/4 0.192 mi.	EVANS L E 625 BROADWAY ST FRESNO, CA		EDR US Hist Auto Stat	1009077714 N/A
1016 ft.	Site 10 of 10 in cluster T			
Relative: Higher	EDR Historical Auto Static Name: Year:	ns: EVANS L E 1932		
Actual: 292 ft.	Туре:	AUTOMOBILE REPAIRING		
X117 SE 1/8-1/4 0.193 mi. 1018 ft.	618 FULTON ST FRESNO, CA 93721 Site 1 of 4 in cluster X		EDR US Hist Auto Stat	1015578447 N/A
	EDR Historical Auto Static	2005		
Relative: Higher	Name:	FULTON AUTO REPAIR		
Actual: 292 ft.	Year: Address:	2002 618 FULTON ST		
W118 NNE 1/8-1/4	DICK S SERVICE STATION 2210 KERN FRESNO, CA		EDR US Hist Auto Stat	1009075190 N/A
NNE	2210 KERN		EDR US Hist Auto Stat	
NNE 1/8-1/4 0.193 mi. 1020 ft.	2210 KERN FRESNO, CA		EDR US Hist Auto Stat	
NNE 1/8-1/4 0.193 mi.	2210 KERN FRESNO, CA Site 2 of 6 in cluster W EDR Historical Auto Static Name:	ns: DICK S SERVICE STATION	EDR US Hist Auto Stat	
NNE 1/8-1/4 0.193 mi. 1020 ft. Relative:	2210 KERN FRESNO, CA Site 2 of 6 in cluster W EDR Historical Auto Static	ins:	EDR US Hist Auto Stat	
NNE 1/8-1/4 0.193 mi. 1020 ft. Relative: Higher Actual:	2210 KERN FRESNO, CA Site 2 of 6 in cluster W EDR Historical Auto Static Name: Year:	ns: DICK S SERVICE STATION 1947	EDR US Hist Auto Stat	
NNE 1/8-1/4 0.193 mi. 1020 ft. Relative: Higher Actual:	2210 KERN FRESNO, CA Site 2 of 6 in cluster W EDR Historical Auto Static Name: Year: Type:	ons: DICK S SERVICE STATION 1947 GASOLINE AND OIL SERVICE STATIONS	EDR US Hist Auto Stat	
NNE 1/8-1/4 0.193 mi. 1020 ft. Relative: Higher Actual:	2210 KERN FRESNO, CA Site 2 of 6 in cluster W EDR Historical Auto Static Name: Year: Type: Name:	ons: DICK S SERVICE STATION 1947 GASOLINE AND OIL SERVICE STATIONS DICK S SERVICE STATION	EDR US Hist Auto Stat	
NNE 1/8-1/4 0.193 mi. 1020 ft. Relative: Higher Actual:	2210 KERN FRESNO, CA Site 2 of 6 in cluster W EDR Historical Auto Static Name: Year: Type: Name: Year: Type:	ons: DICK S SERVICE STATION 1947 GASOLINE AND OIL SERVICE STATIONS DICK S SERVICE STATION 1958 GASOLINE STATIONS	EDR US Hist Auto Stat	
NNE 1/8-1/4 0.193 mi. 1020 ft. Relative: Higher Actual:	2210 KERN FRESNO, CA Site 2 of 6 in cluster W EDR Historical Auto Static Name: Year: Type: Name: Year: Year:	ons: DICK S SERVICE STATION 1947 GASOLINE AND OIL SERVICE STATIONS DICK S SERVICE STATION 1958	EDR US Hist Auto Stat	

Map ID		MAP FINDINGS		
Direction Distance Elevation	Site	ų	Database(s)	EDR ID Number EPA ID Number
119 ENE 1/8-1/4 0.193 mi. 1020 ft.	FREUND L G 2220 INYO ST FRESNO, CA	ED	R US Hist Auto Stat	1009077216 N/A
Relative: Higher	EDR Historical Auto St Name:	FREUND L G		
Actual: 292 ft.	Year: Type:	1927 AUTOMOBILE REPAIRING AND SERVICE STATIONS		
W120 NNE 1/8-1/4 0.195 mi.	RUBEN SHELL SERVICI 2210 KERN ST FRESNO, CA 93721 Site 2 of 6 in cluster W	≣	HIST UST	U001592401 N/A
1028 ft. Relative:	Site 3 of 6 in cluster W HIST UST:			
Higher Actual: 293 ft.	Region: Facility ID: Facility Type: Other Type: Total Tanks: Contact Name: Telephone: Owner Name: Owner Address: Owner City,St,Zip: Tank Num: Container Num: Year Installed: Tank Capacity: Tank Used for: Type of Fuel: Tank Construction: Leak Detection:	STATE 00000057437 Gas Station Not reported 0003 VIGEN HONARCHIAN 2092370198 RUBEN SHELL SERVICE 2210 KERN STR. FRESNO, CA 93721 001 1 Not reported 00014000 PRODUCT UNLEADED Not reported None		
	Tank Num: Container Num: Year Installed: Tank Capacity: Tank Used for: Type of Fuel: Tank Construction: Leak Detection: Tank Num: Container Num: Year Installed: Tank Capacity: Tank Used for: Type of Fuel: Tank Construction: Leak Detection:	002 2 Not reported 00014000 PRODUCT REGULAR Not reported None 003 3 Not reported 00014000 PRODUCT PREMIUM Not reported None		

Map ID		MAP FINDINGS		
Direction Distance Elevation	Site	1	Database(s)	EDR ID Number EPA ID Number
W121 NNE 1/8-1/4 0.195 mi. 1028 ft.	SHELL 2210 KERN FRESNO, CA 93721 Site 4 of 6 in cluster W		CUPA Listings	S106176328 N/A
Relative: Higher Actual: 293 ft.	CUPA FRESNO: Region: Facility ID: Cross Street: APM Number: CERS Id: SWIS Number: GIS Latitude: GIS Longitude: Program Element:	FRESNO FA0169959 Not reported 468-215-21 Not reported Not reported Not reported UST REMOVAL/CLOSURE W/5 TANKS		
W122 NNE 1/8-1/4 0.195 mi. 1028 ft.	DICK S SERVICE STATION 2210 KERN ST FRESNO, CA		EDR US Hist Auto Stat	1009075493 N/A
1028 π.	Site 5 of 6 in cluster W			
Relative: Higher Actual: 293 ft.	EDR Historical Auto Static Name: Year: Type:	ons: DICK S SERVICE STATION 1965 GASOLINE STATIONS		
	Name: Year: Type: Name: Year: Type: Name: Year: Type:	DICK S SERVICE STATION 1975 GASOLINE STATIONS RUBEN S SERVICE STA 1980 GASOLINE STATIONS RUBEN S SERVICE STA 1986 GASOLINE STATIONS		
	Name: Year: Type:	KERN STREET SERVICE STATION 1990 GASOLINE STATIONS		

W123 NNE 1/8-1/4 0.195 mi. 1028 ft.	FORMER SHELL STATION 2210 KERN ST FRESNO, CA 93721 Site 6 of 6 in cluster W	
Relative: Higher Actual: 293 ft.	CA FID UST: Facility ID: Regulated By: Regulated ID: Cortese Code: SIC Code: Facility Phone: Mail To:	10001399 UTNKI 00057437 Not reported Not reported 2094861321 Not reported

CA FID UST S101581474 SWEEPS UST N/A

Database(s)

EDR ID Number EPA ID Number

FORMER SHELL STATION (Continued)

Mailing Address 2: Mailing City,St,Zip: F Contact: M Contact Phone: M DUNs Number: M NPDES Number: M EPA ID: M Comments: M	230 W PAUL AVE Not reported FRESNO 93721 Not reported Not reported Not reported Not reported Not reported Not reported nactive
SWEEPS UST: Status: Comp Number: Number: Board Of Equalization: Referral Date: Action Date: Created Date: Tank Status: Owner Tank Id: Swrcb Tank Id: Actv Date: Capacity: Tank Use: Stg: Content: Number Of Tanks:	Not reported 57437 Not reported 44-004527 Not reported Not reported Not reported Not reported 10-000-057437-000001 Not reported 10000 M.V. FUEL PRODUCT REG UNLEADED 5
Status:	Not reported
Comp Number:	57437
Number:	Not reported
Board Of Equalization:	44-004527
Referral Date:	Not reported
Action Date:	Not reported
Created Date:	Not reported
Tank Status:	Not reported
Owner Tank Id:	Not reported
Swrcb Tank Id:	10-000-057437-000002
Actv Date:	Not reported
Capacity:	500
Tank Use:	M.V. FUEL
Stg:	PRODUCT
Content:	LEADED
Number Of Tanks:	Not reported
Status:	Not reported
Comp Number:	57437
Number:	Not reported
Board Of Equalization:	44-004527
Referral Date:	Not reported
Action Date:	Not reported
Created Date:	Not reported
Tank Status:	Not reported
Owner Tank Id:	Not reported
Swrcb Tank Id:	10-000-057437-000003
Actv Date:	Not reported

S101581474

Database(s)

EDR ID Number EPA ID Number

S101581474

MER SHELL STATION	(Continued)
Capacity: Tank Use: Stg: Content: Number Of Tanks:	4000 M.V. FUEL PRODUCT REG UNLEADED Not reported
Status: Comp Number: Number: Board Of Equalization: Referral Date: Action Date: Created Date: Tank Status: Owner Tank Id: Swrcb Tank Id: Swrcb Tank Id: Actv Date: Capacity: Tank Use: Stg: Content: Number Of Tanks:	Not reported 57437 Not reported 44-004527 Not reported Not reported Not reported Not reported 10-000-057437-000004 Not reported 500 M.V. FUEL PRODUCT LEADED Not reported
Status: Comp Number: Number: Board Of Equalization: Referral Date: Action Date: Created Date: Tank Status: Owner Tank Id: Swrcb Tank Id: Swrcb Tank Id: Actv Date: Capacity: Tank Use: Stg: Content: Number Of Tanks:	Not reported 57437 Not reported 44-004527 Not reported Not reported Not reported Not reported 10-000-057437-000005 Not reported 500 M.V. FUEL PRODUCT LEADED Not reported

Y124 West 1/8-1/4 0.195 mi. 1030 ft.	FRESNO AAA BALLPARK 1800 TULARE ST FRESNO, CA 93721 Site 1 of 3 in cluster Y	CUPA Listings	S
Relative: Lower Actual: 290 ft.	CUPA FRESNO: Region: Facility ID: Cross Street: APM Number: CERS Id: SWIS Number: GIS Latitude: GIS Longitude: Program Element:	FRESNO FA0274930 Not reported Not reported Not reported Not reported Not reported HAZ MAT DISCLOSURE-BELOW REPORTING QUANTITY	

HAZ MAT DISCLOSURE-BELOW REPORTING QUANTITY

S111258395 N/A

292 ft.

Database(s)

X125 SE 1/8-1/4 0.196 mi.	615 FULTON ST FRESNO, CA 93721		EDR US Hist Auto Stat	1009075555 N/A
1034 ft.	Site 2 of 4 in cluster X			
Relative:	EDR Historical Auto Static			
Higher	Name: Year:	TONY S FOREIGN CAR 1986		
Actual: 292 ft.	Туре:	AUTOMOBILE REPAIRING		
	Name: Year:	TONY S FOREIGN CAR 1990		
	Туре:	AUTOMOBILE REPAIRING		
	Name:	FULTON AUTO REPAIR		
	Year: Address:	1999 615 FULTON ST		
	Name:	FULTON AUTO REPAIR		
	Year:	2000		
	Address:	615 FULTON ST		
	Name:	FULTON AUTO REPAIR		
	Year: Address:	2001 615 FULTON ST		
	Name:	FULTON AUTO REPAIR		
	Year:	2003		
	Address:	615 FULTON ST		
	Name: Year:	FULTON AUTO REPAIR		
	Address:	2004 615 FULTON ST		
Y126	IDEAL CLEANERS		EDR US Hist Cleaners	1009190773
WNW 1/8-1/4 0.196 mi.	1815 TULARE ST FRESNO, CA			N/A
1036 ft.	Site 2 of 3 in cluster Y			
Relative:	EDR Historical Cleaners:			
Lower	Name: Year:	IDEAL CLEANERS 1937		
Actual: 290 ft.	Туре:	CLOTHES PRESSERS AND CLEANERS		
Z127 SSE 1/8-1/4 0.197 mi.	SHANOIAN J B 620 BROADWAY FRESNO, CA		EDR US Hist Auto Stat	1009075757 N/A
1040 ft.	Site 1 of 13 in cluster Z			
Relative: Higher	EDR Historical Auto Static Name:	SHANOIAN J B		
Actual: 292 ft.	Year: Type:	1947 AUTOMOBILE REPAIRING		

Database(s)

EDR ID Number EPA ID Number

Z128 SSE 1/8-1/4 0.199 mi.	MASTER RADIATOR WOR 616 BROADWAY ST FRESNO, CA	KS	EDR US Hist Auto Stat	1009074860 N/A
1049 ft.	Site 2 of 13 in cluster Z			
Relative:	EDR Historical Auto Static	ons:		
Higher	Name:	TERZIAN NISHAN		
A	Year:	1932		
Actual: 292 ft.	Туре:	RADIATOR REPAIRS AUTOMOBILE		
	Name:	MASTER RADIATOR WORKS		
	Year:	1958		
	Туре:	AUTOMOBILE RADIATOR REPAIRING		
	Name:	MASTER RADIATOR WORKS		
	Year:	1962		
	Туре:	AUTOMOBILE RADIATOR REPAIRERS		
	Name:	MASTER RADIATOR WORKS		
	Year:	1965		
	Туре:	AUTOMOBILE RADIATOR REPAIRERS		
	Name:	MASTER RADIATOR WORKS		
	Year:	1970		
	Туре:	AUTOMOBILE RADIATOR REPAIRERS		
	Name:	MASTER RADIATOR WORKS		
	Year:	1975		
	Туре:	AUTOMOBILE RADIATOR REPAIRERS		
	Name:	MASTER RADIATOR WORKS		
	Year:	1980		
	Туре:	AUTOMOBILE RADIATOR REPAIRERS		
	Name:	MASTER RADIATOR WORKS		
	Year:	1986		
	Туре:	AUTOMOBILE RADIATOR REPAIRERS		
	Name:	MASTER RADIATOR WORKS		
	Year:	1990		
	Туре:	AUTOMOBILE RADIATOR REPAIRERS		

Z129 SSE 1/8-1/4 0.199 mi. 1049 ft.	MASTER RADIATOR WORKS 616 BROADWAY FRESNO, CA 93721 Site 3 of 13 in cluster Z	
Relative: Higher Actual: 292 ft.	CUPA FRESNO: Region: Facility ID: Cross Street: APM Number: CERS Id: SWIS Number: GIS Latitude: GIS Longitude: Program Element:	FRESNO FA0270130 Not reported Not reported Not reported Not reported Not reported Not reported AUTO REPAIR/MAINTENANCE MODEL PLAN

CUPA Listings S100867648 N/A

Map ID		MAP FINDINGS		
Direction Distance				EDR ID Number
Elevation	Site		Database(s)	EPA ID Number
	MASTER RADIATOR WOF Region: Facility ID: Cross Street: APM Number: CERS Id:	RKS (Continued) FRESNO FA0270130 Not reported Not reported Not reported Not reported		S100867648
	SWIS Number:	Not reported		
	GIS Latitude:	Not reported		
	GIS Longitude:	Not reported		
	Program Element:	HAZARDOUS WASTE GENERATOR (CESQG)		
Z130 SSE 1/8-1/4 0.199 mi. 1049 ft.	MASTER RADIATOR WOF 616 BROADWAY FRESNO, CA Site 4 of 13 in cluster Z	RKS E	DR US Hist Auto Stat	1009074600 N/A
Relative:	EDR Historical Auto Stat	ions:		
Higher	Name:	MASTER RADIATOR WORKS		
-	Year:	1947		
Actual: 292 ft.	Туре:	RADIATOR REPAIRERS-AUTOMOBILE		
	Name:	MASTER RADIATOR WORKS		
	Year:	1999		
	Address:	616 BROADWAY ST		
	Name:	MASTER RADIATOR WORKS		
	Year:	2000		
	Address:	616 BROADWAY ST		
	Name: Year:	MASTER RADIATOR WORKS 2010		
	Address:	616 BROADWAY ST		
	Name:	MASTER RADIATOR WORKS		
	Year:	2011		
	Address:	616 BROADWAY ST		
	Name: Year: Address:	MASTER RADIATOR WORKS 2012 616 BROADWAY ST		

Z131 SSE 1/8-1/4 0.199 mi. 1052 ft.	DALE BELCHER AUTO MAG 617 BROADWAY FRESNO, CA 93721 Site 5 of 13 in cluster Z	CHINE
Relative: Higher	CUPA FRESNO: Region: Facility ID:	FRESNO FA0277702
Actual: 292 ft.	Cross Street: APM Number: CERS Id: SWIS Number: GIS Latitude: GIS Longitude:	Not reported 468-294-04 Not reported Not reported Not reported Not reported

CUPA Listings S106953034 N/A

Map ID Direction		MAP FINDINGS		
Distance Elevation	Site		Database(s)	EDR ID Number EPA ID Number
	DALE BELCHER AUTO MA	CHINE (Continued)		S106953034
	Program Element:	HAZ MAT DISCLOSURE-BELOW REPORTIN	G QUANTITY	3100933034
7400				
Z132 SSE 1/8-1/4 0.199 mi.	617 BROADWAY ST FRESNO, CA 93721		EDR US Hist Auto Stat	1015578115 N/A
1052 ft.	Site 6 of 13 in cluster Z			
Relative: Higher	EDR Historical Auto Statio Name: Year:	ons: BELCHERS AUTO MACHINE SHOP 1999		
Actual: 292 ft.	Address:	617 BROADWAY ST		
252 11.	Name:	BELCHERS AUTO MACHINE SHOP		
	Year: Address:	2000 617 BROADWAY ST		
	Name:	BELCHERS AUTO MACHINE SHOP		
	Year:	2003		
	Address:	617 BROADWAY ST		
	Name: Year:	BELCHERS AUTO MACHINE SHOP 2004		
	Address:	617 BROADWAY ST		
	Name:	BELCHERS AUTO MACHINE SHOP		
	Year: Address:	2005 617 BROADWAY ST		
Y133 West 1/8-1/4 0.201 mi.	KAROGLANIAN VASKE 1805 TULARE ST FRESNO, CA		EDR US Hist Cleaners	1009190647 N/A
0.201 m. 1062 ft.	Site 3 of 3 in cluster Y			
Relative: Lower	EDR Historical Cleaners: Name: Year:	KAROGLANIAN VASKE 1942		
Actual: 290 ft.	Туре:	CLOTHES PRESSERS AND CLEANERS		
Z134 SSE 1/8-1/4 0.202 mi.	BURLEY & WALKER 612 BROADWAY ST FRESNO, CA		EDR US Hist Auto Stat	1009077483 N/A
1066 ft.	Site 7 of 13 in cluster Z			
Relative: Higher	EDR Historical Auto Statio Name:	ons: BURLEY & WALKER		
Actual:	Year: Type:	1927 AUTOMOBILE REPAIRING AND SERVICE STATIO	NS	
292 ft.	21 -			

V135 ESE 1/8-1/4 0.203 mi.	633 VAN NESS AVE FRESNO, CA 93721		EDR US Hist Auto Stat	1009077407 N/A
1074 ft.	Site 3 of 3 in cluster V			
Relative: Higher Actual: 292 ft.	EDR Historical Auto Stat Name: Year: Type: Name: Year: Type: Name: Year: Year:	WOODS RADIATOR SERVICE 1975 AUTOMOBILE RADIATOR REPAIRERS WOODS RADIATOR SERVICE 1980 AUTOMOBILE RADIATOR REPAIRERS ZONG S AUTO CENTER 1990		
	Type: Name: Year: Address: Name: Year: Address:	AUTOMOBILE REPAIRING PABLOS AUTO DETAIL 1999 633 VAN NESS AVE PABLOS AUTO DETAIL 2000 633 VAN NESS AVE		
AA136 NW 1/8-1/4 0.209 mi. 1105 ft.	SECURITY PACIFIC BANK 1058 FULTON MALL FRESNO, CA 93721 Site 1 of 3 in cluster AA	(BUILDING	CUPA Listings	S104868987 N/A

Relative:	CUPA FRESNO:	
Higher	Region:	FRESNO
	Facility ID:	FA0170810
Actual:	Cross Street:	Not reported
292 ft.	APM Number:	466-172-12
	CERS Id:	Not reported
	SWIS Number:	Not reported
	GIS Latitude:	Not reported
	GIS Longitude:	Not reported
	Program Element:	UST REMOVAL/CLOSURE W/2 TANKS

Z137 SSE 1/8-1/4 0.210 mi. 1110 ft.	CENTRAL VALLEY TRANSMISSION 602 BROADWAY AVE FRESNO, CA 93721 Site 8 of 13 in cluster Z		
Relative: Higher Actual: 292 ft.	CUPA FRESNO: Region: Facility ID: Cross Street: APM Number: CERS Id: SWIS Number: GIS Latitude:	FRESNO FA0278172 Not reported 468-291-07 Not reported Not reported Not reported	

CUPA Listings S107257249 N/A

Database(s)

EDR ID Number EPA ID Number

S107257249

CENTRAL VALLEY TRANSMISSION (Continued)

GIS Longitude:	Not reported
Program Element:	HAZ MAT DISCLOSURE/CLOSED SITE
Region:	FRESNO
Facility ID:	FA0278172
Cross Street:	Not reported
APM Number:	468-291-07
CERS Id:	Not reported
SWIS Number:	Not reported
GIS Latitude:	Not reported
GIS Longitude:	Not reported
Program Element:	HAZARDOUS WASTE GENERATOR (CESQG)
Region:	FRESNO
Facility ID:	FA0277685
Cross Street:	VENTURA
APM Number:	468-291-07
CERS Id:	Not reported
SWIS Number:	Not reported
GIS Latitude:	Not reported
GIS Longitude:	Not reported
Program Element:	HAZARDOUS WASTE GENERATOR (CESQG)
Region:	FRESNO
Facility ID:	FA0277685
Cross Street:	VENTURA
APM Number:	468-291-07
CERS Id:	Not reported
SWIS Number:	Not reported
GIS Latitude:	Not reported
GIS Longitude:	Not reported
Program Element:	HAZ MAT DISCLOSURE/CLOSED SITE

Z138

SSE 602 BROADWAY ST 1/8-1/4 FRESNO, CA 93721

0.210 mi. 1110 ft. Site 9 of 13 in cluster Z

Relative: Higher Actual: 292 ft.	EDR Historical Auto Static Name: Year: Address:	ns: MECHANIC SHOP 2005 602 BROADWAY ST
	Name: Year: Address:	THE MECHANIC SHOP 2007 602 BROADWAY ST
	Name: Year: Address:	MECHANIC SHOP 2008 602 BROADWAY ST
	Name: Year: Address:	MECHANIC SHOP 2009 602 BROADWAY ST
	Name: Year:	MECHANIC SHOP 2010

EDR US Hist Auto Stat 1015569820 N/A

Map ID Direction Distance Elevation Site MAP FINDINGS

Database(s)

	(Continued)		1015569820
	Address:	602 BROADWAY ST	
	Name:	THE MECHANIC SHOP	
	Year:	2011	
	Address:	602 BROADWAY ST	
Z139	AMERICAN & FOREIGN	CUPA Listings	S106175404
SSE 1/8-1/4	603 BROADWAY FRESNO, CA 93721	SWEEPS UST	N/A
0.211 mi.			
1113 ft.	Site 10 of 13 in cluster Z		
Relative:	CUPA FRESNO:		
Higher	Region:	FRESNO	
	Facility ID:	FA0169027	
Actual: 292 ft.	Cross Street:	Not reported	
292 ft.	APM Number:	Not reported	
	CERS Id: SWIS Number:	Not reported Not reported	
	GIS Latitude:	Not reported	
	GIS Longitude:	Not reported	
	Program Element:	UNDERGROUND TANK FACILITY/EXISTING W/4 TANKS	
	Region:	FRESNO	
	Facility ID:	FA0169027	
	Cross Street:	Not reported	
	APM Number:	Not reported	
	CERS Id:	Not reported	
	SWIS Number: GIS Latitude:	Not reported Not reported	
	GIS Longitude:	Not reported	
	Program Element:	HAZARDOUS WASTE GENERATOR (CESQG)	
	Region:	FRESNO	
	Facility ID:	FA0169027	
	Cross Street:	Not reported	
	APM Number:	Not reported	
	CERS Id:	Not reported	
	SWIS Number: GIS Latitude:	Not reported Not reported	
	GIS Longitude:	Not reported	
	Program Element:	HAZ MAT DISCLOSURE-BELOW REPORTING QUANTITY	
	SWEEPS UST:		
	Status:	Not reported	
	Comp Number:	14144	
	Number:	Not reported	
	Board Of Equalization:		
	Referral Date:	Not reported	
	Action Date:	Not reported	
	Created Date: Tank Status:	Not reported Not reported	
	Owner Tank Id:	Not reported	
	Swrcb Tank Id:	10-000-014144-000001	
	Actv Date:	Not reported	
	Capacity:	250	
	Tank Use:	M.V. FUEL	

Database(s)

EDR ID Number EPA ID Number

(-	· · · · · · · · · · · · · · · · · · ·
Stg:	WASTE
Content:	UNKNOWN
Number Of Tanks:	4
Number Of Tarks.	4
Status:	Not reported
	Not reported
Comp Number:	14144
Number:	Not reported
Board Of Equalization:	Not reported
Referral Date:	Not reported
Action Date:	Not reported
Created Date:	Not reported
Tank Status:	Not reported
Owner Tank Id:	Not reported
Swrcb Tank Id:	10-000-014144-000002
Actv Date:	Not reported
Capacity:	3000
Tank Use:	M.V. FUEL
Stg:	PRODUCT
Content:	UNKNOWN
Number Of Tanks:	Not reported
Status:	Not reported
Comp Number:	14144
Number:	Not reported
Board Of Equalization:	Not reported
Referral Date:	Not reported
Action Date:	•
	Not reported
Created Date:	Not reported
Tank Status:	Not reported
Owner Tank Id:	Not reported
Swrcb Tank Id:	10-000-014144-000003
Actv Date:	Not reported
Capacity:	3000
Tank Use:	M.V. FUEL
Stg:	PRODUCT
Content:	UNKNOWN
Number Of Tanks:	Not reported
Number Of Tanks.	Not reported
Status:	Not reported
	Not reported 14144
Comp Number:	
Number:	Not reported
Board Of Equalization:	Not reported
Referral Date:	Not reported
Action Date:	Not reported
Created Date:	Not reported
Tank Status:	Not reported
Owner Tank Id:	Not reported
Swrcb Tank Id:	10-000-014144-000004
Actv Date:	Not reported
Capacity:	4000
Tank Use:	M.V. FUEL
Stg:	PRODUCT
Content:	UNKNOWN
Number Of Tanks:	Not reported

Database(s)

Z140 SSE 1/8-1/4	603 BROADWAY ST FRESNO, CA 93721		EDR US Hist Auto Stat	1009074907 N/A
0.211 mi. 1113 ft.	Site 11 of 13 in cluster Z			
Relative: Higher	EDR Historical Auto Stati Name:	STROHMEIER E T		
Actual: 292 ft.	Year: Type:	1947 GASOLINE AND OIL SERVICE STATIONS		
	Name: Year: Address:	GEORGES AUTO CARE & SMOG 1999 603 BROADWAY ST		
	Name: Year: Address:	GEORGES AUTO CARE & SMOG 2000 603 BROADWAY ST		
	Name: Year:	GEORGES AUTO CARE & SMOG 2001		
	Address:	603 BROADWAY ST		
	Name: Year:	GEORGES AUTO CARE & SMOG 2002		
	Address:	603 BROADWAY ST		
	Name: Year: Address:	GEORGES AUTO CARE & SMOG 2003 603 BROADWAY ST		
	Name: Year:	GEORGES AUTO CARE & SMOG 2004		
	Address:	603 BROADWAY ST		
	Name: Year:	GEORGES AUTO CARE & SMOG 2005		
	Address:	603 BROADWAY ST		
	Name: Year: Address:	GEORGES AUTO CARE & SMOG 2006 603 BROADWAY ST		
	Name:	GEORGES AUTO CARE & SMOG		
	Year: Address:	2008 603 BROADWAY ST		
	Name: Year:	GEORGES AUTO CARE & SMOG 2009		
	Address:	603 BROADWAY ST		
	Name: Year: Address:	GEORGES AUTO CARE & SMOG 2010 603 BROADWAY ST		
	Name: Year: Address:	GEORGE AUTO CARE & SMOG 2011 603 BROADWAY ST		

MAP FINDINGS Map ID Direction Distance EDR ID Number Elevation Site Database(s) **EPA ID Number** (Continued) 1009074907 Name: GEORGE AUTO CARE & SMOG 2012 Year: Address: 603 BROADWAY ST 1009074948 Z141 VIC S FLYING A SERVICE EDR US Hist Auto Stat SSE 603 BROADWAY ST N/A 1/8-1/4 FRESNO, CA 0.211 mi. 1113 ft. Site 12 of 13 in cluster Z EDR Historical Auto Stations: **Relative:** TOM S FLYING A SERVICE Higher Name: Year: 1958 Actual: Type: GASOLINE STATIONS 292 ft. Name: VIC S FLYING A SERVICE Year: 1962 Type: GASOLINE STATIONS ED Name: Year: 1965 Type: GASOLINE STATIONS Name: EXCEL SELF SERVICE Year: 1975 GASOLINE STATIONS Type: Name: EXCEL SELF SERVICE Year: 1980 Type: GASOLINE STATIONS GEORGE S AUTO CARE & SMOG CANTER Name: Year: 1986 GASOLINE STATIONS Type: Name: GEORGE S AUTO CARE & SMOG CENTER Year: 1990 GASOLINE STATIONS Type:

AA142 NW 1/8-1/4 0.211 mi. 1114 ft.	SECURITY BANK GARA 1060 FULTON MALL FRESNO, CA 93721 Site 2 of 3 in cluster AA	GE	CA FID SWEEPS	
Relative: Higher Actual: 292 ft.	CA FID UST: Facility ID: Regulated By: Regulated ID: Cortese Code: SIC Code: Facility Phone: Mail To: Mailing Address: Mailing Address 2: Mailing City,St,Zip:	10005036 UTNKA 00002945 Not reported Not reported 2092331602 Not reported 1060 FULTON MALL Not reported FRESNO 93721		

S101622197

N/A

Database(s)

EDR ID Number EPA ID Number

S101622197

SECURITY BANK GARAGE (Continued)

Contact: Contact Phone: DUNs Number: NPDES Number: EPA ID: Comments:	Not reported Not reported Not reported Not reported Not reported Not reported
Comments: Status:	

SWEEPS UST:

Status:	Active
Comp Number:	2945
Number:	9
Board Of Equalization:	44-003472
Referral Date:	07-01-85
Action Date:	Not reported
Created Date:	02-29-88
Tank Status:	A
Owner Tank Id:	1
Swrcb Tank Id:	10-000-002945-000001
Actv Date:	07-01-85
Capacity:	500
Tank Use:	M.V. FUEL
Stg:	Р
Content:	REG UNLEADED
Number Of Tanks:	2
Status:	Active
Status: Comp Number:	Active 2945
Comp Number:	2945 9
Comp Number: Number:	2945 9
Comp Number: Number: Board Of Equalization:	2945 9 44-003472
Comp Number: Number: Board Of Equalization: Referral Date:	2945 9 44-003472 07-01-85
Comp Number: Number: Board Of Equalization: Referral Date: Action Date:	2945 9 44-003472 07-01-85 Not reported
Comp Number: Number: Board Of Equalization: Referral Date: Action Date: Created Date:	2945 9 44-003472 07-01-85 Not reported 02-29-88
Comp Number: Number: Board Of Equalization: Referral Date: Action Date: Created Date: Tank Status:	2945 9 44-003472 07-01-85 Not reported 02-29-88 A
Comp Number: Number: Board Of Equalization: Referral Date: Action Date: Created Date: Tank Status: Owner Tank Id:	2945 9 44-003472 07-01-85 Not reported 02-29-88 A 2
Comp Number: Number: Board Of Equalization: Referral Date: Action Date: Created Date: Tank Status: Owner Tank Id: Swrcb Tank Id: Actv Date: Capacity:	2945 9 44-003472 07-01-85 Not reported 02-29-88 A 2 10-000-002945-000002 07-01-85 500
Comp Number: Number: Board Of Equalization: Referral Date: Action Date: Created Date: Tank Status: Owner Tank Id: Swrcb Tank Id: Actv Date:	2945 9 44-003472 07-01-85 Not reported 02-29-88 A 2 10-000-002945-000002 07-01-85
Comp Number: Number: Board Of Equalization: Referral Date: Action Date: Created Date: Tank Status: Owner Tank Id: Swrcb Tank Id: Actv Date: Capacity: Tank Use: Stg:	2945 9 44-003472 07-01-85 Not reported 02-29-88 A 2 10-000-002945-000002 07-01-85 500 M.V. FUEL P
Comp Number: Number: Board Of Equalization: Referral Date: Action Date: Created Date: Tank Status: Owner Tank Id: Swrcb Tank Id: Actv Date: Capacity: Tank Use: Stg: Content:	2945 9 44-003472 07-01-85 Not reported 02-29-88 A 2 10-000-002945-000002 07-01-85 500 M.V. FUEL P LEADED
Comp Number: Number: Board Of Equalization: Referral Date: Action Date: Created Date: Tank Status: Owner Tank Id: Swrcb Tank Id: Actv Date: Capacity: Tank Use: Stg:	2945 9 44-003472 07-01-85 Not reported 02-29-88 A 2 10-000-002945-000002 07-01-85 500 M.V. FUEL P

AA143 SECURITY BANK GARAGE NW 1060 FULTON MALL 1/8-1/4 FRESNO, CA 93721 0.211 mi. 1114 ft. Site 3 of 3 in cluster AA Relative: HIST UST: Higher Region: STATE

Actual: 292 ft.	Facility ID: Facility Type: Other Type: Total Tanks: Contact Name: Telephone:	0000002945 Other PARKING GARAGE 0002 Not reported 2092331602
	•	

HIST UST U001592403 N/A

Map ID	
Direction	
Distance	
Elevation	Site

Database(s)

	SECURITY BANK GARA	GE (Continued)		U001592403
	Owner Name: Owner Address:	CAHUENGA ASOCIATES I 6777 HOLLYWOOD BLVD, SUITE 700		
	Owner City,St,Zip:	HOLLYWOOD, CA 90028		
	Tank Num:	001		
	Container Num:	1		
	Year Installed:	1969 00000500		
	Tank Capacity: Tank Used for:	PRODUCT		
	Type of Fuel:	UNLEADED		
	Tank Construction:	Not reported		
	Leak Detection:	Visual		
	Tank Num:	002		
	Container Num: Year Installed:	2 Not reported		
	Tank Capacity:	Not reported 00000500		
	Tank Used for:	PRODUCT		
	Type of Fuel:	REGULAR		
	Tank Construction:	Not reported		
	Leak Detection:	Visual		
X144 SE	JAMGOTCHIAN JOHN 2015 VENTURA ST		EDR US Hist Auto Stat	1009122771 N/A
1/8-1/4	FRESNO, CA			
0.211 mi.				
1116 ft.	Site 3 of 4 in cluster X			
Relative:	EDR Historical Auto St Name:	ations: JAMGOTCHIAN JOHN		
Higher	Year:	1942		
Actual: 292 ft.	Type:	AUTOMOBILE REPAIRING		
X145 SE	JAMGOTCHIAN J M 2015 VENTURA AV		EDR US Hist Auto Stat	1009075763 N/A
3∟ 1/8-1/4	FRESNO, CA			N/A
0.212 mi.	,			
1121 ft.	Site 4 of 4 in cluster X			
Relative:	EDR Historical Auto St	ations:		
Higher	Name:	JAMGOTCHIAN J M		
Actual:	Year: Type:	1947 AUTOMOBILE REPAIRING		
292 ft.	Type.			
Z146	BIXEL J L		EDR US Hist Auto Stat	1009077063
SSE	601 BROADWAY ST		EDIT CO HIST AUTO CIUT	N/A
1/8-1/4	FRESNO, CA			
0.212 mi.	0.4 40 4 40 4 4 7			
1121 ft.	Site 13 of 13 in cluster Z			
Relative:	EDR Historical Auto St			
Higher	Name: Year:	BIXEL J L 1927		
Actual:	Type:	GASOLINE AND OIL SERVICE STATIONS		
292 ft.	. , , , , , , , , , , , , , , , , , , ,			

Database(s)

AB147 ESE 1/8-1/4 0.213 mi.	HAL'S TRUCK RENTAL 621 VAN NESS FRESNO, CA 93721		CA FID UST SWEEPS UST	S101622182 N/A
1123 ft.	Site 1 of 9 in cluster AB			
ESE 1/8-1/4	621 VAN NESS FRESNO, CA 93721 Site 1 of 9 in cluster AB CA FID UST: Facility ID: Facility ID: Regulated By: Regulated ID: Cortese Code: SIC Code: Facility Phone: SIC Code: Mailing Address: Mailing Address: Contact: Contact Phone: DUNs Number: NPDES Number: EPA ID: Comments:	0001509 JTNKI 00049625 Not reported 1092669441 Not reported 1092669441 Not reported 1092669441 Not reported 1000 93721 Not reported 1000 93721 Not reported 1000 1000 93721 Not reported 1000 1000 1000 Not reported 1000 1000 1000 1000 Not reported 1000 1000 1000 1000 1000 Not reported 1000 1000 1000 1000 1000 1000 1000 100		
	Number Of Tanks:	3		
	Status: Comp Number: Number: Board Of Equalization Referral Date: Action Date: Created Date: Tank Status: Owner Tank Id: Swrcb Tank Id: Actv Date: Capacity: Tank Use: Stg: Content: Number Of Tanks:	Not reported 49625 Not reported Not reported Not reported Not reported Not reported Not reported 10-000-049625-000002 Not reported 10000 M.V. FUEL PRODUCT REG UNLEADED Not reported		

Database(s)

EDR ID Number EPA ID Number

HAL'S TRUCK RENTAL (Continued)

01-11-2	Not some side d
Status:	Not reported
Comp Number:	49625
Number:	Not reported
Board Of Equalization:	Not reported
Referral Date:	Not reported
Action Date:	Not reported
Created Date:	Not reported
Tank Status:	Not reported
Owner Tank Id:	Not reported
Swrcb Tank Id:	10-000-049625-000003
Actv Date:	Not reported
Capacity:	7500
Tank Use:	M.V. FUEL
Stg:	PRODUCT
Content:	REG UNLEADED
Number Of Tanks:	Not reported

AB148 HAL'S TRUCK RENTAL ESE 621 VAN NESS AVE 1/8-1/4 FRESNO, CA 93721

LSE 1/8-1/4 0.213 mi. 1123 ft.	FRESNO, CA 93721 Site 2 of 9 in cluster AB	
112311.		
Relative: Higher	HIST UST: Region: Facility ID:	STATE 00000049625
Actual: 292 ft.	Facility Type: Other Type: Total Tanks: Contact Name: Telephone: Owner Name: Owner Address: Owner City,St,Zip:	Gas Station TRUCK RENTAL YARD 0002 TYRONE JOUROYAN 2092669441 HAL'S TRUCK RENTAL, INC. 621 VAN NESS FRESNO, CA 93721
	Tank Num: Container Num: Year Installed: Tank Capacity: Tank Used for: Type of Fuel: Tank Construction: Leak Detection:	001 1 Not reported 00005500 PRODUCT REGULAR Not reported Stock Inventor
	Tank Num: Container Num: Year Installed: Tank Capacity: Tank Used for: Type of Fuel: Tank Construction:	002 2 Not reported 00007500 PRODUCT REGULAR Not reported

Leak Detection:

Stock Inventor

HIST UST U001592377 N/A

S101622182

TC3603526.2s Page 90

Mar ID				
Map ID Direction		MAP FINDINGS		
Distance Elevation	Site		Database(s)	EDR ID Number EPA ID Number
AB149 ESE 1/8-1/4 0.213 mi.	HAUS TRUCK RENTAL 621 VAN NESS FRESNO, CA 93721		CUPA Listings	S106175501 N/A
1123 ft.	Site 3 of 9 in cluster AB			
Relative: Higher Actual:	CUPA FRESNO: Region: Facility ID: Cross Street:	FRESNO FA0268256		
292 ft.	APM Number: CERS Id: SWIS Number: GIS Latitude: GIS Longitude: Program Element:	Not reported Not reported Not reported Not reported Not reported Not reported UST REMOVAL/CLOSURE W/3 TANKS		
AC150 SE 1/8-1/4 0.219 mi. 1156 ft.	STANDARD BRANDS PA 2010 VENTURA FRESNO, CA 93721 Site 1 of 3 in cluster AC	AINT-#8	CA FID UST CUPA Listings SWEEPS UST	S101622200 N/A
Relative:	CA FID UST:			
Higher Actual:	Facility ID: Regulated By: Regulated ID:	10005038 UTNKA 00003282		
292 ft.	Cortese Code: SIC Code: Facility Phone: Mail To: Mailing Address: Mailing Address 2: Mailing City,St,Zip: Contact: Contact Phone: DUNs Number: NPDES Number: EPA ID: Comments: Status:	Not reported Not reported 2092379092 Not reported 2010 VENTURA Not reported FRESNO 93721 Not reported Not reported Not reported Not reported Not reported Not reported Not reported Not reported Active		
	CUPA FRESNO: Region:	FRESNO		
	Facility ID: Cross Street: APM Number: CERS Id: SWIS Number: GIS Latitude:	FA0280789 FULTON 468-265-19 Not reported Not reported Not reported		
	GIS Longitude: Program Element:	Not reported MEDIUM HAZARDOUS MATERIALS HANDLER		
	Region: Facility ID: Cross Street: APM Number: CERS Id: SWIS Number:	FRESNO FA0280789 FULTON 468-265-19 Not reported Not reported		

Database(s)

EDR ID Number EPA ID Number

S101622200

STANDARD BRANDS PAINT-#8 (Continued)

GIS Latitude:	Not reported
GIS Longitude:	Not reported
Program Element:	HAZARDOUS WASTE GENERATOR (CESQG)

SWEEPS UST:

Status:	Active
Comp Number:	3282
Number:	9
Board Of Equalization:	Not reported
Referral Date:	07-01-85
Action Date:	Not reported
Created Date:	02-29-88
Tank Status:	A
Owner Tank Id:	SBP-008-1
Swrcb Tank Id:	10-000-003282-000001
Actv Date:	07-01-85
Capacity:	10000
Tank Use:	UNKNOWN
Stg:	Р
Content:	Not reported
Number Of Tanks:	1

AC151 STANDARD BRANDS PAINT-#8

AC151 SE 1/8-1/4 0.219 mi. 1156 ft.	2010 VENTURA ST FRESNO, CA 93721 Site 2 of 3 in cluster AC	AIN I -#6
Relative: Higher	HIST UST: Region:	STATE
ingliei	Facility ID:	0000003282
Actual:	Facility Type:	Other
292 ft.	Other Type:	RETAIL PAINT
	Total Tanks:	0001
	Contact Name:	PAT GANSHORN
	Telephone:	2092379092
	Owner Name:	STANDARD BRANDS PAINT COMPANY
	Owner Address:	4300 W 190TH STREET
	Owner City,St,Zip:	TORRANCE, CA 90509
	Tank Num:	001
	Container Num:	SBP-008-1
	Year Installed:	1955
	Tank Capacity:	00010000
	Tank Used for:	PRODUCT

Type of Fuel:

Tank Construction: Leak Detection:

Not reported 3/8 inches

Stock Inventor

HIST UST U001592407 N/A

Database(s)

AD152 SSE	1920 VENTURA ST		EDR US Hist Auto Stat	1015292711 N/A
1/8-1/4 0.220 mi.	FRESNO, CA 93721			
0.220 ml. 1160 ft.	Site 1 of 3 in cluster AD			
Relative: Higher	EDR Historical Auto Station Name:	JAKES AUTO BODY THE NEW		
Actual:	Year: Address:	1999 1920 VENTURA ST		
292 ft.	Name: Year:	JAKES AUTO BODY THE NEW 2000		
	Address:	1920 VENTURA ST		
	Name: Year:	JAKES AUTO BODY THE NEW 2003		
	Address:	1920 VENTURA ST		
	Name:	JAKES AUTO BODY		
	Year: Address:	2004 1920 VENTURA ST		
	Name:	NEW JAKES AUTO BODY		
	Year: Address:	2010 1920 VENTURA ST		
	Name:	THE NEW JAKES AUTO BODY		
	Year: Address:	2011 1920 VENTURA ST		
AD153 SSE 1/8-1/4 0.220 mi. 1160 ft.	JAKE'S AUTO BODY 1920 VENTURA FRESNO, CA 93721 Site 2 of 3 in cluster AD		CUPA Listings	S104871537 N/A
Relative:	CUPA FRESNO:			
Higher	Region: Facility ID:	FRESNO FA0272173		
Actual: 292 ft.	Cross Street: APM Number:	Not reported 468-292-07		
	CERS Id:	Not reported		
	SWIS Number: GIS Latitude:	Not reported Not reported		
	GIS Longitude: Program Element:	Not reported SMALL HAZARDOUS MATERIALS HANDLER		
AC154 SE 1/8-1/4 0.220 mi.	HARRINGTON L A 2026 VENTURA AV FRESNO, CA		EDR US Hist Auto Stat	1009076799 N/A
1164 ft.	Site 3 of 3 in cluster AC			
Relative: Higher	EDR Historical Auto Station Name:	HARRINGTON L A		
Actual: 292 ft.	Year: Type:	1947 AUTOMOBILE REPAIRING		

Map ID		MAP FINDINGS	_	
Direction Distance Elevation	Site	ч	Database(s)	EDR ID Number EPA ID Number
155 South 1/8-1/4 0.223 mi. 1176 ft.	XPEDX PAPER & GRAPHI 630 H ST FRESNO, CA 93721	CS #329	CUPA Listings	S105418707 N/A
Relative: Higher	CUPA FRESNO: Region:	FRESNO		
Actual: 293 ft.	Facility ID: Cross Street: APM Number: CERS Id: SWIS Number: GIS Latitude: GIS Longitude: Program Element:	FA0275402 Not reported Not reported Not reported Not reported Not reported HAZ MAT DISCLOSURE-BELOW REPORTIN	G QUANTITY	
156 ESE 1/8-1/4 0.226 mi. 1191 ft.	CITY OF FRESNO 2048 VENTURA ST FRESNO, CA 93721		CUPA Listings	S104871538 N/A
Relative: Higher	CUPA FRESNO: Region:	FRESNO		
Actual: 292 ft.	Facility ID: Cross Street: APM Number: CERS Id: SWIS Number: GIS Latitude: GIS Longitude: Program Element:	FA0270934 Not reported Not reported Not reported Not reported Not reported Not reported UST REMOVAL/CLOSURE W/1 TANK		
AB157 ESE 1/8-1/4 0.226 mi.	BEEBE CHEVRON STATIO 603 VAN NESS AVE FRESNO, CA	DN	EDR US Hist Auto Stat	1009075302 N/A
1195 ft.	Site 4 of 9 in cluster AB			
Relative: Higher	EDR Historical Auto Stati Name: Year:	ons: BETTENCOURT CHEVRON SERVICE 1958		
Actual: 292 ft.	Туре:	GASOLINE STATIONS		
	Name: Year: Type:	SHAHAN LLOYD CHEVRON SERVICE 1962 GASOLINE STATIONS		
	Name: Year: Type:	SHAHAN LLOYD CHEVRON SERVICE 1965 GASOLINE STATIONS		
	Name: Year: Type:	BEEBE CHEVRON STATION 1975 GASOLINE STATIONS		

Database(s)

AE158 WNW 1/8-1/4 0.227 mi. 1196 ft.	GREYHOUND BUS DEPOT 1033 BROADWAY FRESNO, CA 93721 Site 1 of 3 in cluster AE		HIST CORTESE CA FID UST	S101581562 N/A
Relative: Lower Actual: 290 ft.	CORTESE: Region: C Facility County Code: 1 Reg By: L	ORTESE 0 TNKA T10000457		
	CA FID UST: Facility ID: 10002182 Regulated By: UTNKA Regulated ID: 00010531 Cortese Code: Not reporte SIC Code: Not reporte Facility Phone: 209264000 Mail To: Not reporte Mailing Address 2: Not reporte Mailing City,St,Zip: FRESNO 9 Contact: Not reporte DUNs Number: Not reporte DUNs Number: Not reporte NPDES Number: Not reporte EPA ID: Not reporte Status: Active	ed 19 ADWAY ed 13721 ed ed ed ed ed		
AE159 WNW 1/8-1/4 0.227 mi. 1196 ft.	GREYHOUND LINES INC. 1033 BROADWAY FRESNO, CA 93721 Site 2 of 3 in cluster AE		LUST CUPA Listings SWEEPS UST WDS	S106175454 N/A
Relative: Lower Actual: 290 ft.	LUST: Region: Global Id: Latitude: Case Type: Status: Status Date: Lead Agency: Case Worker: Local Agency: RB Case Number: LOC Case Number: File Location: Potential Media Affect: Potential Contaminants of Conc Site History:	STATE T0601900447 36.7334451 -119.7915948 LUST Cleanup Site Open - Remediation 03/15/2011 CENTRAL VALLEY RWQCB (REGION 5F) KDJ FRESNO COUNTY 5T10000457 FA0169029 Not reported Under Investigation em: Diesel The case was opened following an unauthoriz underground storage tank system at the subje action is underway as directed by the CVRWC consist of preliminary site investigation, planni implementation of remedial action, verification combination thereof. A summary of the site his	ct site. Corrective QCB. Corrective action ng and monitoring, or a	n may

GREYHOUND LINES INC. (Continued)

clicking on either the "Cleanup Status History", "Regulatory Activities" or the "Site Maps/Documents" tab. For a complete site history the case file at the CVRWQCB should be consulted.

Click here to access the California GeoTracker records for this facility:

Contact: Global Id:	T0601900447
Contact Type: Contact Name:	Regional Board Caseworker KENNETH D. JONES
Organization Name:	CENTRAL VALLEY RWQCB (REGION 5F)
Address:	1685 E STREET
City:	FRESNO
Email: Phone Number:	kjones@waterboards.ca.gov Not reported
Flione Number.	Not reported
Global Id:	T0601900447
Contact Type: Contact Name:	Local Agency Caseworker STEVEN T RHODES
Organization Name:	FRESNO COUNTY
Address:	P O BOX 11867
City:	FRESNO
Email:	srhodes@co.fresno.ca.us
Phone Number:	Not reported
Regulatory Activities:	
Global Id:	T0601900447
Action Type:	ENFORCEMENT
Date:	02/27/2008
Action:	Technical Correspondence / Assistance / Other
Global Id:	T0601900447
Action Type:	ENFORCEMENT
Date:	01/24/2013
Action:	Staff Letter
Global Id:	T0601900447
Action Type:	ENFORCEMENT
Date:	03/03/2010
Action:	Technical Correspondence / Assistance / Other
Global Id:	T0601900447
Action Type:	ENFORCEMENT
Date:	04/30/2010
Action:	Staff Letter
Global Id:	T0601900447
Action Type:	ENFORCEMENT
Date:	10/05/2010 Stoff Letter
Action:	Staff Letter
Global Id:	T0601900447
Action Type:	ENFORCEMENT
Date:	07/06/2009
Action:	Staff Letter
Global Id:	T0601900447

MAP FINDINGS

EDR ID Number Database(s)

EPA ID Number

GREYHOUND LINES INC 10 4: -J'

EYHOUND LINES INC. (Continued)	
Action Type:	ENFORCEMENT
Date:	06/02/2009
Action:	Technical Correspondence / Assistance / Other
	T0004000447
Global Id:	T0601900447 Other
Action Type: Date:	01/01/1950
Action:	Leak Reported
Action.	Leak Reported
Global Id:	T0601900447
Action Type:	RESPONSE
Date:	04/21/2011
Action:	Corrective Action Plan / Remedial Action Plan - Addendum
Global Id:	T0601900447
Action Type:	RESPONSE
Date:	09/15/2008
Action:	Other Workplan
Global Id:	T0601900447
Action Type:	RESPONSE
Date:	05/29/2008
Action:	Other Report / Document
Global Id:	T0601900447
Action Type:	RESPONSE
Date:	08/02/2010
Action:	Corrective Action Plan / Remedial Action Plan
Global Id:	T0601900447
Action Type:	RESPONSE
Date:	06/01/2009
Action:	Preliminary Site Assessment Workplan
Global Id:	T0601900447
Action Type:	RESPONSE
Date:	09/08/2009
Action:	CAP/RAP - Feasibility Study Report
Global Id:	T0601900447
Action Type:	RESPONSE
Date:	12/01/2011
Action:	Site Assessment Report
Global Id:	T0004000447
Action Type:	T0601900447 ENFORCEMENT
Date:	07/30/2009
Action:	Staff Letter
Global Id:	T0601900447
Action Type:	RESPONSE
Date:	11/01/2012
Action:	Fact Sheets - Public Participation
Global Id:	T0601900447
Action Type:	RESPONSE
Date:	03/02/2010

Database(s)

EDR ID Number EPA ID Number

GREYHOUND LINES INC. (Continued)

REYHOUND LINES	INC. (Continued)	
Action:		Pilot Study / Treatability Workplan
Global Id: Action Type: Date: Action:		T0601900447 ENFORCEMENT 06/25/2008 Staff Letter
Global Id: Action Type: Date: Action:		T0601900447 ENFORCEMENT 09/01/2011 Staff Letter
Global Id: Action Type: Date: Action:		T0601900447 Other 01/01/1950 Leak Discovery
Global Id: Action Type: Date: Action:		T0601900447 RESPONSE 11/10/2008 Preliminary Site Assessment Report
Global Id: Action Type: Date: Action:		T0601900447 ENFORCEMENT 12/01/2009 Staff Letter
Global Id: Action Type: Date: Action:		T0601900447 ENFORCEMENT 09/14/2012 Staff Letter
Global Id: Action Type: Date: Action:		T0601900447 Other 01/01/1950 Leak Stopped
LUST REG 5: Region: Status: Case Number: Case Type: Substance: Staff Initials: Lead Agency: Program: MTBE Code:	5 Preliminary site as 5T10000457 Undefined DIESEL JDW Regional LUST N/A	ssessment workplan submitted
CUPA FRESNO: Region: Facility ID: Cross Street: APM Number: CERS Id: SWIS Number:	Not re 467-0 Not re	SNO 69029 eported J30-03S eported eported

Database(s)

EDR ID Number EPA ID Number

GREYHOUND LINES INC. (Continued)

	THOUND LINES INC. (continueuj
	GIS Latitude:	Not reported
	GIS Longitude:	Not reported
	Program Element:	UST REMOVAL/CLOSURE W/2 TANKS
	r rogram Elomonia	
	Region:	FRESNO
	Facility ID:	FA0169029
	Cross Street:	Not reported
	APM Number:	467-030-03S
	CERS Id: SWIS Number:	Not reported
		Not reported
	GIS Latitude:	Not reported
	GIS Longitude:	Not reported
	Program Element:	AUTO REPAIR/MAINTENANCE MODEL PLAN
	Region:	FRESNO
	Facility ID:	FA0169029
	Cross Street:	Not reported
	APM Number:	467-030-03S
	CERS Id:	Not reported
	SWIS Number:	Not reported
	GIS Latitude:	Not reported
	GIS Longitude:	Not reported
	Program Element:	CONTAMINATED UST SITE/RWQCB LEAD AGENCY
	Region:	FRESNO
	Facility ID:	FA0169029
	Cross Street:	Not reported
	APM Number:	467-030-03S
	CERS Id:	Not reported
	SWIS Number:	Not reported
	GIS Latitude:	Not reported
	GIS Longitude:	Not reported
	Program Element:	HAZARDOUS WASTE GENERATOR (CESQG)
	0	
01	WEEPS UST:	
31	_	Activo
	Status:	Active
	Comp Number:	10531
	Number:	1
	Board Of Equalization:	
	Referral Date:	01-31-89
	Action Date:	01-31-89
	Created Date:	02-29-88
	Tank Status:	A
	Owner Tank Id:	1
	Swrcb Tank Id:	10-000-010531-000001
	Actv Date:	01-31-89
	Capacity:	12000
	Tank Use:	M.V. FUEL
	Stg:	Р
	Content:	DIESEL
	Number Of Tanks:	2
	Status:	Active
	Comp Number:	10531
	Number:	1
	Board Of Equalization:	44-003644
	Referral Date:	01-31-89

Database(s)

	THOUND LINES INC. (continued)
	Action Date:	01-31-89
	Created Date:	02-29-88
	Tank Status:	A
	Owner Tank Id:	2
	Swrcb Tank Id:	10-000-010531-000002
	Actv Date:	01-31-89
	Capacity:	10000
	Tank Use:	M.V. FUEL
	Stg:	P
	Content:	DIESEL
	Number Of Tanks:	Not reported
C	A WDS:	
	Facility ID:	5F 10I004606
	Facility Type:	Not reported
	Facility Status:	Active - Any facility with a continuous or seasonal discharge that is
	Tacinty Otatus.	under Waste Discharge Requirements.
	NPDES Number:	CAS000001 The 1st 2 characters designate the state. The remaining 7
	NI DES Number.	are assigned by the Regional Board
	Subragion	
	Subregion:	0 Net serve stard
	Facility Telephone:	Not reported
	Facility Contact:	Not reported
	Agency Name:	GREYHOUND LINES INC
	Agency Address:	Not reported
	Agency City,St,Zip:	0
	Agency Contact:	Not reported
	Agency Telephone:	Not reported
	Agency Type:	Not reported
	SIC Code:	0
	SIC Code 2:	Not reported
	Primary Waste:	Not reported
	Primary Waste Type:	Not reported
	Secondary Waste:	Not reported
	Secondary Waste Type:	Not reported
	Design Flow:	0
	Baseline Flow:	0
	Reclamation:	Not reported
	POTW:	Not reported
	Treat To Water:	Minor Threat to Water Quality. A violation of a regional board order
		should cause a relatively minor impairment of beneficial uses compared
		to a major or minor threat. Not: All nurds without a TTWQ will be
		considered a minor threat to water guality unless coded at a higher
		Level. A Zero (0) may be used to code those NURDS that are found to
		represent no threat to water quality.
	Complexity	
	Complexity:	Category C - Facilities having no waste treatment systems, such as
		cooling water dischargers or thosewho must comply through best
		management practices, facilities with passive waste treatment and
		disposal systems, such as septic systems with subsurface disposal, or
		dischargers having waste storage systems with land disposal such as
		dairy waste ponds.

Database(s)

45400				11004500074
AE160 WNW	GREYHOUND LINES, IN 1033 BROADWAY ST	CWEST	HIST UST	U001592374 N/A
1/8-1/4	FRESNO, CA 93721			
0.227 mi. 1196 ft.	Site 3 of 3 in cluster AE			
Relative:	HIST UST:			
Lower	Region: Facility ID:	STATE 00000010531		
Actual:	Facility Type:	Other		
290 ft.	Other Type:	BUS TRANSPORTATION		
	Total Tanks:			
	Contact Name: Telephone:	N. DUNFORD 2092640009		
	Owner Name:	GREYHOUND LINES, INC.		
	Owner Address:	GREYHOUND TOWER		
	Owner City,St,Zip:	PHOENIX, AZ 85077		
	Tank Num:	001		
	Container Num: Year Installed:	1		
	Tank Capacity:	1973 00012000		
	Tank Used for:	PRODUCT		
	Type of Fuel:	DIESEL		
	Tank Construction:	1/4 inches		
	Leak Detection:	Stock Inventor		
	Tank Num:	002		
	Container Num:	2		
	Year Installed:	1960		
	Tank Capacity: Tank Used for:	00010000 PRODUCT		
	Type of Fuel:	DIESEL		
	Tank Construction:	Not reported		
	Leak Detection:	Stock Inventor		
161 NNW	NAMAN S CLEANING W 1055 VAN NESS AVE	ORKS	EDR US Hist Cleaners	1009183437 N/A
1/8-1/4	FRESNO, CA			N/A
0.227 mi. 1200 ft.				
Relative:	EDR Historical Cleaner	<i>'</i> S:		
Higher	Name:	NAMAN S CLEANING WORKS		
A	Year:	1927		
Actual: 293 ft.	Туре:	CLOTHES PRESSERS CLEANERS AND REPAIR	ERS	
	Name:	NAMAN M D		
	Year:			
	Туре:	CLOTHES PRESSERS AND CLEANERS		
	Name:	NAMAN M D		
	Year:	1942		
	Туре:	CLOTHES PRESSERS AND CLEANERS		
	Name:	NAMAN MALAK MRS		
	Year:			
	Туре:	CLOTHES PRESSERS AND CLEANERS		

	MAP FINDINGS		
			EDR ID Number
Site		Database(s)	EPA ID Number
GOODE GEO 602 VAN NESS AV FRESNO, CA		EDR US Hist Auto Stat	1009072901 N/A
Site 5 of 9 in cluster AB			
EDR Historical Auto Sta	ations:		
Name: Year	GOODE GEO 1947		
Туре:	GASOLINE AND OIL SERVICE STATIONS		
ISAAKOOLIAN B V 595 BROADWAY ST FRESNO, CA		EDR US Hist Cleaners	1009187141 N/A
Site 3 of 3 in cluster AD			
Name:	ISAAKOOLIAN B V		
Туре:	HAT CLEANERS AND BLOCKERS		
2111 VENTURA ST FRESNO, CA 93721 Site 6 of 9 in cluster AB UST:		UST	U003941760 N/A
Latitude: 36			
SNAPPY'S FOOD & LIQU 2111 VENTURA FRESNO, CA 93721	JOR	CA FID UST CUPA Listings SWEEPS UST	S101622205 N/A
CA FID UST: Facility ID: Regulated By: Regulated ID: Cortese Code: SIC Code: Facility Phone: Mail To: Mailing Address: Mailing Address 2: Mailing City,St,Zip: Contact: Contact Phone: DUNs Number: NPDES Number: EPA ID: Comments: Status:	10008128 UTNKA 00056573 Not reported 2092669441 Not reported 2149 VENTURA Not reported FRESNO 93721 Not reported Not reported Not reported Not reported Not reported Not reported Not reported Not reported Active		
	602 VAN NESS AV FRESNO, CA Site 5 of 9 in cluster AB EDR Historical Auto Sta Name: Year: Type: ISAAKOOLIAN B V 595 BROADWAY ST FRESNO, CA Site 3 of 3 in cluster AD EDR Historical Cleaner Name: Year: Type: SNAPPY FOOD & LIQUO 2111 VENTURA ST FRESNO, CA 93721 Site 6 of 9 in cluster AB UST: Facility ID: Facility ID: Facility ID: SNAPPY'S FOOD & LIQUO 2111 VENTURA ST FRESNO, CA 93721 Site 6 of 9 in cluster AB UST: Facility ID: Facility ID: SNAPPY'S FOOD & LIQUO 2111 VENTURA SINAPPY'S FOOD & LIQUO 2111 VENTURA FRESNO, CA 93721 Site 7 of 9 in cluster AB CA FID UST: Facility ID: Regulated By: Regulated ID: Cortese Code: SIC Code: Facility Phone: Mail To: Mailing Address: Mailing Address 2: Mailing City,St,Zip: Contact: Contact Phone: DUNS Number: NPDES Number: NPDES Number: PA ID:	Site GOODE GEO GO2 VAN NESS AV FRESNO, CA Site 5 of 9 in cluster AB EDR Historical Auto Stations: Mame: GOODE GEO Year: 1947 Type: GASOLINE AND OIL SERVICE STATIONS ISAAKOOLIAN B V 595 BROADWAY ST FRESNO, CA Site 3 of 3 in cluster AD EDR Historical Cleaners: Mame: ISAAKOOLIAN B V Year: 1927 Type: HAT CLEANERS AND BLOCKERS SNAPPY FOOD & LIQUOR 2111 VENTURA ST FRESNO, CA 93721 Site 6 of 9 in cluster AB UST: Facility ID: FA0001396 Latitude: 36.7311092007427 Longitude: -119.784533679485 SNAPPY'S FOOD & LIQUOR 2111 VENTURA FRESNO, CA 93721 Site 7 of 9 in cluster AB CA FID UST: Facility ID: 10008128 Regulated By: UTNKA Regulated By: UTNKA Regulated D: 00056573 Cortese Code: Not reported SIC Code: Not reported SIC Code: Not reported Mailing Address: 2: 149 VENTURA Mailing Address: 2: 149 VENTURA Mailing Address: 2: 149 VENTURA Mailing Address: 2: Not reported DUNS Number: Not reported DDUNS Number: Not reported Comments: Not reported	Site Database(s) Site EDR US Hist Auto State GR2 VAN NESS AV FRESNO, CA EDR US Hist Auto State GR2 VAN NESS AV FRESNO, CA Site 5 of 9 in cluster AB EDR US Hist Auto State Control State Pressno, CA EDR US Hist Auto State GR2 VAN NESS AV FRESNO, CA Site 5 of 9 in cluster AD EDR US Hist Cleaners Site 3 of 3 in cluster AD EDR US Hist Cleaners Site 3 of 3 in cluster AD EDR US Hist Cleaners SNAPPY FOOD & LIQUOR UST Type: HAT CLEANERS AND BLOCKERS UST: FRESNO, CA 33721 SIS of 3 in cluster AB UST UST: FACING STATE FRESNO, CA 33721 Site 6 of 9 in cluster AB UST: FACING STATE FRESNO, CA 33721 Site 7 of 9 in cluster AB Construct AB CUPA Listings SWEEPS UST SIE 7 of 9 in cluster AB CUPA Listings SWEEPS UST GA FID UST: 10008128 Regulated D: 10008128 Regulated D: Regulated D: 10008128 Regulated D: Not reported SIC Code: SIG Code: Not reported Maling Address: 214 VENTURA Maling Address: Maling Address: 214 VENTURA Maling Address: Not reported Contact: Maling Address: Not reported Contact: Not reported Contact:

Database(s)

EDR ID Number EPA ID Number

SNAPPY'S FOOD & LIQUOR (Continued)

CUPA FRESNO: Region: Facility ID: Cross Street: APM Number: CERS Id: SWIS Number: GIS Latitude: GIS Longitude: Program Element:	FRESNO FA0001396 VAN NESS 468-261-10 Not reported Not reported Not reported Not reported UST FACILITY WITH TWO TANKS
Region:	FRESNO
Facility ID:	FA0001396
Cross Street:	VAN NESS
APM Number:	468-261-10
CERS Id:	Not reported
SWIS Number:	Not reported
GIS Latitude:	Not reported
GIS Longitude:	Not reported
Program Element:	MV FUEL/OIL/PROPANE ONLY IN AGST/UST MODEL PL
Region:	FRESNO
Facility ID:	FA0001396
Cross Street:	VAN NESS
APM Number:	468-261-10
CERS Id:	Not reported
SWIS Number:	Not reported
GIS Latitude:	Not reported
GIS Longitude:	Not reported
Program Element:	UST REMOVAL/CLOSURE W/4 TANKS
SWEEPS UST: Status: Comp Number: Number: Board Of Equalization: Referral Date: Action Date: Created Date: Tank Status: Owner Tank Id: Swrcb Tank Id: Actv Date: Capacity: Tank Use: Stg: Content: Number Of Tanks:	Active 56573 1 44-004505 02-02-94 05-24-94 02-29-88 A 3 10-000-056573-000001 02-02-94 6000 M.V. FUEL P PRM UNLEADED 4
Status:	Active
Comp Number:	56573
Number:	1
Board Of Equalization:	44-004505
Referral Date:	02-02-94
Action Date:	05-24-94
Created Date:	02-29-88

Database(s)

EDR ID Number EPA ID Number

	(Continued)
Tank Status:	A
Owner Tank Id:	2
Swrcb Tank Id:	10-000-056573-000002
Actv Date:	02-02-94
Capacity:	10000
Tank Use:	M.V. FUEL
Stg:	P
Content:	REG UNLEADED
Number Of Tanks:	Not reported
Status:	Active
Comp Number:	56573
Number:	1
Board Of Equalization:	44-004505
Referral Date:	02-02-94
Action Date:	05-24-94
Created Date:	02-29-88
Tank Status:	A
Owner Tank Id:	1
Swrcb Tank Id:	10-000-056573-000003
Actv Date:	02-02-94
Capacity:	10000
Tank Use:	M.V. FUEL
Stg:	P
Content:	REG UNLEADED
Number Of Tanks:	Not reported
Status: Comp Number: Number: Board Of Equalization: Referral Date: Action Date: Created Date: Tank Status: Owner Tank Id: Swrcb Tank Id: Swrcb Tank Id: Actv Date: Capacity: Tank Use: Stg: Content: Number Of Tanks:	Active 56573 1 44-004505 02-02-94 05-24-94 02-29-88 A Not reported 10-000-056573-000004 02-02-94 500 OIL W WASTE OIL Not reported

AB166 ESE 1/8-1/4 0.234 mi. 1237 ft.	PERACCHI JOE MOBIL SERVICE 2111 VENTURA ST FRESNO, CA Site 8 of 9 in cluster AB	
Relative: Higher Actual:	EDR Historical Auto Sta Name: Year: Type:	tions: HALWOOD SERVICE 1958 GASOLINE STATIONS
292 ft.	Name: Year: Type:	HALWOOD SERVICE INC 1962 GASOLINE STATIONS

EDR US Hist Auto Stat	1009077450
	N/A

AB167

1/8-1/4

0.234 mi.

ESE

TY BOY'S MINI MART

2111 VENTURA ST

FRESNO, CA 93721

MAP FINDINGS

Database(s)

EDR ID Number EPA ID Number

Name:	HALWOOD SERVICE
Year:	1965
Type:	GASOLINE STATIONS
Name:	PERACCHI JOE MOBIL SERVICE
Year:	1975
Type:	GASOLINE STATIONS
Name:	PERACCHI JOE MOBIL SERVICE
Year:	1980
Type:	GASOLINE STATIONS

1009077450

HIST UST U001592414 N/A

0.234 mi. 1237 ft.	Site 9 of 9 in cluster AB	
Relative: Higher Actual: 292 ft.	HIST UST: Region: Facility ID: Facility Type: Other Type: Total Tanks: Contact Name: Telephone: Owner Name: Owner Address: Owner City,St,Zip:	STATE 00000056573 Gas Station Not reported 0003 TYRONE JOUROYAN 2092669441 SEL-MORE ACCESSORIES, INC. 2149 VENTURA FRESNO, CA 93721
	Tank Num: Container Num: Year Installed: Tank Capacity: Tank Used for: Type of Fuel: Tank Construction: Leak Detection:	001 3 Not reported 00006000 PRODUCT PREMIUM Not reported Stock Inventor
	Tank Num: Container Num: Year Installed: Tank Capacity: Tank Used for: Type of Fuel: Tank Construction: Leak Detection:	002 2 Not reported 00010000 PRODUCT REGULAR Not reported Stock Inventor
	Tank Num: Container Num: Year Installed: Tank Capacity: Tank Used for: Type of Fuel: Tank Construction: Leak Detection:	003 1 Not reported 00010000 PRODUCT UNLEADED Not reported Stock Inventor

Map ID Direction		MAP FINDINGS		
Distance				EDR ID Number
Elevation	Site		Database(s)	EPA ID Number

AF168 ESE 1/8-1/4 0.239 mi. 1264 ft.	ILAIWOOD UNION SERVIC 2125 VENTURA ST FRESNO, CA Site 1 of 5 in cluster AF	E	EDR US Hist Auto Stat	1009075414 N/A
1204 11.				
Relative: Higher	EDR Historical Auto Stati Name: Year:	ons: HALWOOD FLYING A SERVICE 1965		
Actual: 292 ft.	Туре:	GASOLINE STATIONS		
	Name: Year: Type:	HALWOOD PHILLIPS 66 SERVICE 1975 GASOLINE STATIONS		
	туре.	CASCEINE STATIONS		
	Name:	HALWOOD PHILLIPS 66 SERVICE		
	Year:	1980		
	Туре:	GASOLINE STATIONS		
	Name:	ILAIWOOD UNION SERVICE		
	Year:	1986		
	Туре:	GASOLINE STATIONS		
	Name:	HALWOOD UNION SERVICE		
	Year:			
	Type:	GASOLINE STATIONS		
AF169 ESE 1/8-1/4 0.243 mi.	HEDYS SHELL SERVICE 2110 VENTURA ST FRESNO, CA		EDR US Hist Auto Stat	1009076833 N/A
1285 ft.	Site 2 of 5 in cluster AF			
Relative:	EDR Historical Auto Stati	ons:		
Higher	Name: Year:	HEDY S SHELL SERVICE 1975		
Astual	-			

GASOLINE STATIONS

GASOLINE STATIONS

SERVICE STATIONS

1980

1980

HEDY S SHELL SERVICE

HEDYS SHELL SERVICE

AG170 North 1/8-1/4 0.243 mi. 1285 ft.	GOLDEN STATE PLAZA 2220 TULARE ST FRESNO, CA 93721 Site 1 of 2 in cluster AG	
Relative: Higher Actual: 293 ft.	HIST UST: Region: Facility ID: Facility Type: Other Type: Total Tanks:	STATE 00000054596 Other OFFICE BUILDING 0004

Type:

Name: Year:

Type:

Name: Year:

Type:

Actual: 292 ft.

> HIST UST U001592373 N/A

Database(s)

EDR ID Number EPA ID Number

U001592373

GOLDEN STATE PLAZA (Continued)

Contact Name:	DANN CARNAHAN
Telephone:	2092373121
Owner Name:	FRESNO CIVIC CENTER PARTNERS L
Owner Address:	2220 TULARE ST.
Owner City,St,Zip:	FRESNO, CA 93721
Tank Num:	001
Container Num:	#2
Year Installed:	1962
Tank Capacity:	00000000
Tank Used for:	WASTE
Type of Fuel:	Not reported
Tank Construction:	Not reported
Leak Detection:	None
Tank Num:	002
Container Num:	#U
Year Installed:	1962
Tank Capacity:	0000000
Tank Used for:	WASTE
Type of Fuel:	Not reported
Tank Construction:	Not reported
Leak Detection:	None
Tank Num:	003
Container Num:	#4
Year Installed:	1962
Tank Capacity:	00000000
Tank Used for:	WASTE
Type of Fuel:	WASTE OIL
Tank Construction:	Not reported
Leak Detection:	None
Tank Num:	004
Container Num:	#3
Year Installed:	1962
Tank Capacity:	00000000
Tank Used for:	WASTE
Type of Fuel:	Not reported
Tank Construction:	Not reported
Leak Detection:	None

AG171 North 1/8-1/4 0.243 mi. 1285 ft.	GOLDEN STATE PLAZA 2220 TULARE FRESNO, CA 93721 Site 2 of 2 in cluster AG	
Relative: Higher	CA FID UST: Facility ID: Regulated By:	10002345 UTNKA
Actual: 293 ft.	Regulated ID: Cortese Code: SIC Code: Facility Phone: Mail To: Mailing Address: Mailing Address 2:	00054596 Not reported 2092373121 Not reported 2220 TULARE Not reported

CA FID UST S101622180 CUPA Listings N/A SWEEPS UST

TC3603526.2s Page 107

Database(s)

GOLDEN STATE PLAZA	(Continued)	S101622180
Mailing City,St,Zip:	FRESNO 93721	
Contact: Contact Phone:	Not reported Not reported	
DUNs Number:	Not reported	
NPDES Number:	Not reported	
EPA ID:	Not reported	
Comments: Status:	Not reported Active	
Status.	Active	
CUPA FRESNO:		
Region:	FRESNO	
Facility ID:	FA0274624	
Cross Street: APM Number:	M Not reported	
CERS Id:	Not reported	
SWIS Number:	Not reported	
GIS Latitude:	Not reported	
GIS Longitude:	Not reported	
Program Element:	PERMIT BY RULE - HOUSEHOLD HAZARDOUS WASTE	
Region:	FRESNO	
Facility ID:	FA0274624	
Cross Street: APM Number:	M Not reported	
CERS Id:	Not reported Not reported	
SWIS Number:	Not reported	
GIS Latitude:	Not reported	
GIS Longitude:	Not reported	
Program Element:	PERMIT BY RULE - HOUSEHOLD HAZARDOUS WASTE	
Region:	FRESNO	
Facility ID:	FA0274624	
Cross Street: APM Number:	M Not reported	
CERS Id:	Not reported	
SWIS Number:	Not reported	
GIS Latitude:	Not reported	
GIS Longitude:		
Program Element:	PERMIT BY RULE - HOUSEHOLD HAZARDOUS WASTE	
Region:	FRESNO	
Facility ID:	FA0274624	
Cross Street: APM Number:	M Not reported	
CERS Id:	Not reported	
SWIS Number:	Not reported	
GIS Latitude:	Not reported	
GIS Longitude:		
Program Element:	PERMIT BY RULE - HOUSEHOLD HAZARDOUS WASTE	
Region:	FRESNO	
Facility ID:	FA0274624	
Cross Street: APM Number:	M Not reported	
CERS Id:	Not reported	
SWIS Number:	Not reported	
GIS Latitude:	Not reported	

Database(s)

EDR ID Number EPA ID Number

GOLDEN STATE PLAZA (Continued)

OLDEN STATET LAZA (C	(ontinueu)
GIS Longitude:	Not reported
Program Element:	HAZARDOUS WASTE GENERATOR (LQG)
Region:	FRESNO
Facility ID:	FA0274624
Cross Street:	M
APM Number:	Not reported
CERS Id:	Not reported
SWIS Number:	Not reported
GIS Latitude:	Not reported
GIS Longitude:	Not reported
Program Element:	PERMIT BY RULE - HOUSEHOLD HAZARDOUS WASTE
Region:	FRESNO
Facility ID:	FA0271971
Cross Street:	M ST
APM Number:	468-214-10T
CERS Id:	Not reported
SWIS Number:	Not reported
GIS Latitude:	Not reported
GIS Longitude:	Not reported
Program Element:	HAZ MAT DISCLOSURE-BELOW REPORTING QUANTITY
Region:	FRESNO
Facility ID:	FA0275320
Cross Street:	M
APM Number:	468 214 10T
CERS Id:	Not reported
SWIS Number:	Not reported
GIS Latitude:	Not reported
GIS Longitude:	Not reported
Program Element:	UNSTAFFED FACILITY MODEL PLAN
SWEEPS UST: Status: Comp Number: Number: Board Of Equalization: Referral Date: Action Date: Created Date: Tank Status: Owner Tank Id: Swrcb Tank Id: Actv Date: Capacity: Tank Use: Stg: Content: Number Of Tanks: Status: Comp Number: Number: Board Of Equalization: Referral Date: Action Date:	Active 54596 9 44-004477 07-01-85 Not reported 02-29-88 A #2 10-000-054596-000001 07-01-85 Not reported UNKNOWN W Not reported 3 Active 54596 9 44-004477 07-01-85 Not reported

GOLDEN STATE PLAZA (Continued)

Created Date: Tank Status:

Owner Tank Id:

Swrcb Tank Id:

Actv Date:

Capacity:

02-29-88

07-01-85

Not reported

10-000-054596-000002

А

#U

MAP FINDINGS

Database(s)

EDR ID Number EPA ID Number

Stg:WContent:Not reportedNumber Of Tanks:Not reportedStatus:ActiveComp Number:54596Number:9Board Of Equalization:44-004477Referral Date:07-01-85Action Date:Not reportedCreated Date:02-29-88Tank Status:AOwner Tank Id:#3Swrcb Tank Id:10-000-054596-000003Actv Date:07-01-85Capacity:Not reportedTank Use:UNKNOWNStg:WContent:Not reportedNumber Of Tanks:Not reported	Tank Use:	UNKNOWN		
Content: Not reported Number Of Tanks: Not reported Comp Number: 54596 Number: 9 Board Of Equalization: 44-004477 Referral Date: 07-01-85 Action Date: 02-29-88 Tank Status: A Owner Tank Id: #3 Swrob Tank Id: #0-00-054596-000003 Act Date: 07-01-85 Capacity: Not reported Tank Use: UNKNOWN Sig: W Content: Not reported Number Of Tanks: Not reported Number Of Tanks: Not reported Tank Use: UNKNOWN Sig: W Content: Not reported Tank Use: UNKNOWN Sig: Content: Sig: Sig: Sig: Sig: Sig: Sig: Sig: Sig				
Number Of Tanks: Not reported Status: Active Comp Number: 54596 Number: 9 Board Of Equalization: 44-004477 Referral Date: 07-01-85 Action Date: Not reported Created Date: 02-29-88 Tank Status: A Owner Tank Id: 10-000-064596-000003 Actv Date: 07-01-85 Capacity: Not reported Tank Use: UNKNOWN Stg: W Content: Not reported Tank Use: UNKNOWN Stg: W Content: Not reported Number Of Tanks: Not reported Tank Use: UNKNOWN Stg: W Content: Not reported Tank Use: UNKNOWN Stg: W Content: Not reported Tank Use: UNKNOWN Stg: W Content: Not reported Number Of Tanks: Site 1 2 in Cluster AH EDR Historical Auto Statons: Name: PARKERS AUTO REPAIR Year: 2000 Address: G37 L ST Name: PARKERS AUTO REPAIR Year: 2001 Address: G37 L ST Name: PARKERS AUTO REPAIR Year: 2002 Address: G37 L ST Name: PARKERS AUTO REPAIR Year: 2003 Address: G37 L ST Name: PARKERS AUTO REPAIR Year: 2003 Address: G37 L ST				
Status: Active S4596 Number: 9 Board Of Equalization: 44-004477 Referral Date: 07-01-85 Action Date: 02-29-88 Tank Status: A Owner Tank Id: 10-00-054596-000003 Act Date: 07-01-85 Capacity: Not reported Tank Use: UNKNOWN Stg: 07-01-85 Capacity: Not reported Tank Use: UNKNOWN Stg: W Content: Not reported Mumber Of Tanks: Not reported Number Of Tanks: Not reported Mumber Of Tanks: Not reported Star L ST REFEND, CA 93721 Stel 1 0 2 in cluster AH EDR Historical Auto Stations: Name: AUTON MOBILE GLASS FRESNO GLASS CO Year: 1962 Type: AUTOMOBILE GLASS FRESNO GLASS CO Year: 1999 Address: 637 L ST Name: PARKERS AUTO REPAIR Year: 2000 Address: 637 L ST Name: PARKERS AUTO REPAIR Year: 2001 Address: 637 L ST Name: PARKERS AUTO REPAIR Year: 2003 Address: 637 L ST				
Comp Number: 9 Board Of Equalization: 44-004477 Referral Date: 07-01-85 Action Date: 02-29-88 Tank Status: A Owner Tank Id: 40-00-054596-000003 Actv Date: 07-01-85 Capacity: Not reported Tank Use: UNKNOWN Stg: W Content: Not reported Mumber Of Tanks: Not reported Number Of Tanks: Not reported Number Of Tanks: Not reported Stat 1 of 2 in cluster AH EDR Historical Auto Stations: Name: AUTON MOBILE GLASS FRESNO GLASS CO Year: 1962 Type: AUTOMOBILE GARAGES Name: PARKERS AUTO REPAIR Year: 2000 Address: 637 L ST Name: PARKERS AUTO REPAIR Year: 2001 Address: 637 L ST Name: PARKERS AUTO REPAIR Year: 2002 Address: 637 L ST				
Number: 9 Board Of Equalization: 44-004477 Referral Date: 07-01-85 Action Date: Not reported Created Date: 02-29-8 Tank Status: A Owner Tank k1: #13 Swrcb Tank k1: 10-00-064596-000003 Actv Date: 07-01-85 Capacity: Not reported Tank Use: UNIKNOWN Sig: W Content: Not reported Number Of Tanks: Not reported Testes NO, CA 93721 Status Site 1 of 2 in cluster AH EDR Historical Auto Stations: Name: PARKERS AUTO REPAIR Year: 1999 Address: 637 L ST Name: PARKERS AUTO REPAIR Year: 2000 Address: 637 L ST Name: PARKERS AUTO REPAIR Year: 2001 Address: 637 L ST Name: PARKERS AUTO REPAIR Year: 2002 Address: 637 L ST Name: PARKERS AUTO R	Status:	Active		
Number: 9 Board Of Equalization: 44-00477 Referral Date: 07-01-85 Action Date: Not reported Created Date: 02-29-8 Tank Status: A Owner Tank Id: 10-000-054596-000003 Actv Date: 07-01-85 Capacity: Not reported Tank Use: UNKNOWN Stg: W Content: Not reported Number Of Tanks: Not reported Mumber: PARKERS Not reported Stg: W Content: Not reported Number: Natreported Status: AUTON MOBILE GLASS FRESNO GLASS CO Year: 1962 Type: AUTON MOBILE GLASS FRESNO GLASS CO Year: 1999 Address: 637 L ST Name: PARKERS AUTO REPAIR Year: 1999 Address: 637 L ST Name: PARKERS AUTO REPAIR Year: 2001 Address: 637 L ST Name: PARKERS AUTO REPAIR	Comp Number:	54596		
Board Of Equalization: 44-004477 Referral Date: 07-01-85 Action Date: 02-29-88 Tank Status: A Owner Tank Id: #3 Swrch Tank Id: 10-000-064596-000003 Actv Date: 07-01-85 Capacity: Not reported Tank Use: UNKNOWN Stg: W Content: Not reported Number Of Tanks: Not reported Mumber Of Tanks: Not reported Stat 1 of 2 in cluster AH EDR Historical Auto Stations: Name: AUTON MOBILE GLASS FRESNO GLASS CO Year: 1962 Type: AUTON MOBILE GLASS FRESNO GLASS CO Year: 1962 Type: AUTON MOBILE GLASS FRESNO GLASS CO Year: 1999 Address: 637 L ST Name: PARKERS AUTO REPAIR Year: 2000 Address: 637 L ST Name: PARKERS AUTO REPAIR Year: 2001 Address: 637 L ST Name: PARKERS AUTO REPAIR Year: 2002 Address: 637 L ST Name: PARKERS AUTO REPAIR Year: 2001 Address: 637 L ST Name: PARKERS AUTO REPAIR Year: 2001 Address: 637 L ST Name: PARKERS AUTO REPAIR Year: 2002 Address: 637 L ST Name: PARKERS AUTO REPAIR Year: 2002 Address: 637 L ST Name: PARKERS AUTO REPAIR Year: 2002 Address: 637 L ST Name: PARKERS AUTO REPAIR Year: 2003 Address: 637 L ST				
Referral Date: 07-01-85 Action Date: Not reported Created Date: 02-29-88 Tank Status: A Owner Tank Id: 10-000-054596-000003 Actv Date: 07-01-85 Capacity: Not reported Tank Use: UNKNOWN Stg: W Content: Not reported Number Of Tanks: Not reported Number Of Tanks: Not reported Statistics: Not reported Number Of Tanks: Not reported Stg: W Content: Not reported Number Of Tanks: Not reported Number Of Tanks: Not reported Stg: V Content: Not reported Number Of Tanks: Not reported Number Of Tanks: Not reported Stg: V EDR US Hist Auto Stati Name: AUTON MOBILE GLASS FRESNO GLASS CO Year: 1962 Type: AUTOMOBILE GARAGES Name: PARKERS AUTO REPAIR Year: 1999 Address: 637 L ST Name: PARKERS AUTO REPAIR Year: 2000 Address: 637 L ST Name: PARKERS AUTO REPAIR Year: 2001 Address: 637 L ST Name: PARKERS AUTO REPAIR Year: 2001 Address: 637 L ST Name: PARKERS AUTO REPAIR Year: 2001 Address: 637 L ST Name: PARKERS AUTO REPAIR Year: 2002 Address: 637 L ST Name: PARKERS AUTO REPAIR Year: 2003 Address: 637 L ST Name: PARKERS AUTO REPAIR Year: 2004 Address: 637 L ST Name: PARKERS AUTO REPAIR Year: 2005 Address: 637 L ST Name: PARKERS AUTO REPAIR Year: 2004 Address: 637 L ST Name: PARKERS AUTO REPAIR Year: 2005 Address: 637 L ST				
Action Date: Not reported Created Date: 02-29-88 Tank Status: A Owner Tank Id: #3 Swrcb Tank Id: 0-000-054596-000003 Actv Date: 07-01-85 Capacity: Not reported Tank Use: UNKNOWN Stg: W Content: Not reported Number Of Tanks: Not reported Number Of Tanks: Not reported Stat 1 ST FRESNO, CA 93721 Stat 1 of 2 in cluster AH EDR Historical Auto Stations: Name: AUTON MOBILE GLASS FRESNO GLASS CO Year: 1962 Type: AUTON MOBILE GARAGES Name: PARKERS AUTO REPAIR Year: 1999 Address: 637 L ST Name: PARKERS AUTO REPAIR Year: 2000 Address: 637 L ST Name: PARKERS AUTO REPAIR Year: 2001 Address: 637 L ST Name: PARKERS AUTO REPAIR Year: 2002 Address: 637 L ST Name: PARKERS AUTO REPAIR Year: 2003 Address: 637 L ST Name: PARKERS AUTO REPAIR Year: 2004 Address: 637 L ST Name: PARKERS AUTO REPAIR Year: 2005 Address: 637 L ST Name: PARKERS AUTO REPAIR Year: 2004 Address: 637 L ST				
Created Date: 02:29-88 Tank Status: A Owner Tank Id: #3 Swrcb Tank Id: 10:000-054596-000003 Act/ Date: 07-01-85 Capacity: Not reported Tank Use: UNKNOWN Sig: W Content: Not reported Number Of Tanks: Not reported Number Of Tanks: Not reported Status: Not reported Number Of Tanks: Not reported Number Of Tanks: Not reported Status: Not reported Number Of Tanks: Not reported Status: Not reported Number Of Tanks: Not reported Name: AUTON MOBILE GLASS FRESNO GLASS CO Yea:: 1962 Type: AUTOMOBILE GARAGES Name: PARKERS AUTO REPAIR Yea:: 2000 Address: 637 L ST Name: PARKERS AUTO REPAIR Yea:: 2001 Address: 637 L ST Name: PARKERS AUTO REPAIR Yea:: 2002 Address: 637 L ST Name: PARKERS AUTO REPAIR Yea:: 2002 Address: 637 L ST Name: PARKERS AUTO REPAIR Yea:: 2003 Address: 637 L ST Name: PARKERS AUTO REPAIR Yea:: 2004 Address: 637 L ST Name: PARKERS AUTO REPAIR Yea:: 2005 Address: 637 L ST Name: PARKERS AUTO REPAIR Yea:: 2006 Address: 637 L ST Name: PARKERS AUTO REPAIR Yea:: 2007 Address: 637 L ST Name: PARKERS AUTO REPAIR Yea:: 2008 Address: 637 L ST Name: PARKERS AUTO REPAIR Yea:: 2009 Address: 637 L ST Name: PARKERS AUTO REPAIR Yea:: 2009 Address: 637 L ST Name: PARKERS AUTO REPAIR Yea:: 2009 Address: 637 L ST				
Tank Status: A Owmer Tank Id: #3 Swrcb Tank Id: 10-000-054596-000003 Actv Date: 07-01-85 Capacity: Not reported Tank Use: UNKNOWN Sig: W Content: Not reported Number Of Tanks: Not reported Number Of Tanks: Not reported Stel 1 of 2 in cluster AH EDR US Hist Auto Stat EDR Historical Auto Stations: Name: Name: PARKERS AUTON MOBILE GLASS FRESNO GLASS CO Year: 1962 Type: AUTOMMOBILE GARAGES Name: PARKERS AUTO REPAIR Year: 1999 Address: 637 L ST Name: PARKERS AUTO REPAIR Year: 2000 Address: 637 L ST Name: PARKERS AUTO REPAIR Year: 2002 Address: 637 L ST Name: PARKERS AUTO REPAIR Year: 2002 Address: 637 L ST Name: PARKERS AUTO REPAIR Year: <th></th> <th></th> <th></th> <th></th>				
Owner Tank Id: #3 Swrcb Tank Id: 10-000-054596-000003 Actv Date: 07-01-85 Capacity: Not reported Tank Use: UNKNOWN Stg: W Content: Not reported Number Of Tanks: Not reported Number Of Tanks: Not reported Stg: W Content: Not reported Number Of Tanks: Not reported Stg: W Content: Not reported Number Of Tanks: Not reported Stg: Nate Content: Not reported Stg: Stg: Stg: Nato Stations: Name: AUTOMOBILE GLASS FRESNO GLASS CO Year: 1962 Type: AUTOMOBILE GARAGES Name: PARKERS AUTO REPAIR Year: 1999 Address: 637 L ST Name: PARKERS AUTO REPAIR Year: 2001 Address: 637 L ST Name: PARKERS AUTO REPAIR <td< th=""><th></th><th></th><th></th><th></th></td<>				
Swrcb Tank Id: 10-000-054598-000003 Actv Date: 07-01-85 Capacity: Not reported Tank Use: UNKNOWN Stg: W Content: Not reported Number Of Tanks: Not reported Number Of Tanks: Not reported ST L ST FRESNO, CA 93721 Site 1 of 2 in cluster AH EDR Historical Auto Stations: Name: AUTON MOBILE GLASS FRESNO GLASS CO Year: 1962 Type: AUTOMOBILE GARAGES Name: PARKERS AUTO REPAIR Year: 1999 Address: 637 L ST Name: PARKERS AUTO REPAIR Year: 2000 Address: 637 L ST Name: PARKERS AUTO REPAIR Year: 2001 Address: 637 L ST Name: PARKERS AUTO REPAIR Year: 2002 Address: 637 L ST Name: PARKERS AUTO REPAIR Year: 2002 Address: 637 L ST				
Actv Date: 07-01-85 Capacity: Not reported Tank USe: UNKKNOWN Stg: W Content: Not reported Number Of Tanks: Not reported				
Capacity: Not reported Tank Use: UNKNOWN Sig: W Content: Not reported Number Of Tanks: Not reported TeDR US Hist Auto Stat 1009077 837 L ST FRESNO, CA 93721 Site 1 of 2 in cluster AH EDR Historical Auto Stations: Name: AUTON MOBILE GLASS FRESNO GLASS CO Year: 1962 Type: AUTOMOBILE GARAGES Name: PARKERS AUTO REPAIR Year: 1999 Address: 637 L ST Name: PARKERS AUTO REPAIR Year: 2000 Address: 637 L ST Name: PARKERS AUTO REPAIR Year: 2001 Address: 637 L ST Name: PARKERS AUTO REPAIR Year: 2002 Address: 637 L ST				
Tank Use: UNKNOWN Stg: W Content: Not reported Number Of Tanks: Not reported EDR US Hist Auto Stat 1009077 N/A FRESNO, CA 93721 Site 1 of 2 in cluster AH EDR Historical Auto Stations: Name: AUTON MOBILE GLASS FRESNO GLASS CO Year: 1962 Type: AUTOMOBILE GARAGES Name: PARKERS AUTO REPAIR Year: 1999 Address: 637 L ST Name: PARKERS AUTO REPAIR Year: 2000 Address: 637 L ST Name: PARKERS AUTO REPAIR Year: 2001 Address: 637 L ST Name: PARKERS AUTO REPAIR Year: 2002 Address: 637 L ST Name: PARKERS AUTO REPAIR Year: 2002 Address: 637 L ST Name: PARKERS AUTO REPAIR Year: 2003 Address: 637 L ST				
Stg: W Content: Not reported Number Of Tanks: Not reported EDR US Hist Auto Stat 1009077 BJT L ST FRESNO, CA 33721 EDR US Hist Auto Stat 1009077 Site 1 of 2 in cluster AH EDR Historical Auto Stations: Name: AUTON MOBILE GLASS FRESNO GLASS CO Year: 1962 Type: AUTOMOBILE GARAGES Name: PARKERS AUTO REPAIR Year: 1999 Address: 637 L ST Name: PARKERS AUTO REPAIR Year: 2000 Address: 637 L ST Name: PARKERS AUTO REPAIR Year: 2002 Address: 637 L ST Name: PARKERS AUTO REPAIR Year: 2002 Address: 637 L ST Name: PARKERS AUTO REPAIR Year: 2002 Address: 637 L ST Name: PARKERS AUTO REPAIR Year: 2003 Address: <t< th=""><th></th><th>•</th><th></th><th></th></t<>		•		
Year: 2000 Address: 637 L ST Number Of Tanks: 1000077 NA RESNO, CA 93721 Site 1 of 2 in cluster AH EDR US Hist Auto Stations: Name: AUTON MOBILE GLASS FRESNO GLASS CO Year: 1962 Type: AUTOMOBILE GARAGES Name: PARKERS AUTO REPAIR Year: 1999 Address: 637 L ST Name: PARKERS AUTO REPAIR Year: 2000 Address: 637 L ST Name: PARKERS AUTO REPAIR Year: 2001 Address: 637 L ST Name: PARKERS AUTO REPAIR Year: 2002 Address: 637 L ST Name: PARKERS AUTO REPAIR Year: 2002 Address: 637 L ST Name: PARKERS AUTO REPAIR Year: 2003 Address: 637 L ST Name: PARKERS AUTO REPAIR Year: 2003 Address: 637 L ST Name:<				
Number Of Tanks: Not reported EDR US Hist Auto Stat TRESNO, CA 93721 Site 1 of 2 in cluster AH EDR Historical Auto Stations: Name: AUTON MOBILE GLASS FRESNO GLASS CO. Year: 1962 Type: AUTOMOBILE GARAGES Name: PARKERS AUTO REPAIR Year: 1999 Address: 637 L ST Name: PARKERS AUTO REPAIR Year: 2000 Address: 637 L ST Name: PARKERS AUTO REPAIR Year: 2000 Address: 637 L ST Name: PARKERS AUTO REPAIR Year: 2001 Address: 637 L ST Name: PARKERS AUTO REPAIR Year: 2002 Address: 637 L ST				
EDR US Hist Auto Stat 1009077 NA FRESNO, CA 93721 Site 1 of 2 in cluster AH EDR Historical Auto Stations: Marne: AUTON MOBILE GLASS FRESNO GLASS CO Year: 1962 Type: AUTOMOBILE GARAGES Name: PARKERS AUTO REPAIR Year: 1999 Address: 637 L ST Name: PARKERS AUTO REPAIR Year: 2000 Address: 637 L ST Name: PARKERS AUTO REPAIR Year: 2001 Address: 637 L ST Name: PARKERS AUTO REPAIR Year: 2001 Address: 637 L ST Marne: PARKERS AUTO REPAIR Year: 2001 Address: 637 L ST Marne: PARKERS AUTO REPAIR Year: 2002 Address: 637 L ST				
B37 L ST N/A FRESNO, CA 93721 N/A Site 1 of 2 in cluster AH EDR Historical Auto Stations: Name: AUTON MOBILE GLASS FRESNO GLASS CO Year: 1962 Type: AUTOMOBILE GARAGES Name: PARKERS AUTO REPAIR Year: 1999 Address: 637 L ST Name: PARKERS AUTO REPAIR Year: 2000 Address: 637 L ST Name: PARKERS AUTO REPAIR Year: 2001 Address: 637 L ST Name: PARKERS AUTO REPAIR Year: 2001 Address: 637 L ST Name: PARKERS AUTO REPAIR Year: 2001 Address: 637 L ST Name: PARKERS AUTO REPAIR Year: 2002 Address: 637 L ST Name: PARKERS AUTO REPAIR Year: Year: 2002 Address: 637 L ST Name: PARKERS AUTO REPAIR Year: 2002 Address: 637 L ST Name: FARKERS AUTO REPAIR Year: 2003 Address: 637 L ST Name: 637 L ST	Number Of Tanks:	Not reported		
B37 L ST N/A FRESNO, CA 93721 N/A Site 1 of 2 in cluster AH EDR Historical Auto Stations: Name: AUTON MOBILE GLASS FRESNO GLASS CO Year: 1962 Type: AUTOMOBILE GARAGES Name: PARKERS AUTO REPAIR Year: 1999 Address: 637 L ST Name: PARKERS AUTO REPAIR Year: 2000 Address: 637 L ST Name: PARKERS AUTO REPAIR Year: 2001 Address: 637 L ST Name: PARKERS AUTO REPAIR Year: 2001 Address: 637 L ST Name: PARKERS AUTO REPAIR Year: 2001 Address: 637 L ST Name: PARKERS AUTO REPAIR Year: 2002 Address: 637 L ST Name: PARKERS AUTO REPAIR Year: Year: 2002 Address: 637 L ST Name: PARKERS AUTO REPAIR Year: 2002 Address: 637 L ST Name: FARKERS AUTO REPAIR Year: 2003 Address: 637 L ST Name: 637 L ST				
B37 L ST N/A FRESNO, CA 93721 N/A Site 1 of 2 in cluster AH EDR Historical Auto Stations: Name: AUTON MOBILE GLASS FRESNO GLASS CO Year: 1962 Type: AUTOMOBILE GARAGES Name: PARKERS AUTO REPAIR Year: 1999 Address: 637 L ST Name: PARKERS AUTO REPAIR Year: 2000 Address: 637 L ST Name: PARKERS AUTO REPAIR Year: 2001 Address: 637 L ST Name: PARKERS AUTO REPAIR Year: 2001 Address: 637 L ST Name: PARKERS AUTO REPAIR Year: 2001 Address: 637 L ST Name: PARKERS AUTO REPAIR Year: 2002 Address: 637 L ST Name: PARKERS AUTO REPAIR Year: Year: 2002 Address: 637 L ST Name: PARKERS AUTO REPAIR Year: 2002 Address: 637 L ST Name: FARKERS AUTO REPAIR Year: 2003 Address: 637 L ST Name: 637 L ST			EDR US Hist Auto Stat	100907738
FRESNO, CA 93721 Site 1 of 2 in cluster AH EDR Historical Auto Stations: Name: AUTON MOBILE GLASS FRESNO GLASS CO Year: 1962 Type: AUTOMOBILE GARAGES Name: PARKERS AUTO REPAIR Year: 1999 Address: 637 L ST Name: PARKERS AUTO REPAIR Year: 2000 Address: 637 L ST Name: PARKERS AUTO REPAIR Year: 2000 Address: 637 L ST Name: PARKERS AUTO REPAIR Year: 2001 Address: 637 L ST Name: PARKERS AUTO REPAIR Year: 2002 Address: 637 L ST Name: PARKERS AUTO REPAIR Year: 2002 Address: 637 L ST Name: PARKERS AUTO REPAIR Year: 2003 Address: 637 L ST Name: PARKERS AUTO REPAIR Year: 2003 Address: 637 L ST <th>637 ST</th> <th></th> <th></th> <th></th>	637 ST			
Site 1 of 2 in cluster AHEDR Historical Auto Stations:Name:AUTON MOBILE GLASS FRESNO GLASS COYear:1962Type:AUTOMOBILE GARAGESName:PARKERS AUTO REPAIRYear:1999Address:637 L STName:PARKERS AUTO REPAIRYear:2000Address:637 L STName:PARKERS AUTO REPAIRYear:2001Address:637 L STName:PARKERS AUTO REPAIRYear:2001Address:637 L STName:PARKERS AUTO REPAIRYear:2002Address:637 L STName:PARKERS AUTO REPAIRYear:2002Address:637 L STName:PARKERS AUTO REPAIRYear:2002Address:637 L STName:PARKERS AUTO REPAIRYear:2003Address:637 L ST				N/A
EDR Historical Auto Stations:Name:AUTON MOBILE GLASS FRESNO GLASS COYear:1962Type:AUTOMOBILE GARAGESName:PARKERS AUTO REPAIRYear:1999Address:637 L STName:PARKERS AUTO REPAIRYear:2000Address:637 L STName:PARKERS AUTO REPAIRYear:2000Address:637 L STName:PARKERS AUTO REPAIRYear:2001Address:637 L STName:PARKERS AUTO REPAIRYear:2002Address:637 L STName:PARKERS AUTO REPAIRYear:2002Address:637 L STName:PARKERS AUTO REPAIRYear:2002Address:637 L STName:PARKERS AUTO REPAIRYear:2003Address:637 L ST	I NEGIO, OA 33721			
EDR Historical Auto Stations:Name:AUTON MOBILE GLASS FRESNO GLASS COYear:1962Type:AUTOMOBILE GARAGESName:PARKERS AUTO REPAIRYear:1999Address:637 L STName:PARKERS AUTO REPAIRYear:2000Address:637 L STName:PARKERS AUTO REPAIRYear:2000Address:637 L STName:PARKERS AUTO REPAIRYear:2001Address:637 L STName:PARKERS AUTO REPAIRYear:2002Address:637 L STName:PARKERS AUTO REPAIRYear:2002Address:637 L STName:PARKERS AUTO REPAIRYear:2002Address:637 L STName:PARKERS AUTO REPAIRYear:2003Address:637 L ST	Site 1 of 2 in cluster AH			
Name:AUTON MOBILE GLASS FRESNO GLASS COYear:1962Type:AUTOMOBILE GARAGESName:PARKERS AUTO REPAIRYear:1999Address:637 L STName:PARKERS AUTO REPAIRYear:2000Address:637 L STName:PARKERS AUTO REPAIRYear:2001Address:637 L STName:PARKERS AUTO REPAIRYear:2001Address:637 L STName:PARKERS AUTO REPAIRYear:2002Address:637 L STName:PARKERS AUTO REPAIRYear:2002Address:637 L STName:PARKERS AUTO REPAIRYear:2002Address:637 L STName:PARKERS AUTO REPAIRYear:2003Address:637 L ST				
Year:1962Type:AUTOMOBILE GARAGESName:PARKERS AUTO REPAIRYear:1999Address:637 L STName:PARKERS AUTO REPAIRYear:2000Address:637 L STName:PARKERS AUTO REPAIRYear:2001Address:637 L STName:PARKERS AUTO REPAIRYear:2001Address:637 L STName:PARKERS AUTO REPAIRYear:2002Address:637 L STName:PARKERS AUTO REPAIRYear:2002Address:637 L STName:PARKERS AUTO REPAIRYear:2002Address:637 L STName:PARKERS AUTO REPAIRYear:2003Address:637 L ST				
Type:AUTOMOBILE GARAGESName:PARKERS AUTO REPAIRYear:1999Address:637 L STName:PARKERS AUTO REPAIRYear:2000Address:637 L STName:PARKERS AUTO REPAIRYear:2001Address:637 L STName:PARKERS AUTO REPAIRYear:2001Address:637 L STName:PARKERS AUTO REPAIRYear:2002Address:637 L STName:PARKERS AUTO REPAIRYear:2002Address:637 L STName:PARKERS AUTO REPAIRYear:2003Address:637 L ST				
Name:PARKERS AUTO REPAIRYear:1999Address:637 L STName:PARKERS AUTO REPAIRYear:2000Address:637 L STName:PARKERS AUTO REPAIRYear:2001Address:637 L STName:PARKERS AUTO REPAIRYear:2002Address:637 L STName:PARKERS AUTO REPAIRYear:2002Address:637 L STName:PARKERS AUTO REPAIRYear:2003Address:637 L ST				
Year:1999Address:637 L STName:PARKERS AUTO REPAIRYear:2000Address:637 L STName:PARKERS AUTO REPAIRYear:2001Address:637 L STName:PARKERS AUTO REPAIRYear:2002Address:637 L STName:PARKERS AUTO REPAIRYear:2002Address:637 L STName:PARKERS AUTO REPAIRYear:2003Address:637 L ST	Туре:	AUTOMOBILE GARAGES		
Year:1999Address:637 L STName:PARKERS AUTO REPAIRYear:2000Address:637 L STName:PARKERS AUTO REPAIRYear:2001Address:637 L STName:PARKERS AUTO REPAIRYear:2002Address:637 L STName:PARKERS AUTO REPAIRYear:2002Address:637 L STName:PARKERS AUTO REPAIRYear:2003Address:637 L ST	Name:	PARKERS AUTO REPAIR		
Address:637 L STName:PARKERS AUTO REPAIRYear:2000Address:637 L STName:PARKERS AUTO REPAIRYear:2001Address:637 L STName:PARKERS AUTO REPAIRYear:2002Address:637 L STName:PARKERS AUTO REPAIRYear:2002Address:637 L STName:PARKERS AUTO REPAIRYear:2002Address:637 L STName:PARKERS AUTO REPAIRYear:2003Address:637 L ST				
Name:PARKERS AUTO REPAIRYear:2000Address:637 L STName:PARKERS AUTO REPAIRYear:2001Address:637 L STName:PARKERS AUTO REPAIRYear:2002Address:637 L STName:PARKERS AUTO REPAIRYear:2002Address:637 L STName:PARKERS AUTO REPAIRYear:2003Address:637 L ST				
Year:2000Address:637 L STName:PARKERS AUTO REPAIRYear:2001Address:637 L STName:PARKERS AUTO REPAIRYear:2002Address:637 L STName:PARKERS AUTO REPAIRYear:2002Address:637 L STName:PARKERS AUTO REPAIRYear:2003Address:637 L ST	Address:	631 L SI		
Year:2000Address:637 L STName:PARKERS AUTO REPAIRYear:2001Address:637 L STName:PARKERS AUTO REPAIRYear:2002Address:637 L STName:PARKERS AUTO REPAIRYear:2002Address:637 L STName:PARKERS AUTO REPAIRYear:2003Address:637 L ST	Name:	PARKERS AUTO REPAIR		
Address:637 L STName:PARKERS AUTO REPAIRYear:2001Address:637 L STName:PARKERS AUTO REPAIRYear:2002Address:637 L STName:PARKERS AUTO REPAIRYear:2003Address:637 L ST				
Name:PARKERS AUTO REPAIRYear:2001Address:637 L STName:PARKERS AUTO REPAIRYear:2002Address:637 L STName:PARKERS AUTO REPAIRYear:2003Address:637 L ST				
Year:2001Address:637 L STName:PARKERS AUTO REPAIRYear:2002Address:637 L STName:PARKERS AUTO REPAIRYear:2003Address:637 L ST	/ (00) 000.			
Year:2001Address:637 L STName:PARKERS AUTO REPAIRYear:2002Address:637 L STName:PARKERS AUTO REPAIRYear:2003Address:637 L ST	Name:	PARKERS AUTO REPAIR		
Address:637 L STName:PARKERS AUTO REPAIRYear:2002Address:637 L STName:PARKERS AUTO REPAIRYear:2003Address:637 L ST				
Year:2002Address:637 L STName:PARKERS AUTO REPAIRYear:2003Address:637 L ST				
Year:2002Address:637 L STName:PARKERS AUTO REPAIRYear:2003Address:637 L ST	Namo			
Address:637 L STName:PARKERS AUTO REPAIRYear:2003Address:637 L ST				
Name:PARKERS AUTO REPAIRYear:2003Address:637 L ST				
Year: 2003 Address: 637 L ST	Address:	03/LSI		
Year: 2003 Address: 637 L ST	Name:	PARKERS AUTO REPAIR		
Address: 637 L ST		2003		
			TC3603	3526.2s Par

Map ID		MAP FINDINGS		
Direction Distance Elevation	Site	ч	Database(s)	EDR ID Number EPA ID Number
	(Continued) Name: Year: Address:	HALWOOD AUTOMOTIVE SERVICE 2007 637 L ST		1009077382
AH173 East 1/8-1/4 0.246 mi. 1298 ft.	FRESNO MOTOR EXCH 637 L ST FRESNO, CA Site 2 of 2 in cluster AH	ANGE	EDR US Hist Auto Stat	1009077547 N/A
Relative: Higher Actual: 292 ft.	EDR Historical Auto St Name: Year: Type:	ations: FRESNO MOTOR EXCHANGE 1990 AUTOMOBILE REPAIRING		
AF174 ESE 1/8-1/4 0.248 mi.	HALWOOD SERVICE 2149 VENTURA ST FRESNO, CA 93721		HIST UST	U001592378 N/A
1311 ft. Relative: Higher Actual: 292 ft.	Site 3 of 5 in cluster AF HIST UST: Region: Facility ID: Facility Type: Other Type: Total Tanks: Contact Name: Telephone: Owner Name: Owner Address: Owner City,St,Zip: Tank Num: Container Num: Year Installed: Tank Capacity: Tank Used for: Type of Fuel: Tank Construction: Leak Detection: Tank Num: Container Num: Year Installed: Tank Construction: Leak Detection: Tank Num: Container Num: Year Installed: Tank Capacity: Tank Num: Container Num: Year Installed: Tank Capacity: Tank Used for: Tank Num: Container Num: Year Installed: Tank Capacity: Tank Used for:	STATE 0000056667 Gas Station Not reported 0007 TYRONE JOUROYAN 2092669441 SEL-MORE ACCESSORIES, INC. 2149 VENTURA FRESNO, CA 93721 001 2 Not reported 00010000 PRODUCT UNLEADED Not reported Stock Inventor 002 3 Not reported 00010000 PRODUCT UNLEADED Not reported Stock Inventor 003 4 Not reported 0006000 PRODUCT		

Database(s)

EDR ID Number EPA ID Number

HALWOOD SERVICE (Continued)

NOOD GERVICE (G	ontinueu)
Type of Fuel:	PREMIUM
Tank Construction:	Not reported
Leak Detection:	Stock Inventor
Tank Num:	004
Container Num:	5
Year Installed:	Not reported
Tank Capacity:	00006000
Tank Used for:	PRODUCT
Type of Fuel:	DIESEL
Tank Construction:	Not reported
Leak Detection:	Stock Inventor
Tank Num:	005
Container Num:	6
Year Installed:	Not reported
Tank Capacity:	00006000
Tank Used for:	PRODUCT
Type of Fuel:	DIESEL
Tank Construction:	Not reported
Leak Detection:	Stock Inventor
Tank Num:	006
Container Num:	7
Year Installed:	Not reported
Tank Capacity:	00001000
Tank Used for:	WASTE
Type of Fuel:	WASTE OIL
Tank Construction:	Not reported
Leak Detection:	Stock Inventor
Tank Num:	007
Container Num:	1
Year Installed:	Not reported
Tank Capacity:	00010000
Tank Used for:	PRODUCT
Type of Fuel:	UNLEADED
Tank Construction:	Not reported
Leak Detection:	Stock Inventor

AF175 ESE 1/8-1/4 0.248 mi.	HALWOOD S AUTOMOTIV 2149 VENTURA ST FRESNO, CA	'E GARAGE	EDR US Hist Auto Stat	
1311 ft.	Site 4 of 5 in cluster AF			
Relative:	EDR Historical Auto Stati	ons:		
Higher	Name:	HALWOOD S AUTOMOTIVE SERVICE		
-	Year:	1962		
Actual: 292 ft.	Туре:	AUTOMOBILE REPAIRING		
	Name:	HALWOOD S AUTOMOTIVE GARAGE		
	Year:	1965		
	Type:	AUTOMOBILE REPAIRING		
	Name:	HALWOOD S AUTOMOTIVE GARAGE		
	Year:	1970		
	Туре:	AUTOMOBILE REPAIRING		

U001592378

1009075413

N/A

Database(s)

EDR ID Number EPA ID Number

HALWOOD S AUTOMOTIVE GARAGE (Continued)

Name:	HALWOOD S AUTOMOTIVE SERVICE
Year:	1975
Туре:	AUTOMOBILE REPAIRING
Name:	HALWOOD S AUTOMOTIVE SERVICE
Year:	1980
Туре:	AUTOMOBILE REPAIRING
Name:	TY BOY TOWING
Year:	1986
Туре:	AUTOMOBILE REPAIRING
Name: Year:	HALWOOD S AUTOMOTIVE SERVICE
Type:	AUTOMOBILE REPAIRING
туре.	AUTOMOBILE REPAIRING
Name:	HAIWOOD SERVICE
Year:	1986
Туре:	GASOLINE STATIONS
Name:	HALWOOD SERVICE 1990
Year:	GASOLINE STATIONS
Туре:	GASOLINE STATIONS
Name:	TY BOY TOWING
Year:	1990
Туре:	AUTOMOBILE REPAIRING
Name:	HALWOOD S AUTOMOTIVE SERVICE
Year:	1990 AUTOMOBILE REPAIRING
Туре:	AUTOMOBILE REPAIRING
Name:	HALWOOD AUTOMOTIVE SERVICE
Year:	1999
Address:	2149 VENTURA ST
Name:	HALWOOD AUTOMOTIVE SERVICE
Year:	2000
Address:	2149 VENTURA ST
Name:	HALWOOD AUTOMOTIVE SERVICE
Year:	2001 2140 VENTURA ST
Address:	2149 VENTURA ST
Name:	HALWOOD AUTOMOTIVE SERVICE
Year:	2002
Address:	2149 VENTURA ST
Name:	HALWOOD AUTOMOTIVE SERVICE
Year:	2003
Address:	2149 VENTURA ST
Name:	SEL MORE ACCESSORIES INC
Year:	2004
Address:	2149 VENTURA ST
Name:	SELMORE ACCESSORIES INC

MAP FINDINGS

Database(s)

EDR ID Number EPA ID Number

Year:	2005
Address:	2149 VENTURA ST
Name:	SHELL RAPID LUBE
Year:	2008
Address:	2149 VENTURA ST
Name:	SHELL RAPID LUBE
Year:	2009
Address:	2149 VENTURA ST
Name:	SHELL RAPID LUBE
Year:	2011
Address:	2149 VENTURA ST
Name:	SHELL RAPID LUBE
Year:	2012
Address:	2149 VENTURA ST

1009075413

CA FID UST	S101622183
CUPA Listings	N/A
SWEEPS UST	

AF176 ESE 1/8-1/4 0 248 mi	SELMORE ACCESSORII 2149 VENTURA FRESNO, CA 93721	ES DBA HALWOOD AUTOMOTIVE	C/ CUP/ SWE
1311 ft.	Site 5 of 5 in cluster AF		
0.248 mi. 1311 ft. Relative: Higher Actual: 292 ft.	Site 5 of 5 in cluster AF CA FID UST: Facility ID: Regulated By: Regulated ID: Cortese Code: SIC Code: Facility Phone: Mail To: Mailing Address 2: Mailing Address 2: Mailing Address 2: Mailing City,St,Zip: Contact: Contact Phone: DUNs Number: NPDES Number: EPA ID: Comments: Status:	10003461 UTNKA 00056667 Not reported 2092669441 Not reported 2149 VENTURA Not reported FRESNO 93721 Not reported Not reported	
	CUPA FRESNO: Region: Facility ID: Cross Street: APM Number: CERS Id: SWIS Number: GIS Latitude: GIS Longitude: Program Element: Region: Facility ID:	FRESNO FA0280356 Not reported 468-261-18 Not reported Not reported Not reported HAZ MAT DISCLOSURE-BELOW REPORTING QUAN FRESNO FA0280356	ΙΤΙΤΥ

Database(s)

EDR ID Number EPA ID Number

SELMORE ACCESSORIES	DBA HALWOOD AUTOMOTIVE (Continued)
Cross Street:	Not reported
APM Number:	468-261-18
CERS Id:	Not reported
SWIS Number:	Not reported
GIS Latitude:	Not reported
GIS Longitude:	Not reported
Program Element:	HAZARDOUS WASTE GENERATOR (CESQG)
-	
Region:	FRESNO
Facility ID:	FA0269025
Cross Street:	L ST
APM Number:	468-261-18
CERS Id:	Not reported
SWIS Number:	Not reported
GIS Latitude:	Not reported
GIS Longitude:	Not reported
Program Element:	UST REMOVAL/CLOSURE W/7 TANKS
Region:	FRESNO
Facility ID:	FA0269025
Cross Street:	LST
APM Number:	468-261-18
CERS Id:	Not reported
SWIS Number:	Not reported
GIS Latitude:	Not reported
GIS Longitude:	Not reported
Program Element:	FORMER CONTAMINATED SITE/NO FURTHER ACTION
SWEEPS UST:	
SWEEPS UST: Status:	Active
	Active 56667
Status: Comp Number: Number:	56667 1
Status: Comp Number:	56667 1
Status: Comp Number: Number:	56667 1
Status: Comp Number: Number: Board Of Equalization:	56667 1 44-004507
Status: Comp Number: Number: Board Of Equalization: Referral Date:	56667 1 44-004507 11-12-92
Status: Comp Number: Number: Board Of Equalization: Referral Date: Action Date:	56667 1 44-004507 11-12-92 06-05-93
Status: Comp Number: Number: Board Of Equalization: Referral Date: Action Date: Created Date:	56667 1 44-004507 11-12-92 06-05-93 02-29-88
Status: Comp Number: Number: Board Of Equalization: Referral Date: Action Date: Created Date: Tank Status:	56667 1 44-004507 11-12-92 06-05-93 02-29-88 A
Status: Comp Number: Number: Board Of Equalization: Referral Date: Action Date: Created Date: Tank Status: Owner Tank Id:	56667 1 44-004507 11-12-92 06-05-93 02-29-88 A 2
Status: Comp Number: Number: Board Of Equalization: Referral Date: Action Date: Created Date: Tank Status: Owner Tank Id: Swrcb Tank Id:	56667 1 44-004507 11-12-92 06-05-93 02-29-88 A 2 10-000-056667-000001
Status: Comp Number: Number: Board Of Equalization: Referral Date: Action Date: Created Date: Tank Status: Owner Tank Id: Swrcb Tank Id: Actv Date:	56667 1 44-004507 11-12-92 06-05-93 02-29-88 A 2 10-000-056667-000001 11-12-92
Status: Comp Number: Number: Board Of Equalization: Referral Date: Action Date: Created Date: Tank Status: Owner Tank Id: Swrcb Tank Id: Actv Date: Capacity:	56667 1 44-004507 11-12-92 06-05-93 02-29-88 A 2 10-000-056667-000001 11-12-92 10000 M.V. FUEL P
Status: Comp Number: Number: Board Of Equalization: Referral Date: Action Date: Created Date: Tank Status: Owner Tank Id: Swrcb Tank Id: Actv Date: Capacity: Tank Use: Stg: Content:	56667 1 44-004507 11-12-92 06-05-93 02-29-88 A 2 10-000-056667-000001 11-12-92 10000 M.V. FUEL
Status: Comp Number: Number: Board Of Equalization: Referral Date: Action Date: Created Date: Tank Status: Owner Tank Id: Swrcb Tank Id: Actv Date: Capacity: Tank Use: Stg:	56667 1 44-004507 11-12-92 06-05-93 02-29-88 A 2 10-000-056667-000001 11-12-92 10000 M.V. FUEL P
Status: Comp Number: Number: Board Of Equalization: Referral Date: Action Date: Created Date: Tank Status: Owner Tank Id: Swrcb Tank Id: Actv Date: Capacity: Tank Use: Stg: Content: Number Of Tanks:	56667 1 44-004507 11-12-92 06-05-93 02-29-88 A 2 10-000-056667-000001 11-12-92 10000 M.V. FUEL P REG UNLEADED 7
Status: Comp Number: Number: Board Of Equalization: Referral Date: Action Date: Created Date: Tank Status: Owner Tank Id: Swrcb Tank Id: Actv Date: Capacity: Tank Use: Stg: Content: Number Of Tanks:	56667 1 44-004507 11-12-92 06-05-93 02-29-88 A 2 10-000-056667-000001 11-12-92 10000 M.V. FUEL P REG UNLEADED 7 Active
Status: Comp Number: Number: Board Of Equalization: Referral Date: Action Date: Created Date: Tank Status: Owner Tank Id: Swrcb Tank Id: Actv Date: Capacity: Tank Use: Stg: Content: Number Of Tanks: Status: Comp Number:	56667 1 44-004507 11-12-92 06-05-93 02-29-88 A 2 10-000-056667-000001 11-12-92 10000 M.V. FUEL P REG UNLEADED 7
Status: Comp Number: Number: Board Of Equalization: Referral Date: Action Date: Created Date: Tank Status: Owner Tank Id: Swrcb Tank Id: Actv Date: Capacity: Tank Use: Stg: Content: Number Of Tanks: Status: Comp Number: Number:	56667 1 44-004507 11-12-92 06-05-93 02-29-88 A 2 10-000-056667-000001 11-12-92 10000 M.V. FUEL P REG UNLEADED 7 Active 56667 1
Status: Comp Number: Number: Board Of Equalization: Referral Date: Action Date: Created Date: Tank Status: Owner Tank Id: Swrcb Tank Id: Actv Date: Capacity: Tank Use: Stg: Content: Number Of Tanks: Status: Comp Number: Number: Board Of Equalization:	56667 1 44-004507 11-12-92 06-05-93 02-29-88 A 2 10-000-056667-000001 11-12-92 10000 M.V. FUEL P REG UNLEADED 7 Active 56667 1 44-004507
Status: Comp Number: Number: Board Of Equalization: Referral Date: Action Date: Created Date: Tank Status: Owner Tank Id: Swrcb Tank Id: Actv Date: Capacity: Tank Use: Stg: Content: Number Of Tanks: Status: Comp Number: Number: Board Of Equalization: Referral Date:	56667 1 44-004507 11-12-92 06-05-93 02-29-88 A 2 10-000-056667-000001 11-12-92 10000 M.V. FUEL P REG UNLEADED 7 Active 56667 1 44-004507 11-12-92
Status: Comp Number: Number: Board Of Equalization: Referral Date: Action Date: Created Date: Tank Status: Owner Tank Id: Swrcb Tank Id: Actv Date: Capacity: Tank Use: Stg: Content: Number Of Tanks: Status: Comp Number: Number: Board Of Equalization:	56667 1 44-004507 11-12-92 06-05-93 02-29-88 A 2 10-000-056667-000001 11-12-92 10000 M.V. FUEL P REG UNLEADED 7 Active 56667 1 44-004507 11-12-92 06-05-93
Status: Comp Number: Number: Board Of Equalization: Referral Date: Action Date: Created Date: Tank Status: Owner Tank Id: Swrcb Tank Id: Actv Date: Capacity: Tank Use: Stg: Content: Number Of Tanks: Status: Comp Number: Number: Board Of Equalization: Referral Date: Action Date: Created Date:	56667 1 44-004507 11-12-92 06-05-93 02-29-88 A 2 10-000-056667-000001 11-12-92 10000 M.V. FUEL P REG UNLEADED 7 Active 56667 1 44-004507 11-12-92 06-05-93 02-29-88
Status: Comp Number: Number: Board Of Equalization: Referral Date: Action Date: Created Date: Tank Status: Owner Tank Id: Swrcb Tank Id: Actv Date: Capacity: Tank Use: Stg: Content: Number Of Tanks: Status: Comp Number: Number: Board Of Equalization: Referral Date: Action Date: Created Date: Tank Status:	56667 1 44-004507 11-12-92 06-05-93 02-29-88 A 2 10-000-056667-000001 11-12-92 10000 M.V. FUEL P REG UNLEADED 7 Active 56667 1 44-004507 11-12-92 06-05-93 02-29-88 A
Status: Comp Number: Number: Board Of Equalization: Referral Date: Action Date: Created Date: Tank Status: Owner Tank Id: Swrcb Tank Id: Actv Date: Capacity: Tank Use: Stg: Content: Number Of Tanks: Status: Comp Number: Number: Board Of Equalization: Referral Date: Action Date: Created Date: Tank Status: Owner Tank Id:	56667 1 44-004507 11-12-92 06-05-93 02-29-88 A 2 10-000-056667-000001 11-12-92 10000 M.V. FUEL P REG UNLEADED 7 Active 56667 1 44-004507 11-12-92 06-05-93 02-29-88 A 3
Status: Comp Number: Number: Board Of Equalization: Referral Date: Action Date: Created Date: Tank Status: Owner Tank Id: Swrcb Tank Id: Actv Date: Capacity: Tank Use: Stg: Content: Number Of Tanks: Status: Comp Number: Number: Board Of Equalization: Referral Date: Action Date: Created Date: Tank Status:	56667 1 44-004507 11-12-92 06-05-93 02-29-88 A 2 10-000-056667-000001 11-12-92 10000 M.V. FUEL P REG UNLEADED 7 Active 56667 1 44-004507 11-12-92 06-05-93 02-29-88 A

Database(s)

EDR ID Number EPA ID Number

SELMORE ACCESSORIES DBA HALWOOD AUTOMOTIVE (Continued)

Capacity:	10000
Tank Use:	EMPTY
Stg:	P
Content:	REGULAR UNLE
Number Of Tanks:	Not reported
Status:	Active
Comp Number:	56667
Number:	1
Board Of Equalization:	44-004507
Referral Date:	11-12-92
Action Date:	06-05-93
Created Date:	02-29-88
Tank Status:	A
Owner Tank Id:	4
Swrcb Tank Id:	10-000-056667-000003
Actv Date:	11-12-92
Capacity:	10000
Tank Use:	EMPTY
Stg:	P
Content:	REGULAR UNLE
Number Of Tanks:	Not reported
Status:	Active
Comp Number:	56667
Number:	1
Board Of Equalization:	44-004507
Referral Date:	11-12-92
Action Date:	06-05-93
Created Date:	02-29-88
Tank Status:	A
Owner Tank Id:	5
Swrcb Tank Id:	10-000-056667-000004
Actv Date:	11-12-92
Capacity:	6000
Tank Use:	M.V. FUEL
Stg:	P
Content:	DIESEL
Number Of Tanks:	Not reported
Status: Comp Number: Number: Board Of Equalization: Referral Date: Action Date: Created Date: Tank Status: Owner Tank Id: Swrcb Tank Id: Swrcb Tank Id: Actv Date: Capacity: Tank Use: Stg: Content: Number Of Tanks:	Active 56667 1 44-004507 11-12-92 06-05-93 02-29-88 A 6 10-000-056667-000005 11-12-92 6000 M.V. FUEL P DIESEL Not reported

Database(s)

EDR ID Number EPA ID Number

S101622183

LMORE ACCESSORIES DBA HALWOOD AUTOMOTIVE (Contin		
Status:	Active	
Comp Number:	56667	
Number:	1	
Board Of Equalization:	44-004507	
Referral Date:	11-12-92	
Action Date:	06-05-93	
Created Date:	02-29-88	
Tank Status:	A	
Owner Tank Id:	7	
Swrcb Tank Id:	10-000-056667-000006	
Actv Date:	11-12-92	
Capacity:	500	
Tank Use:	OIL	
Stg:	W	
Content:	WASTE OIL	
Number Of Tanks:	Not reported	
Status:	Active	
Comp Number:	56667	
Number:	1	
Board Of Equalization:	44-004507	
Referral Date:	11-12-92	
Action Date:	06-05-93	
Created Date:	02-29-88	
Tank Status:	A	
Owner Tank Id:	1	
Swrcb Tank Id:	10-000-056667-000007	
Actv Date:	11-12-92	
Capacity:	10000	
Tank Use:	M.V. FUEL	
Stg:	Р	
Content:	REG UNLEADED	
Number Of Tanks:	Not reported	

SELMORE ACCESSORIES DBA HALWOOD AUTOMOTIVE (Continued)

 177
 DAY DAN A A A TOWING

 NE
 819 M ST

 1/8-1/4
 FRESNO, CA

1/8-1/4 0.250 mi. 1319 ft.

Relative:	EDR Historical Auto Stations:		
Higher	Name:	DAY DAN A A A TOWING	
-	Year:	1975	
Actual: 293 ft.	Type:	AUTOMOBILE REPAIRING	
	Name:	DAY DAN TOWING	
	Year:	1980	
	Type:	AUTOMOBILE REPAIRING	

EDR US Hist Auto Stat 1009075163 N/A

Database(s)

AI178	ACE TRANS-STATE TIRES		LUST	S105773307
SSE 1/4-1/2	565 BROADWAY FRESNO, CA 93721		CUPA Listings	N/A
0.252 mi. 1330 ft.	Site 1 of 3 in cluster Al			
Relative:	LUST:			
Higher	Region:	STATE		
5	Global Id:	T0601900030		
Actual:	Latitude:	36.728813		
292 ft.	Longitude:	-119.7863929		
	Case Type:	LUST Cleanup Site		
	Status:	Completed - Case Closed		
	Status Date:	03/04/2004		
	Lead Agency:	CENTRAL VALLEY RWQCB (REGION 5F)		
	Case Worker:	DAM		
	Local Agency:	FRESNO COUNTY		
	RB Case Number:	5T10000031		
	LOC Case Number:	FA0169025		
	File Location:	Regional Board		
	Potential Media Affect:	Aquifer used for drinking water supply		
	Potential Contaminants of Concern:			
	Site History:	Not reported		
	Click here to access the California G	GeoTracker records for this facility:		
	Contact:	T0004000000		
	Global Id: Contact Type:	T0601900030 Local Agency Caseworker		
	Contact Type: Contact Name:	STEVEN T RHODES		
	Organization Name:	FRESNO COUNTY		
	Address:	P O BOX 11867		
	City:	FRESNO		
	Email:	srhodes@co.fresno.ca.us		
	Phone Number:	Not reported		
	Regulatory Activities:			
	Global Id:	T0601900030		
	Action Type:	ENFORCEMENT		
	Date:	06/04/2003		
	Action:	* Verbal Communication		
	Global Id:	T0601900030		
	Action Type:	ENFORCEMENT		
	Date:	07/15/2002		
	Action:	Staff Letter		
	Global Id:	T0601900030		
	Action Type:	ENFORCEMENT		
	Date:	01/01/2002		
	Action:	* No Action		
	Global Id:	T0601900030		
	Action Type:	ENFORCEMENT		
	Date:	08/13/2001		
	Action:	Staff Letter		
	Global Id:	T0601900030		
	Action Type:	ENFORCEMENT		

Database(s)

EDR ID Number EPA ID Number

ACE TRANS-STATE TIRES (Continued)

TRANS-STATE TIRES (Continued)				
Date:	01/01/2003			
Action:	* No Action			
Global Id:	T0601900030			
Action Type:	ENFORCEMENT			
Date:	03/05/2003			
Action:	* Verbal Communication			
Global Id:	T0601900030			
Action Type:	RESPONSE			
Date:	02/23/2007			
Action:	Unknown			
Global Id:	T0601900030			
Action Type:	Other			
Date:	01/01/1950			
Action:	Leak Reported			
Global Id:	T0601900030			
Action Type:	RESPONSE			
Date:	10/31/2003			
Action:	Monitoring Report - Quarterly			
Global ld:	T0601900030			
Action Type:	ENFORCEMENT			
Date:	03/13/2003			
Action:	Site Visit / Inspection / Sampling			
Global Id:	T0601900030			
Action Type:	ENFORCEMENT			
Date:	03/10/2003			
Action:	Site Visit / Inspection / Sampling			
Global ld:	T0601900030			
Action Type:	ENFORCEMENT			
Date:	01/30/2003			
Action:	Meeting			
Global Id:	T0601900030			
Action Type:	ENFORCEMENT			
Date:	09/30/2002			
Action:	Staff Letter			
Global Id:	T0601900030			
Action Type:	RESPONSE			
Date:	11/15/2002			
Action:	CAP/RAP - Feasibility Study Report			
Global Id:	T0601900030			
Action Type:	RESPONSE			
Date:	11/15/2002			
Action:	CAP/RAP - Feasibility Study Report			
Global Id:	T0601900030			
Action Type:	RESPONSE			
Date:	10/19/2001			
Action:	Monitoring Report - Quarterly			

Database(s)

EDR ID Number **EPA ID Number**

ACE TRANS-STATE TIRES (Continued)

Date:

Date:

Date:

Action:

Date: Action:

Date:

Date:

Date:

Date:

Date:

Date:

Date:

Action:

Action:

Action:

Action:

Action:

Action:

Action:

Action:

Action:

Global Id: T0601900030 RESPONSE Action Type: 10/19/2001 CAP/RAP - Feasibility Study Report Global Id: T0601900030 RESPONSE Action Type: 10/19/2001 Other Report / Document T0601900030 Global Id: RESPONSE Action Type: 04/30/2002 Monitoring Report - Quarterly T0601900030 Global Id: RESPONSE Action Type: 10/30/2002 Monitoring Report - Quarterly Global Id: T0601900030 RESPONSE Action Type: 05/30/2003 Monitoring Report - Quarterly Global Id: T0601900030 Action Type: ENFORCEMENT 05/22/2003 * Verbal Communication Global Id: T0601900030 Action Type: ENFORCEMENT 02/01/2007 Technical Correspondence / Assistance / Other Global Id: T0601900030 Action Type: ENFORCEMENT 12/22/2003 Staff Letter T0601900030 Global Id: Action Type: ENFORCEMENT 03/04/2004 Closure/No Further Action Letter Global Id: T0601900030 Action Type: ENFORCEMENT 07/03/2003 Staff Letter T0601900030 Global Id: Action Type: ENFORCEMENT 06/12/2003 * Verbal Communication Global Id: T0601900030 Action Type: Other

EDR ID Number EPA ID Number Database(s)

Date:	01/01/1950		
Action:	Leak Discovery		
CUPA FRESNO:	FREENO		
Region:	FRESNO		
Facility ID:	FA0169025		
Cross Street:	Not reported		
APM Number:	Not reported		
CERS Id:	Not reported		
SWIS Number:	Not reported		
GIS Latitude:	Not reported		
GIS Longitude:	Not reported		
Program Element:	UST REMOVAL/CLOSURE W/5 TANKS		
Region:	FRESNO		
Facility ID:	FA0169025		
Cross Street:	Not reported		
APM Number:	Not reported		
CERS Id:	Not reported		
SWIS Number:	Not reported		
GIS Latitude:	Not reported		
GIS Longitude:	Not reported		
Program Element:	FORMER CONTAMINATED SITE/NO FURTHER ACTION		
Region:	FRESNO		
Facility ID:	FA0169025		
Cross Street:	Not reported		
APM Number:	Not reported		
CERS Id:	Not reported		
SWIS Number:	Not reported		
GIS Latitude:	Not reported		
GIS Longitude:	Not reported		
Program Element:	HAZARDOUS WASTE GENERATOR (CESQG)		
Region:	FRESNO		
Facility ID:	FA0169025		
Cross Street:	Not reported		
APM Number:	Not reported		
CERS Id:	Not reported		
SWIS Number:	Not reported		
GIS Latitude:	Not reported		
GIS Longitude:	Not reported		
Program Element:	HAZ MAT DISCLOSURE-BELOW REPORTING QUANTITY		
E TRANS-STATE TIRES		LUST	S10510 N/A

AI179 SSE

1/4-1/2

0.252 mi. 1330 ft. Site 2 of 3 in cluster Al Relative: Higher LUST REG 5: Region: 5 Case Closed Status: Actual: Case Number: 5T10000031 292 ft. Drinking Water Aquifer affected Case Type: Substance: GASOLINE

Map ID Direction		MAP FINDINGS		
Distance Elevation	Site		Database(s)	EDR ID Number EPA ID Number
	ACE TRANS-STATE TIRES (Cor Staff Initials: DAM Lead Agency: Regional Program: LUST MTBE Code: 2	ntinued)		S105109515
Al180 SSE 1/4-1/2 0.252 mi. 1330 ft.	ACE S/S 565 BROADWAY FRESNO, CA 93721 Site 3 of 3 in cluster Al		HIST CORTESE	S104161613 N/A
Relative: Higher Actual: 292 ft.	CORTESE: Region: Facility County Code: Reg By: Reg Id:	CORTESE 10 LTNKA 5T10000031		
181 SSW 1/4-1/2 0.273 mi. 1443 ft.	VALLEY METAL FINISHING 733 G ST FRESNO, CA 93706		CUPA Listings ENVIROSTOR	S104869037 N/A
Relative: Higher Actual: 293 ft.	CUPA FRESNO: Region: Facility ID: Cross Street: APM Number: CERS Id: SWIS Number: GIS Latitude: GIS Longitude: Program Element: Region: Facility ID: Cross Street: APM Number: CERS Id:	FRESNO FA0271822 Not reported 467-073-03 Not reported Not reported Not reported LARGE HAZARDOUS MATERIALS HANDLER FRESNO FA0271822 Not reported 467-073-03		
	CERS Id: SWIS Number: GIS Latitude: GIS Longitude: Program Element: Region: Facility ID: Cross Street: APM Number: CERS Id: SWIS Number: GIS Latitude: GIS Longitude: Program Element:	Not reported Not reported Not reported MISCELLANEOUS SITE ASSESSMENT FRESNO FA0271822 Not reported 467-073-03 Not reported Not reported Not reported Not reported Not reported HAZARDOUS WASTE GENERATOR (CESQG)		

ENVIROSTOR: Site Type:

Historical

Database(s)

EDR ID Number EPA ID Number

VALLEY METAL FINISHING (Continued)

Site Type Detailed: * Historical Acres: Not reported NPL: NO **Regulatory Agencies:** NONE SPECIFIED Lead Agency: NONE SPECIFIED Program Manager: Not reported Referred - Not Assigned Supervisor: Division Branch: **Cleanup Sacramento** Facility ID: 10340009 Site Code: Not reported Assembly: 31 Senate: 14 Special Program: Not reported Status: Refer: Other Agency Status Date: 11/16/1994 **Restricted Use:** NO Site Mgmt. Req.: NONE SPECIFIED Funding: Not reported Latitude: 36.72853 Longitude: -119.7915 APN: NONE SPECIFIED NONE SPECIFIED Past Use: Potential COC: NONE SPECIFIED Confirmed COC: NONE SPECIFIED Potential Description: NONE SPECIFIED 110002650667 Alias Name: Alias Type: EPA (FRS #) Alias Name: CAD056183064 Alias Type: **HWTS Identification Code** Alias Name: 10340009 Envirostor ID Number Alias Type: Completed Info: PROJECT WIDE Completed Area Name: Completed Sub Area Name: Not reported Completed Document Type: * Discovery Completed Date: 01/04/1982 Comments: FACILITY IDENTIFIED FROM PHONE BOOK. Future Area Name: Not reported Not reported Future Sub Area Name: Not reported Future Document Type: Future Due Date: Not reported Schedule Area Name: Not reported Schedule Sub Area Name: Not reported Schedule Document Type: Not reported Schedule Due Date: Not reported Schedule Revised Date: Not reported

Database(s)

EDR ID Number EPA ID Number

AJ182 West 1/4-1/2	DEL MONTE FOODS PARKING LO 1626 TULARE ST FRESNO, CA 93706	т	HIST CORTESE LUST	S102444880 N/A
0.286 mi. 1508 ft.	Site 1 of 4 in cluster AJ			
Relative: Lower Actual: 289 ft.	Facility County Code: Reg By: Reg Id:	CORTESE 10 LTNKA 5T10000630		
	LUST: Region: Global Id: Latitude: Longitude: Case Type: Status: Status Date: Lead Agency: Case Worker: Local Agency: RB Case Number: LOC Case Number: File Location: Potential Media Affect: Potential Contaminants of Con- Site History:	STATE T0601900610 36.730923 -119.793097 LUST Cleanup Site Completed - Case Closed 10/21/1996 CENTRAL VALLEY RWQCB (REGION 5F) DAM FRESNO COUNTY 5T10000630 FA0266637 Not reported Soil cern: Heating Oil / Fuel Oil Not reported		
	Click here to access the Califor Contact: Global Id: Contact Type: Contact Name: Organization Name: Address: City: Email: Phone Number:	rnia GeoTracker records for this facility: T0601900610 Local Agency Caseworker STEVEN T RHODES FRESNO COUNTY P O BOX 11867 FRESNO srhodes@co.fresno.ca.us Not reported		
	Regulatory Activities: Global Id: Action Type: Date: Action: Global Id: Action Type: Date: Action:	T0601900610 Other 01/01/1950 Leak Reported T0601900610 Other 01/01/1950 Leak Discovery		
	LUST REG 5: Region: 5 Status: Case Closed Case Number: 5T10000630			

Map ID	
Direction	
Distance	
Elevation	Site

Database(s)

EDR ID Number EPA ID Number

DEL MONTE FOODS PARKING LOT (Continued)

AJ183 West 1/4-1/2 0.287 mi.	DEL MONTE 1625 TULARE ST FRESNO, CA 93706		LUST CUPA Listings EMI	S103634292 N/A
1518 ft.	Site 2 of 4 in cluster AJ			
Relative: Lower Actual: 289 ft.	LUST: Region: Global Id: Latitude: Longitude: Case Type: Status: Status Date: Lead Agency: Case Worker: Local Agency: RB Case Number:	STATE T0601900175 36.7317729 -119.794042 LUST Cleanup Site Completed - Case Closed 10/21/1996 CENTRAL VALLEY RWQCB (REGION 5F) DAM FRESNO COUNTY 5T10000177		
	LOC Case Number: File Location: Potential Media Affect: Potential Contaminants of Concern:	FA0266637 Not reported Aquifer used for drinking water supply Heating Oil / Fuel Oil		
	Site History:	Not reported		
	Click here to access the California G Contact: Global Id: Contact Type: Contact Name: Organization Name: Address: City: Email: Phone Number:	GeoTracker records for this facility: T0601900175 Local Agency Caseworker STEVEN T RHODES FRESNO COUNTY P O BOX 11867 FRESNO srhodes@co.fresno.ca.us Not reported		
	Regulatory Activities: Global ld: Action Type: Date: Action: Global ld: Action Type: Date: Action: Global ld: Action Type: Date: Date: Action Type: Date: Action:	T0601900175 ENFORCEMENT 07/13/1989 * Historical Enforcement T0601900175 ENFORCEMENT 07/13/1989 * No Action T0601900175 Other 01/01/1950 Leak Reported		

Database(s)

EDR ID Number EPA ID Number

EL MONTE (Continued) Global Id:	T0601900175
Action Type:	
	Other
Date: Action:	01/01/1950 Leak Discovery
ACIION.	Leak Discovery
Global Id:	T0601900175
Action Type:	Other
Date:	01/01/1950
Action:	Leak Stopped
CUPA FRESNO:	
Region:	FRESNO
Facility ID:	FA0266637
Cross Street:	Not reported
APM Number:	Not reported
CERS Id:	Not reported
SWIS Number:	Not reported
GIS Latitude:	Not reported
GIS Longitude:	Not reported
Program Element:	UST REMOVAL/CLOSURE W/2 TANKS
Region:	FRESNO
Facility ID:	FA0266637
Cross Street:	Not reported
APM Number:	Not reported
CERS Id:	Not reported
SWIS Number:	Not reported
GIS Latitude:	Not reported
GIS Longitude:	Not reported
Program Element:	FORMER CONTAMINATED SITE/NO FURTHER ACTION
Region:	FRESNO
Facility ID:	FA0270445
Cross Street:	Not reported
APM Number:	Not reported
CERS Id:	Not reported
SWIS Number:	Not reported
GIS Latitude:	Not reported
GIS Longitude:	Not reported
Program Element:	HAZ MAT DISCLOSURE/CLOSED SITE
Region:	FRESNO
Facility ID:	FA0270445
Cross Street:	Not reported
APM Number:	Not reported
CERS Id:	Not reported
SWIS Number:	Not reported
GIS Latitude:	Not reported
GIS Longitude:	Not reported
Program Element:	EXTREMELY HAZARDOUS SUBSTANCE HANDLER (EPCRA)
EMI:	
Year:	1995
County Code:	10
Air Basin	S IV

Air Basin:

EDR ID Number Database(s) EPA ID Number

DEL MONTE (Continued)	
Facility ID:	416
Air District Name:	SJU
SIC Code:	723
Air District Name:	SAN JOAQUIN VALLEY UNIFIED APCD
Community Health Air Pollution Info System:	Not reported
Consolidated Emission Reporting Rule:	Not reported
Total Organic Hydrocarbon Gases Tons/Yr:	0
Reactive Organic Gases Tons/Yr:	0
Carbon Monoxide Emissions Tons/Yr:	0
NOX - Oxides of Nitrogen Tons/Yr:	2
SOX - Oxides of Sulphur Tons/Yr:	0
Particulate Matter Tons/Yr:	0
Part. Matter 10 Micrometers & Smllr Tons/Yr:	0
Year:	1996
County Code:	10
Air Basin:	SJV
Facility ID:	416
Air District Name:	SJU
SIC Code:	
Air District Name:	SAN JOAQUIN VALLEY UNIFIED APCD
Community Health Air Pollution Info System: Consolidated Emission Reporting Rule:	Not reported
Total Organic Hydrocarbon Gases Tons/Yr:	Not reported 0
Reactive Organic Gases Tons/Yr:	0
Carbon Monoxide Emissions Tons/Yr:	0
NOX - Oxides of Nitrogen Tons/Yr:	2
SOX - Oxides of Sulphur Tons/Yr:	0
Particulate Matter Tons/Yr:	0
Part. Matter 10 Micrometers & Smllr Tons/Yr:	0
Year:	1997
County Code:	10
Air Basin:	SJV
Facility ID:	416
Air District Name:	SJU
SIC Code: Air District Name:	723 SAN JOAQUIN VALLEY UNIFIED APCD
Community Health Air Pollution Info System: Consolidated Emission Reporting Rule:	Not reported Not reported
Total Organic Hydrocarbon Gases Tons/Yr:	0
Reactive Organic Gases Tons/Yr:	0
Carbon Monoxide Emissions Tons/Yr:	0
NOX - Oxides of Nitrogen Tons/Yr:	2
SOX - Oxides of Sulphur Tons/Yr:	0
Particulate Matter Tons/Yr:	0
Part. Matter 10 Micrometers & Smllr Tons/Yr:	0
Year:	1998
County Code:	10
Air Basin:	SJV
Facility ID:	416
Air District Name:	SJU
SIC Code:	2034
Air District Name:	SAN JOAQUIN VALLEY UNIFIED APCD
Community Health Air Pollution Info System:	Not reported
Consolidated Emission Reporting Rule:	Not reported

Map ID Direction Distance Elevation Site

Database(s)

EDR ID Number EPA ID Number

DEL MONTE (Continued)	S103634292
Total Organic Hydrocarbon Gases Tons/Yr: Reactive Organic Gases Tons/Yr: Carbon Monoxide Emissions Tons/Yr: NOX - Oxides of Nitrogen Tons/Yr: SOX - Oxides of Sulphur Tons/Yr: Particulate Matter Tons/Yr: Part. Matter 10 Micrometers & Smllr Tons/Yr:	0 0 2 0 0 0
Year: County Code: Air Basin: Facility ID: Air District Name: SIC Code: Air District Name: Community Health Air Pollution Info System: Consolidated Emission Reporting Rule: Total Organic Hydrocarbon Gases Tons/Yr: Reactive Organic Gases Tons/Yr: Reactive Organic Gases Tons/Yr: Carbon Monoxide Emissions Tons/Yr: NOX - Oxides of Nitrogen Tons/Yr: SOX - Oxides of Sulphur Tons/Yr: Particulate Matter Tons/Yr: Part. Matter 10 Micrometers & Smllr Tons/Yr:	1999 10 SJV 416 SJU 2034 SAN JOAQUIN VALLEY UNIFIED APCD Not reported Not reported 0 0 0 2 0 0
Year: County Code: Air Basin: Facility ID: Air District Name: SIC Code: Air District Name: Community Health Air Pollution Info System: Consolidated Emission Reporting Rule: Total Organic Hydrocarbon Gases Tons/Yr: Reactive Organic Gases Tons/Yr: Reactive Organic Gases Tons/Yr: Carbon Monoxide Emissions Tons/Yr: NOX - Oxides of Nitrogen Tons/Yr: SOX - Oxides of Sulphur Tons/Yr: Particulate Matter Tons/Yr: Part. Matter 10 Micrometers & Smllr Tons/Yr:	2000 10 SJV 416 SJU 2034 SAN JOAQUIN VALLEY UNIFIED APCD Not reported Not reported 0 0 0 0 0 0 0 0 0 0 0 0 0

AJ184 West 1/4-1/2 0.287 mi. 1518 ft.	DEL MONTE 1625 TULARE FRESNO, CA 93706 Site 3 of 4 in cluster AJ	
Relative: Lower Actual:	CORTESE: Region: Facility County Code:	CORTESE 10 LTNKA
289 ft.	Reg By: Reg Id:	5T10000177

HIST CORTESE 1000124547 N/A

Database(s)

EDR ID Number EPA ID Number

AJ185 West 1/4-1/2 0.287 mi. 1518 ft.	YORKSHIRE DRIED FI 1625 TULARE ST FRESNO, CA 93706 Site 4 of 4 in cluster A	LUST WDS	S105003991 N/A	
Relative: Lower Actual: 289 ft.	LUST REG 5: Region: Status: Case Number: Case Type: Substance: Staff Initials: Lead Agency: Program: MTBE Code:	5 Case Closed 5T10000177 Drinking Water Aquifer affected #6 FUEL OIL DAM Regional LUST N/A		
	CA WDS: Facility ID: Facility Type: Facility Type: Facility Status: NPDES Number: Subregion: Facility Telephone Facility Contact: Agency Name: Agency Address: Agency City,St,Zig Agency Contact: Agency City,St,Zig Agency Contact: SIC Code: SIC SIC SIC SIC SIC SIC SIC SIC SIC SIC	TIM PARKER YORKSHIRE DRIED FRUIT & NUTS 7255 N 1st St Ste 112 5: Fresno 937202972 LARRY ELLIS e: 5594954250 Private 0 Not reported Not reported pe: Not reported		

Map ID Direction Distance Elevation Site

MAP FINDINGS

Database(s)

EDR ID Number EPA ID Number

	YORKSHIRE DRIED FRUIT&NUTS INC (Continued)			
	dairy waste ponds.			
AK186 East 1/4-1/2 0.290 mi. 1529 ft.	HARON MOTOR SALES, 2222 VENTURA ST FRESNO, CA 93721 Site 1 of 2 in cluster AK	INC		ORTESE U001592379 LUST N/A IST UST
	CORTESE:			
Relative: Higher	Region:	CORTESE		
-	Facility County Code			
Actual: 292 ft.	Reg By: Reg Id:	LTNKA 5T10000335		
	Reg lu.	5110000355		
	Case Number: 5T Case Type: So Substance: GA Staff Initials: DA Lead Agency: Lo	cal IST		
	HIST UST: Region: Facility ID: Facility Type: Other Type: Total Tanks: Contact Name: Telephone: Owner Name: Owner Address: Owner City,St,Zip: Tank Num: Container Num: Year Installed: Tank Capacity: Tank Used for: Type of Fuel: Tank Construction: Leak Detection: Tank Num: Year Installed: Tank Construction: Leak Detection: Tank Qapacity: Tank Used for: Type of Fuel: Tank Capacity: Tank Used for: Type of Fuel: Tank Construction: Leak Detection:	STATE 00000057378 Other AUTO DEALER 0003 CHARLES HARON, SR. 2092375533 HARON MOTOR SALES, INC 2222 VENTURA FRESNO, CA 93721 001 1 1974 0005000 PRODUCT UNLEADED Not reported Stock Inventor 002 2 1958 00000300 WASTE WASTE OIL Not reported Stock Inventor		
	Tank Num: Container Num:	003 3		

Database(s)

EDR ID Number EPA ID Number

U001592379

HARON MOTOR SALES, INC (Continued)

Year Installed:	57
Tank Capacity:	00000550
Tank Used for:	PRODUCT
Type of Fuel:	UNLEADED
Tank Construction:	Not reported
Leak Detection:	Stock Inventor

AK187 East 1/4-1/2 0.290 mi.	HARON MOTOR SALES 2222 VENTURA AVE FRESNO, CA 93721		LUST	S106175487 N/A
1529 ft.	Site 2 of 2 in cluster AK			
1/4-1/2		Not reported		N/A
	City:	FRESNO		
	Email:	srhodes@co.fresno.ca.us		
	Phone Number:	Not reported		
	Regulatory Activities: Global Id: Action Type: Date: Action: Global Id: Action Type: Date: Action: Global Id: Action Type: Date: Action Type: Date: Action Type: Date: Action:	T0601900328 Other 01/01/1950 Leak Reported T0601900328 Other 01/01/1950 Leak Discovery T0601900328 ENFORCEMENT 11/14/2003 Closure/No Further Action Letter		

Database(s)

EDR ID Number EPA ID Number

	HARON MOTOR SALES (Continued) S106175487
	Global Id:	T0601900328
	Action Type:	Other
	Date: Action:	01/01/1950 Leak Stopped
188	ABANDONED SERVICE STATION	HIST CORTESE S104869033
SSW 1/4-1/2	655 G ST FRESNO, CA 93721	LUST N/A CUPA Listings
0.305 mi.		our A Listings
1610 ft.		
Relative:	CORTESE:	
Higher	5	ORTESE
Actual:	Facility County Code: 10 Reg By: L1	, NKA
293 ft.	5,	10000124
	LUST:	
	Region:	STATE
	Global Id:	T0601900122
	Latitude: Longitude:	36.727977763 -119.7906971
	Case Type:	LUST Cleanup Site
	Status:	Open - Site Assessment
	Status Date:	
	Lead Agency: Case Worker:	CENTRAL VALLEY RWQCB (REGION 5F) WWG
	Local Agency:	Not reported
	RB Case Number:	5T10000124
	LOC Case Number:	FA0269407
	File Location: Potential Media Affect:	Not reported Aquifer used for drinking water supply
	Potential Contaminants of Conce	
	Site History:	The case was opened following an unauthorized release from an
		underground storage tank system at the subject site. Corrective action is underway as directed by the CVRWQCB. Corrective action may
		consist of preliminary site investigation, planning and
		implementation of remedial action, verification monitoring, or a
		combination thereof. A summary of the site history is available by
		clicking on either the "Cleanup Status History", "Regulatory Activities" or the "Site Maps/Documents" tab. For a complete site
		history the case file at the CVRWQCB should be consulted.
	Click here to access the Californi	a GeoTracker records for this facility:
	Contact:	
	Global Id: Contact Type:	T0601900122 Regional Reard Caseworker
	Contact Type: Contact Name:	Regional Board Caseworker KENNETH D. JONES
	Organization Name:	CENTRAL VALLEY RWQCB (REGION 5F)
	Address:	1685 E STREET
	City: Email:	FRESNO kjones@waterboards.ca.gov
	Phone Number:	Not reported
	Regulatory Activities:	

MAP FINDINGS

Database(s)

EDR ID Number EPA ID Number

... ABANDONI

ANDONED SERVICE STATION (Continued)			
Global Id:	T0601900122		
Action Type:	ENFORCEMENT		
Date:	06/19/2006		
Action:	* Verbal Communication		
Global Id:	T0601900122		
Action Type:	ENFORCEMENT		
Date:	05/20/2005		
Action:	Staff Letter		
Global ld:	T0601900122		
Action Type:	ENFORCEMENT		
Date:	10/07/2004		
Action:	* Referral to Regional Board or Another State Agency		
Global ld:	T0601900122		
Action Type:	ENFORCEMENT		
Date:	08/28/2007		
Action:	* Verbal Communication		
Global Id:	T0601900122		
Action Type:	ENFORCEMENT		
Date:	05/04/2012		
Action:	Letter - Notice		
Global Id:	T0601900122		
Action Type:	ENFORCEMENT		
Date:	01/25/2006		
Action:	Staff Letter		
Global Id:	T0601900122		
Action Type:	ENFORCEMENT		
Date:	05/17/2006		
Action:	* Verbal Communication		
Global Id:	T0601900122		
Action Type:	ENFORCEMENT		
Date:	07/07/2010		
Action:	Staff Letter		
Global Id:	T0601900122		
Action Type:	ENFORCEMENT		
Date:	03/15/2011		
Action:	Notice of Violation		
Global ld:	T0601900122		
Action Type:	RESPONSE		
Date:	03/05/2007		
Action:	Other Report / Document		
Global Id:	T0601900122		
Action Type:	ENFORCEMENT		
Date:	03/24/2005		
Action:	* Verbal Communication		
Global Id:	T0601900122		
Action Type:	ENFORCEMENT		

Database(s)

EDR ID Number EPA ID Number

Date: 01/19/2005 * Verbal Communication Action: Global Id: T0601900122 Action Type: Other 01/01/1950 Date: Action: Leak Reported Global Id: T0601900122 Action Type: RESPONSE

ABANDONED SERVICE STATION (Continued)

Action: Global Id: Action Type: Date: Action: Global Id: Action Type: Date: Action: Global Id: Action Type: Date: Date:

Date:

Global Id: Action Type: Date: Action:

Action:

Global Id: Action Type: Date: Action: T0601900122 RESPONSE 11/24/2008 Other Report / Document T0601900122 RESPONSE 01/07/2005 Preliminary Site Assessment Workplan T0601900122 ENFORCEMENT 07/08/2009 Technical Correspondence / Assistance / Other

Soil and Water Investigation Workplan

CAP/RAP - Feasibility Study Report

T0601900122 RESPONSE 04/15/2011 Correspondence

03/10/2006

T0601900122

RESPONSE

03/10/2006

T0601900122 RESPONSE 07/22/2005 Preliminary Site Assessment Report

T0601900122 RESPONSE 01/07/2005 Other Report / Document

T0601900122 ENFORCEMENT 10/22/2008 Staff Letter

T0601900122 RESPONSE 10/30/2007 Soil and Water Investigation Report

Database(s)

EDR ID Number **EPA ID Number**

ABANDONED SERVICE STATION (Continued)

GIS Longitude:

T0601900122 Global Id: ENFORCEMENT Action Type: Date: 02/05/2007 Action: Technical Correspondence / Assistance / Other Global Id: T0601900122 ENFORCEMENT Action Type: 05/07/2007 Date: Action: Technical Correspondence / Assistance / Other T0601900122 Global Id: RESPONSE Action Type: 08/09/2010 Date: Action: Other Report / Document T0601900122 Global Id: ENFORCEMENT Action Type: 11/02/2004 Date: Action: Staff Letter T0601900122 Global Id: Action Type: Other Date: 01/01/1950 Action: Leak Discovery Global Id: T0601900122 Action Type: ENFORCEMENT Date: 01/12/2007 Action: * Verbal Communication Global Id: T0601900122 Action Type: Other Date: 01/01/1950 Action: Leak Stopped LUST REG 5: Region: 5 **Pollution Characterization** Status: 5T10000124 Case Number: Drinking Water Aquifer affected Case Type: Substance: GASOLINE Staff Initials: WWG Lead Agency: Regional Program: LUST MTBE Code: N/A CUPA FRESNO: FRESNO Region: Facility ID: FA0269407 Cross Street: MONO APM Number: 467-081-16T CERS Id: Not reported SWIS Number: Not reported GIS Latitude: Not reported

Not reported

Database(s)

EDR ID Number **EPA ID Number**

S104869033

ABANDONED SERVICE STATION (Continued)

UST REMOVAL/CLOSURE W/3 TANKS

Region: Facility ID: Cross Street: APM Number: CERS Id: SWIS Number: GIS Latitude: GIS Longitude: Program Element:

FRESNO FA0269407 MONO 467-081-16T Not reported Not reported Not reported Not reported

CONTAMINATED UST SITE/RWQCB LEAD AGENCY

AL189 South 1/4-1/2 0.332 mi. 1752 ft.	TRINI'S BEACON 603 G ST FRESNO, CA 93706 Site 1 of 2 in cluster			LUST UST	U003971430 N/A
Relative: Higher Actual: 293 ft.	LUST REG 5: Region: Status: Case Number: Case Type: Substance: Staff Initials: Lead Agency: Program: MTBE Code:	5			
	UST: Facility ID: Latitude: Longitude:	FA000373 36.727336 -119.7899	1111111		
AL190 South 1/4-1/2 0.332 mi. 1752 ft.	TRINI'S BEACON 603 G ST FRESNO, CA 93706 Site 2 of 2 in cluster			HIST CORTESE LUST CUPA Listings	S103891853 N/A
Relative: Higher	CORTESE: Region: Facility County (Codo:	CORTESE 10		
Actual: 293 ft.	Reg By: Reg Id:	Joue.	LTNKA 5T10000690		
	LUST: Region: Global Id: Latitude: Longitude: Case Type: Status: Status Date: Lead Agency:		STATE T0601900669 36.7272590645789 -119.790053665638 LUST Cleanup Site Completed - Case Closed 03/27/2012 CENTRAL VALLEY RWQCB (REGION 5F)		

TC3603526.2s Page 136

Database(s)

EDR ID Number EPA ID Number

S103891853

TRINI'S BEACON (Continued)

Case Worker: Local Agency: RB Case Number: LOC Case Number: File Location: Potential Media Affect: Potential Contaminants of Concern: Site History:	The case was opened following an unauthorized release from an underground storage tank system at the subject site. Corrective action is underway as directed by the CVRWQCB. Corrective action may consist of preliminary site investigation, planning and implementation of remedial action, verification monitoring, or a combination thereof. A summary of the site history is available by
	combination thereof. A summary of the site history is available by clicking on either the "Cleanup Status History", "Regulatory Activities" or the "Site Maps/Documents" tab. For a complete site
	clicking on either the "Cleanup Status History", "Regulatory

Click here to access the California GeoTracker records for this facility:

Contact:

Global Id: Contact Type: Contact Name: Organization Name: Address: City: Email: Phone Number: Global Id: Contact Type: Contact Name: Organization Name: Address: City: Email: Phone Number: **Regulatory Activities:** Global Id: Action Type: Date: Action: Global Id: Action Type: Date: Action: Global Id: Action Type: Date: Action: Global Id: Action Type: Date:

T0601900669 Regional Board Caseworker JOHN WHITING CENTRAL VALLEY RWQCB (REGION 5F) 1685 E STREET FRESNO jwhiting@waterboards.ca.gov Not reported T0601900669

Local Agency Caseworker STEVEN T RHODES FRESNO COUNTY P O BOX 11867 FRESNO srhodes@co.fresno.ca.us Not reported

T0601900669 ENFORCEMENT 07/29/2011 Technical Correspondence / Assistance / Other

T0601900669 ENFORCEMENT 11/23/2011 Notification - Preclosure

T0601900669 Other 01/01/1950 Leak Reported

T0601900669 RESPONSE 10/23/2008

Database(s)

EDR ID Number **EPA ID Number**

TRINI'S BEACON (Continued)

Action:

Date:

Date:

Date:

Date:

Action:

Date:

Date:

Date: Action:

Date:

Date:

Date: Action:

Date: Action:

Action:

Action:

Action:

Action:

Preliminary Site Assessment Workplan T0601900669 Global Id: Action Type: RESPONSE 05/27/2009 Other Report / Document Action: Global Id: T0601900669 Action Type: ENFORCEMENT 03/27/2012 Closure/No Further Action Letter Global Id: T0601900669 Action Type: RESPONSE 09/29/2011 Other Report / Document T0601900669 Global Id: Action Type: RESPONSE 08/18/2008 Preliminary Site Assessment Workplan Global Id: T0601900669 Action Type: RESPONSE 08/18/2008 Action: Other Report / Document Global Id: T0601900669 Action Type: ENFORCEMENT 02/22/2008 Referral to Regional Board Global Id: T0601900669 Action Type: ENFORCEMENT 04/24/2008 File review Global Id: T0601900669 ENFORCEMENT Action Type: 05/13/2008 Staff Letter Global Id: T0601900669 Action Type: ENFORCEMENT 09/08/2008 Staff Letter Action: T0601900669 Global Id: Action Type: ENFORCEMENT 01/27/2009 Staff Letter T0601900669 Global Id: Action Type: Other 01/01/1950 Leak Discovery

Database(s)

EDR ID Number EPA ID Number

TRINI'S BEACON (Continued)

RINI'S BEACON (Continued)	
Global Id:	T0601900669
Action Type:	ENFORCEMENT
Date:	06/07/2010
Action:	Staff Letter
Global Id:	T0601900669
Action Type:	ENFORCEMENT
Date:	08/10/2011
Action:	Staff Letter
Global Id:	T0601900669
Action Type:	Other
Date:	01/01/1950
Action:	Leak Stopped
CUPA FRESNO:	
Region:	FRESNO
Facility ID:	FA0003738
Cross Street:	VENTURA
APM Number:	467-081-19
CERS Id:	Not reported
SWIS Number:	Not reported
GIS Latitude:	Not reported
GIS Longitude:	Not reported
Program Element:	UST FACILITY WITH TWO TANKS
5	
Region:	FRESNO
Facility ID:	
Cross Street:	VENTURA
APM Number: CERS Id:	467-081-19 Not reported
SWIS Number:	Not reported Not reported
GIS Latitude:	Not reported
GIS Longitude:	Not reported
Program Element:	MV FUEL/OIL/PROPANE ONLY IN AGST/UST MODEL PL
Region:	FRESNO
Facility ID:	FA0003738
Cross Street:	VENTURA
APM Number:	467-081-19
CERS Id:	Not reported
SWIS Number:	Not reported
GIS Latitude:	Not reported
GIS Longitude:	
Program Element:	FORMER CONTAMINATED SITE/NO FURTHER ACTION
Region:	FRESNO
Facility ID:	FA0003738
Cross Street:	VENTURA
APM Number:	467-081-19
CERS Id:	Not reported
SWIS Number:	Not reported
GIS Latitude:	Not reported
GIS Longitude:	Not reported
Program Element:	UST REMOVAL/CLOSURE W/3 TANKS

Database(s)

EDR ID Number EPA ID Number

AM191	FELIX AUTO MECHANIC		HIST CORTESE	S101581334
SW	804 F ST		LUST	N/A
1/4-1/2	FRESNO, CA 93706		CA FID UST	
0.333 mi. 1760 ft.	Site 1 of 2 in cluster AM		CUPA Listings	
Relative:	CORTESE:			
Higher		CORTESE		
ingiloi	5	10		
Actual:		LTNKA		
292 ft.		5T10000248		
	LUST:			
	Region:	STATE		
	Global Id:	T0601900246		
	Latitude:	36.728898		
	Longitude:	-119.792691		
	Case Type:	LUST Cleanup Site		
	Status:	Completed - Case Closed		
	Status Date:	03/22/2001		
	Lead Agency:	FRESNO COUNTY		
	Case Worker:	STR		
	Local Agency:	FRESNO COUNTY		
	RB Case Number:	5T10000248		
	LOC Case Number: File Location:	FA0269415		
	Potential Media Affect:	Not reported Soil		
		cern: Waste Oil / Motor / Hydraulic / Lubricating		
	Site History:	Not reported		
	one history.	Notroponou		
	Click here to access the Califor	nia GeoTracker records for this facility:		
	Contact:			
	Global Id:	T0601900246		
	Contact Type:	Local Agency Caseworker		
	Contact Name:	STEVEN T RHODES		
	Organization Name:	FRESNO COUNTY		
	Address:	P O BOX 11867		
	City:	FRESNO		
	Email:	srhodes@co.fresno.ca.us		
	Phone Number:	Not reported		
	Regulatory Activities:			
	Global Id:	T0601900246		
	Action Type:	Other		
	Date:	01/01/1950		
	Action:	Leak Reported		
	Global Id:	T0601900246		
	Action Type:	Other		
	Date:	01/01/1950		
	Action:	Leak Discovery		
	Global Id:	T0601900246		
	Action Type:	Other		
	Date:	01/01/1950		
	Action:	Leak Stopped		

Database(s)

EDR ID Number EPA ID Number

S101581334

FELIX AUTO MECHANIC (Continued)

CA FID UST: Facility ID: Regulated By: Regulated ID: Cortese Code: SIC Code: Facility Phone: Mail To: Mailing Address: Mailing Address 2: Mailing Address 2: Mailing City,St,Zip: Contact: Contact Phone: DUNs Number: NPDES Number: EPA ID: Comments: Status:	10000216 UTNKA 00040492 Not reported 2092333271 Not reported 3474 W JENSEN Not reported FRESNO 93706 Not reported Not reported
CUPA FRESNO:	FRESNO
Region:	FRESNO FA0269415
Facility ID: Cross Street:	
APM Number:	Not reported Not reported
CERS Id:	Not reported
SWIS Number:	Not reported
GIS Latitude:	Not reported
GIS Longitude:	Not reported
Program Element:	UST REMOVAL/CLOSURE W/4 TANKS
Region:	FRESNO
Facility ID:	FA0269415
Cross Street:	Not reported
APM Number:	Not reported
CERS Id:	Not reported
SWIS Number:	Not reported
GIS Latitude:	Not reported
GIS Longitude:	Not reported
Program Element:	FORMER CONTAMINATED SITE/NO FURTHER ACTION

AM192 SW 1/4-1/2 0.333 mi. 1760 ft.	FELIX AUTO MECHANIC 804 F ST FRESNO, CA 93706 Site 2 of 2 in cluster AM		
Relative: Higher	LUST REG 5: Region: Status:	5 Case Closed	
Actual: 292 ft.	Case Number: Case Type: Substance: Staff Initials: Lead Agency: Program: MTBE Code:	5T10000248 Soil only WASTE OIL DAM Local LUST N/A	

LUST S106175227 SWEEPS UST N/A

Database(s)

EDR ID Number EPA ID Number

FELIX AUTO MECHANIC (Continued)

SWEEPS UST: Status: Comp Number: Number: Board Of Equalization: Referral Date: Action Date: Created Date: Tank Status: Owner Tank Id: Swrcb Tank Id: Actv Date: Capacity: Tank Use: Stg: Content: Number Of Tanks:	Not reported 40492 Not reported 44-004162 Not reported Not reported Not reported Not reported 10-000-040492-000001 Not reported 4000 M.V. FUEL PRODUCT LEADED 3
Status: Comp Number: Number: Board Of Equalization: Referral Date: Action Date: Created Date: Tank Status: Owner Tank Id: Swrcb Tank Id: Swrcb Tank Id: Actv Date: Capacity: Tank Use: Stg: Content: Number Of Tanks:	Not reported 40492 Not reported 44-004162 Not reported Not reported Not reported Not reported 10-000-040492-000002 Not reported 4000 M.V. FUEL PRODUCT REG UNLEADED Not reported
Status: Comp Number: Number: Board Of Equalization: Referral Date: Action Date: Created Date: Tank Status: Owner Tank Id: Swrcb Tank Id: Actv Date: Capacity: Tank Use: Stg: Content: Number Of Tanks:	Not reported 40492 Not reported 44-004162 Not reported Not reported Not reported Not reported 10-000-040492-000004 Not reported 500 OIL WASTE WASTE OIL Not reported
Status: Comp Number: Number: Board Of Equalization: Referral Date:	Active 40492 2 44-004162 10-24-90

Database(s)

EDR ID Number EPA ID Number

S106175227

Action Date: Created Date: Tank Status: Owner Tank Id: Swrcb Tank Id:	10-24-90 02-29-88 A Not reported 10-000-040492-000003
Actv Date:	10-24-90
Capacity:	4000
Tank Use:	M.V. FUEL
Stg:	Р
Content:	DIESEL
Number Of Tanks:	1

HIST CORTESE	S104869180
LUST	N/A
CUPA Listings	

193 SSE 1/4-1/2 0.349 mi. 1844 ft.	S & J MINI MART 476 H ST FRESNO, CA 93721		HIST CORT L CUPA List
Relative: Higher	- 3 -	CORTESE 0	
Actual: 293 ft.	Reg By: L	TNKA T10000489	
	LUST: Region: Global Id: Latitude: Longitude: Case Type: Status: Status Date: Lead Agency: Case Worker: Local Agency: RB Case Number: LOC Case Number: File Location: Potential Media Affect: Potential Contaminants of Conce Site History: Click here to access the Californ Contact: Global Id: Contact Type: Contact Name: Organization Name: Address: City: Email: Phone Number:	STATE T0601900473 36.7272828 -119.7864724 LUST Cleanup Site Completed - Case Closed 01/01/1999 CENTRAL VALLEY RWQCB (REGION 5F) DAM FRESNO COUNTY 5T10000489 FA0269426 Not reported Aquifer used for drinking water supply ern: Gasoline Not reported this GeoTracker records for this facility: T0601900473 Local Agency Caseworker STEVEN T RHODES FRESNO COUNTY P O BOX 11867 FRESNO srhodes@co.fresno.ca.us Not reported	
	Regulatory Activities:		
	Global Id: Action Type:	T0601900473 Other	

Database(s)

EDR ID Number EPA ID Number

S & J MINI MART (Continued)

Date:	01/01/1950
Action:	Leak Reported
Global Id:	T0601900473

Action Type:OtherDate:01/01/1950Action:Leak Discovery

LUST REG 5:

Region: Status: Case Number: Case Type: Substance: Staff Initials: Lead Agency: Program: MTBE Code:	5 Case Closed 5T10000489 Drinking Water Aquifer affected GASOLINE DAM Regional LUST 1	
CUPA FRESNO: Region: Facility ID: Cross Street: APM Number: CERS Id: SWIS Number: GIS Latitude: GIS Longitude: Program Elemen	FRESNO FA0269426 Not reported Not reported Not reported Not reported Not reported UST REMOVAL/CLOSURE W/4 TANKS	
Region: Facility ID: Cross Street: APM Number: CERS Id: SWIS Number: GIS Latitude: GIS Longitude: Program Elemen	FRESNO FA0269426 Not reported Not reported Not reported Not reported Not reported Not reported FORMER CONTAMINATED SITE/NO FU	IRTHER ACTION
Region: Facility ID: Cross Street: APM Number: CERS Id: SWIS Number: GIS Latitude: GIS Longitude: Program Elemen	FRESNO FA0269426 Not reported Not reported Not reported Not reported Not reported Not reported HAZ MAT DISCLOSURE/CLOSED SITE	

Database(s)

EDR ID Number EPA ID Number

AN194	FRESNO CITY POLIC 2323 MARIPOSA	E DEPT.		HIST CORTESE	S102430469
North 1/4-1/2	FRESNO, CA 93721			LUST CUPA Listings	N/A
0.364 mi. 1922 ft.	Site 1 of 2 in cluster	AN			
Deletive	CORTESE:				
Relative: Higher	Region:		CORTESE		
	Facility County C	ode:	10		
Actual:	Reg By:		LTNKA		
294 ft.	Reg Id:		5T10000595		
	LUST REG 5:				
	Region:	5			
	Status:		site assessment underway		
	Case Number:	5T1000059	5		
	Case Type: Substance:	Soil only DIESEL			
	Staff Initials:	WWG			
	Lead Agency:	Regional			
	Program:	LUŠT			
	MTBE Code:	N/A			
	CUPA FRESNO:				
	Region:		FRESNO		
	Facility ID:		FA0267545		
	Cross Street:		M ST		
	APM Number:		466-121-01T		
	CERS Id:		Not reported		
	SWIS Number: GIS Latitude:		Not reported		
	GIS Longitude:		Not reported Not reported		
	Program Elemen	t:	UST FACILITY WITH ONE TANK		
	Region:		FRESNO		
	Facility ID:		FA0267545		
	Cross Street:		M ST		
	APM Number:		466-121-01T		
	CERS Id:		Not reported		
	SWIS Number: GIS Latitude:		Not reported		
	GIS Longitude:		Not reported Not reported		
	Program Elemen	t:	MV FUEL/OIL/PROPANE ONLY IN AGST/UST MODE	L PL	
	Region:		FRESNO		
	Facility ID:		FA0267545		
	Cross Street:		M ST		
	APM Number: CERS Id:		466-121-01T Not reported		
	SWIS Number:		Not reported		
	GIS Latitude:		Not reported		
	GIS Longitude:		Not reported		
	Program Elemen	t:	FORMER CONTAMINATED SITE/NO FURTHER ACT	ION	
	Region:		FRESNO		
	Facility ID:		FA0267545		
	Cross Street:		M ST		
	APM Number:		466-121-01T		

	FRESNO CITY POLICE DEPT. (Con	itinued)
		lot reported
	Program Element: L	JST REMOVAL/CLOSURE W/1 TANK
)5 n /2	FRESNO CITY POLICE DEPT 2323 MARIPOSA MALL FRESNO, CA 93721	
mi. ft.	Site 2 of 2 in cluster AN	
ive:	LUST:	
er	Region:	STATE
	Global Id:	T0601900576
al:	Latitude:	36.7371769
t.	Longitude:	-119.7878583
	Case Type:	LUST Cleanup Site
	Status:	Completed - Case Closed
	Status Date:	10/01/2009
	Lead Agency:	CENTRAL VALLEY RWQCB (REGION 5F)
	Case Worker:	WWG
	Local Agency:	FRESNO COUNTY
	RB Case Number:	5T10000595
	LOC Case Number:	FA0267545
	File Location:	Not reported
	Potential Media Affect:	Soil
	Potential Contaminants of Conc	
	Site History:	Not reported
	Click here to access the Californ	ia GeoTracker records for this facility:
	Contact:	
	Global Id:	T0601900576
	Contact Type:	Regional Board Caseworker
	Contact Name:	WARREN GROSS
	Organization Name:	CENTRAL VALLEY RWQCB (REGION 5F)
	Address:	1685 E STREET
	City:	FRESNO
	Email:	wgross@waterboards.ca.gov
	Phone Number:	Not reported
	Global Id:	T0601900576
	Contact Type:	Local Agency Caseworker
	Contact Name:	STEVEN T RHODES
	Organization Name:	FRESNO COUNTY
	Address:	P O BOX 11867
	City:	FRESNO
	Email:	srhodes@co.fresno.ca.us
	Phone Number:	Not reported
	Regulatory Activities:	
	Global Id:	T0601900576
	Action Type:	RESPONSE
	Date:	05/15/2008
	Action:	Other Report / Document
	Global Id:	T0601900576

Map ID Direction

Distance

Elevation

Site

Database(s)

EDR ID Number EPA ID Number

S102430469

LUST U003788200 UST N/A

Database(s)

EDR ID Number EPA ID Number

FRESNO CITY POLICE DEPT (Continued)

Action Type:

Global Id:

Action:

Date:

Action:

Date:

Date:

Date:

Date: Action:

Action:

Global Id:

Global Id:

Action:

Action:

Action:

Date:

Date:

Action:

Global Id: Action Type:

Global Id:

Action Type:

Global Id:

Action Type: Date:

Global Id:

Action Type: Date:

Action Type: Date:

Action Type:

Action:

Global Id: Action Type:

Action:

Global Id:

Action Type:

Global Id: Action Type:

Global Id:

Action Type:

Action Type: Date:

Date: Action:

ENFORCEMENT 08/09/2007 Meeting T0601900576 ENFORCEMENT 11/17/2006 Technical Correspondence / Assistance / Other T0601900576 ENFORCEMENT 06/08/2006 * Verbal Communication T0601900576 ENFORCEMENT 03/15/2006 * Historical Enforcement T0601900576 ENFORCEMENT 11/07/2006 * Verbal Communication T0601900576 ENFORCEMENT 03/04/2008 Technical Correspondence / Assistance / Other T0601900576 Other 01/01/1950 Leak Reported T0601900576 ENFORCEMENT 05/06/2008 * Verbal Communication T0601900576 RESPONSE 09/22/2006 Other Report / Document T0601900576 RESPONSE 02/20/2007 Preliminary Site Assessment Report T0601900576 RESPONSE 05/13/2005 Other Report / Document T0601900576 ENFORCEMENT

05/31/2007

U003788200

Database(s)

EDR ID Number EPA ID Number

FRESNO CITY POLICE DEPT (Continued)

SNO CITY POLICE DEPT (Continued)			
Action:	Site Visit / Inspection / Sampling		
Global Id:	T0601900576		
Action Type:	ENFORCEMENT		
Date:	09/08/2006		
Action:	Warning Letter		
Global Id:	T0601900576		
Action Type:	ENFORCEMENT		
Date:	06/25/2009		
Action:	File review		
Global Id:	T0601900576		
Action Type:	ENFORCEMENT		
Date:	07/08/2008		
Action:	Staff Letter		
Global Id:	T0601900576		
Action Type:	ENFORCEMENT		
Date:	03/11/2005		
Action:	Staff Letter		
Global Id:	T0601900576		
Action Type:	ENFORCEMENT		
Date:	07/31/2007		
Action:	Technical Correspondence / Assistance / Other		
Clabal Idi	T0004000570		
Global Id:	T0601900576		
Action Type:	ENFORCEMENT		
Date:	07/27/2009		
Action:	Notification - Preclosure		
Global Id:	T0601900576		
Action Type:	ENFORCEMENT		
Date:	09/18/2006		
Action:	Meeting		
Global Id:	T0601900576		
Action Type:	RESPONSE		
Date:	10/24/2007		
Action:	Other Report / Document		
Global Id:	T0601900576		
Action Type:	RESPONSE		
Date:	10/24/2007		
Action:	Electronic Reporting Submittal Due		
Global Id:	T0601900576		
Action Type:	RESPONSE		
Date:	07/25/2008		
Action:	Other Report / Document		
Global Id:	T0601900576		
Action Type:	RESPONSE		
Date:	08/31/2009		
Action:	Correspondence		

Database(s)

EDR ID Number EPA ID Number

FRESNO CITY POLICE DEPT (Continued)

U003788200

		uouj
Global Id:		T0601900576
Action Type:		ENFORCEMENT
Date:		01/24/2006
Action:		Site Visit / Inspection / Sampling
Action.		Site visit / inspection / Bamping
Global Id:		T0601900576
Action Type:		Other
Date:		01/01/1950
Action:		
Action.		Leak Discovery
Global Id:		T0601900576
Action Type:		ENFORCEMENT
Date:		10/01/2009
Action:		Closure/No Further Action Letter
Action.		Closure/No Further Action Letter
Global Id:		T0601900576
Action Type:		RESPONSE
Date:		05/13/2005
Action:		Preliminary Site Assessment Workplan
Action.		Freiminary Site Assessment Workplan
Global Id:		T0601900576
Action Type:		ENFORCEMENT
Date:		02/10/2005
Action:		* Referral to Regional Board or Another State Agency
Action.		Referrar to Regional Doard of Another State Agency
Global Id:		T0601900576
Action Type:		ENFORCEMENT
Date:		11/26/2007
Action:		* Verbal Communication
		Volbal Communication
Global Id:		T0601900576
Action Type:		ENFORCEMENT
Date:		12/16/2005
Action:		* Verbal Communication
UST:		
Facility ID:	FA0267545	
i dointy i.e.	1,10201040	

36.732375

51:	
Facility ID:	FA
Latitude:	36

Latitude:

Latitude:	36.73727
Longitude:	-119.78787

AO196 West 1/4-1/2 0.365 mi. 1926 ft.	JENSEN AND PILEGARD 1111 G ST FRESNO, CA 93706 Site 1 of 3 in cluster AO	
Relative: Lower Actual: 288 ft.	CORTESE: Region: Facility County Code: Reg By: Reg Id:	CORTESE 10 LTNKA 5T10000069
	LUST: Region: Global Id:	STATE T0601900068

HIST CORTESE 1002847851 LUST N/A CUPA Listings SWEEPS UST

Database(s)

EDR ID Number EPA ID Number

1002847851

JENSEN AND PILEGARD (Continued)

Longitude:	-119.7952432
Case Type:	LUST Cleanup Site
Status:	Completed - Case Closed
Status Date:	05/18/2005
Lead Agency:	FRESNO COUNTY
Case Worker:	STR
Local Agency:	FRESNO COUNTY
RB Case Number:	5T10000069
LOC Case Number:	FA0169671
File Location:	Not reported
Potential Media Affect:	Soil
Potential Contaminants of Concern:	Diesel
Site History:	Not reported

Click here to access the California GeoTracker records for this facility:

Contact:

Global Id: Contact Type: Contact Name: Organization Name: Address: City: Email: Phone Number: Regulatory Activities: Global Id: Action Type: Date: Action: Global Id: Action Type: Date: Action:

Global Id: Action Type: Date: Action:

Global Id: Action Type: Date: Action:

LUST REG 5:

Region:	5
Status:	Case Closed
Case Number:	5T10000069
Case Type:	Soil only
Substance:	DIESEL
Staff Initials:	DAM
Lead Agency:	Local
Program:	LUST

T0601900068 Local Agency Caseworker STEVEN T RHODES FRESNO COUNTY P O BOX 11867 FRESNO srhodes@co.fresno.ca.us Not reported

T0601900068 Other 01/01/1950 Leak Reported T0601900068 Other 01/01/1950

Leak Discovery T0601900068 ENFORCEMENT

ENFORCEMENT 05/18/2005 Closure/No Further Action Letter

T0601900068 Other 01/01/1950 Leak Stopped MAP FINDINGS

Database(s)

EDR ID Number EPA ID Number

	JENSEN AND PILEGARD		1002847851
	WITE Code. N//	1	
	CUPA FRESNO:		
	Region:	FRESNO	
	Facility ID:	FA0169671	
	Cross Street:	Not reported	
	APM Number:	467-062-06	
	CERS Id:	Not reported	
	SWIS Number:	Not reported	
	GIS Latitude:	Not reported	
	GIS Longitude:	Not reported	
	Program Element:	UST REMOVAL/CLOSURE W/2 TANKS	
	Region:	FRESNO	
	Facility ID:	FA0169671	
	Cross Street:	Not reported	
	APM Number:	467-062-06	
	CERS Id:	Not reported	
	SWIS Number:	Not reported	
	GIS Latitude:	Not reported	
	GIS Longitude:	Not reported	
	Program Element:	FORMER CONTAMINATED SITE/NO FURTHER ACTION	
	SWEEPS UST:		
	Status:	Not reported	
	Comp Number:	51569	
	Number:	Not reported	
	Board Of Equalization	n: 44-004407	
	Referral Date:	Not reported	
	Action Date:	Not reported	
	Created Date:	Not reported	
	Tank Status:	Not reported	
	Owner Tank Id:	Not reported	
	Swrcb Tank Id:	10-000-051569-000001	
	Actv Date:	Not reported	
	Capacity:	8000	
	Tank Use:	M.V. FUEL	
	Stg:	PRODUCT	
	Content:	DIESEL	
	Number Of Tanks:	1	
197 West		GAS PLANT SQ-FK-FRS-2 ENVIROSTOR AND TULARE STREETS ENVIROSTOR	S101480251 N/A
1/4-1/2	FRESNO, CA 93706		
0.375 mi.	TREERIE, EX 35700		
1979 ft.			
197911.			
Relative:	ENVIROSTOR:		
Lower	Site Type:	Evaluation	
	Site Type Detailed:	Evaluation	
Actual:	Acres:	0	
288 ft.	NPL:	NO	
	Regulatory Agencies		
	Lead Agency:	NONE SPECIFIED	
	Program Manager:	Not reported	
	Supervisor:	Kevin Shaddy	
	Division Branch:	San Joaquin & Legacy Landfills	

Database(s)

EDR ID Number EPA ID Number

PG&E MANUFACTURED GAS PLANT SQ-FK-FRS-2 (Continued)

Facility ID: 10490095 100303 Site Code: Assembly: 31 Senate: 14 Special Program: Not reported Inactive - Needs Evaluation Status: 03/18/1992 Status Date: Restricted Use: NO Site Mgmt. Req.: NONE SPECIFIED Funding: Not reported Latitude: 36.73194 Longitude: -119.7941 NONE SPECIFIED APN: Past Use: MANUFACTURED GAS PLANT Potential COC: 30019 Confirmed COC: NONE SPECIFIED Potential Description: SOIL PACIFIC GAS & ELECTRIC MFG GAS PLANT Alias Name: Alias Type: Alternate Name CAD981415912 Alias Name: Alias Type: **EPA Identification Number** Alias Name: 100303 Alias Type: Project Code (Site Code) Alias Name: 10490095 Envirostor ID Number Alias Type: Alias Name: 60001247 Alias Type: Envirostor ID Number Completed Info: Completed Area Name: PROJECT WIDE Completed Sub Area Name: Not reported Completed Document Type: * Discovery Completed Date: 06/22/1998 Comments: Not reported PROJECT WIDE Completed Area Name: Completed Sub Area Name: Not reported Completed Document Type: * Discovery Completed Date: 06/06/2001 Comments: Not reported Completed Area Name: PROJECT WIDE Completed Sub Area Name: Not reported Completed Document Type: * Discovery Completed Date: 02/01/1987 Comments: SAMPLE SHOWS LEAD; 1100 PPM. Completed Area Name: PROJECT WIDE Completed Sub Area Name: Not reported Completed Document Type: Site Screening Completed Date: 02/02/1987 Comments: NO CLEANUP DOCUMENTED. PROJECT WIDE Completed Area Name: Completed Sub Area Name: Not reported Site Screening Completed Document Type: Completed Date: 05/15/2007 DTSC completed a reassessment for USEPA under the PA/SI grant. Comments:

Map ID	
Direction	
Distance	
Elevation	Site

Database(s)

EDR ID Number EPA ID Number

PG&E MANUFACTURED GAS PLANT SQ-FK-FRS-2 (Continued)

Completed Area Name:	PROJECT WIDE
Completed Sub Area Name:	Not reported
Completed Document Type:	Preliminary Assessment Report
Completed Date:	05/05/1987
Comments:	Not reported
Completed Area Name:	PROJECT WIDE
Completed Sub Area Name:	Not reported
Completed Document Type:	Site Screening
Completed Date:	03/18/1992
Comments:	Not reported
Future Area Name:	Not reported
Future Sub Area Name:	Not reported
Future Document Type:	Not reported
Future Due Date:	Not reported
Schedule Area Name:	Not reported
Schedule Sub Area Name:	Not reported
Schedule Document Type:	Not reported
Schedule Due Date:	Not reported
Schedule Revised Date:	Not reported

S101480251

HIST Cal-Sites S101480254

AO198 West 1/4-1/2 0.377 mi	PG&E G STREET SUBSTATI 1131 G STREET FRESNO, CA 93706	ON	HIST Cal-Sites	S10148 N/A
1990 ft.	Site 2 of 3 in cluster AO			
Relative Lower Actual: 288 ft.	Facility ID: Region: Region Name: Branch: Branch Name: File Name: State Senate District: Status: Status Name: Lead Agency: Lead Agency: Facility Type: Type Name: NPL: SIC Code: SIC Name: Access: Cortese: Hazardous Ranking Sco Date Site Hazard Ranke Groundwater Contamina Staff Member Responsib Supervisor Responsible Region Water Control Bo	d: Not reported tion: Not reported le for Site: Not reported for Site: Not reported	:	

Database(s)

EDR ID Number EPA ID Number

PG&E G STREET SUBSTATION (Continued)

State Assembly District Code: 31 State Senate District Code: 16 10490101 Facility ID: Activity: PEA Activity Name: PRELIMINARY ENDANGERMENT ASSESSMENT AWP Code: Not reported Proposed Budget: 0 AWP Completion Date: Not reported Revised Due Date: Not reported 01301992 Comments Date: Est Person-Yrs to complete: 0 Not reported Estimated Size: Request to Delete Activity: Not reported Activity Status: BKLG Definition of Status: **BACKLOG - POTENTIAL AWP SITE** Liquids Removed (Gals): 0 Liquids Treated (Gals): 0 Action Included Capping: Not reported Well Decommissioned: Not reported Action Included Fencing: Not reported **Removal Action Certification:** Not reported Activity Comments: Not reported For Commercial Reuse: 0 For Industrial Reuse: 0 For Residential Reuse: 0 Unknown Type: n Alternate Address: 1131 G STREET Alternate City, St, Zip: **FRESNO, CA 93706** Alternate Address: AP # 467-062-04 FRESNO, CA Alternate City, St, Zip: Background Info: Not reported Comments Date: 01301992 Comments: the gas plant site. Comments Date: 01301992 This site is adjacent to a former manufactured gas plant Comments: Comments Date: 01301992 and is the only portion of the property aquired by PG&E in Comments: Comments Date: 01301992 1938 that was not origionally part of the former gas plant. Comments: Comments Date: 01301992 The PEA was conducted and found elevated levels of mercury Comments: 01301992 Comments Date: Comments: TPH, copper, and vanadium. The report recommended removal 01301992 Comments Date: Comments: of the localized mercury and soils with elevated TPH. The Comments Date: 01301992 Dept. concurs with these recommendations. Comments: Comments Date: 01301992 Comments: This site has been separated from the CalSites site known as 01301992 Comments Date: Comments: PG&E Former Manufactured Gas Plant SQ-FR-FRS-2 (Fresno-2) Comments Date: 01301992 Comments: #10-49-0095 as this site was never used for the gas plant and Comments Date: 01301992 Comments: has been investigated separately. A PEA is still required for Comments Date: 01301992 Site status is bklg pending removal of mercury and TPH. Comments:

Database(s)

EDR ID Number EPA ID Number

	PG&E G STREET SUBSTATION (Continued)		
	ID Name: No	ot reported	
	ID Value: No	ot reported	
		G&E G STREET SUBSTATION	
	Special Programs Code: No Special Programs Name: No		
	Special rograms Name. No	i reported	
AO199	PG&E MANUF GAS PLANT (AB	ANDONED) HIST C	ORTESE S104869002
West	1131 G ST	,	SLIC N/A
1/4-1/2	FRESNO, CA 93706	CUPA	Listings
0.377 mi. 1990 ft.	Site 3 of 3 in cluster AO		VCP ROSTOR
1990 11.		ENVI	COSTOR
Relative:	CORTESE:	CODIFICE	
Lower	Region: Facility County Code:	CORTESE 10	
Actual:	Reg By:	CALSI	
288 ft.	Reg Id:	10490101	
	SLIC:		
	Region:	STATE	
	Facility Status: Status Date:	Completed - Case Closed 01/19/2010	
	Global Id:	SLT5FT504525	
	Lead Agency:	DEPARTMENT OF TOXIC SUBSTANCES CONTROL	
	Lead Agency Case Number:	10490101	
	Latitude:	36.7324	
	Longitude:	-119.7955 Cleanur Branner Cita	
	Case Type: Case Worker:	Cleanup Program Site Not reported	
	Local Agency:	Not reported	
	RB Case Number:	SLT5FT050	
	File Location:	Not reported	
	Potential Media Affected:	Under Investigation	
	Potential Contaminants of C Site History:	Not reported	
	Site History.	Not reported	
	Click here to access the California GeoTracker records for this facility:		
	CUPA FRESNO:		
	Region:	FRESNO	
	Facility ID:	FA0273183	
	Cross Street:	Not reported	
	APM Number: CERS Id:	467-062-06,8,&9 Not reported	
	SWIS Number:	Not reported	
	GIS Latitude:	Not reported	
	GIS Longitude:	Not reported	
	Program Element:	CONTAMINATED SITE - MISC/DTSC LEAD	
	VCP:		
	Facility ID:	10490101	
	Site Type:	Voluntary Cleanup	
	Site Type Detail:	Voluntary Cleanup	
	Site Mgmt. Req.:	NONE SPECIFIED	
	Acres: National Priorities List:	0.25 NO	

National Priorities List:

NO

Database(s)

EDR ID Number EPA ID Number

PG&E MANUF GAS PLANT (ABANDONED) (Continued)

SMBRP
SMBRP
DTSC - Site Cleanup Program
Thomas Berg
Kevin Shaddy
San Joaquin & Legacy Landfills
101795
31
14
Voluntary Cleanup Program
Certified
01/19/2010
NO
Responsible Party
36.73222 / -119.795
NONE SPECIFIED
ELECTRIC GENERATION/SUBSTATION
30025, 30156, 30587
30025,30156,30587
SOIL
CAD983650102
EPA Identification Number
110033610929
EPA (FRS #)
SLT5FT504525
GeoTracker Global ID
101795 Decise (Octor Octor)
Project Code (Site Code) 10490101
Envirostor ID Number
Envirostor ID Number
Envirostor ID Number PROJECT WIDE
Envirostor ID Number PROJECT WIDE Not reported Voluntary Cleanup Agreement 03/14/2007
Envirostor ID Number PROJECT WIDE Not reported Voluntary Cleanup Agreement
Envirostor ID Number PROJECT WIDE Not reported Voluntary Cleanup Agreement 03/14/2007 Exicuted agreement signed by DTSC 3/14, mailed 3/15/2007.
Envirostor ID Number PROJECT WIDE Not reported Voluntary Cleanup Agreement 03/14/2007 Exicuted agreement signed by DTSC 3/14, mailed 3/15/2007. PROJECT WIDE
Envirostor ID Number PROJECT WIDE Not reported Voluntary Cleanup Agreement 03/14/2007 Exicuted agreement signed by DTSC 3/14, mailed 3/15/2007. PROJECT WIDE Not reported
Envirostor ID Number PROJECT WIDE Not reported Voluntary Cleanup Agreement 03/14/2007 Exicuted agreement signed by DTSC 3/14, mailed 3/15/2007. PROJECT WIDE Not reported CEQA - Notice of Exemption
Envirostor ID Number PROJECT WIDE Not reported Voluntary Cleanup Agreement 03/14/2007 Exicuted agreement signed by DTSC 3/14, mailed 3/15/2007. PROJECT WIDE Not reported CEQA - Notice of Exemption 02/18/2009
Envirostor ID Number PROJECT WIDE Not reported Voluntary Cleanup Agreement 03/14/2007 Exicuted agreement signed by DTSC 3/14, mailed 3/15/2007. PROJECT WIDE Not reported CEQA - Notice of Exemption
Envirostor ID Number PROJECT WIDE Not reported Voluntary Cleanup Agreement 03/14/2007 Exicuted agreement signed by DTSC 3/14, mailed 3/15/2007. PROJECT WIDE Not reported CEQA - Notice of Exemption 02/18/2009 Final Notice of Exemption.
Envirostor ID Number PROJECT WIDE Not reported Voluntary Cleanup Agreement 03/14/2007 Exicuted agreement signed by DTSC 3/14, mailed 3/15/2007. PROJECT WIDE Not reported CEQA - Notice of Exemption 02/18/2009 Final Notice of Exemption. PROJECT WIDE
Envirostor ID Number PROJECT WIDE Not reported Voluntary Cleanup Agreement 03/14/2007 Exicuted agreement signed by DTSC 3/14, mailed 3/15/2007. PROJECT WIDE Not reported CEQA - Notice of Exemption 02/18/2009 Final Notice of Exemption. PROJECT WIDE Not reported
Envirostor ID Number PROJECT WIDE Not reported Voluntary Cleanup Agreement 03/14/2007 Exicuted agreement signed by DTSC 3/14, mailed 3/15/2007. PROJECT WIDE Not reported CEQA - Notice of Exemption 02/18/2009 Final Notice of Exemption. PROJECT WIDE Not reported CEQT WIDE Not reported CEQT WIDE Not reported Certification
Envirostor ID Number PROJECT WIDE Not reported Voluntary Cleanup Agreement 03/14/2007 Exicuted agreement signed by DTSC 3/14, mailed 3/15/2007. PROJECT WIDE Not reported CEQA - Notice of Exemption 02/18/2009 Final Notice of Exemption. PROJECT WIDE Not reported Certification 01/19/2010
Envirostor ID Number PROJECT WIDE Not reported Voluntary Cleanup Agreement 03/14/2007 Exicuted agreement signed by DTSC 3/14, mailed 3/15/2007. PROJECT WIDE Not reported CEQA - Notice of Exemption 02/18/2009 Final Notice of Exemption. PROJECT WIDE Not reported CEQT WIDE Not reported CEQT WIDE Not reported Certification
Envirostor ID Number PROJECT WIDE Not reported Voluntary Cleanup Agreement 03/14/2007 Exicuted agreement signed by DTSC 3/14, mailed 3/15/2007. PROJECT WIDE Not reported CEQA - Notice of Exemption 02/18/2009 Final Notice of Exemption. PROJECT WIDE Not reported Certification 01/19/2010 Not reported
Envirostor ID Number PROJECT WIDE Not reported Voluntary Cleanup Agreement 03/14/2007 Exicuted agreement signed by DTSC 3/14, mailed 3/15/2007. PROJECT WIDE Not reported CEQA - Notice of Exemption 02/18/2009 Final Notice of Exemption. PROJECT WIDE Not reported Certification 01/19/2010 Not reported PROJECT WIDE PROJECT WIDE
Envirostor ID Number PROJECT WIDE Not reported Voluntary Cleanup Agreement 03/14/2007 Exicuted agreement signed by DTSC 3/14, mailed 3/15/2007. PROJECT WIDE Not reported CEQA - Notice of Exemption 02/18/2009 Final Notice of Exemption. PROJECT WIDE Not reported Certification 01/19/2010 Not reported PROJECT WIDE Not reported
Envirostor ID Number PROJECT WIDE Not reported Voluntary Cleanup Agreement 03/14/2007 Exicuted agreement signed by DTSC 3/14, mailed 3/15/2007. PROJECT WIDE Not reported CEQA - Notice of Exemption 02/18/2009 Final Notice of Exemption. PROJECT WIDE Not reported Certification 01/19/2010 Not reported PROJECT WIDE Not reported PROJECT WIDE
Envirostor ID Number PROJECT WIDE Not reported Voluntary Cleanup Agreement 03/14/2007 Exicuted agreement signed by DTSC 3/14, mailed 3/15/2007. PROJECT WIDE Not reported CEQA - Notice of Exemption 02/18/2009 Final Notice of Exemption. PROJECT WIDE Not reported Certification 01/19/2010 Not reported PROJECT WIDE Not reported PROJECT WIDE
Envirostor ID Number PROJECT WIDE Not reported Voluntary Cleanup Agreement 03/14/2007 Exicuted agreement signed by DTSC 3/14, mailed 3/15/2007. PROJECT WIDE Not reported CEQA - Notice of Exemption 02/18/2009 Final Notice of Exemption. PROJECT WIDE Not reported Certification 01/19/2010 Not reported PROJECT WIDE Not reported PROJECT WIDE
Envirostor ID Number PROJECT WIDE Not reported Voluntary Cleanup Agreement 03/14/2007 Exicuted agreement signed by DTSC 3/14, mailed 3/15/2007. PROJECT WIDE Not reported CEQA - Notice of Exemption 02/18/2009 Final Notice of Exemption. PROJECT WIDE Not reported Certification 01/19/2010 Not reported PROJECT WIDE Not reported PROJECT WIDE
Envirostor ID Number PROJECT WIDE Not reported Voluntary Cleanup Agreement 03/14/2007 Exicuted agreement signed by DTSC 3/14, mailed 3/15/2007. PROJECT WIDE Not reported CEQA - Notice of Exemption 02/18/2009 Final Notice of Exemption. PROJECT WIDE Not reported Certification 01/19/2010 Not reported PROJECT WIDE Not reported PROJECT WIDE Not reported PROJECT WIDE Not reported PROJECT WIDE Not reported Not reported PROJECT WIDE Not reported PROJECT WIDE Not reported Preliminary Endangerment Assessment Workplan 08/21/2007 Not reported

Database(s) EP

EDR ID Number EPA ID Number

Completed Document T	ype: Preliminary Endangerment Assessment Report
Completed Decament 1	02/14/2008
Comments:	Not reported
Completed Area Name:	PROJECT WIDE
Completed Sub Area Na	
Completed Document T	
Completed Date: Comments:	02/03/2009 Draft RAW approved to be revised as Final.
Completed Area Name:	
Completed Sub Area Na Completed Document T	
Completed Document 1 Completed Date:	04/17/2007
Comments:	A reassessment was completed for USEPA under the PA/SI
Completed Area Name:	PROJECT WIDE
Completed Sub Area Name.	
Completed Document T	
Completed Date:	06/25/2008
Comments:	Community Profile Approved
Completed Area Name:	PROJECT WIDE
Completed Sub Area Na	
Completed Document T	
Completed Date: Comments:	11/24/2009 Draft Final Report Approved
Comments.	Drait Final Report Approved
Future Area Name:	Not reported
Future Sub Area Name:	•
Future Document Type: Future Due Date:	Not reported Not reported
Schedule Area Name:	Not reported
Schedule Sub Area Nar	•
Schedule Document Ty	•
Schedule Due Date:	Not reported
Schedule Revised Date	: Not reported
INVIROSTOR:	
Site Type:	Voluntary Cleanup
Site Type Detailed:	Voluntary Cleanup
Acres: NPL:	0.25 NO
Regulatory Agencies:	NO SMBRP
Lead Agency:	SMBRP
Program Manager:	Thomas Berg
Supervisor:	Kevin Shaddy
Division Branch:	San Joaquin & Legacy Landfills
Facility ID:	10490101
Site Code:	101795
Assembly: Senate:	31 14
Special Program:	Voluntary Cleanup Program
Status:	Certified
Status Date:	01/19/2010
Restricted Use:	NO
Site Mgmt. Req.:	NONE SPECIFIED

Funding:

APN:

MAP FINDINGS

Database(s)

EDR ID Number **EPA ID Number**

PG&E MANUF GAS PLANT (ABANDONED) (Continued)

Responsible Party Latitude: 36.73222 Longitude: -119.795 NONE SPECIFIED Past Use: ELECTRIC GENERATION/SUBSTATION Potential COC: 30025, 30156, 30587 Confirmed COC: 30025,30156,30587 Potential Description: SOIL Alias Name: CAD983650102 Alias Type: **EPA Identification Number** Alias Name: 110033610929 Alias Type: EPA (FRS #) Alias Name: SLT5FT504525 Alias Type: GeoTracker Global ID Alias Name: 101795 Alias Type: Project Code (Site Code) 10490101 Alias Name: Alias Type: Envirostor ID Number Completed Info: PROJECT WIDE Completed Area Name: Completed Sub Area Name: Not reported Completed Document Type: Voluntary Cleanup Agreement Completed Date: 03/14/2007 Exicuted agreement signed by DTSC 3/14, mailed 3/15/2007. Comments: Completed Area Name: PROJECT WIDE Completed Sub Area Name: Not reported Completed Document Type: CEQA - Notice of Exemption Completed Date: 02/18/2009 Comments: Final Notice of Exemption. Completed Area Name: PROJECT WIDE Completed Sub Area Name: Not reported Completed Document Type: Certification Completed Date: 01/19/2010 Comments: Not reported Completed Area Name: PROJECT WIDE Completed Sub Area Name: Not reported Completed Document Type: Preliminary Endangerment Assessment Workplan Completed Date: 08/21/2007 Comments: Not reported Completed Area Name: PROJECT WIDE Completed Sub Area Name: Not reported Completed Document Type: Preliminary Endangerment Assessment Report Completed Date: 02/14/2008 Comments: Not reported Completed Area Name: PROJECT WIDE Completed Sub Area Name: Not reported Completed Document Type: Removal Action Workplan Completed Date: 02/03/2009

Comments: Draft RAW approved to be revised as Final.

Completed Area Name: PROJECT WIDE Completed Sub Area Name: Not reported

EDR ID Number Database(s) EPA ID Number

PG&E MANUF GAS PLANT (ABANDONED) (Continued)

Completed Document Type:	Site Screening
Completed Date:	04/17/2007
Comments:	A reassessment was completed for USEPA under the PA/SI grant.
Completed Area Name:	PROJECT WIDE
Completed Sub Area Name:	Not reported
Completed Document Type:	Community Profile
Completed Date:	06/25/2008
Comments:	Community Profile Approved
Completed Area Name:	PROJECT WIDE
Completed Sub Area Name:	Not reported
Completed Document Type:	Removal Action Completion Report
Completed Date:	11/24/2009
Comments:	Draft Final Report Approved
Future Area Name: Future Sub Area Name: Future Document Type: Future Due Date: Schedule Area Name: Schedule Sub Area Name: Schedule Document Type: Schedule Due Date: Schedule Revised Date:	Not reported Not reported Not reported Not reported Not reported Not reported Not reported Not reported

200 SSW 1/4-1/2 0.383 mi. 2024 ft.	BLUES AUTO 620 F ST FRESNO, CA 93721		HIST CORTESE LUST CUPA Listings SWEEPS UST	S104868689 N/A
Relative: Higher Actual: 291 ft.	Facility County Code: 1 Reg By: L	CORTESE 0 TNKA T10000537		
	LUST: Region: Global Id: Latitude: Longitude: Case Type: Status: Status Date: Lead Agency: Case Worker: Local Agency: RB Case Number: LOC Case Number: File Location: Potential Media Affect: Potential Contaminants of Conc Site History:	STATE T0601900520 36.727071 -119.790665 LUST Cleanup Site Completed - Case Closed 08/05/2003 FRESNO COUNTY STR FRESNO COUNTY STR FRESNO COUNTY 5T10000537 FA0169534 Not reported Soil ern: Gasoline Not reported		

Database(s)

EDR ID Number EPA ID Number

BLUES AUTO (Continued)

S104868689

Click here to access the California GeoTracker records for this facility:

Contact: Global Id: Contact Type: Contact Name: Organization Name: Address: City: Email: Phone Number:	T0601900520 Local Agency Caseworker STEVEN T RHODES FRESNO COUNTY P O BOX 11867 FRESNO srhodes@co.fresno.ca.us Not reported
Regulatory Activities: Global Id: Action Type: Date: Action:	T0601900520 ENFORCEMENT 08/05/2003 Closure/No Further Action Letter
Global Id: Action Type: Date: Action:	T0601900520 Other 01/01/1950 Leak Reported
Global Id: Action Type: Date: Action:	T0601900520 Other 01/01/1950 Leak Discovery
Global Id: Action Type: Date: Action:	T0601900520 Other 01/01/1950 Leak Stopped
LUST REG 5: Region: 5 Status: Case C Case Number: 5T1000 Case Type: Soil only Substance: GASOL Staff Initials: DAM Lead Agency: Local Program: LUST MTBE Code: N/A	0537 y
CUPA FRESNO: Region: Facility ID: Cross Street: APM Number: CERS Id: SWIS Number: GIS Latitude: GIS Longitude: Program Element:	FRESNO FA0169534 Not reported 467-081-09 Not reported Not reported Not reported Not reported UST REMOVAL/CLOSURE W/1 TANK

Database(s)

EDR ID Number EPA ID Number

S104868689

BLUES AUTO (Continued)	
Region:	FRESNO
Facility ID:	FA0169534
Cross Street:	Not reported
APM Number:	467-081-09
CERS Id:	Not reported
SWIS Number:	Not reported
GIS Latitude:	Not reported
GIS Longitude:	Not reported
Program Element:	FORMER CONTAMINATED SITE/NO FURTHER ACTION
CERS Id: SWIS Number: GIS Latitude: GIS Longitude:	467-081-09 Not reported Not reported Not reported Not reported

SWEEPS UST: Status: Comp Number: Number: Board Of Equalization: Referral Date: Action Date: Created Date: Tank Status: Owner Tank Id: Swrcb Tank Id: Actv Date: Capacity: Tank Use:	Not reported 87 Not reported 44-003204 Not reported Not reported Not reported Not reported 10-000-000087-000001 Not reported 600 OIL
Stg:	WASTE
Content: Number Of Tanks:	WASTE OIL 1

AP201	FRESNO COUNTY JAIL
North	1155 M ST
1/4-1/2	FRESNO, CA 93721
0.397 mi.	
2096 ft.	Site 1 of 3 in cluster AP

Relative: Higher	LUST REG 5: Region: Status:	5 Leak being confirmed
Actual: 293 ft.	Case Number: Case Type:	5T10000263 Undefined
	Substance: Staff Initials: Lead Agency: Program:	GASOLINE RWW Regional LUST
	MTBE Code:	N/A

AP202 North 1/4-1/2 0.397 mi. 2096 ft.	FRESNO COUNTY JAIL 1155 M FRESNO, CA 93721 Site 2 of 3 in cluster AP	
Relative: Higher Actual: 293 ft.	CORTESE: Region: Facility County Code: Reg By: Reg Id:	CORTESE 10 LTNKA 5T10000263

LUST U003788518 N/A

HIST CORTESE S101294521 N/A

Database(s)

EDR ID Number EPA ID Number

AP203 North 1/4-1/2 0.397 mi.	COURTHOUSE MOTOR POOL 1155 M ST FRESNO, CA 93721	LUST S110653444 CUPA Listings N/A	
2096 ft.	Site 3 of 3 in cluster AP		
Relative: Higher Actual: 293 ft.	LUST: Region: Global Id: Latitude: Longitude: Case Type: Status: Status Date: Lead Agency: Case Worker: Local Agency: RB Case Number: LOC Case Number: File Location: Potential Media Affect: Potential Contaminants of Concern: Site History:	The case was opened following an unauthorized release from an underground storage tank system at the subject site. Corrective action is underway as directed by the CVRWQCB. Corrective action may consist of preliminary site investigation, planning and implementation of remedial action, verification monitoring, or a combination thereof. A summary of the site history is available by clicking on either the "Cleanup Status History", "Regulatory Activities" or the "Site Maps/Documents" tab. For a complete site	
		history the case file at the CVRWQCB should be consulted.	
	Click here to access the California G	GeoTracker records for this facility:	
	Contact: Global Id: Contact Type: Contact Name: Organization Name: Address: City: Email: Phone Number:	T0601900260 Regional Board Caseworker KENNETH D. JONES CENTRAL VALLEY RWQCB (REGION 5F) 1685 E STREET FRESNO kjones@waterboards.ca.gov Not reported	
	Regulatory Activities: Global Id: Action Type: Date: Action: Global Id: Action Type: Date: Action: Global Id: Action Type: Date: Date: Action Type: Date: Action Type:	T0601900260 ENFORCEMENT 12/17/2009 Staff Letter T0601900260 ENFORCEMENT 08/01/2011 Closure/No Further Action Letter T0601900260 Other 01/01/1950 Leak Reported	

Database(s)

EDR ID Number EPA ID Number

COURTHOUSE MOTOR POOL (Continued)

Global Id: T0601900260 RESPONSE Action Type: Date: 01/12/2009 Action: Other Report / Document Global Id: T0601900260 ENFORCEMENT Action Type: Date: 12/02/2008 Action: Technical Correspondence / Assistance / Other T0601900260 Global Id: RESPONSE Action Type: 03/17/2010 Date: Action: Pilot Study/ Treatability Report Global Id: T0601900260 RESPONSE Action Type: 01/12/2009 Date: Action: Corrective Action Plan / Remedial Action Plan Global Id: T0601900260 RESPONSE Action Type: Date: 07/07/2010 Action: Pilot Study/ Treatability Report Global Id: T0601900260 Action Type: Other Date: 01/01/1950 Action: Leak Discovery Global Id: T0601900260 Action Type: ENFORCEMENT Date: 10/22/2008 Action: Staff Letter Global Id: T0601900260 Action Type: Other 01/01/1950 Date: Action: Leak Stopped CUPA FRESNO: Region: FRESNO FA0269874 Facility ID: MARIPOSA Cross Street: APM Number: 466-160-01T CERS Id: Not reported SWIS Number: Not reported Not reported GIS Latitude: GIS Longitude: Not reported Program Element: UST FACILITY WITH ONE TANK FRESNO Region: Facility ID: FA0269874 Cross Street: MARIPOSA APM Number: 466-160-01T CERS Id: Not reported

AQ204

1/4-1/2

2117 ft.

0.401 mi.

Relative:

Lower Actual: 288 ft.

West

MAP FINDINGS

Database(s)

EDR ID Number **EPA ID Number**

C

COURTHOUSE MOTOR POOL (Continued)	
SWIS Number:	Not reported	
GIS Latitude:	Not reported	
GIS Longitude:	Not reported	
Program Element:	FORMER CONTAMINATED SITE/NO FURTHER ACTION	
Region:	FRESNO	
Facility ID:	FA0269874	
Cross Street:	MARIPOSA	
APM Number:	466-160-01T	
CERS Id:	Not reported	
SWIS Number:	Not reported	
GIS Latitude:	Not reported	
GIS Longitude: Program Element:	Not reported UST REMOVAL/CLOSURE W/1 TANK	
Region:	FRESNO	
Facility ID:	FA0269874	
Cross Street:	MARIPOSA	
APM Number:	466-160-01T	
CERS Id:	Not reported	
SWIS Number:	Not reported	
GIS Latitude:	Not reported	
GIS Longitude:	Not reported	
Program Element:	MV FUEL/OIL/PROPANE ONLY IN AGST/UST MODEL PL	
VOPAK USA INCORPORATED 1152 G STREET FRESNO, CA 93706 Site 1 of 2 in cluster AQ	RCF CA F HI	A-TSDF RA-LQG FINDS FID UST ST UST PS UST
1152 G STREET FRESNO, CA 93706 Site 1 of 2 in cluster AQ	RCF CA F HI	RA-LQG FINDS FID UST ST UST
1152 G STREET FRESNO, CA 93706 Site 1 of 2 in cluster AQ RCRA-TSDF:	RCF CA F HI SWEE	RA-LQG FINDS FID UST ST UST PS UST
1152 G STREET FRESNO, CA 93706 Site 1 of 2 in cluster AQ RCRA-TSDF: Date form received by agence	RCF CA F HI SWEE	RA-LQG FINDS FID UST ST UST PS UST
1152 G STREET FRESNO, CA 93706 Site 1 of 2 in cluster AQ RCRA-TSDF: Date form received by agence Facility name:	RCF CA F HI SWEE :y: 08/23/2010 UNIVAR USA INC	RA-LQG FINDS FID UST ST UST PS UST
1152 G STREET FRESNO, CA 93706 Site 1 of 2 in cluster AQ RCRA-TSDF: Date form received by agence Facility name: Site name:	RCF CA F HI SWEE :y: 08/23/2010 UNIVAR USA INC UNIVAR USA INC.	RA-LQG FINDS FID UST ST UST PS UST
1152 G STREET FRESNO, CA 93706 Site 1 of 2 in cluster AQ RCRA-TSDF: Date form received by agence Facility name:	RCF CA F HI SWEE UNIVAR USA INC UNIVAR USA INC. 1152 G STREET	RA-LQG FINDS FID UST ST UST PS UST
1152 G STREET FRESNO, CA 93706 Site 1 of 2 in cluster AQ RCRA-TSDF: Date form received by agence Facility name: Site name:	RCF CA F HI SWEE :y: 08/23/2010 UNIVAR USA INC UNIVAR USA INC.	RA-LQG FINDS FID UST ST UST PS UST
1152 G STREET FRESNO, CA 93706 Site 1 of 2 in cluster AQ RCRA-TSDF: Date form received by agend Facility name: Site name: Facility address:	ry: 08/23/2010 UNIVAR USA INC UNIVAR USA INC. 1152 G STREET FRESNO, CA 93721	RA-LQG FINDS FID UST ST UST PS UST
1152 G STREET FRESNO, CA 93706 Site 1 of 2 in cluster AQ RCRA-TSDF: Date form received by agend Facility name: Site name: Facility address: EPA ID:	ry: 08/23/2010 UNIVAR USA INC UNIVAR USA INC. 1152 G STREET FRESNO, CA 93721 CAD047384185	RA-LQG FINDS FID UST ST UST PS UST
1152 G STREET FRESNO, CA 93706 Site 1 of 2 in cluster AQ RCRA-TSDF: Date form received by agend Facility name: Site name: Facility address: EPA ID:	ry: 08/23/2010 UNIVAR USA INC UNIVAR USA INC. 1152 G STREET FRESNO, CA 93721 CAD047384185 PO BOX	RA-LQG FINDS FID UST ST UST PS UST
1152 G STREET FRESNO, CA 93706 Site 1 of 2 in cluster AQ RCRA-TSDF: Date form received by agend Facility name: Site name: Facility address: EPA ID: Mailing address:	RCF HI SWEE UNIVAR USA INC UNIVAR USA INC. 1152 G STREET FRESNO, CA 93721 CAD047384185 PO BOX SEATTLE, WA 98124	RA-LQG FINDS FID UST ST UST PS UST
1152 G STREET FRESNO, CA 93706 Site 1 of 2 in cluster AQ RCRA-TSDF: Date form received by agend Facility name: Site name: Facility address: EPA ID: Mailing address: Contact: Contact: Contact address:	RCF HI SWEE SV: 08/23/2010 UNIVAR USA INC UNIVAR USA INC. 1152 G STREET FRESNO, CA 93721 CAD047384185 PO BOX SEATTLE, WA 98124 TALLY J YOUNG PO BOX SEATTLE, WA 98124	RA-LQG FINDS FID UST ST UST PS UST
1152 G STREET FRESNO, CA 93706 Site 1 of 2 in cluster AQ RCRA-TSDF: Date form received by agend Facility name: Site name: Facility address: EPA ID: Mailing address: Contact: Contact: Contact country:	RCF HI SWEE SV: 08/23/2010 UNIVAR USA INC UNIVAR USA INC. UNIVAR USA INC. 1152 G STREET FRESNO, CA 93721 CAD047384185 PO BOX SEATTLE, WA 98124 TALLY J YOUNG PO BOX SEATTLE, WA 98124 Not reported	RA-LQG FINDS FID UST ST UST PS UST
1152 G STREET FRESNO, CA 93706 Site 1 of 2 in cluster AQ RCRA-TSDF: Date form received by agence Facility name: Site name: Facility address: EPA ID: Mailing address: Contact: Contact: Contact country: Contact country: Contact telephone:	RCF HI SWEE SV: 08/23/2010 UNIVAR USA INC UNIVAR USA INC. UNIVAR USA INC. 1152 G STREET FRESNO, CA 93721 CAD047384185 PO BOX SEATTLE, WA 98124 TALLY J YOUNG PO BOX SEATTLE, WA 98124 Not reported (425) 889-3715	RA-LQG FINDS FID UST ST UST PS UST
1152 G STREET FRESNO, CA 93706 Site 1 of 2 in cluster AQ RCRA-TSDF: Date form received by agend Facility name: Site name: Facility address: EPA ID: Mailing address: Contact: Contact: Contact address: Contact country: Contact telephone: Contact email:	RCF HI SWEE SV: 08/23/2010 UNIVAR USA INC UNIVAR USA INC. 1152 G STREET FRESNO, CA 93721 CAD047384185 PO BOX SEATTLE, WA 98124 TALLY J YOUNG PO BOX SEATTLE, WA 98124 Not reported (425) 889-3715 TALLY.YOUNG@UNIVARUSA.COM	RA-LQG FINDS FID UST ST UST PS UST
1152 G STREET FRESNO, CA 93706 Site 1 of 2 in cluster AQ RCRA-TSDF: Date form received by agend Facility name: Site name: Facility address: EPA ID: Mailing address: Contact: Contact address: Contact country: Contact telephone: Contact telephone: Contact email: EPA Region:	RCF HI SWEE SV:08/23/2010 UNIVAR USA INC UNIVAR USA INC. 1152 G STREET FRESNO, CA 93721 CAD047384185 PO BOX SEATTLE, WA 98124 TALLY J YOUNG PO BOX SEATTLE, WA 98124 Not reported (425) 889-3715 TALLY.YOUNG@UNIVARUSA.COM 09	RA-LQG FINDS FID UST ST UST PS UST
1152 G STREET FRESNO, CA 93706 Site 1 of 2 in cluster AQ RCRA-TSDF: Date form received by agend Facility name: Site name: Facility address: EPA ID: Mailing address: Contact: Contact: Contact address: Contact country: Contact telephone: Contact email:	RCF HI SWEE SV: 08/23/2010 UNIVAR USA INC UNIVAR USA INC. 1152 G STREET FRESNO, CA 93721 CAD047384185 PO BOX SEATTLE, WA 98124 TALLY J YOUNG PO BOX SEATTLE, WA 98124 Not reported (425) 889-3715 TALLY.YOUNG@UNIVARUSA.COM	RA-LQG FINDS FID UST ST UST PS UST

Classification: Description:

Description:

waste Large Quantity Generator Handler: generates 1,000 kg or more of hazardous waste during any calendar month; or generates more than 1 kg of acutely hazardous waste during any calendar month; or generates more than 100 kg of any residue or contaminated soil, waste or other debris resulting from the

Handler is engaged in the treatment, storage or disposal of hazardous

S110653444

1000136187

CAD047384185

EDR ID Number Database(s) EPA ID Number

/OPAK USA INCORPORATED (Continued) 1000136187		
	cleanup of a spill, into or on any land or water, of acutely hazardous waste during any calendar month; or generates 1 kg or less of acutely hazardous waste during any calendar month, and accumulates more than kg of acutely hazardous waste at any time; or generates 100 kg or less of any residue or contaminated soil, waste or other debris resulting from the cleanup of a spill, into or on any land or water, of acutely hazardous waste during any calendar month, and accumulates more than 100 kg of that material at any time	
Owner/Operator Summary:		
Owner/operator name:	VAN WATERS & ROGERS, DIVISION OF UNIVAR	
Owner/operator address:	1152 "G" STREET CITY NOT REPORTED, CA 99999	
Owner/operator country:	Not reported	
Owner/operator telephone:	(209) 486-1221	
Legal status:	Private	
Owner/Operator Type:	Operator	
Owner/Op start date:	Not reported	
Owner/Op end date:	Not reported	
Owner/operator name:	UNIVAR USA INC.	
Owner/operator address:	Not reported 98052	
Owner/operator country:	Not reported	
Owner/operator telephone:	Not reported	
Legal status:	Private	
Owner/Operator Type:	Operator	
Owner/Op start date:	01/01/1965	
Owner/Op end date:	Not reported	
Owner/operator name:	VAN WATERS & ROGERS, DIVISION OF UNIVAR	
Owner/operator address:	1152 "G" STREET	
	FRESNO, CA 93709	
Owner/operator country:	Not reported	
Owner/operator telephone:	(209) 486-1221	
Legal status:	Private	
Owner/Operator Type:	Owner	
Owner/Op start date:	Not reported	
Owner/Op end date:	Not reported	
Owner/operator name:	MR. TED MARKARIAN	
Owner/operator address:	UNION HILL ROAD REDMOND, CA 98052	
Owner/operator country:	Not reported	
Owner/operator telephone:	(425) 889-3715	
Legal status:	Private	
Owner/Operator Type:	Owner	
Owner/Op start date:	09/01/1986	
Owner/Op end date:	Not reported	
Handler Activities Summary:		
U.S. importer of hazardous w	vaste: No	
Mixed waste (haz. and radioa		
Recycler of hazardous waste		
Transporter of hazardous wa		
Treater, storer or disposer of		

Treater, storer or disposer of HW: No

Database(s)

EDR ID Number EPA ID Number

VOPAK USA INCORPORATED (Continued)

Underground injection activity: On-site burner exemption: Furnace exemption: Used oil fuel burner: Used oil processor: User oil refiner: Used oil fuel marketer to burne	No No No No
Used oil Specification markete Used oil transfer facility: Used oil transporter:	
torical Generators: Date form received by agency: Facility name: Classification:	:01/26/2010 UNIVAR USA INC Large Quantity Generator
Date form received by agency: Facility name: Site name: Classification:	: 09/09/2008 UNIVAR USA INC UNIVAR USA, INC Small Quantity Generator
Date form received by agency: Facility name: Site name: Classification:	: 01/08/2006 UNIVAR USA INC UNIVAR USA, INC Large Quantity Generator
Date form received by agency: Facility name: Classification:	: 02/05/2004 UNIVAR USA INC Large Quantity Generator
Date form received by agency: Facility name: Site name: Classification:	: 02/27/2002 UNIVAR USA INC VOPAK USA INC Large Quantity Generator
Date form received by agency: Facility name: Site name: Classification:	: 10/12/2000 UNIVAR USA INC VAN WATERS & ROGERS INC. Large Quantity Generator
Date form received by agency: Facility name: Site name: Classification:	:03/04/1999 UNIVAR USA INC VAN WATERS & ROGERS INC. Large Quantity Generator
Date form received by agency: Facility name: Site name: Classification:	:09/27/1993 UNIVAR USA INC VAN WATERS & ROGERS DIVISION OF UNIVAR Not a generator, verified
Date form received by agency: Facility name: Site name: Classification:	: 10/24/1980 UNIVAR USA INC VAN WATERS & ROGERS DIVISION OF UNIVAR Not a generator, verified

Hazardous Waste Summary:

Database(s)

EDR ID Number EPA ID Number

VOPAK USA INCORPORATED (Continued)

AR USA INCORPORATED (Jontinuea)
Waste code:	134
Waste name:	134
Waste code:	351
Waste name:	351
Waste code:	D039
Waste name:	TETRACHLOROETHYLENE
Waste code:	D040
Waste name:	TRICHLOROETHYLENE
Waste code:	U002
Waste name:	ACETONE (I)
Waste code:	U012
Waste name:	ANILINE (I,T)
Waste code:	U019
Waste name:	BENZENE (I,T)
Waste code:	U025
Waste name:	DICHLOROETHYL ETHER
Waste code:	U026
Waste name:	CHLORNAPHAZIN
Waste code:	U029
Waste name:	METHANE, BROMO-
Waste code:	U037
Waste name: Waste code:	BENZENE, CHLORO-
Waste name: Waste code:	CHLOROFORM
Waste name:	BENZENE, HEXAHYDRO- (I)
Waste code:	U072
Waste name: Waste code:	BENZENE, 1,4-DICHLORO-
Waste code:	DICHLORODIFLUOROMETHANE
Waste name:	ETHANE, 1,1-DICHLORO-
Waste code:	U077
Waste name:	ETHANE, 1,2-DICHLORO-
Waste code:	U078
Waste name:	1,1-DICHLOROETHYLENE
Waste code:	U079
Waste name:	1,2-DICHLOROETHYLENE

Database(s)

EDR ID Number EPA ID Number

OPAK USA INCORPORATED (C	Continued)	10001
Waste code: Waste name:	U080 METHANE, DICHLORO-	
Waste code: Waste name:	U083 PROPANE, 1,2-DICHLORO-	
Waste code: Waste name:	U121 METHANE, TRICHLOROFLUORO-	
Waste code: Waste name:	U161 METHYL ISOBUTYL KETONE (I)	
Waste code: Waste name:	U165 NAPHTHALENE	
Waste code: Waste name:	U210 ETHENE, TETRACHLORO-	
Waste code: Waste name:	U211 CARBON TETRACHLORIDE	
Waste code: Waste name:	U220 BENZENE, METHYL-	
Waste code: Waste name:	U225 BROMOFORM	
Waste code: Waste name:	U227 ETHANE, 1,1,2-TRICHLORO-	
Waste code: Waste name:	U228 ETHENE, TRICHLORO-	
Waste code: Waste name:	U236 2,7-NAPHTHALENEDISULFONIC ACID, 3,3'-[(3,3'- DIMETHYL[1,1'-BIPHENYL]-4,4'-DIYL)BIS(AZO)BIS[5-AMINO-4-HYDRO TETRASODIUM SALT)XY]-,
Corrective Action Summary: Event date: Event:	01/01/1990 CA029ST	
Facility Has Received Notices of Regulation violated: Area of violation: Date violation determined: Date achieved compliance: Violation lead agency: Enforcement action: Enforcement action date: Enf. disposition status: Enf. disp. status date: Enforcement lead agency: Proposed penalty amount: Final penalty amount: Paid penalty amount:	Violations: Not reported Transporters - General 01/11/1988 03/25/1988 State WRITTEN INFORMAL 02/19/1988 Not reported Not reported State Not reported Not reported Not reported Not reported Not reported Not reported	

Database(s)

EDR ID Number EPA ID Number

1000136187

VOPAK USA INCORPORATED (Continued)

Regulation violated: Not reported Generators - General Area of violation: 01/11/1988 Date violation determined: 03/25/1988 Date achieved compliance: Violation lead agency: State WRITTEN INFORMAL Enforcement action: Enforcement action date: 02/19/1988 Enf. disposition status: Not reported Enf. disp. status date: Not reported Enforcement lead agency: State Not reported Proposed penalty amount: Not reported Final penalty amount: Paid penalty amount: Not reported Regulation violated: Not reported Area of violation: Generators - General 07/14/1986 Date violation determined: Date achieved compliance: 09/05/1986 Violation lead agency: State WRITTEN INFORMAL Enforcement action: Enforcement action date: 07/22/1986 Enf. disposition status: Not reported Enf. disp. status date: Not reported Enforcement lead agency: State Proposed penalty amount: Not reported Not reported Final penalty amount: Paid penalty amount: Not reported Regulation violated: Not reported Area of violation: Generators - General 06/30/1986 Date violation determined: Date achieved compliance: 09/05/1986 Violation lead agency: State Enforcement action: WRITTEN INFORMAL Enforcement action date: 07/22/1986 Enf. disposition status: Not reported Enf. disp. status date: Not reported Enforcement lead agency: State Proposed penalty amount: Not reported Final penalty amount: Not reported Not reported Paid penalty amount: Regulation violated: Not reported Area of violation: Generators - General Date violation determined: 12/11/1985 Date achieved compliance: 03/25/1988 Violation lead agency: State Enforcement action: WRITTEN INFORMAL Enforcement action date: 12/11/1985 Enf. disposition status: Not reported Enf. disp. status date: Not reported Enforcement lead agency: State Proposed penalty amount: Not reported Final penalty amount: Not reported Paid penalty amount: Not reported

Regulation violated:

Not reported

TC3603526.2s Page 169

Database(s)

EDR ID Number **EPA ID Number**

1000136187

VOPAK USA INCORPORATED (Continued)

Area of violation: Generators - General 10/01/1984 Date violation determined: 04/25/1988 Date achieved compliance: Violation lead agency: State WRITTEN INFORMAL Enforcement action: 10/01/1984 Enforcement action date: Not reported Enf. disposition status: Enf. disp. status date: Not reported Enforcement lead agency: State Proposed penalty amount: Not reported Final penalty amount: Not reported Not reported Paid penalty amount: **Evaluation Action Summary:** 08/28/1992 Evaluation date: FINANCIAL RECORD REVIEW Evaluation: Area of violation: Not reported Date achieved compliance: Not reported Evaluation lead agency: State 02/06/1989 Evaluation date: Evaluation: FINANCIAL RECORD REVIEW Area of violation: Not reported Date achieved compliance: Not reported Evaluation lead agency: State 02/01/1988 Evaluation date: Evaluation: FINANCIAL RECORD REVIEW Area of violation: Not reported Date achieved compliance: Not reported Evaluation lead agency: State Evaluation date: 01/11/1988 COMPLIANCE EVALUATION INSPECTION ON-SITE Evaluation: Area of violation: Transporters - General Date achieved compliance: 03/25/1988 Evaluation lead agency: State Evaluation date: 01/11/1988 COMPLIANCE EVALUATION INSPECTION ON-SITE Evaluation: Area of violation: Generators - General Date achieved compliance: 03/25/1988 Evaluation lead agency: State Evaluation date: 09/05/1986 FINANCIAL RECORD REVIEW Evaluation: Area of violation: Not reported Date achieved compliance: Not reported Evaluation lead agency: State Evaluation date: 08/19/1986 Evaluation: COMPLIANCE EVALUATION INSPECTION ON-SITE Area of violation: Not reported Date achieved compliance: Not reported Evaluation lead agency: State 07/14/1986

Evaluation date:

FINANCIAL RECORD REVIEW

Generators - General

09/05/1986

Database(s)

EDR ID Number **EPA ID Number**

1000136187

VOPAK USA INCORPORATED (Continued)

Evaluation:

Area of violation:

Evaluation date:

Evaluation date:

Evaluation date:

Area of violation:

Evaluation date:

Evaluation date:

Evaluation: Area of violation:

Registry ID:

FINDS:

Evaluation: Area of violation:

Evaluation:

Evaluation: Area of violation:

Evaluation: Area of violation:

Date achieved compliance:

Evaluation lead agency: State 06/30/1986 FINANCIAL RECORD REVIEW Generators - General 09/05/1986 Date achieved compliance: Evaluation lead agency: State 12/11/1985 COMPLIANCE EVALUATION INSPECTION ON-SITE Generators - General Date achieved compliance: 03/25/1988 Evaluation lead agency: State 05/28/1985 COMPLIANCE EVALUATION INSPECTION ON-SITE Not reported Date achieved compliance: Not reported Evaluation lead agency: State 01/09/1985 FINANCIAL RECORD REVIEW Not reported Date achieved compliance: Not reported Evaluation lead agency: State 10/01/1984 COMPLIANCE EVALUATION INSPECTION ON-SITE Generators - General Date achieved compliance: 04/25/1988 Evaluation lead agency: State 110002334796 Environmental Interest/Information System California Hazardous Waste Tracking System - Datamart (HWTS-DATAMART)

provides California with information on hazardous waste shipments for generators, transporters, and treatment, storage, and disposal facilities.

RCRAInfo is a national information system that supports the Resource Conservation and Recovery Act (RCRA) program through the tracking of events and activities related to facilities that generate, transport, and treat, store, or dispose of hazardous waste. RCRAInfo allows RCRA program staff to track the notification, permit, compliance, and corrective action activities required under RCRA.

HAZARDOUS WASTE BIENNIAL REPORTER

CA FID UST: Facility ID:

Database(s)

EDR ID Number EPA ID Number

VOPAK USA INCORPORATED (Continued)

Regulated By: Regulated ID: Cortese Code: SIC Code: Facility Phone: Mail To: Mailing Address: Mailing Address 2: Mailing Address 2: Mailing City,St,Zip: Contact: Contact Phone: DUNs Number: NPDES Number: EPA ID: Comments: Status:	UTNKI 00013994 Not reported Not reported 2094861221 Not reported 1152 G ST Not reported FRESNO 93709 Not reported Not reported Not reported Not reported Not reported Not reported Not reported Not reported Not reported Inactive
HIST UST: Region: Facility ID: Facility Type: Other Type: Total Tanks: Contact Name: Telephone: Owner Name: Owner Address: Owner City,St,Zip:	STATE 00000013994 Other CHEMICAL DISTRIBUTOR 0001 MIKE CROSS 2094861221 UNIVAR CORPORATION 1600 NORTON BUILDING SEATTLE, WA 98104
Tank Num: Container Num: Year Installed: Tank Capacity: Tank Used for: Type of Fuel: Tank Construction: Leak Detection:	001 1 Not reported 00001000 PRODUCT DIESEL Not reported Stock Inventor
SWEEPS UST: Status: Comp Number: Number: Board Of Equalization Referral Date: Action Date: Created Date: Tank Status: Owner Tank Id: Swrcb Tank Id: Actv Date: Capacity: Tank Use: Stg: Content: Number Of Tanks:	Not reported 13994 Not reported Not reported Not reported Not reported Not reported Not reported Not reported 10-000-013994-000001 Not reported 1000 M.V. FUEL PRODUCT DIESEL 1

AQ205

West

1/4-1/2

0.401 mi. 2117 ft. **Relative:** Lower Actual: 288 ft.

MAP FINDINGS

Database(s)

EDR ID Number EPA ID Number

1000136187

	CAD047384185
	36.73284
0	-119.7957
	Historical - Non-Operating
•	PROTECTIVE FILER
•	Not reported
	Not reported
	31
	14
Public Information Officer:	Not reported
Activities:	
EPA Id:	CAD047384185
Facility Type:	Historical - Non-Operating
	CONTAIN1
Event Description:	Protective Filer Status - PROTECTIVE FILER (APPROVED)
•	02/23/1989
EPA ld:	CAD047384185
	Historical - Non-Operating
5 51	CONTAIN1
	Protective Filer Status - PROTECTIVE FILER (RECEIVED)
•	10/06/1988
Facility Type:	CAD047384185 Historical - Non-Operating FRS
	110002334796
DUMITTRAS USED TIRE HAULER	SLIC CUPA Listings
1152 G ST FRESNO, CA 93706	•
1152 G ST	ENVIROSTOR
1152 G ST FRESNO, CA 93706 Site 2 of 2 in cluster AQ	•
1152 G ST FRESNO, CA 93706 Site 2 of 2 in cluster AQ SLIC:	ENVIROSTOR
1152 G ST FRESNO, CA 93706 Site 2 of 2 in cluster AQ SLIC: Region:	ENVIROSTOR
1152 G ST FRESNO, CA 93706 Site 2 of 2 in cluster AQ SLIC: Region: Facility Status:	ENVIROSTOR STATE Open - Assessment & Interim Remedial Action
1152 G ST FRESNO, CA 93706 Site 2 of 2 in cluster AQ SLIC: Region: Facility Status: Status Date:	ENVIROSTOR STATE Open - Assessment & Interim Remedial Action 06/01/2009
1152 G ST FRESNO, CA 93706 Site 2 of 2 in cluster AQ SLIC: Region: Facility Status: Status Date: Global Id:	ENVIROSTOR STATE Open - Assessment & Interim Remedial Action 06/01/2009 SL185704255
1152 G ST FRESNO, CA 93706 Site 2 of 2 in cluster AQ SLIC: Region: Facility Status: Status Date: Global Id: Lead Agency:	STATE Open - Assessment & Interim Remedial Action 06/01/2009 SL185704255 CENTRAL VALLEY RWQCB (REGION 5F)
1152 G ST FRESNO, CA 93706 Site 2 of 2 in cluster AQ SLIC: Region: Facility Status: Status Date: Global Id: Lead Agency: Lead Agency Case Number:	STATE Open - Assessment & Interim Remedial Action 06/01/2009 SL185704255 CENTRAL VALLEY RWQCB (REGION 5F) Not reported
1152 G ST FRESNO, CA 93706 Site 2 of 2 in cluster AQ SLIC: Region: Facility Status: Status Date: Global Id: Lead Agency: Lead Agency Case Number: Latitude:	STATE Open - Assessment & Interim Remedial Action 06/01/2009 SL185704255 CENTRAL VALLEY RWQCB (REGION 5F) Not reported 36.7333469633659
1152 G ST FRESNO, CA 93706 Site 2 of 2 in cluster AQ SLIC: Region: Facility Status: Status Date: Global Id: Lead Agency: Lead Agency: Lead Agency Case Number: Latitude: Longitude:	STATE Open - Assessment & Interim Remedial Action 06/01/2009 SL185704255 CENTRAL VALLEY RWQCB (REGION 5F) Not reported 36.7333469633659 -119.79522228241
1152 G ST FRESNO, CA 93706 Site 2 of 2 in cluster AQ SLIC: Region: Facility Status: Status Date: Global Id: Lead Agency: Lead Agency: Lead Agency Case Number: Latitude: Longitude: Case Type:	STATE Open - Assessment & Interim Remedial Action 06/01/2009 SL185704255 CENTRAL VALLEY RWQCB (REGION 5F) Not reported 36.7333469633659 -119.79522228241 Cleanup Program Site
1152 G ST FRESNO, CA 93706 Site 2 of 2 in cluster AQ SLIC: Region: Facility Status: Status Date: Global Id: Lead Agency: Lead Agency: Lead Agency Case Number: Latitude: Longitude: Case Type: Case Worker:	STATE Open - Assessment & Interim Remedial Action 06/01/2009 SL185704255 CENTRAL VALLEY RWQCB (REGION 5F) Not reported 36.7333469633659 -119.79522228241 Cleanup Program Site JA
1152 G ST FRESNO, CA 93706 Site 2 of 2 in cluster AQ SLIC: Region: Facility Status: Status Date: Global Id: Lead Agency: Lead Agency: Lead Agency Case Number: Latitude: Longitude: Case Type: Case Worker: Local Agency:	STATE Open - Assessment & Interim Remedial Action 06/01/2009 SL185704255 CENTRAL VALLEY RWQCB (REGION 5F) Not reported 36.7333469633659 -119.79522228241 Cleanup Program Site JA Not reported
1152 G ST FRESNO, CA 93706 Site 2 of 2 in cluster AQ SLIC: Region: Facility Status: Status Date: Global Id: Lead Agency: Lead Agency: Lead Agency: Case Type: Case Worker: Local Agency: RB Case Number:	STATE Open - Assessment & Interim Remedial Action 06/01/2009 SL185704255 CENTRAL VALLEY RWQCB (REGION 5F) Not reported 36.7333469633659 -119.79522228241 Cleanup Program Site JA Not reported SL185704255
1152 G ST FRESNO, CA 93706 Site 2 of 2 in cluster AQ SLIC: Region: Facility Status: Status Date: Global Id: Lead Agency: Lead Agency: Lead Agency Case Number: Latitude: Longitude: Case Type: Case Worker: Local Agency: RB Case Number: File Location:	STATE Open - Assessment & Interim Remedial Action 06/01/2009 SL185704255 CENTRAL VALLEY RWQCB (REGION 5F) Not reported 36.7333469633659 -119.79522228241 Cleanup Program Site JA Not reported SL185704255 Regional Board
1152 G ST FRESNO, CA 93706 Site 2 of 2 in cluster AQ SLIC: Region: Facility Status: Status Date: Global Id: Lead Agency: Lead Agency Case Number: Latitude: Longitude: Case Type: Case Worker: Local Agency: RB Case Number: File Location: Potential Media Affected:	STATE Open - Assessment & Interim Remedial Action 06/01/2009 SL185704255 CENTRAL VALLEY RWQCB (REGION 5F) Not reported 36.7333469633659 -119.79522228241 Cleanup Program Site JA Not reported SL185704255 Regional Board Aquifer used for drinking water supply
1152 G ST FRESNO, CA 93706 Site 2 of 2 in cluster AQ SLIC: Region: Facility Status: Status Date: Global Id: Lead Agency: Lead Agency: Lead Agency Case Number: Latitude: Longitude: Case Type: Case Worker: Local Agency: RB Case Number: File Location:	STATE Open - Assessment & Interim Remedial Action 06/01/2009 SL185704255 CENTRAL VALLEY RWQCB (REGION 5F) Not reported 36.7333469633659 -119.79522228241 Cleanup Program Site JA Not reported SL185704255 Regional Board Aquifer used for drinking water supply
1152 G ST FRESNO, CA 93706 Site 2 of 2 in cluster AQ SLIC: Region: Facility Status: Status Date: Global Id: Lead Agency: Lead Agency Case Number: Latitude: Longitude: Case Type: Case Worker: Local Agency: RB Case Number: File Location: Potential Media Affected:	STATE Open - Assessment & Interim Remedial Action 06/01/2009 SL185704255 CENTRAL VALLEY RWQCB (REGION 5F) Not reported 36.7333469633659 -119.79522228241 Cleanup Program Site JA Not reported SL185704255 Regional Board Aquifer used for drinking water supply
1152 G ST FRESNO, CA 93706 Site 2 of 2 in cluster AQ SLIC: Region: Facility Status: Status Date: Global Id: Lead Agency: Lead Agency Case Number: Latitude: Longitude: Case Type: Case Worker: Local Agency: RB Case Number: File Location: Potential Media Affected: Potential Contaminants of Com	ENVIROSTOR STATE Open - Assessment & Interim Remedial Action 06/01/2009 SL185704255 CENTRAL VALLEY RWQCB (REGION 5F) Not reported 36.7333469633659 -119.79522228241 Cleanup Program Site JA Not reported SL185704255 Regional Board Aquifer used for drinking water supply cern: Not reported

tetracholoroethene (PCE) in an aboveground storage tank at the

S103624220

N/A

DUMITTRAS USED TIRE HAULER (Continued)

S103624220

northern section of the property. Soil and soil vapor surveys in 1996 indicated the presence of PCE. Several monitoring wells were installed in 1996 and showed PCE in the underlying groundwater. In 1998 a vapor extraction system was installed and ran until 2004. The extracted soil vapor is treated using two 2500-pound activated carbon vessels to remove the VOCs. Through subsequent testing a series of groundwater monitoring wells have been installed and continue to be monitored quarterly. Four new offsite SVE wells were installed during late 2008. An SVE system is currenlty extracting soil vapors from five vapor extraction wells located near the highest concentrations of PCE in groundwater and soil. This is located just downgradient of the site. Investigation to assess the lateral and vertical extent of impacts to groundwater is ongoing. A remediation action plan and Report of Waste Discharge has been submitted for insitu biodegration of solvents in groundwater. Waste Discharge Requirements are currently being prepared.

Click here to access the California GeoTracker records for this facility:

CUPA FRESNO: Region: Facility ID: Cross Street: APM Number: CERS Id: SWIS Number: GIS Latitude: GIS Longitude: Program Element:	FRESNO FA0270011 FRESNO 467-030-17 Not reported Not reported Not reported Not reported WASTE TIRE FACILITY
Region:	FRESNO
Facility ID:	FA0272813
Cross Street:	FRESNO
APM Number:	467-030-17
CERS Id:	Not reported
SWIS Number:	Not reported
GIS Latitude:	Not reported
GIS Longitude:	Not reported
Program Element:	HAZ MAT DISCLOSURE-BELOW REPORTING QUANTITY
Region:	FRESNO
Facility ID:	FA0169672
Cross Street:	FRESNO
APM Number:	467-030-17
CERS Id:	Not reported
SWIS Number:	Not reported
GIS Latitude:	Not reported
GIS Longitude:	Not reported
Program Element:	UST REMOVAL/CLOSURE W/1 TANK
Region:	FRESNO
Facility ID:	FA0169672
Cross Street:	FRESNO
APM Number:	467-030-17
CERS Id:	Not reported
SWIS Number:	Not reported
GIS Latitude:	Not reported

Database(s) EPA ID

EDR ID Number EPA ID Number

DUMITTRAS USED TIRE HAULER (Continued)

GIS Longitude:	Not reported
Program Element:	CONTAMINATED SITE - MISC/RWQCB LEAD

ENVIROSTOR:

ENVIR	OSTOR:			
Site	Туре:	Corr	ective Action	
Site	Type Detailed:	Corr	ective Action	
Acre	S:	0		
NPL	:	NO		
Reg	ulatory Agencies:	NON	NE SPECIFIED	
Lead	Agency:	NON	NE SPECIFIED	
	ram Manager:	Not	reported	
	ervisor:		erred - Not Assigned	
•	ion Branch:		Joaquin & Legacy Landfills	
	lity ID:		01397	
	Code:		reported	
	ende:	31	reperted	
Sena		14		
	cial Program:		reported	
Statu	-		active	
	us Date:		1/2008	
	ricted Use:	NO	1/2008	
			NE SPECIFIED	
	Mgmt. Req.:			
Fund			reported	
Latit			3284	
	jitude:		0.7957	
APN	-			
	Use:			
	ntial COC:			
	irmed COC:			
	ntial Description:	NOP	NE SPECIFIED	
	Name:		CAD047384185	
	s Type:		EPA Identification Number	
	Name:		110002334796	
	з Туре:		EPA (FRS #)	
	Name:		80001397	
Alias	з Туре:		Envirostor ID Number	
Comple	eted Info:			
•	pleted Area Name:		Not reported	
	pleted Sub Area Nar	no.	Not reported	
	pleted Document Ty		Not reported	
	pleted Date:	pe.	Not reported	
	ments:		Not reported	
Com	mento.		Not reported	
Eutu	re Area Name:		Not reported	
	re Sub Area Name:		Not reported	
			Not reported	
	re Document Type:		Not reported	
	re Due Date:		Not reported	
	edule Area Name:	. .	Not reported	
	edule Sub Area Name		Not reported	
	edule Document Type	9:	Not reported	
	edule Due Date:		Not reported	
Sche	edule Revised Date:		Not reported	

Database(s)

EDR ID Number EPA ID Number

AR206 West	PG&E GAS PLANT FRESNO 32 NW COR N THORNE AVE& BUT		CERCLIS FINDS	1003878932 CAD981415979
1/4-1/2	FRESNO, CA 93706			
0.405 mi. 2141 ft.	Site 1 of 4 in cluster AR			
Deletive	CERCLIS:			
Relative: Lower	Site ID:	0902397		
201101	EPA ID:	CAD981415979		
Actual:	Facility County:	FRESNO		
287 ft.	Short Name:	PG&E GAS PLANT FRESNO 325		
	Congressional District:	15		
	IFMS ID:	Not reported		
	SMSA Number:	2840		
	USGC Hydro Unit:	18030012		
	Federal Facility:	Not a Federal Facility		
	DMNSN Number: Site Orphan Flag:	0.00000 N		
	RCRA ID:	Not reported		
	USGS Quadrangle:	Not reported		
	Site Init By Prog:	Not reported		
	NFRAP Flag:	Not reported		
	Parent ID:	Not reported		
	RST Code:	Not reported		
	EPA Region:	09		
	Classification:	Not reported		
	Site Settings Code:	Not reported		
	NPL Status:	Not on the NPL		
	DMNSN Unit Code: RBRAC Code:	Not reported		
	RResp Fed Agency Code:	Not reported Not reported		
	Non NPL Status:	Other Cleanup Activity: State-Lead Cleanup		
	Non NPL Status Date:	12/13/01		
	Site Fips Code:	06019		
	CC Concurrence Date:	/ /		
	CC Concurrence FY:	Not reported		
	Alias EPA ID:	Not reported		
	Site FUDS Flag:	Not reported		
	CERCLIS Site Contact Name(s	s):		
	Contact ID:	9271184.00000		
	Contact Name:	Karen Jurist		
	Contact Tel:	(415) 972-3219		
	Contact Title:	Site Assessment Manager (SAM)		
	Contact Email:	Not reported		
	Contact ID:	13003854.00000		
	Contact Name:	Leslie Ramirez		
	Contact Tel:	(415) 972-3978		
	Contact Title:	Site Assessment Manager (SAM)		
	Contact Email:	Not reported		
	Contact ID:	13003858.00000		
	Contact Name:	Sharon Murray		
	Contact Tel:	(415) 972-4250		
	Contact Title:	Site Assessment Manager (SAM)		
	Contact Email:	Not reported		
	Contact ID:	13004003.00000		

Database(s)

EDR ID Number EPA ID Number

PG&E GAS PLANT FRESNO 325 3 (Continued)

arl Brickner
lot reported
ite Assessment Manager (SAM)
lot reported
j

CERCLIS Site Alias	Name(s):
Alias ID:	101
Alias Name:	PG&E FRESNO 2
Alias Address:	1131 G STREET
	FRESNO, CA 93706,
Alias ID:	101
Alias Comments:	Not reported
Site Description:	DTSC and PG &E signed ERAP order 11/03/98.

001 DISCOVERY

/ / 07/01/86 Not reported SITEWIDE Other Not reported Not reported

CERCLIS Assessment History:

Action Code:
Action:
Date Started:
Date Completed:
Priority Level:
Operable Unit:
Primary Responsibility:
Planning Status:
Urgency Indicator:
Action Anomaly:

Action Code:

Date Completed:

Priority Level:

Operable Unit: Primary Responsibility:

Planning Status:

Action Anomaly:

Urgency Indicator:

Action: Date Started: Not reported 001 PRELIMINARY ASSESSMENT / / 12/01/87 Low priority for further assessment SITEWIDE EPA Fund-Financed Not reported Not reported Not reported

Action Code: Action: Date Started: Date Completed: Priority Level: Operable Unit: Primary Responsibility: Planning Status: Urgency Indicator: Action Anomaly: 001 SITE INSPECTION / / 09/08/89 Low priority for further assessment SITEWIDE EPA Fund-Financed Not reported Not reported Not reported

Action Code: Action: Date Started: Date Completed: Priority Level: 001 SITE REASSESSMENT / / 06/27/01 Low priority for further assessment

Database(s)

EDR ID Number EPA ID Number

1003878932

Operable Unit:	SITEWIDE
Primary Responsibility:	State, Fund Financed
Planning Status:	Not reported
Urgency Indicator:	Not reported
Action Anomaly:	Not reported

FINDS:

Registry ID:

110013806596

Environmental Interest/Information System

CERCLIS (Comprehensive Environmental Response, Compensation, and Liability Information System) is the Superfund database that is used to support management in all phases of the Superfund program. The system contains information on all aspects of hazardous waste sites, including an inventory of sites, planned and actual site activities, and financial information.

AR207 West 1/4-1/2 0.405 mi.	PG AND E MANUFACTURED (BLOCK OF F,G, FRESNO AND FRESNO, CA 93700		EDR MGP	1008407681 N/A
2141 ft.	Site 2 of 4 in cluster AR			
Relative: Lower	Manufactured Gas Plants: N	o additional information available		
Actual: 287 ft.				
AR208 West 1/4-1/2 0.405 mi. 2141 ft.	PG&E GAS PLANT FRESNO 3 F/MARIPOSA BET F G FRESN FRESNO, CA 93706 Site 3 of 4 in cluster AR		CERCLIS FINDS	1000196845 CAD981415912
2141 ft. Relative: Lower Actual: 287 ft.	CERCLIS: Site ID: EPA ID: Facility County: Short Name: Congressional District: IFMS ID: SMSA Number: USGC Hydro Unit: Federal Facility: DMNSN Number: Site Orphan Flag: RCRA ID: USGS Quadrangle: Site Init By Prog: NFRAP Flag: Parent ID: RST Code: EPA Region:	0902393 CAD981415912 FRESNO PG&E GAS PLANT FRESNO 325 15 Not reported 2840 18030012 Not a Federal Facility 0.00000 N Not reported Not reported		

Database(s)

EDR ID Number EPA ID Number

PG&E GAS PLANT FRESNO 325 3A (Continued)

Classification:	Not reported
Site Settings Code:	Not reported
NPL Status:	Not on the NPL
DMNSN Unit Code:	Not reported
RBRAC Code:	Not reported
RResp Fed Agency Code:	Not reported
Non NPL Status:	Other Cleanup Activity: State-Lead Cleanup
Non NPL Status Date:	10/13/00
Site Fips Code:	06019
CC Concurrence Date:	/ /
CC Concurrence FY:	
Alias EPA ID:	Not reported
Site FUDS Flag:	Not reported Not reported
Sile FODS Flag.	Not reported
CERCLIS Site Contact Name(s	;):
Contact ID:	9271184.00000
Contact Name:	Karen Jurist
Contact Tel:	(415) 972-3219
Contact Title:	Site Assessment Manager (SAM)
Contact Email:	Not reported
Contact ID:	13003854.00000
Contact Name:	Leslie Ramirez
Contact Tel:	(415) 972-3978
Contact Title:	Site Assessment Manager (SAM)
Contact Email:	Not reported
Contact ID:	13003858.00000
Contact Name:	Sharon Murray
Contact Tel:	(415) 972-4250
Contact Title:	Site Assessment Manager (SAM)
Contact Email:	Not reported
Contact ID:	13004003.00000
Contact Name:	Carl Brickner
Contact Tel:	Not reported
Contact Title:	Site Assessment Manager (SAM)
Contact Email:	Not reported
Alias Comments:	Not reported
	is working with PG&E under itsVoluntary Cleanup Program on the G
	bstation site which is adjacent to this site. DTSC will be discussing
this site w	ith PG&E in the near future to determine what actions need to be
undertake	en at this site. Memo from DTSC stating their involvement with this
site in rec	ords center (May 2007).
CERCLIS Assessment History	

CERCLIS Assessment History:

Action Code:	001
Action:	DISCOVERY
Date Started:	//
Date Completed:	07/01/86
Priority Level:	Not reported
Operable Unit:	SITEWIDE
Primary Responsibility:	EPA Fund-Financed
Planning Status:	Not reported
Urgency Indicator:	Not reported

Database(s)

EDR ID Number EPA ID Number

PG&E GAS PLANT FRESNO 325 3A (Continued)

Action Anomaly:	Not reported

Action Code:00Action:PFDate Started:/ /Date Completed:12Priority Level:LoOperable Unit:SIPrimary Responsibility:EFPlanning Status:NoUrgency Indicator:NoAction Anomaly:No

001 PRELIMINARY ASSESSMENT / / 12/01/87 Low priority for further assessment SITEWIDE EPA Fund-Financed Not reported Not reported Not reported

Action Code:	001
Action:	SITE INSPECTION
Date Started:	/ /
Date Completed:	09/08/89
Priority Level:	Low priority for further assessment
Operable Unit:	SITEWIDE
Primary Responsibility:	EPA Fund-Financed
Planning Status:	Not reported
Urgency Indicator:	Not reported
Action Anomaly:	Not reported

FINDS:

Registry ID:

110009268265

Environmental Interest/Information System

CERCLIS (Comprehensive Environmental Response, Compensation, and Liability Information System) is the Superfund database that is used to support management in all phases of the Superfund program. The system contains information on all aspects of hazardous waste sites, including an inventory of sites, planned and actual site activities, and financial information.

AR209PG & E FRESNO 2WestFRESNO & TULARE STREET1/4-1/2FRESNO, CA 937060.405 mi.2141 ft.2141 ft.Site 4 of 4 in cluster AR

Relative:	CERCLIS:	
Lower	Site ID:	0904605
	EPA ID:	CAD983650102
Actual:	Facility County:	FRESNO
287 ft.	Short Name:	PG & E FRESNO 2
	Congressional District:	15
	IFMS ID:	Not reported
	SMSA Number:	2840
	USGC Hydro Unit:	18030012
	Federal Facility:	Not a Federal Facility
	DMNSN Number:	0.00000

CERCLIS 1000708997 FINDS CAD983650102

TC3603526.2s Page 180

Database(s)

EDR ID Number EPA ID Number

PG & E FRESNO 2 (Continued)

Site Orphan Flag: Ν RCRA ID: Not reported USGS Quadrangle: Not reported Site Init By Prog: Not reported NFRAP Flag: Not reported Parent ID: Not reported RST Code: Not reported EPA Region: 09 Classification: Not reported Site Settings Code: Not reported NPL Status: Not on the NPL DMNSN Unit Code: Not reported **RBRAC Code:** Not reported RResp Fed Agency Code: Not reported Non NPL Status: Other Cleanup Activity: State-Lead Cleanup Non NPL Status Date: 04/05/07 Site Fips Code: 06019 CC Concurrence Date: 11 CC Concurrence FY: Not reported Alias EPA ID: Not reported Site FUDS Flag: Not reported CERCLIS Site Contact Name(s): Contact ID: 9271184.00000 Contact Name: Karen Jurist Contact Tel: (415) 972-3219 Contact Title: Site Assessment Manager (SAM) Contact Email: Not reported 13003854.00000 Contact ID: Contact Name: Leslie Ramirez Contact Tel: (415) 972-3978 Contact Title: Site Assessment Manager (SAM) Contact Email: Not reported 13003858.00000 Contact ID: Contact Name: Sharon Murray Contact Tel: (415) 972-4250 Contact Title: Site Assessment Manager (SAM) Contact Email: Not reported Contact ID: 13004003.00000 Contact Name: Carl Brickner Contact Tel: Not reported Site Assessment Manager (SAM) Contact Title: Contact Email: Not reported Alias Comments: Not reported Site Description: Not reported **CERCLIS** Assessment History: • ·· ~ . ~~ 4

Action Code:	001
Action:	DISCOVERY
Date Started:	/ /
Date Completed:	10/19/92
Priority Level:	Not reported

Database(s)

EDR ID Number EPA ID Number

PG & E FRESNO 2 (Continued)

Operable Unit: Primary Responsibility: Planning Status: Urgency Indicator: Action Anomaly:	SITEWIDE EPA Fund-Financed Not reported Not reported
Action Anomaly:	Not reported

Action Code:	001
Action:	PRELIMINARY ASSESSMENT
Date Started:	01/15/01
Date Completed:	06/06/01
Priority Level:	Higher priority for further assessment
Operable Unit:	SITEWIDE
Primary Responsibility:	State, Fund Financed
Planning Status:	Not reported
Urgency Indicator:	Not reported
Action Anomaly:	Not reported

FINDS:

Registry ID:

110009268906

Environmental Interest/Information System

CERCLIS (Comprehensive Environmental Response, Compensation, and Liability Information System) is the Superfund database that is used to support management in all phases of the Superfund program. The system contains information on all aspects of hazardous waste sites, including an inventory of sites, planned and actual site activities, and financial information.

210 SSE 1/4-1/2 0.412 mi. 2175 ft.	KALASHIAN PACKING CO. 401 H ST FRESNO, CA 93721		HIST CORTESE LUST CUPA Listings	S101294500 N/A
Relative: Higher Actual: 295 ft.	CORTESE: Region: Facility County Code: Reg By: Reg Id:	CORTESE 10 LTNKA 5T10000401		
	LUST: Region: Global ld: Latitude: Longitude: Case Type: Status: Status Date: Lead Agency: Case Worker: Local Agency: RB Case Number: LOC Case Number:	STATE T0601900392 36.7264947 -119.7856904 LUST Cleanup Site Completed - Case Closed 06/26/2008 CENTRAL VALLEY RWQCB (REGION 5F) JDW FRESNO COUNTY 5T10000401 FA0268242		

Database(s)

EDR ID Number EPA ID Number

KALASHIAN PACKING CO. (Continued)

Contact:

File Location:	Regional Board
Potential Media Affect:	Under Investigation
Potential Contaminants of Concern:	Gasoline
Site History:	Not reported

Click here to access the California GeoTracker records for this facility:

Global Id: T0601900392 Contact Type: **Regional Board Caseworker** Contact Name: JOHN WHITING CENTRAL VALLEY RWQCB (REGION 5F) Organization Name: Address: 1685 E STREET FRESNO City: Email: jwhiting@waterboards.ca.gov Phone Number: Not reported Regulatory Activities: Global Id: T0601900392 Action Type: RESPONSE Date: 07/01/2008 Action: Preliminary Site Assessment Report Global Id: T0601900392 ENFORCEMENT Action Type: 04/01/2008 Date: Action: Staff Letter T0601900392 Global Id: Action Type: Other 01/01/1950 Date: Action: Leak Reported T0601900392 Global Id: RESPONSE Action Type: 03/28/2008 Date: Action: Preliminary Site Assessment Workplan Global Id: T0601900392 RESPONSE Action Type: Date: 02/11/2008 Action: Other Report / Document Global Id: T0601900392 RESPONSE Action Type: Date: 03/28/2008 Action: Soil and Water Investigation Workplan T0601900392 Global Id: Action Type: ENFORCEMENT Date: 06/26/2008 Action: Closure/No Further Action Letter Global Id: T0601900392 Action Type: ENFORCEMENT Date: 10/09/2007 Action: Staff Letter

Database(s)

EDR ID Number **EPA ID Number**

KALASHIAN PACKING CO. (Continued)

Global Id:

Date:

Date:

Date:

Date: Action:

Date:

Date:

Action:

Region:

Global Id:

Latitude:

Status:

Action:

Global Id:

Action:

Global Id:

Global Id:

Action:

Global Id:

Action:

Global Id:

T0601900392 ENFORCEMENT Action Type: 06/26/2008 LOP Case Closure Summary to RB T0601900392 ENFORCEMENT Action Type: 09/12/2007 Referral to Regional Board T0601900392 Action Type: ENFORCEMENT 09/20/2007 File review T0601900392 Action Type: Other 01/01/1950 Leak Discovery T0601900392 Action Type: ENFORCEMENT 07/19/2007 Technical Correspondence / Assistance / Other T0601900392 Action Type: Other 01/01/1950 Leak Stopped STATE T10000001126 36.7262099711195 Longitude: -119.786199331284 LUST Cleanup Site Case Type: Completed - Case Closed Status Date: 06/09/2009 CENTRAL VALLEY RWQCB (REGION 5F) Lead Agency: Case Worker: JDW Local Agency: FRESNO COUNTY **RB** Case Number: 5T10000886 LOC Case Number: FA0268242 File Location: **Regional Board** Potential Media Affect: Soil Potential Contaminants of Concern: Diesel, Heating Oil / Fuel Oil Site History: This is the second underground storage tank (UST) found and removed from the former Kalashian Packing Company site. This second UST was removed under permit from the County of Fresno Department of Public Health on April 8, 2009. Sample Results from beneath the UST indicated that an unauthorized release of diesel, and oil and grease petroleum hydrocarbons occurred. Jurisdiction for cleanup oversight belongs with the Regional Water Quality Control Board, Central Valley Region Fresno. The case will be referred the the Board as soon as

> possible for further action. Case referred. Impacted soil removed during UST removal. Very low concentrations in samples collected below UST, unlikely to threaten human health and the environment.

S101294500

TC3603526.2s Page 184

Database(s)

EDR ID Number EPA ID Number

KALASHIAN PACKING CO. (Continued)

Contact:

Case closed.

Click here to access the California GeoTracker records for this facility:

T10000001126 Global Id: Regional Board Caseworker Contact Type: Contact Name: JOHN WHITING Organization Name: CENTRAL VALLEY RWQCB (REGION 5F) Address: 1685 E STREET City: FRESNO Email: jwhiting@waterboards.ca.gov Phone Number: Not reported **Regulatory Activities:** Global Id: T10000001126 Action Type: ENFORCEMENT 04/08/2009 Date: Action: Site Visit / Inspection / Sampling Global Id: T10000001126 ENFORCEMENT Action Type: Date: 05/26/2009 Action: Referral to Regional Board Global Id: T10000001126 Action Type: ENFORCEMENT Date: 06/08/2009 Closure/No Further Action Letter Action: Global Id: T10000001126 Action Type: ENFORCEMENT Date: 05/21/2009 Action: Unauthorized Release Form Global Id: T10000001126 Action Type: ENFORCEMENT Date: 05/27/2009 Action: File review T10000001126 Global Id: Action Type: Other Date: 01/01/1950 Action: Leak Reported Global Id: T10000001126 Action Type: Other 01/01/1950 Date: Action: Leak Stopped T10000001126 Global Id: Action Type: RESPONSE 04/28/2009 Date: Action: Soil and Water Investigation Report Global Id: T1000001126 Action Type: Other

Database(s)

EDR ID Number EPA ID Number

Date: Action:	01/01/1950 Leak Discovery	
LUST REG 5:		
Region:	5	
Status:	Case Closed	
Case Number:	5T10000401	
Case Type:	Undefined	
Substance:	GASOLINE	
Staff Initials:	JDW Regional	
Lead Agency: Program:	Regional LUST	
MTBE Code:	N/A	
CUPA FRESNO:		
Region:	FRESNO	
Facility ID:	FA0270516	
Cross Street:	SAN BENITO	
APM Number:	467-050-16U	
CERS Id:	Not reported	
SWIS Number:	Not reported	
GIS Latitude: GIS Longitude:	Not reported Not reported	
Program Element		
-		
Region:	FRESNO	
Facility ID:	FA0270516	
Cross Street: APM Number:	SAN BENITO 467-050-16U	
CERS Id:	Not reported	
SWIS Number:	Not reported	
GIS Latitude:	Not reported	
GIS Longitude:	Not reported	
Program Element	HAZ MAT DISCLOSURE/CLOSED SITE	
Region:	FRESNO	
Facility ID: Cross Street:	FA0268242 SAN BENITO	
APM Number:	467-050-16U	
CERS Id:	Not reported	
SWIS Number:	Not reported	
GIS Latitude:	Not reported	
GIS Longitude:	Not reported	
Program Element	UST REMOVAL/CLOSURE W/2 TANKS	
Region:	FRESNO	
Facility ID: Cross Street:	FA0268242 SAN BENITO	
APM Number:	467-050-16U	
CERS Id:	Not reported	
SWIS Number:	Not reported	
GIS Latitude:	Not reported	
GIS Longitude:	Not reported	
Program Element		

Map ID			MAP FINDINGS			
Direction Distance Elevation	Site			Dat	abase(s)	EDR ID Number EPA ID Number
	KALASHIAN PACKING C Region: Facility ID: Cross Street: APM Number: CERS Id: SWIS Number: GIS Latitude: GIS Longitude: Program Element:	FRES FA02 SAN 467-0 Not re Not re Not re		CTION		S101294500
AS211 ESE 1/4-1/2 0.417 mi. 2203 ft.	FIRE DEPT HEADQUART 450 M ST FRESNO, CA 93706 Site 1 of 2 in cluster AS	ERS			LUST	U003788409 N/A
Relative: Higher Actual: 292 ft.	Case Number: 5T Case Type: So Substance: GA Staff Initials: WV Lead Agency: Re Program: LU					
AS212 ESE 1/4-1/2 0.417 mi. 2203 ft.	FIRE DEPARTMENT HEADQUARTERS 450 M ST FRESNO, CA 93721 Site 2 of 2 in cluster AS			CA CUPA	ORTESE LUST FID UST Listings EPS UST	S101622172 N/A
Relative: Higher	CORTESE: Region:	COR	TESE			
Actual: 292 ft.	Facility County Code: Reg By: Reg Id:	LTNK	(A 000123			
	LUST: Region: Global ld: Latitude: Longitude: Case Type: Status: Status Date: Lead Agency: Case Worker: Local Agency: RB Case Number: File Location: Potential Media Affect Potential Contaminant Site History:		STATE T0601900121 36.7310443 -119.7813302 LUST Cleanup Site Completed - Case Closed 03/26/2010 CENTRAL VALLEY RWQCB (REGION 5F) WWG FRESNO COUNTY 5T10000123 FA0269414 Not reported Soil Gasoline Not reported			

Database(s)

EDR ID Number EPA ID Number

FIRE DEPARTMENT HEADQUARTERS (Continued)

S101622172

Click here to access the California GeoTracker records for this facility:

Contact: Global Id: T0601900121 Regional Board Caseworker Contact Type: Contact Name: WARREN GROSS Organization Name: CENTRAL VALLEY RWQCB (REGION 5F) Address: 1685 E STREET City: FRESNO Email: wgross@waterboards.ca.gov Phone Number: Not reported Global Id: T0601900121 Local Agency Caseworker Contact Type: Contact Name: STEVEN T RHODES Organization Name: FRESNO COUNTY P O BOX 11867 Address: City: FRESNO Email: srhodes@co.fresno.ca.us Phone Number: Not reported **Regulatory Activities:** Global Id: T0601900121 Action Type: ENFORCEMENT Date: 09/30/2004 Action: * Referral to Regional Board or Another State Agency T0601900121 Global Id: ENFORCEMENT Action Type: 06/17/2005 Date: Action: Warning Letter Global Id: T0601900121 ENFORCEMENT Action Type: 03/13/2006 Date: Action: * Historical Enforcement Global Id: T0601900121 ENFORCEMENT Action Type: Date: 07/18/2006 Action: Warning Letter Global Id: T0601900121 ENFORCEMENT Action Type: Date: 12/01/2009 Action: Staff Letter T0601900121 Global Id: Action Type: ENFORCEMENT Date: 02/17/2010 Action: Staff Letter Global Id: T0601900121 Action Type: ENFORCEMENT Date: 03/26/2010 Action: Closure/No Further Action Letter

Database(s)

EDR ID Number EPA ID Number

FIRE DEPARTMENT HEADQUARTERS (Continued)

Global Id: Action Type: Date: Action: Global Id: Action Type:

T0601900121 ENFORCEMENT 08/09/2005 * Verbal Communication T0601900121 ENFORCEMENT 03/04/2009 File review T0601900121 RESPONSE 03/17/2006 Other Report / Document T0601900121 RESPONSE 02/01/2010 Site Assessment Report T0601900121 ENFORCEMENT 10/19/2004 Staff Letter T0601900121 ENFORCEMENT 04/06/2009 Staff Letter T0601900121 ENFORCEMENT 06/10/2009 Staff Letter T0601900121 Other 01/01/1950 Leak Reported T0601900121 RESPONSE 08/25/2006 Other Workplan T0601900121 RESPONSE 12/10/2004 Other Report / Document T0601900121 ENFORCEMENT 06/22/2009 Technical Correspondence / Assistance / Other

T0601900121 ENFORCEMENT

Database(s)

EDR ID Number EPA ID Number

FIRE DEPARTMENT HEADQUARTERS	(Continued)
Date:	02/07/2005
Action:	* Verbal Communication
Global Id:	T0601900121
Action Type:	ENFORCEMENT
Date:	10/16/2006
Action:	Staff Letter
Global Id:	T0601900121
Action Type:	RESPONSE
Date:	12/15/2006
Action:	Preliminary Site Assessment Report
Global Id:	T0601900121
Action Type:	RESPONSE
Date:	12/15/2006
Action:	Other Report / Document
Global Id:	T0601900121
Action Type:	RESPONSE
Date:	07/01/2005
Action:	Other Report / Document
Global Id:	T0601900121
Action Type:	RESPONSE
Date:	06/03/2009
Action:	Other Report / Document
Global Id:	T0601900121
Action Type:	RESPONSE
Date:	09/14/2009
Action:	Site Assessment Report
Global Id:	T0601900121
Action Type:	ENFORCEMENT
Date:	10/08/2009
Action:	Staff Letter
Global Id:	T0601900121
Action Type:	RESPONSE
Date:	11/24/2009
Action:	Other Workplan
Global Id:	T0601900121
Action Type:	ENFORCEMENT
Date:	04/18/2005
Action:	* Verbal Communication
Global Id:	T0601900121
Action Type:	Other
Date:	01/01/1950
Action:	Leak Discovery
Global Id:	T0601900121
Action Type:	ENFORCEMENT
Date:	09/01/2005
Action:	* Verbal Communication

Database(s)

EDR ID Number EPA ID Number

FIRE DEPARTMENT HEADQUARTERS (Continued)

Global Id:	T0601900121
Action Type:	ENFORCEMENT
Date:	03/17/2006
Action:	* Historical Enforcement
Global Id:	T0601900121
Action Type:	Other
Date:	01/01/1950
Action:	Leak Stopped
Global Id:	T0601900121
Action Type:	RESPONSE
Date:	03/10/2010
Action:	Correspondence
CA FID UST: Facility ID: Regulated By: Regulated ID: Cortese Code: SIC Code: Facility Phone: Mail To: Mailing Address: Mailing Address 2: Mailing Address 2: Mailing City,St,Zip: Contact: Contact Phone: DUNs Number: NPDES Number: EPA ID: Comments: Status:	10000122 UTNKI 00006680 Not reported 2094881542 Not reported 450 M ST Not reported FRESNO 93721 Not reported Not reported Not reported Not reported Not reported Not reported Not reported Not reported Not reported Not reported Inactive
CUPA FRESNO: Region: Facility ID: Cross Street: APM Number: CERS Id: SWIS Number: GIS Latitude: GIS Longitude: Program Element:	FRESNO FA0269414 SANTA CLARA 468-223-20T Not reported Not reported Not reported Not reported UST REMOVAL/CLOSURE W/1 TANK
Region:	FRESNO
Facility ID:	FA0269414
Cross Street:	SANTA CLARA
APM Number:	468-223-20T
CERS Id:	Not reported
SWIS Number:	Not reported
GIS Latitude:	Not reported
GIS Longitude:	Not reported
Program Element:	FORMER CONTAMINATED SITE/NO FURTHER ACTION

EDR ID Number Database(s)

EPA ID Number

S101622172

SWEEPS UST: Status: Comp Number: Number: Board Of Equalization: Referral Date: Action Date: Created Date: Tank Status: Owner Tank Id: Swrcb Tank Id: Actv Date: Capacity: Tank Use: Stg: Content:	Not reported 6680 Not reported Not reported Not reported Not reported Not reported Not reported 10-000-006680-000001 Not reported 550 M.V. FUEL PRODUCT REG LINI FADED
Stg: Content:	PRODUCT REG UNLEADED
Number Of Tanks:	1

AT213 FRANKS EXXON

AT214

wsw

1/4-1/2

0.459 mi. 2422 ft.

Relative:

Lower

Actual:

283 ft.

WSW	1060 E ST	
1/4-1/2	FRESNO, CA 93721	
0.459 mi.	o :	-
2422 ft.	Site 1 of 3 in cluster	41
Relative:	LUST REG 5:	
Lower	Region:	5
	Status:	Case Closed
Actual:	Case Number:	5T10000466
283 ft.	Case Type:	Soil only
	Substance:	GASOLINE
	Staff Initials:	DAM
	Lead Agency:	Local
	Program:	LUST
	MTBE Code:	N/A

FRANKS EXXON

FRESNO, CA 93706

Region:

Reg By:

Reg Id:

Site 2 of 3 in cluster AT CORTESE:

Facility County Code:

1060 E ST

LUST U003787287 N/A

	CA FID US
CORTESE	
10	
LTNKA	
5T10000466	

CA FID UST: 10002278 Facility ID: Regulated By: UTNKA Regulated ID: 00001983 Cortese Code: Not reported Not reported SIC Code: 2094869842 Facility Phone: Mail To: Not reported

HIST CORTESE S101581568 CA FID UST N/A

TC3603526.2s Page 192

Database(s)

EDR ID Number EPA ID Number

S101581568

FRANKS EXXON (Continued)

Mailing Address:	1060 E ST
Mailing Address 2:	Not reported
Mailing City,St,Zip:	FRESNO 93706
Contact:	Not reported
Contact Phone:	Not reported
DUNs Number:	Not reported
NPDES Number:	Not reported
EPA ID:	Not reported
Comments:	Not reported
Status:	Active

AT215 KURATA'S AUTOMOTIVE SERVICES WSW 1060 E ST

WSW 1/4-1/2 0.459 mi.	1060 E ST FRESNO, CA 93706		CU
2422 ft.	Site 3 of 3 in cluster AT		
Relative: Lower Actual: 283 ft.	LUST: Region: Global ld: Latitude: Longitude: Case Type: Status: Status Date: Lead Agency: Case Worker: Local Agency: RB Case Number: LOC Case Number: File Location: Potential Media Affect: Potential Contaminants of Concern: Site History:	STATE T0601900453 36.730782 -119.796595 LUST Cleanup Site Completed - Case Closed 06/21/1996 FRESNO COUNTY STR FRESNO COUNTY 5T10000466 FA0169336 Not reported Soil Gasoline Not reported	
	Click here to access the California G		
	Contact: Global Id: Contact Type: Contact Name: Organization Name: Address: City: Email: Phone Number:	T0601900453 Local Agency Caseworker STEVEN T RHODES FRESNO COUNTY P O BOX 11867 FRESNO srhodes@co.fresno.ca.us Not reported	
	Regulatory Activities: Global Id: Action Type: Date: Action:	T0601900453 Other 01/01/1950 Leak Reported	
	Global Id: Action Type: Date: Action:	T0601900453 Other 01/01/1950 Leak Discovery	

LUST S105870358 CUPA Listings N/A

Database(s)

EDR ID Number EPA ID Number

Global Id:	T0601900453	
Action Type:	Other	
Date:	01/01/1950	
Action:	Leak Stopped	
UPA FRESNO:		
Region:	FRESNO	
Facility ID:	FA0169336	
Cross Street:	Not reported	
APM Number:	Not reported	
CERS Id:	Not reported	
SWIS Number:	Not reported	
GIS Latitude:	Not reported	
GIS Longitude:	Not reported	
Program Element:	UST REMOVAL/CLOSURE W/4 TANKS	
Region:	FRESNO	
Facility ID:	FA0169336	
Cross Street:	Not reported	
APM Number:	Not reported	
CERS Id:	Not reported	
SWIS Number:	Not reported	
GIS Latitude:	Not reported	
GIS Longitude:	Not reported	
Program Element:	FORMER CONTAMINATED SITE/NO FURTHER ACTION	
Region:	FRESNO	
Facility ID:	FA0169336	
Cross Street:	Not reported	
APM Number:	Not reported	
CERS Id:	Not reported	
SWIS Number:	Not reported	
GIS Latitude:	Not reported	
GIS Longitude:	Not reported	
Program Element:	AUTO REPAIR/MAINTENANCE MODEL PLAN	
Region:	FRESNO	
Facility ID:	FA0169336	
Cross Street:	Not reported	
APM Number:	Not reported	
CERS Id:	Not reported	
SWIS Number:	Not reported	
GIS Latitude:	Not reported	
GIS Longitude:	Not reported	
Program Element:	HAZARDOUS WASTE GENERATOR (SQG)	

Relative: LUST REG 5: Higher Region: 5 Status: Case Closed Actual: Case Number: 5T10000029 291 ft. Case Number: 5T10000029

LUST S101581299 CA FID UST N/A SWEEPS UST

TC3603526.2s Page 194

Database(s)

EDR ID Number EPA ID Number

S101581299

FRESNO CO EMPLOTE	ES CREDIT ON (Continued)
Substance: C Staff Initials: C Lead Agency: F Program: L	Soil only GASOLINE DAM Regional UST I/A
CA FID UST: Facility ID: Regulated By: Regulated ID: Cortese Code: SIC Code: Facility Phone: Mail To: Mailing Address: Mailing Address 2: Mailing Address 2: Mailing City,St,Zip: Contact: Contact Phone: DUNs Number: NPDES Number: EPA ID: Comments: Status:	10000055 UTNKA Not reported Not reported Not reported Not reported 4979 E UNIVERSITY Not reported FRESNO 93703 Not reported Not reported Not reported Not reported Not reported Not reported Not reported Not reported Not reported Not reported Active
SWEEPS UST: Status: Comp Number: Number: Board Of Equalizati Referral Date: Action Date: Created Date: Tank Status: Owner Tank Id: Swrcb Tank Id: Actv Date: Capacity: Tank Use: Stg: Content: Number Of Tanks:	Active 129 1 Not reported 02-09-89 02-09-89 02-09-89 A Not reported 10-000-000129-000001 02-09-89 550 M.V. FUEL P LEADED 2
Status: Comp Number: Number: Board Of Equalizati Referral Date: Action Date: Created Date: Tank Status: Owner Tank Id: Swrcb Tank Id: Actv Date: Capacity:	Active 129 1 Not reported 02-09-89 02-09-89 02-09-89 A Not reported 10-000-000129-000002 02-09-89 550

FRESNO CO EMPLOYEES CREDIT UN (Continued)

TC3603526.2s Page 195

Map ID Direction Distance Elevation	Site	MAP FINDINGS	atabase(s)	EDR ID Number EPA ID Number
	Stg: Content:	REDIT UN (Continued) M.V. FUEL P LEADED Not reported	_	S101581299
AU217 NNW 1/4-1/2 0.469 mi. 2478 ft.	FRESNO COUNTY CREDIT U 2211 MERCED ST FRESNO, CA 93721 Site 2 of 5 in cluster AU	JNION CER	C-NFRAP	1003879054 CAD982358509
Relative: Higher Actual: 291 ft.	CERC-NFRAP: Site ID: Federal Facility: NPL Status: Non NPL Status:	0902561 Not a Federal Facility Not on the NPL NFRAP-Site does not qualify for the NPL based on existing info	ormation	
	CERCLIS-NFRAP Site Con Contact Sequence ID: Person ID: Contact Sequence ID: Person ID: Contact Sequence ID: Person ID: Contact Sequence ID: Person ID: CERCLIS-NFRAP Assessm Action: Date Started:	13054505.00000 9271184.00000 13288392.00000 13003854.00000 13293987.00000 13003858.00000 13299845.00000 13004003.00000		
	Date Started: Date Completed: Priority Level: Action: Date Started: Date Completed: Priority Level: Action: Date Started: Date Completed: Priority Level:	 // 11/01/87 Not reported ARCHIVE SITE // 11/10/88 Not reported PRELIMINARY ASSESSMENT // 11/10/88 NFRAP-Site does not qualify for the NPL based on existing info 	ormation	

Map ID		MAP FINDINGS		
Direction Distance	Ц			EDR ID Number
Elevation	Site		Database(s)	EPA ID Number
AU218 NNW 1/4-1/2 0.469 mi.	FRESNO CO. CREDIT UNION 2211 MERCED FRESNO, CA 93721		HIST CORTESE	1000383640 N/A
2478 ft.	Site 3 of 5 in cluster AU			
Relative: Higher	CORTESE: Region: COR Facility County Code: 10	TESE		
Actual: 291 ft.	Reg By: LTN			
291 ft.	Reg Id: 5T10	0000029		
AU219	FRESNO COUNTY EMPLOYEE CREDIT	UNION SITE	LUST	S104870182
NNW 1/4-1/2	2211 MERCED STREET FRESNO, CA 93721		CUPA Listings ENVIROSTOR	N/A
0.469 mi.				
2478 ft.	Site 4 of 5 in cluster AU			
Relative: Higher	LUST: Region:	STATE		
U U	Global Id:	T0601900028		
Actual: 291 ft.	Latitude: Longitude:	36.7384592 -119.7912927		
	Case Type:	LUST Cleanup Site		
	Status:	Completed - Case Closed		
	Status Date:	05/28/2002		
	Lead Agency:	CENTRAL VALLEY RWQCB (REGION 5F)		
	Case Worker: Local Agency:	DAM FRESNO COUNTY		
	RB Case Number:	5T10000029		
	LOC Case Number:	FA0267531		
	File Location:	Regional Board		
	Potential Media Affect:	Soil		
	Potential Contaminants of Concern:			
	Site History:	Not reported		
	Click here to access the California	GeoTracker records for this facility:		
	Contact:			
	Global Id:	T0601900028		
	Contact Type: Contact Name:	Local Agency Caseworker STEVEN T RHODES		
	Organization Name:	FRESNO COUNTY		
	Address:	P O BOX 11867		
	City:	FRESNO		
	Email: Phone Number:	srhodes@co.fresno.ca.us		
	Filone Number.	Not reported		
	Regulatory Activities:			
	Global Id:	T0601900028		
	Action Type:	ENFORCEMENT		
	Date: Action:	05/28/2002 Closure/No Further Action Letter		
	AGIOI.			
	Global Id:	T0601900028		
	Action Type: Date:	Other 01/01/1950		
	Action:	Leak Reported		
	Global Id:	T0601900028		

EDR ID Number Database(s)

EPA ID Number

S104870182

FRESNO COUNTY EMPLOY	EE CREDIT UNION SITE (Continued)
Action Type:	Other
Date:	01/01/1950
Action:	Leak Discovery
CUPA FRESNO:	555010
Region:	FRESNO
Facility ID:	FA0267531
Cross Street: APM Number:	Not reported
CERS Id:	Not reported
SWIS Number:	Not reported
GIS Latitude:	Not reported Not reported
GIS Longitude:	Not reported
Program Element:	FORMER CONTAMINATED SITE/NO FURTHER ACTION
ENVIROSTOR:	
Site Type:	Historical
Site Type Detailed:	* Historical
Acres:	Not reported
NPL:	NO DWOCD 5 Control Vollay
Regulatory Agencies:	RWQCB 5 - Central Valley
Lead Agency: Program Manager:	RWQCB 5 - Central Valley Not reported
Supervisor:	Referred - Not Assigned
Division Branch:	Cleanup Sacramento
Facility ID:	10550002
Site Code:	Not reported
Assembly:	31
Senate:	14
Special Program:	Not reported
Status:	Refer: RWQCB
Status Date:	11/29/1989
Restricted Use:	NO
Site Mgmt. Req.:	NONE SPECIFIED
Funding:	Not reported
Latitude:	36.73876
Longitude: APN:	-119.7913 NONE SPECIFIED
Past Use:	NONE SPECIFIED
Potential COC:	10009, 10097, 20012
Confirmed COC:	NONE SPECIFIED
Potential Description:	NONE SPECIFIED
Alias Name:	FRESNO COUNTY CREDIT UNION
Alias Type:	Alternate Name
Alias Name:	GASOLINE STATION 1940-1981
Alias Type:	Alternate Name
Alias Name:	CAD982358509
Alias Type:	EPA Identification Number
Alias Name:	100059
Alias Type:	Site Code - Historical
Alias Name:	P14043
Alias Type:	PCode
Alias Name:	10550002
Alias Type:	Envirostor ID Number

Map ID Direction		MAP FINDINGS		
Distance				EDR ID Number
Elevation	Site		Database(s)	EPA ID Number

S104870182

ſ

FRESNO COUNTY EMPLOYEE CREDIT UNION SITE (Continued)

	Completed Info: Completed Area Name: Completed Sub Area Name: Completed Document Type: Completed Date: Comments: Completed Area Name: Completed Sub Area Name: Completed Document Type: Completed Date:	PROJECT WIDE Not reported Site Screening 09/16/1988 SUBMIT TO EPA. EPA'S REVIEW OF DHS PRELIMINARY ASSESSMENT RECOMMENDS NO FURTHER ACTION UNDER CERCLA. SITE SCREENING DONE. CERCLA RECOMMENDATION NO FURTHER ACTION CURRENTLY ON STATE SUPERFUND. PROJECT WIDE Not reported Preliminary Assessment Report 09/25/1987
	Comments: Future Area Name: Future Sub Area Name: Future Document Type: Future Due Date: Schedule Area Name:	PRELIMINARY ASSESSMENT DONE. DHS RECOMMENDS A SITE INSPECTION AND HAZARD RANKING. Not reported Not reported Not reported Not reported Not reported Not reported
	Schedule Sub Area Name: Schedule Document Type: Schedule Due Date: Schedule Revised Date:	Not reported Not reported Not reported Not reported
AU220 NNW 1/4-1/2 0.469 mi. 2478 ft.	FRESNO COUNTY EMPLOYEES 2211 MERCED STREET FRESNO, CA 93721 Site 5 of 5 in cluster AU	CREDIT UNION SITE CA BOND EXP. PLAN S100833490 N/A
Relative: Higher Actual: 291 ft.	CA BOND EXP. PLAN: Reponsible Party: Project Revenue Source Com Project Revenue Source Add Project Revenue Source City Project Revenue Source Des	r: Not reported ,St,Zip: Not reported
	Site Description: Hazardous Waste Desc:	The site is presently owned by the Fresno County Credit Union and was previously a gasoline station. Five underground tanks were installed at the gas station by 1953. In December, 1981, a construction firm removed three tanks and the tanks were pressure tested. One tank failed to hold pressure and was disposed of as scrap metal. It is not known what became of the other two tanks. Soil samples taken indicate that the soils were contaminated with constituents, typically found in gasoline, down to a depth of 55 feet. Ground water was encountered at a depth of 75 feet. Soil borings from the site contained
	Threat To Public Health & En Site Activity Status:	 benzene, toluene, ethylbenzene, xylene, organic lead, and EDB. Water samples contained all these same contaminants with the exception of organic lead. v: Ground water beneath the site shows signs of contamination by constituents of gasoline. The ground water in this area, according to the Central Valley RWQCB, is of excellent quality and is used as the main source of drinking water. Twining Laboratories, Inc., prepared a report for Fresno County Employees Credit Union entitled "Preliminary Geotechnical Investigation, Gasoline Contamination Assessment, Proposed Credit Union Building". The report was dated

Map ID	
Direction	
Distance	
Elevation	Site

Database(s) EPA

EDR ID Number EPA ID Number

FRESNO COUNTY EMPLOYEES CREDIT UNION SITE (Continued) S100833490 May 28, 1985 and describes the field and laboratory investigation. 221 FORMER ICE HOUSE LUST S109348738 **CUPA Listings** ENE 702 P ST N/A 1/4-1/2 **FRESNO, CA 93721** 0.492 mi. 2597 ft. LUST: **Relative:** Region: STATE Higher Global Id: T1000000563 Actual: Latitude: 36.735822222222 293 ft. Longitude: -119.780888888889 Case Type: LUST Cleanup Site **Open - Site Assessment** Status: Status Date: 11/09/2009 Lead Agency: CENTRAL VALLEY RWQCB (REGION 5F) Case Worker: KDJ Local Agency: FRESNO COUNTY 5T10000875 **RB** Case Number: LOC Case Number: FA0280882 File Location: **Regional Board** Potential Media Affect: Indoor Air, Soil, Soil Vapor, Under Investigation Xylene, Diesel, Heating Oil / Fuel Oil Potential Contaminants of Concern: Site History: ON OCTOBER 9, 2008, A UST WAS UNCOVERED DURING BUILDING DEMOLITION AND REMODELING OPERATIONS APPROXIMATELY 127 FEET NORTHWEST OF MONO STREET AND APPROXIMATELY 42 FEET NORTHEAST OF P STREET. THE UST WAS CYLINDRICAL IN SHAPE WITH CONCRETE WALL AND BOTTOM CONSTRUCTION. SAMPLES WERE COLLECTED AT DEPTHS RANGING FROM AS SHALLOW AS 14 FEET AND AS DEEP AS 22 FEET BELOW SURFACE GRADE. BASED ON THE ANALYTICAL RESULTS FROM THE LABORATORY ANALYSES, SIGNIFICANT AMOUNTS OF DIESEL RANGE AND HEAVIER NON-DIESEL RANGE HYDROCARBONS APPEAR TO BE PRESENT UNDER THE FORMER UST LOCATION. Click here to access the California GeoTracker records for this facility: Contact: T1000000563 Global Id: Contact Type: Regional Board Caseworker Contact Name: KENNETH D. JONES Organization Name: CENTRAL VALLEY RWQCB (REGION 5F) Address: 1685 E STREET FRESNO City: Email: kjones@waterboards.ca.gov Phone Number: Not reported **Regulatory Activities:** Global Id: T1000000563 Action Type: ENFORCEMENT 01/16/2009 Date: Action: Staff Letter Global Id: T1000000563 Action Type: ENFORCEMENT Date: 05/30/2012 Action: Staff Letter Global Id: T1000000563 TC3603526.2s Page 200

Database(s)

EDR ID Number EPA ID Number

FORMER ICE HOUSE (Continued)

IMERICE HOUSE (Continued)	
Action Type:	ENFORCEMENT
Date:	10/11/2010
Action:	Staff Letter
Global Id:	T1000000563
Action Type:	ENFORCEMENT
Date:	06/09/2011
Action:	Staff Letter
Global Id:	T1000000563
Action Type:	ENFORCEMENT
Date:	05/05/2009
Action:	Staff Letter
Global Id:	T1000000563
Action Type:	Other
Date:	01/01/1950
Action:	Leak Reported
	Leak Reported
Global Id:	T1000000563
Action Type:	RESPONSE
Date:	05/20/2009
Action:	Preliminary Site Assessment Workplan
Addon.	r teininary ene Assessment Workplan
Global Id:	T1000000563
Action Type:	RESPONSE
Date:	03/23/2009
Action:	Other Report / Document
Global Id:	T1000000563
Action Type:	Other
Date:	01/01/1950
Action:	Leak Stopped
Global Id:	T1000000563
Action Type:	ENFORCEMENT
Date:	04/14/2010
Action:	Staff Letter
Global Id:	T1000000563
Action Type:	RESPONSE
Date:	04/26/2010
Action:	Other Report / Document
	T /0000000000
Global Id:	T1000000563
Action Type:	RESPONSE
Date:	09/03/2010
Action:	Site Assessment Report
Global Id:	T1000000563
Action Type:	RESPONSE
Date:	02/14/2011 Corrective Action Plan / Remedial Action Plan
Action:	Corrective Action Plan / Remedial Action Plan
Global Id:	T1000000563
Action Type:	RESPONSE
V 1	
Date:	11/13/2008

S109348738

EDR ID Number Database(s) EPA ID Number

S109348738

FORMER ICE HOUSE (Continued)

ORMER ICE HOUSE (Continued	1)
Action:	Tank Removal Report / UST Sampling Report
Global Id:	T1000000563
Action Type:	RESPONSE
Date:	02/17/2010
Action:	Other Workplan
Global Id:	T10000000563
Action Type:	RESPONSE
Date:	07/23/2011
Action:	CAP/RAP - Other Report
Global Id:	T1000000563
Action Type:	RESPONSE
Date:	10/09/2008
Action:	Tank Removal Report / UST Sampling Report
Global Id:	T10000000563
Action Type:	RESPONSE
Date:	09/08/2009
Action:	Site Assessment Report
Global Id:	T1000000563
Action Type:	ENFORCEMENT
Date:	11/19/2008
Action:	Referral to Regional Board
Global Id:	T1000000563
Action Type:	ENFORCEMENT
Date:	11/17/2009
Action:	Staff Letter
Global Id:	T1000000563
Action Type:	Other
Date:	01/01/1950
Action:	Leak Discovery
CUPA FRESNO:	
Region:	FRESNO
Facility ID:	FA0280882
Cross Street:	MONO
APM Number:	468-166-05
CERS Id:	Not reported
SWIS Number:	Not reported
GIS Latitude:	Not reported
GIS Longitude:	Not reported
Program Element:	UST REMOVAL/CLOSURE W/1 TANK
Region:	FRESNO
Facility ID:	FA0280882
Cross Street:	MONO
APM Number:	468-166-05
CERS Id:	Not reported
SWIS Number:	Not reported
GIS Latitude:	Not reported
GIS Longitude:	Not reported

Map ID Direction		MAP FINDINGS		
Distance Elevation	Site		Database(s)	EDR ID Number EPA ID Number
	FORMER ICE HOUSE (Continued) Program Element:) CONTAMINATED UST SITE/RWQCB LEAD AGENCY		S109348738
222 West 1/4-1/2 0.497 mi. 2622 ft.	WILLIAMS RESTAURANT 1435 FRESNO ST FRESNO, CA 93706		SWRCY CUPA Listings	S108226109 N/A
Relative: Lower	SWRCY: Reg Id:	39728		
Actual: 284 ft.	Cert Id: Org Or Agency Reg Id: Organization Or Agency Name Mailing Address: Mailing City: Mailing State: Mailing Zip Code: Website: Email: Phone Number: Grand Father: Rural: Operation Begin Date: Aluminium: Glass: Plastic: Bimetal: Agency: Monday Hours Of Operation: Tuesday Hours Of Operation: Wednesday Hours Of Operation: Friday Hours Of Operation: Saturday Hours Of Operation: Saturday Hours Of Operation: Sunday Hours Of Operation:	26656 Sutro Ave Madera CA 93638 Not reported (559) 706-2096 N N 07/01/2009 Y Y Y Y Y Y N/A 9:00 am - 5:00 pm 9:00 am - 5:00 pm		
	Facility ID:	FRESNO FA0269131		
	APM Number: CERS ld: SWIS Number: GIS Latitude: GIS Longitude:	Not reported Not reported Not reported Not reported Not reported HAZ MAT DISCLOSURE/CLOSED SITE		

Database(s)

EDR ID Number EPA ID Number

223 SE 1/2-1 0.559 mi. 2949 ft.	SOURCE ONE HEALTH 223 BROADWAY FRESNO, CA 93721	ICARE TECHNOLOGIES	FINDS CA FID UST HIST UST SWEEPS UST HWP	1000217916 N/A
Relative: Lower	FINDS:			
Actual:	Registry ID:	110017211284		
288 ft.) ק 2	rest/Information System California Hazardous Waste Tracking System - Datamart (HWTS-D/ provides California with information on hazardous waste shipments f generators, transporters, and treatment, storage, and disposal acilities.		
	CA FID UST: Facility ID: Regulated By: Regulated ID: Cortese Code: SIC Code: Facility Phone: Mail To: Mailing Address: Mailing Address 2: Mailing Address 2: Mailing Address 2: Mailing Address 2: Mailing Address 2: Mailing Address 2: Mailing Address 2: Contact Phone: DUNs Number: NPDES Number: EPA ID: Contact Phone: DUNS Number: EPA ID: Comments: Status: HIST UST: Region: Facility ID: Facility Type: Other Type: Total Tanks: Contact Name: Telephone: Owner Name: Owner Address: Owner City,St,Zip: Tank Num: Container Num: Year Installed: Tank Capacity: Tank Used for: Type of Fuel: Tank Construction: Leak Detection:	FRESNO 93721 Not reported Not reported Not reported Not reported Not reported Not reported Active STATE 00000002413 Other X-RAY SALES 0001 Not reported 2094411334 RISER'S, INC. 223 BROADWAY FRESNO, CA 93721 001 1 Not reported 000100 PRODUCT UNLEADED		

Database(s)

EDR ID Number EPA ID Number

SOURCE ONE HEALTHCARE TECHNOLOGIES (Continued)

1000217916

SWEEPS UST: Status: Comp Number: Number: Board Of Equalization: Referral Date: Action Date: Created Date: Tank Status: Owner Tank Id: Swrcb Tank Id: Actv Date: Capacity: Tank Use: Stg: Content: Number Of Tanks:	Not reported 2413 Not reported 44-003457 Not reported Not reported Not reported Not reported 10-000-002413-000001 Not reported 1000 M.V. FUEL PRODUCT REG UNLEADED 1
HWP: EPA Id: Latitude: Longitude: Facility Type: Cleanup Status: Supervisor: Site Code: Assembly District: Senate District: Public Information Offic	CAD982041980 36.72544 -119.7826 Historical - Non-Operating CLOSED Not reported Not reported 31 14 er: Not reported

Alias:

EPA Id:	
Facility Type:	
Alias Type:	
Alias:	

Not reported CAD982041980 Historical - Non-Operating FRS 110017211284

224 NW 1/2-1 0.644 mi. 3401 ft.	ELDON DILL PLATING 1516 H ST FRESNO, CA 93721	
Relative: Lower Actual: 288 ft.	CORTESE: Region: Facility County Code: Reg By: Reg Id:	CORTESE 10 CALSI 10340007
	CUPA FRESNO: Region: Facility ID: Cross Street: APM Number: CERS Id: SWIS Number: GIS Latitude:	FRESNO FA0271817 Not reported Not reported Not reported Not reported Not reported

HIST CORTESE S104869161 CUPA Listings N/A ENVIROSTOR

Database(s)

EDR ID Number EPA ID Number

ELDON DILL PLATING (Continued)

Schedule Revised Date:

GIS Longitude:	Not reported
Program Element:	HAZ MAT DISCLOSURE/CLOSED SITE

ENVIROSTOR:

ENVIRUSIOR.	
Site Type:	Historical
Site Type Detailed:	* Historical
Acres:	0
NPL:	NO
Regulatory Agencies:	NONE SPECIFIED
Lead Agency:	NONE SPECIFIED
Program Manager:	Not reported
Supervisor:	Referred - Not Assigned
Division Branch:	Cleanup Sacramento
Facility ID:	10340007
Site Code:	Not reported
Assembly:	31
Senate:	14
Special Program:	Not reported
Status:	Refer: Other Agency
Status Date:	11/16/1994
Restricted Use:	NO
	NONE SPECIFIED
Site Mgmt. Req.:	
Funding:	Not reported
Latitude:	36.73777
Longitude: APN:	-119.7980
	NONE SPECIFIED
Past Use:	NONE SPECIFIED
Potential COC:	NONE SPECIFIED
Confirmed COC:	NONE SPECIFIED
Potential Description:	NONE SPECIFIED
Alias Name:	10340007
Alias Type:	Envirostor ID Number
Completed Info:	
Completed Area Name:	PROJECT WIDE
Completed Sub Area Nar	
Completed Document Ty	•
Completed Date:	01/04/1982
Comments:	FACILITY IDENTIFIED FROM PHONE BOOK.
Comments.	TAGIEITTIDEINITIED TROMTHONE BOOK.
Future Area Name:	Not reported
Future Sub Area Name:	Not reported
Future Document Type:	Not reported
Future Due Date:	Not reported
Schedule Area Name:	Not reported
Schedule Sub Area Name	•
Schedule Document Type	•
Schedule Due Date:	Not reported
Cabadula Daviard Data	Not reported

Not reported

TC3603526.2s Page 206

S104869161

MAP FINDINGS

Database(s)

EDR ID Number EPA ID Number

225 South 1/2-1 0.899 mi. 4749 ft.	CHET AND SONS 3767 SOUTH HIGHWAY 99 FRESNO, CA 93725	ENVIROSTOR S100187664 N/A
Actual: 278 ft.	Site Type Detailed: * H Acres: No NPL: NC Regulatory Agencies: NC Lead Agency: NC Program Manager: NC Supervisor: Re Division Branch: Cle Facility ID: 10 Site Code: NC Assembly: NC Senate: NC Special Program: * F Status: Re Status: Re Status: NC Site Mgmt. Req.: NC Funding: NC Latitude: 0 Longitude: 0 APN: NC Past Use: NC Potential COC: 10 Confirmed COC: NC	DNE SPECIFIED DNE SPECIFIED ot reported earnup Sacramento 1750026 ot reported ot reported ot reported RCRA 3012 - Past Haz Waste Disp Inven Site efer: Other Agency 1/01/1984
	Completed Area Name: Completed Sub Area Name: Completed Document Type: Completed Date: Comments: Completed Area Name: Completed Sub Area Name: Completed Document Type:	Preliminary Assessment Report 09/01/1984 WASTE TYPE: SLUDGE REMOVED BY OWENS & SONS CESSPOOL SERVice - 30% SOLIDS & PH BETWEEN 6 TO 7(CHEM WASTE MANAGEMENT). DEPARTMENT OF HEALTH SERVICES INSPECTION - SOURCE ACT: TRUCK WASH. YEARS OF OPERATION: 1955-PRESENT. FAC TYPE: 2 CATCHMENT BASINS. APPROXIMATELY 1981 COMPLAINT TO COUNTY HEALTH. SUBMIT TO EPA. PRELIMINARY ASSESSMENT (PA)DONE: RCRA 3012. PROJECT WIDE Not reported
	Completed Date: Comments:	03/09/1984 INSPECTION(STATE) DEPARTMENT OF HEALTH SERVICES (DHS). GENERAL COMPLIANCE INSPECTION.RECOMMEND ELIMINATE FROM FUTURE GENERATORS

EDR ID Number Database(s) EPA ID Number

CHET AND SONS (Continued)

S100187664

INSPECTION. SITE SCREENING DONE. NOT A GENERATOR OF HAZARDOUS WASTES.

Completed Area Name:	PROJECT WIDE
Completed Sub Area Name:	Not reported
Completed Document Type:	* Discovery
Completed Date:	09/24/1983
Comments:	FACILITY IDENTIFIED FROM ERRIS.
Future Area Name: Future Sub Area Name: Future Document Type: Future Due Date: Schedule Area Name: Schedule Sub Area Name: Schedule Document Type: Schedule Due Date: Schedule Revised Date:	Not reported Not reported Not reported Not reported Not reported Not reported Not reported Not reported Not reported Not reported

Count: 25 records.

ORPHAN SUMMARY

City	EDR ID	Site Name	Site Address	Zip	Database(s)
FRESNO	S104869184	CALTRANS	H & HWY 180	93701	CUPA Listings
FRESNO	S106174862	CALTRANS	HWY 180	93721	CUPA Listings
FRESNO	S108936189	DAVID TOLMACHOFF	HWY 180 & MONROE NWC	93706	CUPA Listings
FRESNO	1003878509	PACIFIC AIRMOTIVE	CHANDLER FLD	93706	CERC-NFRAP
FRESNO	1003878253	CHATEAU FRESNO LDFL	CHATEAU FRESNO AND MUSCAT ST	93706	CERC-NFRAP
FRESNO	S107030086	NICK'S TRUCKING, INC.	SW COR MARKS N		SWF/LF
FRESNO	S107591753	BASIN-II-2 DISPOSAL SITE	SW COR CALIFORNIA E		SWF/LF
FRESNO	S112921708	AB PARKING FACILITY LLC	CORNER OF BROADWAY & TULARE	93721	HAZNET
FRESNO	S105649603		FRESNO RAIL YARD TRAK		SLIC, CHMIRS
FRESNO	S111120530	SOUTH FRESNO VOC DISCOVERY PROJECT	HIGHWAY	93721	ENVIROSTOR
FRESNO	1000287997	SHELL OIL CO/WCD PIPELINES	KERN PIPELINES CORD	93706	RCRA-SQG, FINDS
FRESNO	S110275493	FORMER FRESNO 2 MANUFACTURED GAS P	MARIPOSA STREET BETWEEN F & G	93701	VCP, ENVIROSTOR
FRESNO	S110654083	CALTRANS	MARKS AVE & HWY 180		LUST
FRESNO	S108541432	CALTRANS	MARKS AVENUE / HIGHWAY 180		LUST
FRESNO	S109689908	NIELSON AVE DUMPSITE	3275 W NIELSON S SIDE		SWF/LF
FRESNO	S109821480	SNAKE ROAD DISP SITE	N SIDE FLORENCE AVE W & O S F		SWF/LF
FRESNO	1015732580	SIERRA NAT FOREST	SIERRA NAT FRST	93721	CERC-NFRAP
FRESNO	S107030433	SOUTHERN PACIFIC RAILROAD	1301 H ST	93721	CUPA Listings, SAN JOSE HAZMAT
FRESNO	S104871235	VACANT LOT	1380 STANISLAS	93706	CUPA Listings
FRESNO	S109821535	NICK'S TRUCKING	SWC BELMONT AND MARKS AVE		SWF/LF
FRESNO	U004126438	PACIFIC BELL - SB026	4781 TULARE AVE E	93702	UST
FRESNO	U004126444	CIRCLE 6 FOOD STORE #3	4594 TULARE AVE E	93702	UST
FRESNO	S104871439	CITY OF FRESNO/PROPOSED STADIUM	TULARE & BROADWAY DIAGONAL	93721	CUPA Listings
FRESNO	A100340081	AMERICAN AMBULANCE	2911 E TULARE AVE	93702	AST
FRESNO	S105124232	BEKINS MOVING & STORAGE	301 S VAN NESS	93721	CUPA Listings

To maintain currency of the following federal and state databases, EDR contacts the appropriate governmental agency on a monthly or quarterly basis, as required.

Number of Days to Update: Provides confirmation that EDR is reporting records that have been updated within 90 days from the date the government agency made the information available to the public.

STANDARD ENVIRONMENTAL RECORDS

Federal NPL site list

NPL: National Priority List

National Priorities List (Superfund). The NPL is a subset of CERCLIS and identifies over 1,200 sites for priority cleanup under the Superfund Program. NPL sites may encompass relatively large areas. As such, EDR provides polygon coverage for over 1,000 NPL site boundaries produced by EPA's Environmental Photographic Interpretation Center (EPIC) and regional EPA offices.

Date of Government Version: 02/01/2013 Date Data Arrived at EDR: 03/01/2013 Date Made Active in Reports: 03/13/2013 Number of Days to Update: 12 Source: EPA Telephone: N/A Last EDR Contact: 05/09/2013 Next Scheduled EDR Contact: 07/22/2013 Data Release Frequency: Quarterly

NPL Site Boundaries

Sources:

EPA's Environmental Photographic Interpretation Center (EPIC) Telephone: 202-564-7333

EPA Region 1 Telephone 617-918-1143

EPA Region 3 Telephone 215-814-5418

EPA Region 4 Telephone 404-562-8033

EPA Region 5 Telephone 312-886-6686

EPA Region 10 Telephone 206-553-8665

Proposed NPL: Proposed National Priority List Sites

A site that has been proposed for listing on the National Priorities List through the issuance of a proposed rule in the Federal Register. EPA then accepts public comments on the site, responds to the comments, and places on the NPL those sites that continue to meet the requirements for listing.

EPA Region 6

EPA Region 7

EPA Region 8

EPA Region 9

Telephone: 214-655-6659

Telephone: 913-551-7247

Telephone: 303-312-6774

Telephone: 415-947-4246

Date of Government Version: 02/01/2013 Date Data Arrived at EDR: 03/01/2013 Date Made Active in Reports: 03/13/2013 Number of Days to Update: 12

Source: EPA Telephone: N/A Last EDR Contact: 05/09/2013 Next Scheduled EDR Contact: 07/22/2013 Data Release Frequency: Quarterly

NPL LIENS: Federal Superfund Liens

Federal Superfund Liens. Under the authority granted the USEPA by CERCLA of 1980, the USEPA has the authority to file liens against real property in order to recover remedial action expenditures or when the property owner received notification of potential liability. USEPA compiles a listing of filed notices of Superfund Liens.

Date of Government Version: 10/15/1991 Date Data Arrived at EDR: 02/02/1994 Date Made Active in Reports: 03/30/1994 Number of Days to Update: 56 Source: EPA Telephone: 202-564-4267 Last EDR Contact: 08/15/2011 Next Scheduled EDR Contact: 11/28/2011 Data Release Frequency: No Update Planned

Federal Delisted NPL site list

DELISTED NPL: National Priority List Deletions

The National Oil and Hazardous Substances Pollution Contingency Plan (NCP) establishes the criteria that the EPA uses to delete sites from the NPL. In accordance with 40 CFR 300.425.(e), sites may be deleted from the NPL where no further response is appropriate.

Date of Government Version: 02/01/2013 Date Data Arrived at EDR: 03/01/2013 Date Made Active in Reports: 03/13/2013 Number of Days to Update: 12 Source: EPA Telephone: N/A Last EDR Contact: 05/09/2013 Next Scheduled EDR Contact: 07/22/2013 Data Release Frequency: Quarterly

Federal CERCLIS list

CERCLIS: Comprehensive Environmental Response, Compensation, and Liability Information System CERCLIS contains data on potentially hazardous waste sites that have been reported to the USEPA by states, municipalities, private companies and private persons, pursuant to Section 103 of the Comprehensive Environmental Response, Compensation, and Liability Act (CERCLA). CERCLIS contains sites which are either proposed to or on the National Priorities List (NPL) and sites which are in the screening and assessment phase for possible inclusion on the NPL.

Date of Government Version: 02/04/2013 Date Data Arrived at EDR: 03/01/2013 Date Made Active in Reports: 03/13/2013 Number of Days to Update: 12 Source: EPA Telephone: 703-412-9810 Last EDR Contact: 04/05/2013 Next Scheduled EDR Contact: 06/10/2013 Data Release Frequency: Quarterly

FEDERAL FACILITY: Federal Facility Site Information listing

A listing of National Priority List (NPL) and Base Realignment and Closure (BRAC) sites found in the Comprehensive Environmental Response, Compensation and Liability Information System (CERCLIS) Database where EPA Federal Facilities Restoration and Reuse Office is involved in cleanup activities.

Date of Government Version: 07/31/2012 Date Data Arrived at EDR: 10/09/2012 Date Made Active in Reports: 12/20/2012 Number of Days to Update: 72 Source: Environmental Protection Agency Telephone: 703-603-8704 Last EDR Contact: 04/10/2013 Next Scheduled EDR Contact: 07/22/2013 Data Release Frequency: Varies

Federal CERCLIS NFRAP site List

CERCLIS-NFRAP: CERCLIS No Further Remedial Action Planned

Archived sites are sites that have been removed and archived from the inventory of CERCLIS sites. Archived status indicates that, to the best of EPA's knowledge, assessment at a site has been completed and that EPA has determined no further steps will be taken to list this site on the National Priorities List (NPL), unless information indicates this decision was not appropriate or other considerations require a recommendation for listing at a later time. This decision does not necessarily mean that there is no hazard associated with a given site; it only means that, based upon available information, the location is not judged to be a potential NPL site.

Date of Government Version: 02/05/2013 Date Data Arrived at EDR: 03/01/2013 Date Made Active in Reports: 03/13/2013 Number of Days to Update: 12 Source: EPA Telephone: 703-412-9810 Last EDR Contact: 04/05/2013 Next Scheduled EDR Contact: 03/11/2013 Data Release Frequency: Quarterly

Federal RCRA CORRACTS facilities list

CORRACTS: Corrective Action Report

CORRACTS identifies hazardous waste handlers with RCRA corrective action activity.

Date of Government Version: 02/12/2013 Date Data Arrived at EDR: 02/21/2013 Date Made Active in Reports: 02/27/2013 Number of Days to Update: 6 Source: EPA Telephone: 800-424-9346 Last EDR Contact: 05/02/2013 Next Scheduled EDR Contact: 07/15/2013 Data Release Frequency: Quarterly

Federal RCRA non-CORRACTS TSD facilities list

RCRA-TSDF: RCRA - Treatment, Storage and Disposal

RCRAInfo is EPA's comprehensive information system, providing access to data supporting the Resource Conservation and Recovery Act (RCRA) of 1976 and the Hazardous and Solid Waste Amendments (HSWA) of 1984. The database includes selective information on sites which generate, transport, store, treat and/or dispose of hazardous waste as defined by the Resource Conservation and Recovery Act (RCRA). Transporters are individuals or entities that move hazardous waste from the generator offsite to a facility that can recycle, treat, store, or dispose of the waste. TSDFs treat, store, or dispose of the waste.

Date of Government Version: 02/12/2013 Date Data Arrived at EDR: 02/15/2013 Date Made Active in Reports: 02/27/2013 Number of Days to Update: 12 Source: Environmental Protection Agency Telephone: (415) 495-8895 Last EDR Contact: 05/02/2013 Next Scheduled EDR Contact: 07/15/2013 Data Release Frequency: Quarterly

Federal RCRA generators list

RCRA-LQG: RCRA - Large Quantity Generators

RCRAInfo is EPA's comprehensive information system, providing access to data supporting the Resource Conservation and Recovery Act (RCRA) of 1976 and the Hazardous and Solid Waste Amendments (HSWA) of 1984. The database includes selective information on sites which generate, transport, store, treat and/or dispose of hazardous waste as defined by the Resource Conservation and Recovery Act (RCRA). Large quantity generators (LQGs) generate over 1,000 kilograms (kg) of hazardous waste, or over 1 kg of acutely hazardous waste per month.

Date of Government Version: 02/12/2013 Date Data Arrived at EDR: 02/15/2013 Date Made Active in Reports: 02/27/2013 Number of Days to Update: 12 Source: Environmental Protection Agency Telephone: (415) 495-8895 Last EDR Contact: 05/02/2013 Next Scheduled EDR Contact: 07/15/2013 Data Release Frequency: Quarterly

RCRA-SQG: RCRA - Small Quantity Generators

RCRAInfo is EPA's comprehensive information system, providing access to data supporting the Resource Conservation and Recovery Act (RCRA) of 1976 and the Hazardous and Solid Waste Amendments (HSWA) of 1984. The database includes selective information on sites which generate, transport, store, treat and/or dispose of hazardous waste as defined by the Resource Conservation and Recovery Act (RCRA). Small quantity generators (SQGs) generate between 100 kg and 1,000 kg of hazardous waste per month.

Date of Government Version: 02/12/2013 Date Data Arrived at EDR: 02/15/2013 Date Made Active in Reports: 02/27/2013 Number of Days to Update: 12 Source: Environmental Protection Agency Telephone: (415) 495-8895 Last EDR Contact: 05/02/2013 Next Scheduled EDR Contact: 07/15/2013 Data Release Frequency: Quarterly

RCRA-CESQG: RCRA - Conditionally Exempt Small Quantity Generators

RCRAInfo is EPA's comprehensive information system, providing access to data supporting the Resource Conservation and Recovery Act (RCRA) of 1976 and the Hazardous and Solid Waste Amendments (HSWA) of 1984. The database includes selective information on sites which generate, transport, store, treat and/or dispose of hazardous waste as defined by the Resource Conservation and Recovery Act (RCRA). Conditionally exempt small quantity generators (CESQGs) generate less than 100 kg of hazardous waste, or less than 1 kg of acutely hazardous waste per month.

Date of Government Version: 02/12/2013 Date Data Arrived at EDR: 02/15/2013 Date Made Active in Reports: 02/27/2013 Number of Days to Update: 12 Source: Environmental Protection Agency Telephone: (415) 495-8895 Last EDR Contact: 05/02/2013 Next Scheduled EDR Contact: 07/15/2013 Data Release Frequency: Varies

Federal institutional controls / engineering controls registries

US ENG CONTROLS: Engineering Controls Sites List

A listing of sites with engineering controls in place. Engineering controls include various forms of caps, building foundations, liners, and treatment methods to create pathway elimination for regulated substances to enter environmental media or effect human health.

Date of Government Version: 03/14/2013	Source: Environmental Protection Agency
Date Data Arrived at EDR: 03/29/2013	Telephone: 703-603-0695
Date Made Active in Reports: 05/10/2013	Last EDR Contact: 03/11/2013
Number of Days to Update: 42	Next Scheduled EDR Contact: 06/24/2013
	Data Release Frequency: Varies

US INST CONTROL: Sites with Institutional Controls

A listing of sites with institutional controls in place. Institutional controls include administrative measures, such as groundwater use restrictions, construction restrictions, property use restrictions, and post remediation care requirements intended to prevent exposure to contaminants remaining on site. Deed restrictions are generally required as part of the institutional controls.

Date of Government Version: 03/14/2013 Date Data Arrived at EDR: 03/29/2013 Date Made Active in Reports: 05/10/2013 Number of Days to Update: 42 Source: Environmental Protection Agency Telephone: 703-603-0695 Last EDR Contact: 03/11/2013 Next Scheduled EDR Contact: 06/24/2013 Data Release Frequency: Varies

LUCIS: Land Use Control Information System

LUCIS contains records of land use control information pertaining to the former Navy Base Realignment and Closure properties.

Date of Government Version: 12/09/2005 Date Data Arrived at EDR: 12/11/2006 Date Made Active in Reports: 01/11/2007 Number of Days to Update: 31 Source: Department of the Navy Telephone: 843-820-7326 Last EDR Contact: 02/18/2013 Next Scheduled EDR Contact: 06/03/2013 Data Release Frequency: Varies

Federal ERNS list

ERNS: Emergency Response Notification System

Emergency Response Notification System. ERNS records and stores information on reported releases of oil and hazardous substances.

Date of Government Version: 12/31/2012 Date Data Arrived at EDR: 01/17/2013 Date Made Active in Reports: 02/15/2013 Number of Days to Update: 29 Source: National Response Center, United States Coast Guard Telephone: 202-267-2180 Last EDR Contact: 04/02/2013 Next Scheduled EDR Contact: 07/15/2013 Data Release Frequency: Annually

State- and tribal - equivalent NPL

RESPONSE: State Response Sites

Identifies confirmed release sites where DTSC is involved in remediation, either in a lead or oversight capacity. These confirmed release sites are generally high-priority and high potential risk.

Date of Government Version: 03/13/2013	Source: Department of Toxic Substances Control
Date Data Arrived at EDR: 03/14/2013	Telephone: 916-323-3400
Date Made Active in Reports: 03/27/2013	Last EDR Contact: 05/07/2013
Number of Days to Update: 13	Next Scheduled EDR Contact: 08/19/2013
	Data Release Frequency: Quarterly

State- and tribal - equivalent CERCLIS

ENVIROSTOR: EnviroStor Database

The Department of Toxic Substances Control's (DTSC's) Site Mitigation and Brownfields Reuse Program's (SMBRP's) EnviroStor database identifes sites that have known contamination or sites for which there may be reasons to investigate further. The database includes the following site types: Federal Superfund sites (National Priorities List (NPL)); State Response, including Military Facilities and State Superfund; Voluntary Cleanup; and School sites. EnviroStor provides similar information to the information that was available in CalSites, and provides additional site information, including, but not limited to, identification of formerly-contaminated properties that have been released for reuse, properties where environmental deed restrictions have been recorded to prevent inappropriate land uses, and risk characterization information that is used to assess potential impacts to public health and the environment at contaminated sites.

Date of Government Version: 03/13/2013 Date Data Arrived at EDR: 03/14/2013 Date Made Active in Reports: 03/27/2013 Number of Days to Update: 13 Source: Department of Toxic Substances Control Telephone: 916-323-3400 Last EDR Contact: 05/07/2013 Next Scheduled EDR Contact: 08/19/2013 Data Release Frequency: Quarterly

State and tribal landfill and/or solid waste disposal site lists

SWF/LF (SWIS): Solid Waste Information System

Active, Closed and Inactive Landfills. SWF/LF records typically contain an inventory of solid waste disposal facilities or landfills. These may be active or inactive facilities or open dumps that failed to meet RCRA Section 4004 criteria for solid waste landfills or disposal sites.

Date of Government Version: 02/18/2013 Date Data Arrived at EDR: 02/18/2013 Date Made Active in Reports: 03/20/2013 Number of Days to Update: 30 Source: Department of Resources Recycling and Recovery Telephone: 916-341-6320 Last EDR Contact: 02/18/2013 Next Scheduled EDR Contact: 06/03/2013 Data Release Frequency: Quarterly

State and tribal leaking storage tank lists

LUST REG 8: Leaking Underground Storage Tanks

California Regional Water Quality Control Board Santa Ana Region (8). For more current information, please refer to the State Water Resources Control Board's LUST database.

Date of Government Version: 02/14/2005	Source: California Regional Water Quality Control Board Santa Ana Region (8)
Date Data Arrived at EDR: 02/15/2005	Telephone: 909-782-4496
Date Made Active in Reports: 03/28/2005	Last EDR Contact: 08/15/2011
Number of Days to Update: 41	Next Scheduled EDR Contact: 11/28/2011
	Data Release Frequency: Varies

LUST REG 7: Leaking Underground Storage Tank Case Listing

Leaking Underground Storage Tank locations. Imperial, Riverside, San Diego, Santa Barbara counties.

LUST REG 6V: Leaking Underground Storage Tank Case Listing

Leaking Underground Storage Tank locations. Inyo, Kern, Los Angeles, Mono, San Bernardino counties.

Date of Government Version: 06/07/2005 Date Data Arrived at EDR: 06/07/2005	Source: California Regional Water Quality Control Board Victorville Branch Office (6) Telephone: 760-241-7365
Date Made Active in Reports: 06/29/2005	Last EDR Contact: 09/12/2011
Number of Days to Update: 22	Next Scheduled EDR Contact: 12/26/2011
	Data Release Frequency: No Update Planned

LUST REG 6L: Leaking Underground Storage Tank For more current information, please refer to the	< Case Listing he State Water Resources Control Board's LUST database.
Date of Government Version: 09/09/2003 Date Data Arrived at EDR: 09/10/2003 Date Made Active in Reports: 10/07/2003 Number of Days to Update: 27	Source: California Regional Water Quality Control Board Lahontan Region (6) Telephone: 530-542-5572 Last EDR Contact: 09/12/2011 Next Scheduled EDR Contact: 12/26/2011 Data Release Frequency: No Update Planned
Dorado, Fresno, Glenn, Kern, Kings, Lake, La	Database Alameda, Alpine, Amador, Butte, Colusa, Contra Costa, Calveras, El ssen, Madera, Mariposa, Merced, Modoc, Napa, Nevada, Placer, Plumas, anislaus, Sutter, Tehama, Tulare, Tuolumne, Yolo, Yuba counties.
Date of Government Version: 07/01/2008 Date Data Arrived at EDR: 07/22/2008 Date Made Active in Reports: 07/31/2008 Number of Days to Update: 9	Source: California Regional Water Quality Control Board Central Valley Region (5) Telephone: 916-464-4834 Last EDR Contact: 07/01/2011 Next Scheduled EDR Contact: 10/17/2011 Data Release Frequency: No Update Planned
LUST REG 4: Underground Storage Tank Leak Lis Los Angeles, Ventura counties. For more curro Board's LUST database.	t ent information, please refer to the State Water Resources Control
Date of Government Version: 09/07/2004 Date Data Arrived at EDR: 09/07/2004 Date Made Active in Reports: 10/12/2004 Number of Days to Update: 35	Source: California Regional Water Quality Control Board Los Angeles Region (4) Telephone: 213-576-6710 Last EDR Contact: 09/06/2011 Next Scheduled EDR Contact: 12/19/2011 Data Release Frequency: No Update Planned
LUST REG 3: Leaking Underground Storage Tank Leaking Underground Storage Tank locations.	Database Monterey, San Benito, San Luis Obispo, Santa Barbara, Santa Cruz counties.
Date of Government Version: 05/19/2003 Date Data Arrived at EDR: 05/19/2003 Date Made Active in Reports: 06/02/2003 Number of Days to Update: 14	Source: California Regional Water Quality Control Board Central Coast Region (3) Telephone: 805-542-4786 Last EDR Contact: 07/18/2011 Next Scheduled EDR Contact: 10/31/2011 Data Release Frequency: No Update Planned
LUST REG 2: Fuel Leak List Leaking Underground Storage Tank locations. Clara, Solano, Sonoma counties.	Alameda, Contra Costa, Marin, Napa, San Francisco, San Mateo, Santa
Date of Government Version: 09/30/2004 Date Data Arrived at EDR: 10/20/2004 Date Made Active in Reports: 11/19/2004 Number of Days to Update: 30	Source: California Regional Water Quality Control Board San Francisco Bay Region (2) Telephone: 510-622-2433 Last EDR Contact: 09/19/2011 Next Scheduled EDR Contact: 01/02/2012 Data Release Frequency: Quarterly
LUST REG 1: Active Toxic Site Investigation Del Norte, Humboldt, Lake, Mendocino, Modo please refer to the State Water Resources Co	c, Siskiyou, Sonoma, Trinity counties. For more current information, ntrol Board's LUST database.
Date of Government Version: 02/01/2001 Date Data Arrived at EDR: 02/28/2001 Date Made Active in Reports: 03/29/2001 Number of Days to Update: 29	Source: California Regional Water Quality Control Board North Coast (1) Telephone: 707-570-3769 Last EDR Contact: 08/01/2011 Next Scheduled EDR Contact: 11/14/2011 Data Release Frequency: No Update Planned

LUST: Geotracker's Leaking Underground Fuel Tank Report Leaking Underground Storage Tank Incident Reports. LUST records contain an inventory of reported leaking underground storage tank incidents. Not all states maintain these records, and the information stored varies by state. For more information on a particular leaking underground storage tank sites, please contact the appropriate regulatory agency.			
Date of Government Version: 03/18/2013 Date Data Arrived at EDR: 03/19/2013 Date Made Active in Reports: 03/27/2013 Number of Days to Update: 8	Source: State Water Resources Control Board Telephone: see region list Last EDR Contact: 05/02/2013 Next Scheduled EDR Contact: 07/01/2013 Data Release Frequency: Quarterly		
LUST REG 9: Leaking Underground Storage Tank Orange, Riverside, San Diego counties. For n Control Board's LUST database.	Report nore current information, please refer to the State Water Resources		
Date of Government Version: 03/01/2001 Date Data Arrived at EDR: 04/23/2001 Date Made Active in Reports: 05/21/2001 Number of Days to Update: 28	Source: California Regional Water Quality Control Board San Diego Region (9) Telephone: 858-637-5595 Last EDR Contact: 09/26/2011 Next Scheduled EDR Contact: 01/09/2012 Data Release Frequency: No Update Planned		
SLIC: Statewide SLIC Cases The SLIC (Spills, Leaks, Investigations and C from spills, leaks, and similar discharges.	leanup) program is designed to protect and restore water quality		
Date of Government Version: 03/18/2013 Date Data Arrived at EDR: 03/19/2013 Date Made Active in Reports: 03/27/2013 Number of Days to Update: 8	Source: State Water Resources Control Board Telephone: 866-480-1028 Last EDR Contact: 05/02/2013 Next Scheduled EDR Contact: 07/01/2013 Data Release Frequency: Varies		
SLIC REG 1: Active Toxic Site Investigations The SLIC (Spills, Leaks, Investigations and Cleanup) program is designed to protect and restore water quality from spills, leaks, and similar discharges.			
Date of Government Version: 04/03/2003 Date Data Arrived at EDR: 04/07/2003 Date Made Active in Reports: 04/25/2003 Number of Days to Update: 18	Source: California Regional Water Quality Control Board, North Coast Region (1) Telephone: 707-576-2220 Last EDR Contact: 08/01/2011 Next Scheduled EDR Contact: 11/14/2011 Data Release Frequency: No Update Planned		
SLIC REG 2: Spills, Leaks, Investigation & Cleanu The SLIC (Spills, Leaks, Investigations and C from spills, leaks, and similar discharges.	p Cost Recovery Listing leanup) program is designed to protect and restore water quality		
Date of Government Version: 09/30/2004 Date Data Arrived at EDR: 10/20/2004 Date Made Active in Reports: 11/19/2004 Number of Days to Update: 30	Source: Regional Water Quality Control Board San Francisco Bay Region (2) Telephone: 510-286-0457 Last EDR Contact: 09/19/2011 Next Scheduled EDR Contact: 01/02/2012 Data Release Frequency: Quarterly		
SLIC REG 3: Spills, Leaks, Investigation & Cleanu The SLIC (Spills, Leaks, Investigations and C from spills, leaks, and similar discharges.	p Cost Recovery Listing leanup) program is designed to protect and restore water quality		
Date of Government Version: 05/18/2006 Date Data Arrived at EDR: 05/18/2006 Date Made Active in Reports: 06/15/2006 Number of Days to Update: 28	Source: California Regional Water Quality Control Board Central Coast Region (3) Telephone: 805-549-3147 Last EDR Contact: 07/18/2011 Next Scheduled EDR Contact: 10/31/2011 Data Release Frequency: Semi-Annually		

SLIC REG 4: Spills, Leaks, Investigation & Cleanup The SLIC (Spills, Leaks, Investigations and Cle from spills, leaks, and similar discharges.	Cost Recovery Listing anup) program is designed to protect and restore water quality
Date of Government Version: 11/17/2004 Date Data Arrived at EDR: 11/18/2004 Date Made Active in Reports: 01/04/2005 Number of Days to Update: 47	Source: Region Water Quality Control Board Los Angeles Region (4) Telephone: 213-576-6600 Last EDR Contact: 07/01/2011 Next Scheduled EDR Contact: 10/17/2011 Data Release Frequency: Varies
SLIC REG 5: Spills, Leaks, Investigation & Cleanup The SLIC (Spills, Leaks, Investigations and Cle from spills, leaks, and similar discharges.	Cost Recovery Listing anup) program is designed to protect and restore water quality
Date of Government Version: 04/01/2005 Date Data Arrived at EDR: 04/05/2005 Date Made Active in Reports: 04/21/2005 Number of Days to Update: 16	Source: Regional Water Quality Control Board Central Valley Region (5) Telephone: 916-464-3291 Last EDR Contact: 09/12/2011 Next Scheduled EDR Contact: 12/26/2011 Data Release Frequency: Semi-Annually
SLIC REG 6V: Spills, Leaks, Investigation & Cleanu The SLIC (Spills, Leaks, Investigations and Cle from spills, leaks, and similar discharges.	p Cost Recovery Listing anup) program is designed to protect and restore water quality
Date of Government Version: 05/24/2005 Date Data Arrived at EDR: 05/25/2005 Date Made Active in Reports: 06/16/2005 Number of Days to Update: 22	Source: Regional Water Quality Control Board, Victorville Branch Telephone: 619-241-6583 Last EDR Contact: 08/15/2011 Next Scheduled EDR Contact: 11/28/2011 Data Release Frequency: Semi-Annually
SLIC REG 6L: SLIC Sites The SLIC (Spills, Leaks, Investigations and Cle from spills, leaks, and similar discharges.	anup) program is designed to protect and restore water quality
Date of Government Version: 09/07/2004 Date Data Arrived at EDR: 09/07/2004 Date Made Active in Reports: 10/12/2004 Number of Days to Update: 35	Source: California Regional Water Quality Control Board, Lahontan Region Telephone: 530-542-5574 Last EDR Contact: 08/15/2011 Next Scheduled EDR Contact: 11/28/2011 Data Release Frequency: No Update Planned
SLIC REG 7: SLIC List The SLIC (Spills, Leaks, Investigations and Cle from spills, leaks, and similar discharges.	anup) program is designed to protect and restore water quality
Date of Government Version: 11/24/2004 Date Data Arrived at EDR: 11/29/2004 Date Made Active in Reports: 01/04/2005 Number of Days to Update: 36	Source: California Regional Quality Control Board, Colorado River Basin Region Telephone: 760-346-7491 Last EDR Contact: 08/01/2011 Next Scheduled EDR Contact: 11/14/2011 Data Release Frequency: No Update Planned
SLIC REG 8: Spills, Leaks, Investigation & Cleanup The SLIC (Spills, Leaks, Investigations and Cle from spills, leaks, and similar discharges.	Cost Recovery Listing anup) program is designed to protect and restore water quality
Date of Government Version: 04/03/2008 Date Data Arrived at EDR: 04/03/2008 Date Made Active in Reports: 04/14/2008 Number of Days to Update: 11	Source: California Region Water Quality Control Board Santa Ana Region (8) Telephone: 951-782-3298 Last EDR Contact: 09/12/2011 Next Scheduled EDR Contact: 12/26/2011 Data Release Frequency: Semi-Annually

SLIC REG 9: Spills, Leaks, Investigation & Cleanup The SLIC (Spills, Leaks, Investigations and Cle from spills, leaks, and similar discharges.	Cost Recovery Listing eanup) program is designed to protect and restore water quality
Date of Government Version: 09/10/2007 Date Data Arrived at EDR: 09/11/2007 Date Made Active in Reports: 09/28/2007 Number of Days to Update: 17	Source: California Regional Water Quality Control Board San Diego Region (9) Telephone: 858-467-2980 Last EDR Contact: 08/08/2011 Next Scheduled EDR Contact: 11/21/2011 Data Release Frequency: Annually
INDIAN LUST R10: Leaking Underground Storage LUSTs on Indian land in Alaska, Idaho, Oregor	
Date of Government Version: 02/05/2013 Date Data Arrived at EDR: 02/06/2013 Date Made Active in Reports: 04/12/2013 Number of Days to Update: 65	Source: EPA Region 10 Telephone: 206-553-2857 Last EDR Contact: 04/29/2013 Next Scheduled EDR Contact: 08/12/2013 Data Release Frequency: Quarterly
INDIAN LUST R1: Leaking Underground Storage Ta A listing of leaking underground storage tank lo	
Date of Government Version: 09/28/2012 Date Data Arrived at EDR: 11/01/2012 Date Made Active in Reports: 04/12/2013 Number of Days to Update: 162	Source: EPA Region 1 Telephone: 617-918-1313 Last EDR Contact: 05/01/2013 Next Scheduled EDR Contact: 08/12/2013 Data Release Frequency: Varies
INDIAN LUST R8: Leaking Underground Storage Ta LUSTs on Indian land in Colorado, Montana, N	anks on Indian Land North Dakota, South Dakota, Utah and Wyoming.
Date of Government Version: 08/27/2012 Date Data Arrived at EDR: 08/28/2012 Date Made Active in Reports: 10/16/2012 Number of Days to Update: 49	Source: EPA Region 8 Telephone: 303-312-6271 Last EDR Contact: 04/29/2013 Next Scheduled EDR Contact: 08/12/2013 Data Release Frequency: Quarterly
INDIAN LUST R6: Leaking Underground Storage Ta LUSTs on Indian land in New Mexico and Okla	
Date of Government Version: 09/12/2011 Date Data Arrived at EDR: 09/13/2011 Date Made Active in Reports: 11/11/2011 Number of Days to Update: 59	Source: EPA Region 6 Telephone: 214-665-6597 Last EDR Contact: 04/29/2013 Next Scheduled EDR Contact: 08/12/2013 Data Release Frequency: Varies
INDIAN LUST R4: Leaking Underground Storage Ta LUSTs on Indian land in Florida, Mississippi ar	
Date of Government Version: 02/06/2013 Date Data Arrived at EDR: 02/08/2013 Date Made Active in Reports: 04/12/2013 Number of Days to Update: 63	Source: EPA Region 4 Telephone: 404-562-8677 Last EDR Contact: 04/29/2013 Next Scheduled EDR Contact: 08/12/2013 Data Release Frequency: Semi-Annually
INDIAN LUST R7: Leaking Underground Storage Ta LUSTs on Indian land in Iowa, Kansas, and Ne	
Date of Government Version: 12/31/2012 Date Data Arrived at EDR: 02/28/2013 Date Made Active in Reports: 04/12/2013 Number of Days to Update: 43	Source: EPA Region 7 Telephone: 913-551-7003 Last EDR Contact: 04/29/2013 Next Scheduled EDR Contact: 08/12/2013 Data Release Frequency: Varies

IND	IAN LUST R9: Leaking Underground Storage T LUSTs on Indian land in Arizona, California, N	
	Date of Government Version: 03/01/2013 Date Data Arrived at EDR: 03/01/2013 Date Made Active in Reports: 04/12/2013 Number of Days to Update: 42	Source: Environmental Protection Agency Telephone: 415-972-3372 Last EDR Contact: 04/29/2013 Next Scheduled EDR Contact: 08/12/2013 Data Release Frequency: Quarterly
Stat	te and tribal registered storage tank lists	
UST	: Active UST Facilities Active UST facilities gathered from the local re	gulatory agencies
	Date of Government Version: 03/18/2013 Date Data Arrived at EDR: 03/19/2013 Date Made Active in Reports: 04/18/2013 Number of Days to Update: 30	Source: SWRCB Telephone: 916-341-5851 Last EDR Contact: 05/02/2013 Next Scheduled EDR Contact: 07/01/2013 Data Release Frequency: Semi-Annually
AST	: Aboveground Petroleum Storage Tank Faciliti Registered Aboveground Storage Tanks.	ies
	Date of Government Version: 08/01/2009 Date Data Arrived at EDR: 09/10/2009 Date Made Active in Reports: 10/01/2009 Number of Days to Update: 21	Source: State Water Resources Control Board Telephone: 916-327-5092 Last EDR Contact: 04/08/2013 Next Scheduled EDR Contact: 07/22/2013 Data Release Frequency: Quarterly
IND	IAN UST R10: Underground Storage Tanks on The Indian Underground Storage Tank (UST) Iand in EPA Region 10 (Alaska, Idaho, Oregor	database provides information about underground storage tanks on Indian
	Date of Government Version: 02/05/2013 Date Data Arrived at EDR: 02/06/2013 Date Made Active in Reports: 04/12/2013 Number of Days to Update: 65	Source: EPA Region 10 Telephone: 206-553-2857 Last EDR Contact: 04/29/2013 Next Scheduled EDR Contact: 08/12/2013 Data Release Frequency: Quarterly
IND		ndian Land database provides information about underground storage tanks on Indian waii, Nevada, the Pacific Islands, and Tribal Nations).
	Date of Government Version: 02/21/2013 Date Data Arrived at EDR: 02/26/2013 Date Made Active in Reports: 04/12/2013 Number of Days to Update: 45	Source: EPA Region 9 Telephone: 415-972-3368 Last EDR Contact: 04/29/2013 Next Scheduled EDR Contact: 08/12/2013 Data Release Frequency: Quarterly
	IAN UST R8: Underground Storage Tanks on Ir	ndian Land

INDIAN UST R8: Underground Storage Tanks on Indian Land

The Indian Underground Storage Tank (UST) database provides information about underground storage tanks on Indian land in EPA Region 8 (Colorado, Montana, North Dakota, South Dakota, Utah, Wyoming and 27 Tribal Nations).

Date of Government Version: 08/27/2012	
Date Data Arrived at EDR: 08/28/2012	
Date Made Active in Reports: 10/16/2012	
Number of Days to Update: 49	

Source: EPA Region 8 Telephone: 303-312-6137 Last EDR Contact: 04/29/2013 Next Scheduled EDR Contact: 08/12/2013 Data Release Frequency: Quarterly

INDIAN UST R7: Underground Storage Tanks on Indian Land

The Indian Underground Storage Tank (UST) database provides information about underground storage tanks on Indian land in EPA Region 7 (Iowa, Kansas, Missouri, Nebraska, and 9 Tribal Nations).

Date of Government Version: 12/31/2012	Source: EPA Region 7
Date Data Arrived at EDR: 02/28/2013	Telephone: 913-551-7003
Date Made Active in Reports: 04/12/2013	Last EDR Contact: 04/29/2013
Number of Days to Update: 43	Next Scheduled EDR Contact: 08/12/2013
	Data Release Frequency: Varies

INDIAN UST R6: Underground Storage Tanks on Indian Land

The Indian Underground Storage Tank (UST) database provides information about underground storage tanks on Indian land in EPA Region 6 (Louisiana, Arkansas, Oklahoma, New Mexico, Texas and 65 Tribes).

Date of Government Version: 05/10/2011	Source: EPA Region 6
Date Data Arrived at EDR: 05/11/2011	Telephone: 214-665-7591
Date Made Active in Reports: 06/14/2011	Last EDR Contact: 04/29/2013
Number of Days to Update: 34	Next Scheduled EDR Contact: 08/12/2013
	Data Release Frequency: Semi-Annually

INDIAN UST R5: Underground Storage Tanks on Indian Land

The Indian Underground Storage Tank (UST) database provides information about underground storage tanks on Indian land in EPA Region 5 (Michigan, Minnesota and Wisconsin and Tribal Nations).

Date of Government Version: 08/02/2012	
Date Data Arrived at EDR: 08/03/2012	
Date Made Active in Reports: 11/05/2012	
Number of Days to Update: 94	

Source: EPA Region 5 Telephone: 312-886-6136 Last EDR Contact: 04/29/2013 Next Scheduled EDR Contact: 08/12/2013 Data Release Frequency: Varies

INDIAN UST R4: Underground Storage Tanks on Indian Land

The Indian Underground Storage Tank (UST) database provides information about underground storage tanks on Indian land in EPA Region 4 (Alabama, Florida, Georgia, Kentucky, Mississippi, North Carolina, South Carolina, Tennessee and Tribal Nations)

Date of Government Version: 02/06/2013 Date Data Arrived at EDR: 02/08/2013 Date Made Active in Reports: 04/12/2013 Number of Days to Update: 63 Source: EPA Region 4 Telephone: 404-562-9424 Last EDR Contact: 04/29/2013 Next Scheduled EDR Contact: 08/12/2013 Data Release Frequency: Semi-Annually

INDIAN UST R1: Underground Storage Tanks on Indian Land

The Indian Underground Storage Tank (UST) database provides information about underground storage tanks on Indian land in EPA Region 1 (Connecticut, Maine, Massachusetts, New Hampshire, Rhode Island, Vermont and ten Tribal Nations).

Date of Government Version: 09/28/2012 Date Data Arrived at EDR: 11/07/2012 Date Made Active in Reports: 04/12/2013 Number of Days to Update: 156 Source: EPA, Region 1 Telephone: 617-918-1313 Last EDR Contact: 04/29/2013 Next Scheduled EDR Contact: 08/12/2013 Data Release Frequency: Varies

FEMA UST: Underground Storage Tank Listing

A listing of all FEMA owned underground storage tanks.

Date of Government Version: 01/01/2010 Date Data Arrived at EDR: 02/16/2010	Source: FEMA Telephone: 202-646-5797
Date Made Active in Reports: 04/12/2010	Last EDR Contact: 04/18/2013
Number of Days to Update: 55	Next Scheduled EDR Contact: 07/29/2013 Data Release Frequency: Varies

State and tribal voluntary cleanup sites

INDIAN VCP R7: Voluntary Cleanup Priority Lisitng A listing of voluntary cleanup priority sites located on Indian Land located in Region 7.	
Date of Government Version: 03/20/2008 Date Data Arrived at EDR: 04/22/2008 Date Made Active in Reports: 05/19/2008 Number of Days to Update: 27	Source: EPA, Region 7 Telephone: 913-551-7365 Last EDR Contact: 04/20/2009 Next Scheduled EDR Contact: 07/20/2009 Data Release Frequency: Varies

VCP: Voluntary Cleanup Program Properties

Contains low threat level properties with either confirmed or unconfirmed releases and the project proponents have request that DTSC oversee investigation and/or cleanup activities and have agreed to provide coverage for DTSC's costs.

Date of Government Version: 03/13/2013 Date Data Arrived at EDR: 03/14/2013 Date Made Active in Reports: 03/27/2013 Number of Days to Update: 13 Source: Department of Toxic Substances Control Telephone: 916-323-3400 Last EDR Contact: 05/07/2013 Next Scheduled EDR Contact: 08/19/2013 Data Release Frequency: Quarterly

INDIAN VCP R1: Voluntary Cleanup Priority Listing

A listing of voluntary cleanup priority sites located on Indian Land located in Region 1.

Date of Government Version: 09/28/2012	Source: EPA, Region 1
Date Data Arrived at EDR: 10/02/2012	Telephone: 617-918-1102
Date Made Active in Reports: 10/16/2012	Last EDR Contact: 04/05/2013
Number of Days to Update: 14	Next Scheduled EDR Contact: 07/15/2013
· ·	Data Release Frequency: Varies

ADDITIONAL ENVIRONMENTAL RECORDS

Local Brownfield lists

US BROWNFIELDS: A Listing of Brownfields Sites

Brownfields are real property, the expansion, redevelopment, or reuse of which may be complicated by the presence or potential presence of a hazardous substance, pollutant, or contaminant. Cleaning up and reinvesting in these properties takes development pressures off of undeveloped, open land, and both improves and protects the environment. Assessment, Cleanup and Redevelopment Exchange System (ACRES) stores information reported by EPA Brownfields grant recipients on brownfields properties assessed or cleaned up with grant funding as well as information on Targeted Brownfields Assessments performed by EPA Regions. A listing of ACRES Brownfield sites is obtained from Cleanups in My Community. Cleanups in My Community provides information on Brownfields properties for which information is reported back to EPA, as well as areas served by Brownfields grant programs.

Date of Government Version: 12/10/2012 Date Data Arrived at EDR: 12/11/2012 Date Made Active in Reports: 12/20/2012 Number of Days to Update: 9 Source: Environmental Protection Agency Telephone: 202-566-2777 Last EDR Contact: 03/26/2013 Next Scheduled EDR Contact: 07/08/2013 Data Release Frequency: Semi-Annually

Local Lists of Landfill / Solid Waste Disposal Sites

ODI: Open Dump Inventory An open dump is defined as a disposal facility that does not comply with one or more of the Part 257 or Part 258 Subtitle D Criteria.

Date of Government Version: 06/30/1985Source: Environmental Protection AgencyDate Data Arrived at EDR: 08/09/2004Telephone: 800-424-9346Date Made Active in Reports: 09/17/2004Last EDR Contact: 06/09/2004Number of Days to Update: 39Next Scheduled EDR Contact: N/A
Data Release Frequency: No Update Planned

DEBRIS REGION 9: Torres Martinez Reservation Illegal Dump Site Locations

A listing of illegal dump sites location on the Torres Martinez Indian Reservation located in eastern Riverside County and northern Imperial County, California.

Date of Government Version: 01/12/2009	
Date Data Arrived at EDR: 05/07/2009	
Date Made Active in Reports: 09/21/2009	
Number of Days to Update: 137	

Source: EPA, Region 9 Telephone: 415-947-4219 Last EDR Contact: 04/29/2013 Next Scheduled EDR Contact: 08/12/2013 Data Release Frequency: No Update Planned

WMUDS/SWAT: Waste Management Unit Database

Waste Management Unit Database System. WMUDS is used by the State Water Resources Control Board staff and the Regional Water Quality Control Boards for program tracking and inventory of waste management units. WMUDS is composed of the following databases: Facility Information, Scheduled Inspections Information, Waste Management Unit Information, SWAT Program Information, SWAT Report Summary Information, SWAT Report Summary Data, Chapter 15 (formerly Subchapter 15) Information, Chapter 15 Monitoring Parameters, TPCA Program Information, RCRA Program Information, Closure Information, and Interested Parties Information.

Date of Government Version: 04/01/2000 Date Data Arrived at EDR: 04/10/2000 Date Made Active in Reports: 05/10/2000 Number of Days to Update: 30	Source: State Water Resources Control Board Telephone: 916-227-4448 Last EDR Contact: 05/10/2013 Next Scheduled EDR Contact: 08/26/2013 Data Release Frequency: No Update Planned
SWRCY: Recycler Database A listing of recycling facilities in California.	
Date of Government Version: 03/18/2013 Date Data Arrived at EDR: 03/19/2013 Date Made Active in Reports: 03/27/2013 Number of Days to Update: 8	Source: Department of Conservation Telephone: 916-323-3836 Last EDR Contact: 03/19/2013 Next Scheduled EDR Contact: 07/01/2013 Data Release Frequency: Quarterly
HAULERS: Registered Waste Tire Haulers Listing A listing of registered waste tire haulers.	
Date of Government Version: 03/13/2013 Date Data Arrived at EDR: 03/14/2013 Date Made Active in Reports: 03/27/2013 Number of Days to Update: 13	Source: Integrated Waste Management Board Telephone: 916-341-6422 Last EDR Contact: 04/26/2013 Next Scheduled EDR Contact: 06/03/2013 Data Release Frequency: Varies
INDIAN ODI: Report on the Status of Open Dumps Location of open dumps on Indian land.	on Indian Lands
Date of Government Version: 12/31/1998 Date Data Arrived at EDR: 12/03/2007 Date Made Active in Reports: 01/24/2008 Number of Days to Update: 52	Source: Environmental Protection Agency Telephone: 703-308-8245 Last EDR Contact: 05/03/2013 Next Scheduled EDR Contact: 08/19/2013 Data Release Frequency: Varies

Local Lists of Hazardous waste / Contaminated Sites

US CDL: Clandestine Drug Labs

A listing of clandestine drug lab locations. The U.S. Department of Justice ("the Department") provides this web site as a public service. It contains addresses of some locations where law enforcement agencies reported they found chemicals or other items that indicated the presence of either clandestine drug laboratories or dumpsites. In most cases, the source of the entries is not the Department, and the Department has not verified the entry and does not guarantee its accuracy. Members of the public must verify the accuracy of all entries by, for example, contacting local law enforcement and local health departments.

Date of Government Version: 03/04/2013 Date Data Arrived at EDR: 03/12/2013 Date Made Active in Reports: 05/10/2013 Number of Days to Update: 59 Source: Drug Enforcement Administration Telephone: 202-307-1000 Last EDR Contact: 03/04/2013 Next Scheduled EDR Contact: 06/17/2013 Data Release Frequency: Quarterly

HIST CAL-SITES: Calsites Database

The Calsites database contains potential or confirmed hazardous substance release properties. In 1996, California EPA reevaluated and significantly reduced the number of sites in the Calsites database. No longer updated by the state agency. It has been replaced by ENVIROSTOR.

Date of Government Version: 08/08/2005 Date Data Arrived at EDR: 08/03/2006 Date Made Active in Reports: 08/24/2006 Number of Days to Update: 21 Source: Department of Toxic Substance Control Telephone: 916-323-3400 Last EDR Contact: 02/23/2009 Next Scheduled EDR Contact: 05/25/2009 Data Release Frequency: No Update Planned

SCH: School Property Evaluation Program

This category contains proposed and existing school sites that are being evaluated by DTSC for possible hazardous materials contamination. In some cases, these properties may be listed in the CalSites category depending on the level of threat to public health and safety or the environment they pose.

Date of Government Version: 03/13/2013	Source: Department of Toxic Substances Control
Date Data Arrived at EDR: 03/14/2013	Telephone: 916-323-3400
Date Made Active in Reports: 03/27/2013	Last EDR Contact: 05/07/2013
Number of Days to Update: 13	Next Scheduled EDR Contact: 08/19/2013
	Data Release Frequency: Quarterly

TOXIC PITS: Toxic Pits Cleanup Act Sites

Toxic PITS Cleanup Act Sites. TOXIC PITS identifies sites suspected of containing hazardous substances where cleanup has not yet been completed.

Date of Government Version: 07/01/1995 Date Data Arrived at EDR: 08/30/1995 Date Made Active in Reports: 09/26/1995 Number of Days to Update: 27 Source: State Water Resources Control Board Telephone: 916-227-4364 Last EDR Contact: 01/26/2009 Next Scheduled EDR Contact: 04/27/2009 Data Release Frequency: No Update Planned

CDL: Clandestine Drug Labs

A listing of drug lab locations. Listing of a location in this database does not indicate that any illegal drug lab materials were or were not present there, and does not constitute a determination that the location either requires or does not require additional cleanup work.

Date of Government Version: 06/30/2012	Source: Department of Toxic Substances Control
Date Data Arrived at EDR: 09/12/2012	Telephone: 916-255-6504
Date Made Active in Reports: 10/03/2012	Last EDR Contact: 04/01/2013
Number of Days to Update: 21	Next Scheduled EDR Contact: 07/15/2013
	Data Release Frequency: Varies

US HIST CDL: National Clandestine Laboratory Register

A listing of clandestine drug lab locations. The U.S. Department of Justice ("the Department") provides this web site as a public service. It contains addresses of some locations where law enforcement agencies reported they found chemicals or other items that indicated the presence of either clandestine drug laboratories or dumpsites. In most cases, the source of the entries is not the Department, and the Department has not verified the entry and does not guarantee its accuracy. Members of the public must verify the accuracy of all entries by, for example, contacting local law enforcement and local health departments.

Date of Government Version: 09/01/2007 Date Data Arrived at EDR: 11/19/2008 Date Made Active in Reports: 03/30/2009 Number of Days to Update: 131 Source: Drug Enforcement Administration Telephone: 202-307-1000 Last EDR Contact: 03/23/2009 Next Scheduled EDR Contact: 06/22/2009 Data Release Frequency: No Update Planned

Local Lists of Registered Storage Tanks

CA FID UST: Facility Inventory Database

The Facility Inventory Database (FID) contains a historical listing of active and inactive underground storage tank locations from the State Water Resource Control Board. Refer to local/county source for current data.

Date of Government Version: 10/31/1994 Date Data Arrived at EDR: 09/05/1995 Date Made Active in Reports: 09/29/1995 Number of Days to Update: 24	Source: California Environmental Protection Agency Telephone: 916-341-5851 Last EDR Contact: 12/28/1998 Next Scheduled EDR Contact: N/A Data Release Frequency: No Update Planned
UST MENDOCINO: Mendocino County UST Data A listing of underground storage tank locatio	
Date of Government Version: 09/23/2009 Date Data Arrived at EDR: 09/23/2009 Date Made Active in Reports: 10/01/2009 Number of Days to Update: 8	Source: Department of Public Health Telephone: 707-463-4466 Last EDR Contact: 03/04/2013 Next Scheduled EDR Contact: 06/17/2013 Data Release Frequency: Annually
HIST UST: Hazardous Substance Storage Container Database The Hazardous Substance Storage Container Database is a historical listing of UST sites. Refer to local/county source for current data.	
Date of Government Version: 10/15/1990 Date Data Arrived at EDR: 01/25/1991 Date Made Active in Reports: 02/12/1991 Number of Days to Update: 18	Source: State Water Resources Control Board Telephone: 916-341-5851 Last EDR Contact: 07/26/2001 Next Scheduled EDR Contact: N/A Data Release Frequency: No Update Planned
SWEEPS UST: SWEEPS UST Listing Statewide Environmental Evaluation and Planning System. This underground storage tank listing was updated and maintained by a company contacted by the SWRCB in the early 1990's. The listing is no longer updated or maintained. The local agency is the contact for more information on a site on the SWEEPS list.	
Date of Government Version: 06/01/1994 Date Data Arrived at EDR: 07/07/2005 Date Made Active in Reports: 08/11/2005 Number of Days to Update: 35	Source: State Water Resources Control Board Telephone: N/A Last EDR Contact: 06/03/2005 Next Scheduled EDR Contact: N/A Data Release Frequency: No Update Planned
Local Land Records	
LIENS 2: CERCLA Lien Information A Federal CERCLA ('Superfund') lien can exist by operation of law at any site or property at which EPA has spent Superfund monies. These monies are spent to investigate and address releases and threatened releases of contamination. CERCLIS provides information as to the identity of these sites and properties.	
Date of Government Version: 02/06/2013 Date Data Arrived at EDR: 04/25/2013 Date Made Active in Reports: 05/10/2013 Number of Days to Update: 15	Source: Environmental Protection Agency Telephone: 202-564-6023 Last EDR Contact: 04/29/2013 Next Scheduled EDR Contact: 08/12/2013 Data Release Frequency: Varies
LIENS: Environmental Liens Listing	

A listing of property locations with environmental liens for California where DTSC is a lien holder.

Date of Government Version: 03/15/2013	Source: Department of Toxic Substances Control
Date Data Arrived at EDR: 03/15/2013	Telephone: 916-323-3400
Date Made Active in Reports: 03/27/2013	Last EDR Contact: 03/11/2013
Number of Days to Update: 12	Next Scheduled EDR Contact: 06/24/2013
	Data Release Frequency: Varies

DEED: Deed Restriction Listing

Site Mitigation and Brownfields Reuse Program Facility Sites with Deed Restrictions & Hazardous Waste Management Program Facility Sites with Deed / Land Use Restriction. The DTSC Site Mitigation and Brownfields Reuse Program (SMBRP) list includes sites cleaned up under the program's oversight and generally does not include current or former hazardous waste facilities that required a hazardous waste facility permit. The list represents deed restrictions that are active. Some sites have multiple deed restrictions. The DTSC Hazardous Waste Management Program (HWMP) has developed a list of current or former hazardous waste facilities that have a recorded land use restriction at the local county recorder's office. The land use restrictions on this list were required by the DTSC HWMP as a result of the presence of hazardous substances that remain on site after the facility (or part of the facility) has been closed or cleaned up. The types of land use restriction include deed notice, deed restriction, or a land use restriction that binds current and future owners.

Date of Government Version: 03/11/2013 Date Data Arrived at EDR: 03/12/2013 Date Made Active in Reports: 03/25/2013 Number of Days to Update: 13 Source: Department of Toxic Substances Control Telephone: 916-323-3400 Last EDR Contact: 03/12/2013 Next Scheduled EDR Contact: 06/24/2013 Data Release Frequency: Semi-Annually

Records of Emergency Release Reports

HMIRS: Hazardous Materials Information Reporting System

Hazardous Materials Incident Report System. HMIRS contains hazardous material spill incidents reported to DOT.

Date of Government Version: 12/31/2012	Source: U.S. Department of Transportation
Date Data Arrived at EDR: 01/03/2013	Telephone: 202-366-4555
Date Made Active in Reports: 02/27/2013	Last EDR Contact: 04/02/2013
Number of Days to Update: 55	Next Scheduled EDR Contact: 07/15/2013
	Data Release Frequency: Annually

CHMIRS: California Hazardous Material Incident Report System

California Hazardous Material Incident Reporting System. CHMIRS contains information on reported hazardous material incidents (accidental releases or spills).

Date of Government Version: 12/06/2012	Source: Office of Emergency Services
Date Data Arrived at EDR: 01/29/2013	Telephone: 916-845-8400
Date Made Active in Reports: 03/19/2013	Last EDR Contact: 05/01/2013
Number of Days to Update: 49	Next Scheduled EDR Contact: 08/12/2013
	Data Release Frequency: Varies

LDS: Land Disposal Sites Listing

The Land Disposal program regulates of waste discharge to land for treatment, storage and disposal in waste management units.

Date of Government Version: 03/18/2013	Source: State Water Qualilty Control Board
Date Data Arrived at EDR: 03/19/2013	Telephone: 866-480-1028
Date Made Active in Reports: 03/27/2013	Last EDR Contact: 05/02/2013
Number of Days to Update: 8	Next Scheduled EDR Contact: 07/01/2013
	Data Release Frequency: Quarterly

MCS: Military Cleanup Sites Listing

The State Water Resources Control Board and nine Regional Water Quality Control Boards partner with the Department of Defense (DoD) through the Defense and State Memorandum of Agreement (DSMOA) to oversee the investigation and remediation of water quality issues at military facilities.

Date of Government Version: 03/18/2013	Source: State Water Resources Control Board
Date Data Arrived at EDR: 03/19/2013	Telephone: 866-480-1028
Date Made Active in Reports: 03/27/2013	Last EDR Contact: 05/02/2013
Number of Days to Update: 8	Next Scheduled EDR Contact: 07/01/2013
	Data Release Frequency: Quarterly

SPILLS 90: SPILLS90 data from FirstSearch

Spills 90 includes those spill and release records available exclusively from FirstSearch databases. Typically, they may include chemical, oil and/or hazardous substance spills recorded after 1990. Duplicate records that are already included in EDR incident and release records are not included in Spills 90.

Date of Government Version: 06/06/2012Source: FirstSearchDate Data Arrived at EDR: 01/03/2013Telephone: N/ADate Made Active in Reports: 02/22/2013Last EDR Contact: 01/03/2013Number of Days to Update: 50Next Scheduled EDR Contact: N/AData Release Frequency: No Update Planned

Other Ascertainable Records

RCRA NonGen / NLR: RCRA - Non Generators

RCRAInfo is EPA's comprehensive information system, providing access to data supporting the Resource Conservation and Recovery Act (RCRA) of 1976 and the Hazardous and Solid Waste Amendments (HSWA) of 1984. The database includes selective information on sites which generate, transport, store, treat and/or dispose of hazardous waste as defined by the Resource Conservation and Recovery Act (RCRA). Non-Generators do not presently generate hazardous waste.

Date of Government Version: 02/12/2013 Date Data Arrived at EDR: 02/15/2013 Date Made Active in Reports: 02/27/2013 Number of Days to Update: 12 Source: Environmental Protection Agency Telephone: (415) 495-8895 Last EDR Contact: 05/02/2013 Next Scheduled EDR Contact: 07/15/2013 Data Release Frequency: Varies

DOT OPS: Incident and Accident Data

Department of Transporation, Office of Pipeline Safety Incident and Accident data.

Date of Government Version: 07/31/2012Source: Department of Transporation, Office of Pipeline SafetyDate Data Arrived at EDR: 08/07/2012Telephone: 202-366-4595Date Made Active in Reports: 09/18/2012Last EDR Contact: 05/07/2013Number of Days to Update: 42Next Scheduled EDR Contact: 08/19/2013Data Release Frequency: Varies

DOD: Department of Defense Sites

This data set consists of federally owned or administered lands, administered by the Department of Defense, that have any area equal to or greater than 640 acres of the United States, Puerto Rico, and the U.S. Virgin Islands.

Date of Government Version: 12/31/2005 Date Data Arrived at EDR: 11/10/2006 Date Made Active in Reports: 01/11/2007 Number of Days to Update: 62 Source: USGS Telephone: 888-275-8747 Last EDR Contact: 04/19/2013 Next Scheduled EDR Contact: 07/29/2013 Data Release Frequency: Semi-Annually

FUDS: Formerly Used Defense Sites

The listing includes locations of Formerly Used Defense Sites properties where the US Army Corps of Engineers is actively working or will take necessary cleanup actions.

Date of Government Version: 12/31/2011
Date Data Arrived at EDR: 02/26/2013
Date Made Active in Reports: 03/13/2013
Number of Days to Update: 15

Source: U.S. Army Corps of Engineers Telephone: 202-528-4285 Last EDR Contact: 03/11/2013 Next Scheduled EDR Contact: 06/24/2013 Data Release Frequency: Varies

CONSENT: Superfund (CERCLA) Consent Decrees

Major legal settlements that establish responsibility and standards for cleanup at NPL (Superfund) sites. Released periodically by United States District Courts after settlement by parties to litigation matters.

Date of Government Version: 12/31/2011 Date Data Arrived at EDR: 01/15/2013 Date Made Active in Reports: 03/13/2013 Number of Days to Update: 57	Source: Department of Justice, Consent Decree Library Telephone: Varies Last EDR Contact: 04/01/2013 Next Scheduled EDR Contact: 07/15/2013 Data Release Frequency: Varies
ROD: Records Of Decision Record of Decision. ROD documents mandat and health information to aid in the cleanup.	e a permanent remedy at an NPL (Superfund) site containing technical
Date of Government Version: 12/18/2012 Date Data Arrived at EDR: 03/13/2013 Date Made Active in Reports: 04/12/2013 Number of Days to Update: 30	Source: EPA Telephone: 703-416-0223 Last EDR Contact: 03/13/2013 Next Scheduled EDR Contact: 06/24/2013 Data Release Frequency: Annually
shut down, large piles of the sand-like materia the ore. Levels of human exposure to radioa	s for federal government use in national defense programs. When the mills al (mill tailings) remain after uranium has been extracted from ctive materials from the piles are low; however, in some cases tailings ne potential health hazards of the tailings were recognized.
Date of Government Version: 09/14/2010 Date Data Arrived at EDR: 10/07/2011 Date Made Active in Reports: 03/01/2012 Number of Days to Update: 146	Source: Department of Energy Telephone: 505-845-0011 Last EDR Contact: 02/25/2013 Next Scheduled EDR Contact: 06/10/2013 Data Release Frequency: Varies
US MINES: Mines Master Index File Contains all mine identification numbers issue violation information.	ed for mines active or opened since 1971. The data also includes
Date of Government Version: 02/05/2013 Date Data Arrived at EDR: 04/18/2013 Date Made Active in Reports: 05/10/2013 Number of Days to Update: 22	Source: Department of Labor, Mine Safety and Health Administration Telephone: 303-231-5959 Last EDR Contact: 03/06/2013 Next Scheduled EDR Contact: 06/17/2013 Data Release Frequency: Semi-Annually
TRIS: Toxic Chemical Release Inventory System Toxic Release Inventory System. TRIS identiti land in reportable quantities under SARA Title	fies facilities which release toxic chemicals to the air, water and e III Section 313.

Toxic Substances Control Act. TSCA identifies manufacturers and importers of chemical substances included on the TSCA Chemical Substance Inventory list. It includes data on the production volume of these substances by plant site.

Source: EPA Telephone: 202-260-5521 Last EDR Contact: 03/28/2013 Next Scheduled EDR Contact: 07/08/2013
Data Release Frequency: Every 4 Years

FTTS: FIFRA/ TSCA Tracking System - FIFRA (Federal Insecticide, Fungicide, & Rodenticide Act)/TSCA (Toxic Substances Control Act) FTTS tracks administrative cases and pesticide enforcement actions and compliance activities related to FIFRA, TSCA and EPCRA (Emergency Planning and Community Right-to-Know Act). To maintain currency, EDR contacts the Agency on a quarterly basis.

Date of Government Version: 04/09/2009	Source: EPA/Office of Prevention, Pesticides and Toxic Substances
Date Data Arrived at EDR: 04/16/2009	Telephone: 202-566-1667
Date Made Active in Reports: 05/11/2009	Last EDR Contact: 02/25/2013
Number of Days to Update: 25	Next Scheduled EDR Contact: 06/10/2013
	Data Release Frequency: Quarterly

FTTS INSP: FIFRA/ TSCA Tracking System - FIFRA (Federal Insecticide, Fungicide, & Rodenticide Act)/TSCA (Toxic Substances Control Act) A listing of FIFRA/TSCA Tracking System (FTTS) inspections and enforcements.

Date of Government Version: 04/09/2009	Source: EPA
Date Data Arrived at EDR: 04/16/2009	Telephone: 202-566-1667
Date Made Active in Reports: 05/11/2009	Last EDR Contact: 02/25/2013
Number of Days to Update: 25	Next Scheduled EDR Contact: 06/10/2013
	Data Release Frequency: Quarterly

HIST FTTS: FIFRA/TSCA Tracking System Administrative Case Listing

A complete administrative case listing from the FIFRA/TSCA Tracking System (FTTS) for all ten EPA regions. The information was obtained from the National Compliance Database (NCDB). NCDB supports the implementation of FIFRA (Federal Insecticide, Fungicide, and Rodenticide Act) and TSCA (Toxic Substances Control Act). Some EPA regions are now closing out records. Because of that, and the fact that some EPA regions are not providing EPA Headquarters with updated records, it was decided to create a HIST FTTS database. It included records that may not be included in the newer FTTS database updates. This database is no longer updated.

Date of Government Version: 10/19/2006 Date Data Arrived at EDR: 03/01/2007 Date Made Active in Reports: 04/10/2007 Number of Days to Update: 40 Source: Environmental Protection Agency Telephone: 202-564-2501 Last EDR Contact: 12/17/2007 Next Scheduled EDR Contact: 03/17/2008 Data Release Frequency: No Update Planned

HIST FTTS INSP: FIFRA/TSCA Tracking System Inspection & Enforcement Case Listing

A complete inspection and enforcement case listing from the FIFRA/TSCA Tracking System (FTTS) for all ten EPA regions. The information was obtained from the National Compliance Database (NCDB). NCDB supports the implementation of FIFRA (Federal Insecticide, Fungicide, and Rodenticide Act) and TSCA (Toxic Substances Control Act). Some EPA regions are now closing out records. Because of that, and the fact that some EPA regions are not providing EPA Headquarters with updated records, it was decided to create a HIST FTTS database. It included records that may not be included in the newer FTTS database updates. This database is no longer updated.

Date of Government Version: 10/19/2006 Date Data Arrived at EDR: 03/01/2007 Date Made Active in Reports: 04/10/2007 Number of Days to Update: 40 Source: Environmental Protection Agency Telephone: 202-564-2501 Last EDR Contact: 12/17/2008 Next Scheduled EDR Contact: 03/17/2008 Data Release Frequency: No Update Planned

SSTS: Section 7 Tracking Systems

Section 7 of the Federal Insecticide, Fungicide and Rodenticide Act, as amended (92 Stat. 829) requires all registered pesticide-producing establishments to submit a report to the Environmental Protection Agency by March 1st each year. Each establishment must report the types and amounts of pesticides, active ingredients and devices being produced, and those having been produced and sold or distributed in the past year.

Date of Government Version: 12/31/2009 Date Data Arrived at EDR: 12/10/2010 Date Made Active in Reports: 02/25/2011 Number of Days to Update: 77 Source: EPA Telephone: 202-564-4203 Last EDR Contact: 04/29/2013 Next Scheduled EDR Contact: 08/12/2013 Data Release Frequency: Annually

ICIS: Integrated Compliance Information System

The Integrated Compliance Information System (ICIS) supports the information needs of the national enforcement and compliance program as well as the unique needs of the National Pollutant Discharge Elimination System (NPDES) program.

Date of Government Version: 07/20/2011	Source: Environmental Protection Agency
Date Data Arrived at EDR: 11/10/2011	Telephone: 202-564-5088
Date Made Active in Reports: 01/10/2012	Last EDR Contact: 04/15/2013
Number of Days to Update: 61	Next Scheduled EDR Contact: 07/29/2013
	Data Release Frequency: Quarterly

PADS: PCB Activity Database System

PCB Activity Database. PADS Identifies generators, transporters, commercial storers and/or brokers and disposers of PCB's who are required to notify the EPA of such activities.

Date of Government Version: 11/01/2012	Source: EPA
Date Data Arrived at EDR: 01/16/2013	Telephone: 202-566-0500
Date Made Active in Reports: 05/10/2013	Last EDR Contact: 04/19/2013
Number of Days to Update: 114	Next Scheduled EDR Contact: 07/29/2013
	Data Release Frequency: Annually

MLTS: Material Licensing Tracking System

MLTS is maintained by the Nuclear Regulatory Commission and contains a list of approximately 8,100 sites which possess or use radioactive materials and which are subject to NRC licensing requirements. To maintain currency, EDR contacts the Agency on a quarterly basis.

Date of Government Version: 06/21/2011	5
Date Data Arrived at EDR: 07/15/2011	٦
Date Made Active in Reports: 09/13/2011	L
Number of Days to Update: 60	Ν

Source: Nuclear Regulatory Commission Telephone: 301-415-7169 Last EDR Contact: 03/11/2013 Next Scheduled EDR Contact: 06/24/2013 Data Release Frequency: Quarterly

RADINFO: Radiation Information Database

The Radiation Information Database (RADINFO) contains information about facilities that are regulated by U.S. Environmental Protection Agency (EPA) regulations for radiation and radioactivity.

Date of Government Version: 04/09/2013	Source: Environmental Protection Agency
Date Data Arrived at EDR: 04/11/2013	Telephone: 202-343-9775
Date Made Active in Reports: 05/10/2013	Last EDR Contact: 04/11/2013
Number of Days to Update: 29	Next Scheduled EDR Contact: 07/22/2013
	Data Release Frequency: Quarterly

FINDS: Facility Index System/Facility Registry System

Facility Index System. FINDS contains both facility information and 'pointers' to other sources that contain more detail. EDR includes the following FINDS databases in this report: PCS (Permit Compliance System), AIRS (Aerometric Information Retrieval System), DOCKET (Enforcement Docket used to manage and track information on civil judicial enforcement cases for all environmental statutes), FURS (Federal Underground Injection Control), C-DOCKET (Criminal Docket System used to track criminal enforcement actions for all environmental statutes), FFIS (Federal Facilities Information System), STATE (State Environmental Laws and Statutes), and PADS (PCB Activity Data System).

Date of Government Version: 10/23/2011		
Date Data Arrived at EDR: 12/13/2011		
Date Made Active in Reports: 03/01/2012		
Number of Days to Update: 79		

Source: EPA Telephone: (415) 947-8000 Last EDR Contact: 03/12/2013 Next Scheduled EDR Contact: 06/24/2013 Data Release Frequency: Quarterly

RAATS: RCRA Administrative Action Tracking System

RCRA Administration Action Tracking System. RAATS contains records based on enforcement actions issued under RCRA pertaining to major violators and includes administrative and civil actions brought by the EPA. For administration actions after September 30, 1995, data entry in the RAATS database was discontinued. EPA will retain a copy of the database for historical records. It was necessary to terminate RAATS because a decrease in agency resources made it impossible to continue to update the information contained in the database.

Date of Government Version: 04/17/1995 Date Data Arrived at EDR: 07/03/1995 Date Made Active in Reports: 08/07/1995 Number of Days to Update: 35 Source: EPA Telephone: 202-564-4104 Last EDR Contact: 06/02/2008 Next Scheduled EDR Contact: 09/01/2008 Data Release Frequency: No Update Planned

RMP: Risk Management Plans

When Congress passed the Clean Air Act Amendments of 1990, it required EPA to publish regulations and guidance for chemical accident prevention at facilities using extremely hazardous substances. The Risk Management Program Rule (RMP Rule) was written to implement Section 112(r) of these amendments. The rule, which built upon existing industry codes and standards, requires companies of all sizes that use certain flammable and toxic substances to develop a Risk Management Program, which includes a(n): Hazard assessment that details the potential effects of an accidental release, an accident history of the last five years, and an evaluation of worst-case and alternative accidental releases; Prevention program that includes safety precautions and maintenance, monitoring, and employee training measures; and Emergency response program that spells out emergency health care, employee training measures and procedures for informing the public and response agencies (e.g the fire department) should an accident occur.

Date of Government Version: 05/08/2012 Date Data Arrived at EDR: 05/25/2012 Date Made Active in Reports: 07/10/2012 Number of Days to Update: 46 Source: Environmental Protection Agency Telephone: 202-564-8600 Last EDR Contact: 04/29/2013 Next Scheduled EDR Contact: 08/12/2013 Data Release Frequency: Varies

BRS: Biennial Reporting System

The Biennial Reporting System is a national system administered by the EPA that collects data on the generation and management of hazardous waste. BRS captures detailed data from two groups: Large Quantity Generators (LQG) and Treatment, Storage, and Disposal Facilities.

Date of Government Version: 12/31/2011 Date Data Arrived at EDR: 02/26/2013 Date Made Active in Reports: 04/19/2013 Number of Days to Update: 52 Source: EPA/NTIS Telephone: 800-424-9346 Last EDR Contact: 02/26/2013 Next Scheduled EDR Contact: 06/10/2013 Data Release Frequency: Biennially

CA BOND EXP. PLAN: Bond Expenditure Plan

Department of Health Services developed a site-specific expenditure plan as the basis for an appropriation of Hazardous Substance Cleanup Bond Act funds. It is not updated.

Date of Government Version: 01/01/1989 Date Data Arrived at EDR: 07/27/1994 Date Made Active in Reports: 08/02/1994 Number of Days to Update: 6 Source: Department of Health Services Telephone: 916-255-2118 Last EDR Contact: 05/31/1994 Next Scheduled EDR Contact: N/A Data Release Frequency: No Update Planned

NPDES: NPDES Permits Listing

A listing of NPDES permits, including stormwater.

Date of Government Version: 02/18/2013	Source: State Water Resources Control Board
Date Data Arrived at EDR: 02/18/2013	Telephone: 916-445-9379
Date Made Active in Reports: 03/20/2013	Last EDR Contact: 02/18/2013
Number of Days to Update: 30	Next Scheduled EDR Contact: 06/03/2013
	Data Release Frequency: Quarterly

UIC: UIC Listing

A listing of underground control injection wells.

Date of Government Version: 03/05/2013 Date Data Arrived at EDR: 03/19/2013 Date Made Active in Reports: 03/27/2013 Number of Days to Update: 8 Source: Deaprtment of Conservation Telephone: 916-445-2408 Last EDR Contact: 03/19/2013 Next Scheduled EDR Contact: 12/31/2012 Data Release Frequency: Varies

CORTESE: "Cortese" Hazardous Waste & Substances Sites List The sites for the list are designated by the State Water Resource Control Board (LUST), the Integrated Waste Board (SWF/LS), and the Department of Toxic Substances Control (Cal-Sites).		
Date of Government Version: 01/02/2013 Date Data Arrived at EDR: 01/03/2013 Date Made Active in Reports: 02/22/2013 Number of Days to Update: 50	Source: CAL EPA/Office of Emergency Information Telephone: 916-323-3400 Last EDR Contact: 04/02/2013 Next Scheduled EDR Contact: 07/15/2013 Data Release Frequency: Quarterly	
HIST CORTESE: Hazardous Waste & Substance Site List The sites for the list are designated by the State Water Resource Control Board [LUST], the Integrated Waste Board [SWF/LS], and the Department of Toxic Substances Control [CALSITES]. This listing is no longer updated by the state agency.		
Date of Government Version: 04/01/2001 Date Data Arrived at EDR: 01/22/2009 Date Made Active in Reports: 04/08/2009 Number of Days to Update: 76	Source: Department of Toxic Substances Control Telephone: 916-323-3400 Last EDR Contact: 01/22/2009 Next Scheduled EDR Contact: N/A Data Release Frequency: No Update Planned	
NOTIFY 65: Proposition 65 Records Listings of all Proposition 65 incidents reported to counties by the State Water Resources Control Board and the Regional Water Quality Control Board. This database is no longer updated by the reporting agency.		
Date of Government Version: 10/21/1993 Date Data Arrived at EDR: 11/01/1993 Date Made Active in Reports: 11/19/1993 Number of Days to Update: 18	Source: State Water Resources Control Board Telephone: 916-445-3846 Last EDR Contact: 03/25/2013 Next Scheduled EDR Contact: 07/08/2013 Data Release Frequency: No Update Planned	
DRYCLEANERS: Cleaner Facilities A list of drycleaner related facilities that have EPA ID numbers. These are facilities with certain SIC codes: power laundries, family and commercial; garment pressing and cleaner's agents; linen supply; coin-operated laundries and cleaning; drycleaning plants, except rugs; carpet and upholster cleaning; industrial launderers; laundry and garment services.		
Date of Government Version: 12/11/2012 Date Data Arrived at EDR: 12/12/2012 Date Made Active in Reports: 01/04/2013 Number of Days to Update: 23	Source: Department of Toxic Substance Control Telephone: 916-327-4498 Last EDR Contact: 03/11/2013 Next Scheduled EDR Contact: 12/24/2012 Data Release Frequency: Annually	
WIP: Well Investigation Program Case List Well Investigation Program case in the San G	Gabriel and San Fernando Valley area.	
Date of Government Version: 07/03/2009 Date Data Arrived at EDR: 07/21/2009 Date Made Active in Reports: 08/03/2009 Number of Days to Update: 13	Source: Los Angeles Water Quality Control Board Telephone: 213-576-6726 Last EDR Contact: 04/01/2013 Next Scheduled EDR Contact: 07/15/2013 Data Release Frequency: Varies	
ENF: Enforcement Action Listing A listing of Water Board Enforcement Actions. Formal is everything except Oral/Verbal Communication, Notice of Violation, Expedited Payment Letter, and Staff Enforcement Letter.		
Date of Government Version: 01/08/2013 Date Data Arrived at EDR: 01/29/2013 Date Made Active in Reports: 03/19/2013 Number of Days to Update: 49	Source: State Water Resoruces Control Board Telephone: 916-445-9379 Last EDR Contact: 04/26/2013 Next Scheduled EDR Contact: 08/12/2013 Data Release Frequency: Varies	

Data Release Frequency: Varies

HAZNET: Facility and Manifest Data

Facility and Manifest Data. The data is extracted from the copies of hazardous waste manifests received each year by the DTSC. The annual volume of manifests is typically 700,000 - 1,000,000 annually, representing approximately 350,000 - 500,000 shipments. Data are from the manifests submitted without correction, and therefore many contain some invalid values for data elements such as generator ID, TSD ID, waste category, and disposal method.

Date of Government Version: 12/31/2011 Date Data Arrived at EDR: 06/22/2012 Date Made Active in Reports: 07/06/2012 Number of Days to Update: 14	Source: California Environmental Protection Agency Telephone: 916-255-1136 Last EDR Contact: 04/19/2013 Next Scheduled EDR Contact: 07/29/2013 Data Release Frequency: Annually	
EMI: Emissions Inventory Data Toxics and criteria pollutant emissions data co	ollected by the ARB and local air pollution agencies.	
Date of Government Version: 12/31/2008 Date Data Arrived at EDR: 09/29/2010 Date Made Active in Reports: 10/18/2010 Number of Days to Update: 19	Source: California Air Resources Board Telephone: 916-322-2990 Last EDR Contact: 03/29/2013 Next Scheduled EDR Contact: 07/08/2013 Data Release Frequency: Varies	
INDIAN RESERV: Indian Reservations This map layer portrays Indian administered la than 640 acres.	ands of the United States that have any area equal to or greater	
Date of Government Version: 12/31/2005 Date Data Arrived at EDR: 12/08/2006 Date Made Active in Reports: 01/11/2007 Number of Days to Update: 34	Source: USGS Telephone: 202-208-3710 Last EDR Contact: 04/19/2013 Next Scheduled EDR Contact: 07/29/2013 Data Release Frequency: Semi-Annually	
SCRD DRYCLEANERS: State Coalition for Remediation of Drycleaners Listing The State Coalition for Remediation of Drycleaners was established in 1998, with support from the U.S. EPA Office of Superfund Remediation and Technology Innovation. It is comprised of representatives of states with established drycleaner remediation programs. Currently the member states are Alabama, Connecticut, Florida, Illinois, Kansas, Minnesota, Missouri, North Carolina, Oregon, South Carolina, Tennessee, Texas, and Wisconsin.		
Date of Government Version: 03/07/2011 Date Data Arrived at EDR: 03/09/2011 Date Made Active in Reports: 05/02/2011 Number of Days to Update: 54	Source: Environmental Protection Agency Telephone: 615-532-8599 Last EDR Contact: 05/06/2013 Next Scheduled EDR Contact: 08/05/2013 Data Release Frequency: Varies	
US FIN ASSUR: Financial Assurance Information All owners and operators of facilities that treat, store, or dispose of hazardous waste are required to provide proof that they will have sufficient funds to pay for the clean up, closure, and post-closure care of their facilities.		
Date of Government Version: 03/04/2013 Date Data Arrived at EDR: 03/15/2013 Date Made Active in Reports: 05/10/2013 Number of Days to Update: 56	Source: Environmental Protection Agency Telephone: 202-566-1917 Last EDR Contact: 02/19/2013 Next Scheduled EDR Contact: 06/03/2013 Data Release Frequency: Quarterly	
PCB TRANSFORMER: PCB Transformer Registration Database The database of PCB transformer registrations that includes all PCB registration submittals.		
Date of Government Version: 02/01/2011 Date Data Arrived at EDR: 10/19/2011 Date Made Active in Reports: 01/10/2012 Number of Days to Update: 83	Source: Environmental Protection Agency Telephone: 202-566-0517 Last EDR Contact: 05/03/2013 Next Scheduled EDR Contact: 08/12/2013	

Data Release Frequency: Varies

PROC: Certified Processors Database A listing of certified processors.		
Date of Government Version: 03/18/2013 Date Data Arrived at EDR: 03/19/2013 Date Made Active in Reports: 03/27/2013 Number of Days to Update: 8	Source: Department of Conservation Telephone: 916-323-3836 Last EDR Contact: 03/19/2013 Next Scheduled EDR Contact: 07/01/2013 Data Release Frequency: Quarterly	
MWMP: Medical Waste Management Program Listing The Medical Waste Management Program (MWMP) ensures the proper handling and disposal of medical waste by permitting and inspecting medical waste Offsite Treatment Facilities (PDF) and Transfer Stations (PDF) throughout the state. MWMP also oversees all Medical Waste Transporters.		
Date of Government Version: 03/06/2013 Date Data Arrived at EDR: 03/12/2013 Date Made Active in Reports: 03/25/2013 Number of Days to Update: 13	Source: Department of Public Health Telephone: 916-558-1784 Last EDR Contact: 03/11/2013 Next Scheduled EDR Contact: 06/24/2013 Data Release Frequency: Varies	
COAL ASH DOE: Sleam-Electric Plan Operation Data A listing of power plants that store ash in surface ponds.		
Date of Government Version: 12/31/2005 Date Data Arrived at EDR: 08/07/2009 Date Made Active in Reports: 10/22/2009 Number of Days to Update: 76	Source: Department of Energy Telephone: 202-586-8719 Last EDR Contact: 04/18/2013 Next Scheduled EDR Contact: 07/29/2013 Data Release Frequency: Varies	
COAL ASH EPA: Coal Combustion Residues Surface A listing of coal combustion residues surface in	ce Impoundments List noundments with high hazard potential ratings.	
Date of Government Version: 08/17/2010 Date Data Arrived at EDR: 01/03/2011 Date Made Active in Reports: 03/21/2011 Number of Days to Update: 77	Source: Environmental Protection Agency Telephone: N/A Last EDR Contact: 03/15/2013 Next Scheduled EDR Contact: 06/24/2013 Data Release Frequency: Varies	
HWT: Registered Hazardous Waste Transporter Database A listing of hazardous waste transporters. In California, unless specifically exempted, it is unlawful for any person to transport hazardous wastes unless the person holds a valid registration issued by DTSC. A hazardous waste transporter registration is valid for one year and is assigned a unique registration number.		
Date of Government Version: 01/15/2013 Date Data Arrived at EDR: 01/15/2013 Date Made Active in Reports: 02/22/2013 Number of Days to Update: 38	Source: Department of Toxic Substances Control Telephone: 916-440-7145 Last EDR Contact: 04/16/2013 Next Scheduled EDR Contact: 07/29/2013 Data Release Frequency: Quarterly	
HWP: EnviroStor Permitted Facilities Listing Detailed information on permitted hazardous waste facilities and corrective action ("cleanups") tracked in EnviroStor.		
Date of Government Version: 02/25/2013 Date Data Arrived at EDR: 02/26/2013 Date Made Active in Reports: 03/25/2013 Number of Days to Update: 27	Source: Department of Toxic Substances Control Telephone: 916-323-3400 Last EDR Contact: 02/26/2013 Next Scheduled EDR Contact: 06/10/2013 Data Release Frequency: Quarterly	
Financial Assurance 2: Financial Assurance Informa	ation Listing	

A listing of financial assurance information for solid waste facilities. Financial assurance is intended to ensure that resources are available to pay for the cost of closure, post-closure care, and corrective measures if the owner or operator of a regulated facility is unable or unwilling to pay.

Date of Government Version: 02/19/2013 Date Data Arrived at EDR: 02/20/2013 Date Made Active in Reports: 03/20/2013 Number of Days to Update: 28	Source: California Integrated Waste Management Board Telephone: 916-341-6066 Last EDR Contact: 02/18/2013 Next Scheduled EDR Contact: 06/03/2013 Data Release Frequency: Varies
Financial Assurance 1: Financial Assurance Inform Financial Assurance information	ation Listing
Date of Government Version: 03/01/2007 Date Data Arrived at EDR: 06/01/2007 Date Made Active in Reports: 06/29/2007 Number of Days to Update: 28	Source: Department of Toxic Substances Control Telephone: 916-255-3628 Last EDR Contact: 05/03/2013 Next Scheduled EDR Contact: 08/12/2013 Data Release Frequency: Varies
LEAD SMELTER 1: Lead Smelter Sites A listing of former lead smelter site locations.	
Date of Government Version: 01/29/2013 Date Data Arrived at EDR: 02/14/2013 Date Made Active in Reports: 02/27/2013 Number of Days to Update: 13	Source: Environmental Protection Agency Telephone: 703-603-8787 Last EDR Contact: 04/08/2013 Next Scheduled EDR Contact: 07/22/2013 Data Release Frequency: Varies
LEAD SMELTER 2: Lead Smelter Sites A list of several hundred sites in the U.S. where secondary lead smelting was done from 1931and 1964. These sites may pose a threat to public health through ingestion or inhalation of contaminated soil or dust	

Date of Government Version: 04/05/2001 Date Data Arrived at EDR: 10/27/2010 Date Made Active in Reports: 12/02/2010 Number of Days to Update: 36

Source: American Journal of Public Health Telephone: 703-305-6451 Last EDR Contact: 12/02/2009 Next Scheduled EDR Contact: N/A Data Release Frequency: No Update Planned

2020 COR ACTION: 2020 Corrective Action Program List

The EPA has set ambitious goals for the RCRA Corrective Action program by creating the 2020 Corrective Action Universe. This RCRA cleanup baseline includes facilities expected to need corrective action. The 2020 universe contains a wide variety of sites. Some properties are heavily contaminated while others were contaminated but have since been cleaned up. Still others have not been fully investigated yet, and may require little or no remediation. Inclusion in the 2020 Universe does not necessarily imply failure on the part of a facility to meet its RCRA obligations.

Date of Government Version: 11/11/2011 Date Data Arrived at EDR: 05/18/2012 Date Made Active in Reports: 05/25/2012 Number of Days to Update: 7

Source: Environmental Protection Agency Telephone: 703-308-4044 Last EDR Contact: 02/15/2013 Next Scheduled EDR Contact: 05/27/2013 Data Release Frequency: Varies

FEDLAND: Federal and Indian Lands

Federally and Indian administrated lands of the United States. Lands included are administrated by: Army Corps of Engineers, Bureau of Reclamation, National Wild and Scenic River, National Wildlife Refuge, Public Domain Land, Wilderness, Wilderness Study Area, Wildlife Management Area, Bureau of Indian Affairs, Bureau of Land Management, Department of Justice, Forest Service, Fish and Wildlife Service, National Park Service.

Date of Government Version: 12/31/2005 Date Data Arrived at EDR: 02/06/2006 Date Made Active in Reports: 01/11/2007 Number of Days to Update: 339

Source: U.S. Geological Survey Telephone: 888-275-8747 Last EDR Contact: 04/19/2013 Next Scheduled EDR Contact: 07/29/2013 Data Release Frequency: N/A

PRP: Potentially Responsible Parties A listing of verified Potentially Responsible Parties Date of Government Version: 12/02/2012 Source: EPA Date Data Arrived at EDR: 01/03/2013 Telephone: 202-564-6023 Date Made Active in Reports: 03/13/2013 Last EDR Contact: 04/04/2013 Next Scheduled EDR Contact: 07/15/2013 Number of Days to Update: 69 Data Release Frequency: Quarterly WDS: Waste Discharge System Sites which have been issued waste discharge requirements. Date of Government Version: 06/19/2007 Source: State Water Resources Control Board Date Data Arrived at EDR: 06/20/2007 Telephone: 916-341-5227 Last EDR Contact: 02/25/2013 Date Made Active in Reports: 06/29/2007 Number of Days to Update: 9 Next Scheduled EDR Contact: 06/10/2013 Data Release Frequency: Quarterly US AIRS (AFS): Aerometric Information Retrieval System Facility Subsystem (AFS) The database is a sub-system of Aerometric Information Retrieval System (AIRS). AFS contains compliance data on air pollution point sources regulated by the U.S. EPA and/or state and local air regulatory agencies. This information comes from source reports by various stationary sources of air pollution, such as electric power plants, steel mills, factories, and universities, and provides information about the air pollutants they produce. Action, air program, air program pollutant, and general level plant data. It is used to track emissions and compliance data from industrial plants. Date of Government Version: 01/23/2013 Source: EPA Date Data Arrived at EDR: 01/30/2013 Telephone: 202-564-5962 Date Made Active in Reports: 05/10/2013 Last EDR Contact: 04/01/2013 Number of Days to Update: 100 Next Scheduled EDR Contact: 07/15/2013 Data Release Frequency: Annually US AIRS MINOR: Air Facility System Data A listing of minor source facilities. Date of Government Version: 01/23/2013 Source: EPA Date Data Arrived at EDR: 01/30/2013 Telephone: 202-564-5962 Last EDR Contact: 04/01/2013 Date Made Active in Reports: 05/10/2013 Number of Days to Update: 100 Next Scheduled EDR Contact: 07/15/2013 Data Release Frequency: Annually

EPA WATCH LIST: EPA WATCH LIST

EPA maintains a "Watch List" to facilitate dialogue between EPA, state and local environmental agencies on enforcement matters relating to facilities with alleged violations identified as either significant or high priority. Being on the Watch List does not mean that the facility has actually violated the law only that an investigation by EPA or a state or local environmental agency has led those organizations to allege that an unproven violation has in fact occurred. Being on the Watch List does not represent a higher level of concern regarding the alleged violations that were detected, but instead indicates cases requiring additional dialogue between EPA, state and local agencies - primarily because of the length of time the alleged violation has gone unaddressed or unresolved.

Date of Government Version: 12/31/2012 Date Data Arrived at EDR: 02/18/2013 Date Made Active in Reports: 05/10/2013 Number of Days to Update: 81 Source: Environmental Protection Agency Telephone: 617-520-3000 Last EDR Contact: 02/12/2013 Next Scheduled EDR Contact: 05/27/2013 Data Release Frequency: Quarterly

EDR HIGH RISK HISTORICAL RECORDS

EDR Exclusive Records

EDR MGP: EDR Proprietary Manufactured Gas Plants

The EDR Proprietary Manufactured Gas Plant Database includes records of coal gas plants (manufactured gas plants) compiled by EDR's researchers. Manufactured gas sites were used in the United States from the 1800's to 1950's to produce a gas that could be distributed and used as fuel. These plants used whale oil, rosin, coal, or a mixture of coal, oil, and water that also produced a significant amount of waste. Many of the byproducts of the gas production, such as coal tar (oily waste containing volatile and non-volatile chemicals), sludges, oils and other compounds are potentially hazardous to human health and the environment. The byproduct from this process was frequently disposed of directly at the plant site and can remain or spread slowly, serving as a continuous source of soil and groundwater contamination.

Date of Government Version: N/A Date Data Arrived at EDR: N/A Date Made Active in Reports: N/A Number of Days to Update: N/A Source: EDR, Inc. Telephone: N/A Last EDR Contact: N/A Next Scheduled EDR Contact: N/A Data Release Frequency: No Update Planned

EDR US Hist Auto Stat: EDR Exclusive Historic Gas Stations

EDR has searched selected national collections of business directories and has collected listings of potential gas station/filling station/service station sites that were available to EDR researchers. EDR's review was limited to those categories of sources that might, in EDR's opinion, include gas station/filling station/service station establishments. The categories reviewed included, but were not limited to gas, gas station, gasoline station, filling station, auto, automobile repair, auto service station, service station, etc. This database falls within a category of information EDR classifies as "High Risk Historical Records", or HRHR. EDR's HRHR effort presents unique and sometimes proprietary data about past sites and operations that typically create environmental concerns, but may not show up in current government records searches.

Date of Government Version: N/A Date Data Arrived at EDR: N/A Date Made Active in Reports: N/A Number of Days to Update: N/A Source: EDR, Inc. Telephone: N/A Last EDR Contact: N/A Next Scheduled EDR Contact: N/A Data Release Frequency: Varies

EDR US Hist Cleaners: EDR Exclusive Historic Dry Cleaners

EDR has searched selected national collections of business directories and has collected listings of potential dry cleaner sites that were available to EDR researchers. EDR's review was limited to those categories of sources that might, in EDR's opinion, include dry cleaning establishments. The categories reviewed included, but were not limited to dry cleaners, cleaners, laundry, laundromat, cleaning/laundry, wash & dry etc. This database falls within a category of information EDR classifies as "High Risk Historical Records", or HRHR. EDR's HRHR effort presents unique and sometimes proprietary data about past sites and operations that typically create environmental concerns, but may not show up in current government records searches.

Date of Government Version: N/A Date Data Arrived at EDR: N/A Date Made Active in Reports: N/A Number of Days to Update: N/A Source: EDR, Inc. Telephone: N/A Last EDR Contact: N/A Next Scheduled EDR Contact: N/A Data Release Frequency: Varies

EDR US Hist Cleaners: EDR Proprietary Historic Dry Cleaners - Cole

Date of Government Version: N/A Date Data Arrived at EDR: N/A Date Made Active in Reports: N/A Number of Days to Update: N/A Source: N/A Telephone: N/A Last EDR Contact: N/A Next Scheduled EDR Contact: N/A Data Release Frequency: Varies

EDR US Hist Auto Stat: EDR Proprietary Historic Gas Stations - Cole

Date of Government Version: N/A Date Data Arrived at EDR: N/A Date Made Active in Reports: N/A Number of Days to Update: N/A Source: N/A Telephone: N/A Last EDR Contact: N/A Next Scheduled EDR Contact: N/A Data Release Frequency: Varies

COUNTY RECORDS

ALAMEDA COUNTY:

Contaminated Sites

A listing of contaminated sites overseen by the Toxic Release Program (oil and groundwater contamination from chemical releases and spills) and the Leaking Underground Storage Tank Program (soil and ground water contamination from leaking petroleum USTs).

Date of Government Version: 01/16/2013 Date Data Arrived at EDR: 01/17/2013 Date Made Active in Reports: 02/22/2013 Number of Days to Update: 36 Source: Alameda County Environmental Health Services Telephone: 510-567-6700 Last EDR Contact: 04/01/2013 Next Scheduled EDR Contact: 07/15/2013 Data Release Frequency: Semi-Annually

Underground Tanks

Underground storage tank sites located in Alameda county.

Date of Government Version: 01/16/2013	Source: Alameda County Environmental Health Services
Date Data Arrived at EDR: 01/17/2013	Telephone: 510-567-6700
Date Made Active in Reports: 01/31/2013	Last EDR Contact: 04/01/2013
Number of Days to Update: 14	Next Scheduled EDR Contact: 07/15/2013
	Data Release Frequency: Semi-Annually

AMADOR COUNTY:

CUPA Facility List

Cupa Facility List

Date of Government Version: 03/13/2013 Date Data Arrived at EDR: 03/14/2013 Date Made Active in Reports: 04/04/2013 Number of Days to Update: 21 Source: Amador County Environmental Health Telephone: 209-223-6439 Last EDR Contact: 03/11/2013 Next Scheduled EDR Contact: 06/24/2013 Data Release Frequency: Varies

BUTTE COUNTY:

CUPA Facility Listing Cupa facility list.

Date of Government Version: 10/16/2012 Date Data Arrived at EDR: 10/17/2012 Date Made Active in Reports: 11/13/2012 Number of Days to Update: 27 Source: Public Health Department Telephone: 530-538-7149 Last EDR Contact: 04/26/2013 Next Scheduled EDR Contact: 04/29/2013 Data Release Frequency: Varies

CALVERAS COUNTY:

CUPA Facility Listing Cupa Facility Listing

> Date of Government Version: 12/21/2012 Date Data Arrived at EDR: 01/04/2013 Date Made Active in Reports: 02/22/2013 Number of Days to Update: 49

Source: Calveras County Environmental Health Telephone: 209-754-6399 Last EDR Contact: 04/15/2013 Next Scheduled EDR Contact: 07/15/2013 Data Release Frequency: Quarterly

COLUSA COUNTY:

CUPA Facility List

Cupa facility list.

Date of Government Version: 01/04/2013 Date Data Arrived at EDR: 01/14/2013 Date Made Active in Reports: 03/01/2013 Number of Days to Update: 46 Source: Health & Human Services Telephone: 530-458-0396 Last EDR Contact: 02/11/2013 Next Scheduled EDR Contact: 05/27/2013 Data Release Frequency: Varies

CONTRA COSTA COUNTY:

Site List

List includes sites from the underground tank, hazardous waste generator and business plan/2185 programs.

Date of Government Version: 11/27/2012 Date Data Arrived at EDR: 11/28/2012 Date Made Active in Reports: 01/15/2013 Number of Days to Update: 48 Source: Contra Costa Health Services Department Telephone: 925-646-2286 Last EDR Contact: 05/06/2013 Next Scheduled EDR Contact: 08/19/2013 Data Release Frequency: Semi-Annually

DEL NORTE COUNTY:

CUPA Facility List

Cupa Facility list

Date of Government Version: 01/09/2013 Date Data Arrived at EDR: 01/10/2013 Date Made Active in Reports: 02/25/2013 Number of Days to Update: 46 Source: Del Norte County Environmental Health Division Telephone: 707-465-0426 Last EDR Contact: 05/06/2013 Next Scheduled EDR Contact: 08/19/2013 Data Release Frequency: Varies

EL DORADO COUNTY:

CUPA Facility List

CUPA facility list.

Date of Government Version: 02/27/2013 Date Data Arrived at EDR: 02/28/2013 Date Made Active in Reports: 03/25/2013 Number of Days to Update: 25 Source: El Dorado County Environmental Management Department Telephone: 530-621-6623 Last EDR Contact: 05/06/2013 Next Scheduled EDR Contact: 08/19/2013 Data Release Frequency: Varies

FRESNO COUNTY:

CUPA Resources List

Certified Unified Program Agency. CUPA's are responsible for implementing a unified hazardous materials and hazardous waste management regulatory program. The agency provides oversight of businesses that deal with hazardous materials, operate underground storage tanks or aboveground storage tanks.

Date of Government Version: 02/07/2013 Date Data Arrived at EDR: 02/08/2013 Date Made Active in Reports: 03/01/2013 Number of Days to Update: 21 Source: Dept. of Community Health Telephone: 559-445-3271 Last EDR Contact: 04/15/2013 Next Scheduled EDR Contact: 07/29/2013 Data Release Frequency: Semi-Annually

HUMBOLDT COUNTY:

CUPA Facility List

CUPA facility list.

Date of Government Version: 03/15/2013 Date Data Arrived at EDR: 03/19/2013 Date Made Active in Reports: 03/27/2013 Number of Days to Update: 8

IMPERIAL COUNTY:

CUPA Facility List Cupa facility list.

Date of Government Version: 05/01/2012 Date Data Arrived at EDR: 05/02/2012 Date Made Active in Reports: 06/11/2012 Number of Days to Update: 40 Source: Humboldt County Environmental Health Telephone: N/A Last EDR Contact: 02/25/2013 Next Scheduled EDR Contact: 06/10/2013 Data Release Frequency: Varies

Source: San Diego Border Field Office Telephone: 760-339-2777 Last EDR Contact: 04/29/2013 Next Scheduled EDR Contact: 08/12/2013 Data Release Frequency: Varies

INYO COUNTY:

CUPA Facility List Cupa facility list.

Date of Government Version: 06/26/2012 Date Data Arrived at EDR: 06/27/2012 Date Made Active in Reports: 08/17/2012 Number of Days to Update: 51 Source: Inyo County Environmental Health Services Telephone: 760-878-0238 Last EDR Contact: 02/25/2013 Next Scheduled EDR Contact: 06/10/2013 Data Release Frequency: Varies

KERN COUNTY:

Underground Storage Tank Sites & Tank Listing Kern County Sites and Tanks Listing.

> Date of Government Version: 08/31/2010 Date Data Arrived at EDR: 09/01/2010 Date Made Active in Reports: 09/30/2010 Number of Days to Update: 29

Source: Kern County Environment Health Services Department Telephone: 661-862-8700 Last EDR Contact: 02/11/2013 Next Scheduled EDR Contact: 05/27/2013 Data Release Frequency: Quarterly

KINGS COUNTY:

CUPA Facility List

A listing of sites included in the county?s Certified Unified Program Agency database. California?s Secretary for Environmental Protection established the unified hazardous materials and hazardous waste regulatory program as required by chapter 6.11 of the California Health and Safety Code. The Unified Program consolidates the administration, permits, inspections, and enforcement activities.

Date of Government Version: 02/12/2013 Date Data Arrived at EDR: 02/13/2013 Date Made Active in Reports: 03/21/2013 Number of Days to Update: 36 Source: Kings County Department of Public Health Telephone: 559-584-1411 Last EDR Contact: 02/12/2013 Next Scheduled EDR Contact: 06/10/2013 Data Release Frequency: Varies

LAKE COUNTY:

CUPA Facility List Cupa facility list		
Date of Government Version: 01/23/2013 Date Data Arrived at EDR: 01/25/2013 Date Made Active in Reports: 02/27/2013 Number of Days to Update: 33	Source: Lake County Environmental Health Telephone: 707-263-1164 Last EDR Contact: 04/19/2013 Next Scheduled EDR Contact: 08/05/2013 Data Release Frequency: Varies	
LOS ANGELES COUNTY:		
San Gabriel Valley Areas of Concern San Gabriel Valley areas where VOC contamir	nation is at or above the MCL as designated by region 9 EPA office.	
Date of Government Version: 03/30/2009 Date Data Arrived at EDR: 03/31/2009 Date Made Active in Reports: 10/23/2009 Number of Days to Update: 206	Source: EPA Region 9 Telephone: 415-972-3178 Last EDR Contact: 05/10/2013 Next Scheduled EDR Contact: 07/01/2013 Data Release Frequency: No Update Planned	
HMS: Street Number List Industrial Waste and Underground Storage Ta	nk Sites.	
Date of Government Version: 10/31/2012 Date Data Arrived at EDR: 12/28/2012 Date Made Active in Reports: 01/25/2013 Number of Days to Update: 28	Source: Department of Public Works Telephone: 626-458-3517 Last EDR Contact: 04/15/2013 Next Scheduled EDR Contact: 07/29/2013 Data Release Frequency: Semi-Annually	
List of Solid Waste Facilities Solid Waste Facilities in Los Angeles County.		
Date of Government Version: 01/21/2013 Date Data Arrived at EDR: 01/22/2013 Date Made Active in Reports: 03/19/2013 Number of Days to Update: 56	Source: La County Department of Public Works Telephone: 818-458-5185 Last EDR Contact: 04/24/2013 Next Scheduled EDR Contact: 08/05/2013 Data Release Frequency: Varies	
City of Los Angeles Landfills Landfills owned and maintained by the City of Los Angeles.		
Date of Government Version: 03/05/2009 Date Data Arrived at EDR: 03/10/2009 Date Made Active in Reports: 04/08/2009 Number of Days to Update: 29	Source: Engineering & Construction Division Telephone: 213-473-7869 Last EDR Contact: 02/18/2013 Next Scheduled EDR Contact: 06/03/2013 Data Release Frequency: Varies	
Site Mitigation List Industrial sites that have had some sort of spill or complaint.		
Date of Government Version: 01/30/2013 Date Data Arrived at EDR: 02/21/2013 Date Made Active in Reports: 03/25/2013 Number of Days to Update: 32	Source: Community Health Services Telephone: 323-890-7806 Last EDR Contact: 04/19/2013 Next Scheduled EDR Contact: 08/05/2013 Data Release Frequency: Annually	

City of El Segundo Underground Storage Tank

Underground storage tank sites located in El Segundo city.

Date of Government Version: 01/23/2013 Date Data Arrived at EDR: 01/25/2013 Date Made Active in Reports: 03/27/2013 Number of Days to Update: 61 Source: City of El Segundo Fire Department Telephone: 310-524-2236 Last EDR Contact: 04/19/2013 Next Scheduled EDR Contact: 08/05/2013 Data Release Frequency: Semi-Annually

City of Long Beach Underground Storage Tank

Underground storage tank sites located in the city of Long Beach.

Date of Government Version: 03/28/2003	Source: City of Long Beach Fire Department
Date Data Arrived at EDR: 10/23/2003	Telephone: 562-570-2563
Date Made Active in Reports: 11/26/2003	Last EDR Contact: 04/26/2013
Number of Days to Update: 34	Next Scheduled EDR Contact: 08/12/2013
	Data Release Frequency: Annually

City of Torrance Underground Storage Tank

Underground storage tank sites located in the city of Torrance.

Date of Government Version: 01/14/2013 Date Data Arrived at EDR: 01/15/2013 Date Made Active in Reports: 01/31/2013 Number of Days to Update: 16 Source: City of Torrance Fire Department Telephone: 310-618-2973 Last EDR Contact: 04/15/2013 Next Scheduled EDR Contact: 07/29/2013 Data Release Frequency: Semi-Annually

MADERA COUNTY:

CUPA Facility List

A listing of sites included in the county?s Certified Unified Program Agency database. California?s Secretary for Environmental Protection established the unified hazardous materials and hazardous waste regulatory program as required by chapter 6.11 of the California Health and Safety Code. The Unified Program consolidates the administration, permits, inspections, and enforcement activities.

Date of Government Version: 12/18/2012 Date Data Arrived at EDR: 12/20/2012 Date Made Active in Reports: 02/08/2013 Number of Days to Update: 50 Source: Madera County Environmental Health Telephone: 559-675-7823 Last EDR Contact: 04/01/2013 Next Scheduled EDR Contact: 06/10/2013 Data Release Frequency: Varies

MARIN COUNTY:

Underground Storage Tank Sites Currently permitted USTs in Marin County.

> Date of Government Version: 11/26/2012 Date Data Arrived at EDR: 11/28/2012 Date Made Active in Reports: 01/21/2013 Number of Days to Update: 54

Source: Public Works Department Waste Management Telephone: 415-499-6647 Last EDR Contact: 04/08/2013 Next Scheduled EDR Contact: 07/22/2013 Data Release Frequency: Semi-Annually

MERCED COUNTY:

CUPA Facility List CUPA facility list.

> Date of Government Version: 02/25/2013 Date Data Arrived at EDR: 02/26/2013 Date Made Active in Reports: 03/25/2013 Number of Days to Update: 27

Source: Merced County Environmental Health Telephone: 209-381-1094 Last EDR Contact: 02/25/2013 Next Scheduled EDR Contact: 06/10/2013 Data Release Frequency: Varies

MONO COUNTY:

CUPA Facility List

CUPA Facility List

Date of Government Version: 03/04/2013 Date Data Arrived at EDR: 03/08/2013 Date Made Active in Reports: 03/25/2013 Number of Days to Update: 17 Source: Mono County Health Department Telephone: 760-932-5580 Last EDR Contact: 03/04/2013 Next Scheduled EDR Contact: 06/17/2013 Data Release Frequency: Varies

MONTEREY COUNTY:

CUPA Facility Listing

CUPA Program listing from the Environmental Health Division.

Date of Government Version: 03/14/2013 Date Data Arrived at EDR: 03/15/2013 Date Made Active in Reports: 03/27/2013 Number of Days to Update: 12 Source: Monterey County Health Department Telephone: 831-796-1297 Last EDR Contact: 02/25/2013 Next Scheduled EDR Contact: 06/10/2013 Data Release Frequency: Varies

NAPA COUNTY:

Sites With Reported Contamination

A listing of leaking underground storage tank sites located in Napa county.

Date of Government Version: 12/05/2011 Date Data Arrived at EDR: 12/06/2011 Date Made Active in Reports: 02/07/2012 Number of Days to Update: 63

Source: Napa County Department of Environmental Management Telephone: 707-253-4269 Last EDR Contact: 03/04/2013 Next Scheduled EDR Contact: 06/17/2013 Data Release Frequency: No Update Planned

Closed and Operating Underground Storage Tank Sites Underground storage tank sites located in Napa county.

Date of Government Version: 01/15/2008 Date Data Arrived at EDR: 01/16/2008 Date Made Active in Reports: 02/08/2008 Number of Days to Update: 23

Source: Napa County Department of Environmental Management Telephone: 707-253-4269 Last EDR Contact: 03/04/2013 Next Scheduled EDR Contact: 06/17/2013 Data Release Frequency: No Update Planned

NEVADA COUNTY:

CUPA Facility List CUPA facility list.

> Date of Government Version: 03/08/2013 Date Data Arrived at EDR: 03/08/2013 Date Made Active in Reports: 03/25/2013 Number of Days to Update: 17

Source: Community Development Agency Telephone: 530-265-1467 Last EDR Contact: 03/08/2013 Next Scheduled EDR Contact: 05/20/2013 Data Release Frequency: Varies

ORANGE COUNTY:

List of Industrial Site Cleanups Petroleum and non-petroleum spills.

Date of Government Version: 02/04/2013 Date Data Arrived at EDR: 02/26/2013 Date Made Active in Reports: 03/20/2013 Number of Days to Update: 22 Source: Health Care Agency Telephone: 714-834-3446 Last EDR Contact: 05/10/2013 Next Scheduled EDR Contact: 08/26/2013 Data Release Frequency: Annually

List of Underground Storage Tank Cleanups Orange County Underground Storage Tank Cleanups (LUST).

Date of Government Version: 02/04/2013 Date Data Arrived at EDR: 02/19/2013	Source: Health Care Agency Telephone: 714-834-3446
Date Made Active in Reports: 03/20/2013	Last EDR Contact: 05/10/2013
Number of Days to Update: 29	Next Scheduled EDR Contact: 08/26/2013
	Data Release Frequency: Quarterly

List of Underground Storage Tank Facilities Orange County Underground Storage Tank Facilities (UST).

Date of Government Version: 02/04/2013 Date Data Arrived at EDR: 02/18/2013 Date Made Active in Reports: 03/27/2013 Number of Days to Update: 37 Source: Health Care Agency Telephone: 714-834-3446 Last EDR Contact: 05/10/2013 Next Scheduled EDR Contact: 08/26/2013 Data Release Frequency: Quarterly

PLACER COUNTY:

Master List of Facilities

List includes aboveground tanks, underground tanks and cleanup sites.

Date of Government Version: 03/12/2013 Date Data Arrived at EDR: 03/13/2013 Date Made Active in Reports: 03/27/2013 Number of Days to Update: 14 Source: Placer County Health and Human Services Telephone: 530-745-2363 Last EDR Contact: 03/11/2013 Next Scheduled EDR Contact: 06/24/2013 Data Release Frequency: Semi-Annually

RIVERSIDE COUNTY:

Listing of Underground Tank Cleanup Sites

Riverside County Underground Storage Tank Cleanup Sites (LUST).

Date of Government Version: 02/04/2013 Date Data Arrived at EDR: 02/05/2013 Date Made Active in Reports: 03/20/2013 Number of Days to Update: 43 Source: Department of Environmental Health Telephone: 951-358-5055 Last EDR Contact: 03/25/2013 Next Scheduled EDR Contact: 07/08/2013 Data Release Frequency: Quarterly

Underground Storage Tank Tank List

Underground storage tank sites located in Riverside county.

Date of Government Version: 02/04/2013	Sour
Date Data Arrived at EDR: 02/05/2013	Tele
Date Made Active in Reports: 03/27/2013	Last
Number of Days to Update: 50	Next

Source: Department of Environmental Health Telephone: 951-358-5055 Last EDR Contact: 03/25/2013 Next Scheduled EDR Contact: 07/08/2013 Data Release Frequency: Quarterly

SACRAMENTO COUNTY:

Toxic Site Clean-Up List

List of sites where unauthorized releases of potentially hazardous materials have occurred.

Date of Government Version: 11/29/2012	Sou
Date Data Arrived at EDR: 01/10/2013	Tele
Date Made Active in Reports: 02/22/2013	Las
Number of Days to Update: 43	Nex
	_

Source: Sacramento County Environmental Management Telephone: 916-875-8406 Last EDR Contact: 04/08/2013 Next Scheduled EDR Contact: 07/22/2013 Data Release Frequency: Quarterly

Master Hazardous Materials Facility List

Any business that has hazardous materials on site - hazardous material storage sites, underground storage tanks, waste generators.

Date of Government Version: 11/02/2012 Date Data Arrived at EDR: 01/15/2013 Date Made Active in Reports: 02/22/2013 Number of Days to Update: 38 Source: Sacramento County Environmental Management Telephone: 916-875-8406 Last EDR Contact: 04/08/2013 Next Scheduled EDR Contact: 07/22/2013 Data Release Frequency: Quarterly

SAN BERNARDINO COUNTY:

Hazardous Material Permits

This listing includes underground storage tanks, medical waste handlers/generators, hazardous materials handlers, hazardous waste generators, and waste oil generators/handlers.

Date of Government Version: 03/04/2013Source: San Bernardino County Fire Department Hazardous Materials DivisionDate Data Arrived at EDR: 03/05/2013Telephone: 909-387-3041Date Made Active in Reports: 03/25/2013Last EDR Contact: 02/11/2013Number of Days to Update: 20Next Scheduled EDR Contact: 05/27/2013Data Release Frequency: Quarterly

SAN DIEGO COUNTY:

Hazardous Materials Management Division Database

The database includes: HE58 - This report contains the business name, site address, business phone number, establishment 'H' permit number, type of permit, and the business status. HE17 - In addition to providing the same information provided in the HE58 listing, HE17 provides inspection dates, violations received by the establishment, hazardous waste generated, the quantity, method of storage, treatment/disposal of waste and the hauler, and information on underground storage tanks. Unauthorized Release List - Includes a summary of environmental contamination cases in San Diego County (underground tank cases, non-tank cases, groundwater contamination, and soil contamination are included.)

Date of Government Version: 08/17/2012 Date Data Arrived at EDR: 08/20/2012 Date Made Active in Reports: 10/03/2012 Number of Days to Update: 44 Source: Hazardous Materials Management Division Telephone: 619-338-2268 Last EDR Contact: 04/29/2013 Next Scheduled EDR Contact: 06/24/2013 Data Release Frequency: Quarterly

Solid Waste Facilities

San Diego County Solid Waste Facilities.

Date of Government Version: 10/31/2012 Date Data Arrived at EDR: 11/06/2012 Date Made Active in Reports: 11/30/2012 Number of Days to Update: 24 Source: Department of Health Services Telephone: 619-338-2209 Last EDR Contact: 04/26/2013 Next Scheduled EDR Contact: 08/12/2013 Data Release Frequency: Varies

Environmental Case Listing

The listing contains all underground tank release cases and projects pertaining to properties contaminated with hazardous substances that are actively under review by the Site Assessment and Mitigation Program.

Date of Government Version: 03/23/2010 Date Data Arrived at EDR: 06/15/2010 Date Made Active in Reports: 07/09/2010 Number of Days to Update: 24 Source: San Diego County Department of Environmental Health Telephone: 619-338-2371 Last EDR Contact: 03/12/2013 Next Scheduled EDR Contact: 06/24/2013 Data Release Frequency: No Update Planned

SAN FRANCISCO COUNTY:

Local Oversite Facilities

A listing of leaking underground storage tank sites located in San Francisco county.

Date of Government Version: 09/19/2008Source: Department Of Public Health San Francisco CountyDate Data Arrived at EDR: 09/19/2008Telephone: 415-252-3920Date Made Active in Reports: 09/29/2008Last EDR Contact: 05/10/2013Number of Days to Update: 10Next Scheduled EDR Contact: 08/26/2013Data Release Frequency: Quarterly

Underground Storage Tank Information

Underground storage tank sites located in San Francisco county.

Date of Government Version: 11/29/2010	Source: Department of Public Health
Date Data Arrived at EDR: 03/10/2011	Telephone: 415-252-3920
Date Made Active in Reports: 03/15/2011	Last EDR Contact: 05/10/2013
Number of Days to Update: 5	Next Scheduled EDR Contact: 08/26/2013
	Data Release Frequency: Quarterly

SAN JOAQUIN COUNTY:

San Joaquin Co. UST

A listing of underground storage tank locations in San Joaquin county.

Date of Government Version: 03/25/2013	So
Date Data Arrived at EDR: 03/25/2013	Те
Date Made Active in Reports: 04/18/2013	La
Number of Days to Update: 24	Ne

Source: Environmental Health Department Telephone: N/A Last EDR Contact: 03/25/2013 Next Scheduled EDR Contact: 07/08/2013 Data Release Frequency: Semi-Annually

SAN LUIS OBISPO COUNTY:

CUPA Facility List

Cupa Facility List.

Date of Government Version: 02/26/2013 Date Data Arrived at EDR: 02/26/2013 Date Made Active in Reports: 03/25/2013 Number of Days to Update: 27 Source: San Luis Obispo County Public Health Department Telephone: 805-781-5596 Last EDR Contact: 02/25/2013 Next Scheduled EDR Contact: 06/10/2013 Data Release Frequency: Varies

SAN MATEO COUNTY:

Business Inventory

List includes Hazardous Materials Business Plan, hazardous waste generators, and underground storage tanks.

Date of Government Version: 01/02/2013 Date Data Arrived at EDR: 01/03/2013 Date Made Active in Reports: 02/22/2013 Number of Days to Update: 50

Source: San Mateo County Environmental Health Services Division Telephone: 650-363-1921 Last EDR Contact: 03/18/2013 Next Scheduled EDR Contact: 07/01/2013 Data Release Frequency: Annually

Fuel Leak List

A listing of leaking underground storage tank sites located in San Mateo county.

Date of Government Version: 03/18/2013 Date Data Arrived at EDR: 03/19/2013	Source: San Mateo County Environmental Health Services Division Telephone: 650-363-1921
Date Made Active in Reports: 03/27/2013	Last EDR Contact: 03/18/2013
Number of Days to Update: 8	Next Scheduled EDR Contact: 07/01/2013
	Data Release Frequency: Semi-Annually

SANTA BARBARA COUNTY:

CUPA Facility Listing

CUPA Program Listing from the Environmental Health Services division.

Date of Government Version: 09/08/2011	Source: Santa Barbara County Public Health Department
Date Data Arrived at EDR: 09/09/2011	Telephone: 805-686-8167
Date Made Active in Reports: 10/07/2011	Last EDR Contact: 03/12/2013
Number of Days to Update: 28	Next Scheduled EDR Contact: 06/10/2013
	Data Release Frequency: Varies

SANTA CLARA COUNTY:

Cupa Facility List

Cupa facility list

Date of Government Version: 03/04/2013 Date Data Arrived at EDR: 03/05/2013 Date Made Active in Reports: 03/25/2013 Number of Days to Update: 20

Source: Department of Environmental Health Telephone: 408-918-1973 Last EDR Contact: 03/04/2013 Next Scheduled EDR Contact: 06/17/2013 Data Release Frequency: Varies

HIST LUST - Fuel Leak Site Activity Report

A listing of open and closed leaking underground storage tanks. This listing is no longer updated by the county. Leaking underground storage tanks are now handled by the Department of Environmental Health.

Date of Government Version: 03/29/2005 Date Data Arrived at EDR: 03/30/2005 Date Made Active in Reports: 04/21/2005 Number of Days to Update: 22

Source: Santa Clara Valley Water District Telephone: 408-265-2600 Last EDR Contact: 03/23/2009 Next Scheduled EDR Contact: 06/22/2009 Data Release Frequency: No Update Planned

LOP Listing

A listing of leaking underground storage tanks located in Santa Clara county.

Date of Government Version: 03/04/2013	Source: Department of Environmental Health
Date Data Arrived at EDR: 03/06/2013	Telephone: 408-918-3417
Date Made Active in Reports: 03/25/2013	Last EDR Contact: 03/04/2013
Number of Days to Update: 19	Next Scheduled EDR Contact: 06/17/2013 Data Release Frequency: Annually

Hazardous Material Facilities

Hazardous material facilities, including underground storage tank sites.

Date of Government Version: 02/12/2013 Date Data Arrived at EDR: 02/14/2013 Date Made Active in Reports: 03/20/2013 Number of Days to Update: 34 Source: City of San Jose Fire Department Telephone: 408-535-7694 Last EDR Contact: 02/11/2013 Next Scheduled EDR Contact: 05/27/2013 Data Release Frequency: Annually

SANTA CRUZ COUNTY:

CUPA Facility List CUPA facility listing.

> Date of Government Version: 02/26/2013 Date Data Arrived at EDR: 02/26/2013 Date Made Active in Reports: 03/20/2013 Number of Days to Update: 22

Source: Santa Cruz County Environmental Health Telephone: 831-464-2761 Last EDR Contact: 02/25/2013 Next Scheduled EDR Contact: 06/10/2013 Data Release Frequency: Varies

SHASTA COUNTY:

CUPA Facility List Cupa Facility List.

Date of Government Version: 03/15/2013 Date Data Arrived at EDR: 03/15/2013 Date Made Active in Reports: 03/27/2013 Number of Days to Update: 12

Source: Shasta County Department of Resource Management Telephone: 530-225-5789 Last EDR Contact: 02/25/2013 Next Scheduled EDR Contact: 06/10/2013 Data Release Frequency: Varies

SOLANO COUNTY:

Leaking Underground Storage Tanks

A listing of leaking underground storage tank sites located in Solano county.

Date of Government Version: 12/12/2012 Date Data Arrived at EDR: 12/17/2012 Date Made Active in Reports: 01/22/2013 Number of Days to Update: 36 Source: Solano County Department of Environmental Management Telephone: 707-784-6770 Last EDR Contact: 03/18/2013 Next Scheduled EDR Contact: 07/01/2013 Data Release Frequency: Quarterly

Underground Storage Tanks

Underground storage tank sites located in Solano county.

Date of Government Version: 12/12/2012 Date Data Arrived at EDR: 12/17/2012 Date Made Active in Reports: 01/25/2013 Number of Days to Update: 39 Source: Solano County Department of Environmental Management Telephone: 707-784-6770 Last EDR Contact: 03/18/2013 Next Scheduled EDR Contact: 07/01/2013 Data Release Frequency: Quarterly

SONOMA COUNTY:

Cupa Facility List Cupa Facility list

Date of Government Version: 01/10/2013 Date Data Arrived at EDR: 01/16/2013 Date Made Active in Reports: 02/27/2013 Number of Days to Update: 42 Source: County of Sonoma Fire & Emergency Services Department Telephone: 707-565-1174 Last EDR Contact: 04/01/2013 Next Scheduled EDR Contact: 07/15/2013 Data Release Frequency: Varies

Leaking Underground Storage Tank Sites

A listing of leaking underground storage tank sites located in Sonoma county.

Date of Government Version: 01/02/2013 Date Data Arrived at EDR: 01/02/2013 Date Made Active in Reports: 01/25/2013 Number of Days to Update: 23 Source: Department of Health Services Telephone: 707-565-6565 Last EDR Contact: 04/01/2013 Next Scheduled EDR Contact: 07/15/2013 Data Release Frequency: Quarterly

SUTTER COUNTY:

Underground Storage Tanks

Underground storage tank sites located in Sutter county.

Date of Government Version: 03/13/2013 Date Data Arrived at EDR: 03/14/2013 Date Made Active in Reports: 03/27/2013 Number of Days to Update: 13 Source: Sutter County Department of Agriculture Telephone: 530-822-7500 Last EDR Contact: 03/11/2013 Next Scheduled EDR Contact: 06/24/2013 Data Release Frequency: Semi-Annually

TUOLUMNE COUNTY:

CUPA Facility List

Cupa facility list

Date of Government Version: 01/14/2013 Date Data Arrived at EDR: 01/16/2013 Date Made Active in Reports: 02/27/2013 Number of Days to Update: 42 Source: Divison of Environmental Health Telephone: 209-533-5633 Last EDR Contact: 04/26/2013 Next Scheduled EDR Contact: 07/29/2013 Data Release Frequency: Varies

VENTURA COUNTY:

Business Plan, Hazardous Waste Producers, and Operating Underground Tanks The BWT list indicates by site address whether the Environmental Health Division has Business Plan (B), Waste Producer (W), and/or Underground Tank (T) information.

Date of Government Version: 03/30/2012 Date Data Arrived at EDR: 05/25/2012 Date Made Active in Reports: 07/06/2012 Number of Days to Update: 42 Source: Ventura County Environmental Health Division Telephone: 805-654-2813 Last EDR Contact: 02/21/2013 Next Scheduled EDR Contact: 06/03/2013 Data Release Frequency: Quarterly

Inventory of Illegal Abandoned and Inactive Sites

Ventura County Inventory of Closed, Illegal Abandoned, and Inactive Sites.

Date of Government Version: 12/01/2011	Source: Environmental Health Division	
Date Data Arrived at EDR: 12/01/2011	Telephone: 805-654-2813	
Date Made Active in Reports: 01/19/2012	Last EDR Contact: 04/08/2013	
Number of Days to Update: 49	Next Scheduled EDR Contact: 07/22/2013	
	Data Release Frequency: Annually	
Listing of Underground Tank Cleanup Sites		
Ventura County Underground Storage Tank Cleanup Sites (LUST).		

Date of Government Version: 05/29/2008 Date Data Arrived at EDR: 06/24/2008 Date Made Active in Reports: 07/31/2008 Number of Days to Update: 37

Source: Environmental Health Division Telephone: 805-654-2813 Last EDR Contact: 02/18/2013 Next Scheduled EDR Contact: 06/03/2013 Data Release Frequency: Quarterly

Medical Waste Program List

To protect public health and safety and the environment from potential exposure to disease causing agents, the Environmental Health Division Medical Waste Program regulates the generation, handling, storage, treatment and disposal of medical waste throughout the County.

Date of Government Version: 01/28/2013	Source: Ventura County Resource Management Agency
Date Data Arrived at EDR: 02/01/2013	Telephone: 805-654-2813
Date Made Active in Reports: 03/20/2013	Last EDR Contact: 01/29/2013
Number of Days to Update: 47	Next Scheduled EDR Contact: 05/13/2013
	Data Release Frequency: Quarterly

Underground Tank Closed Sites List

Ventura County Operating Underground Storage Tank Sites (UST)/Underground Tank Closed Sites List.

Date of Government Version: 12/04/2012 Date Data Arrived at EDR: 12/20/2012 Date Made Active in Reports: 01/25/2013 Number of Days to Update: 36

Source: Environmental Health Division Telephone: 805-654-2813 Last EDR Contact: 03/18/2013 Next Scheduled EDR Contact: 07/01/2013 Data Release Frequency: Quarterly

YOLO COUNTY:

Underground Storage Tank Comprehensive Facility Report Underground storage tank sites located in Yolo county.

Date of Government Version: 12/19/2012 Date Data Arrived at EDR: 12/28/2012 Date Made Active in Reports: 01/30/2013 Number of Days to Update: 33

Source: Yolo County Department of Health Telephone: 530-666-8646 Last EDR Contact: 03/25/2013 Next Scheduled EDR Contact: 07/08/2013 Data Release Frequency: Annually

YUBA COUNTY:

CUPA Facility List CUPA facility listing for Yuba County.

> Date of Government Version: 03/05/2013 Date Data Arrived at EDR: 03/06/2013 Date Made Active in Reports: 03/25/2013 Number of Days to Update: 19

Source: Yuba County Environmental Health Department Telephone: 530-749-7523 Last EDR Contact: 05/06/2013 Next Scheduled EDR Contact: 08/19/2013 Data Release Frequency: Varies

OTHER DATABASE(S)

Depending on the geographic area covered by this report, the data provided in these specialty databases may or may not be complete. For example, the existence of wetlands information data in a specific report does not mean that all wetlands in the area covered by the report are included. Moreover, the absence of any reported wetlands information does not necessarily mean that wetlands do not exist in the area covered by the report.

CT MANIFEST: Hazardous Waste Manifest Data

Facility and manifest data. Manifest is a document that lists and tracks hazardous waste from the generator through transporters to a tsd facility.

Date of Government Version: 02/18/2013	Source: Department of Energy & Environmental Protection
Date Data Arrived at EDR: 02/18/2013	Telephone: 860-424-3375
Date Made Active in Reports: 03/21/2013	Last EDR Contact: 02/18/2013
Number of Days to Update: 31	Next Scheduled EDR Contact: 06/03/2013
	Data Release Frequency: Annually

NJ MANIFEST: Manifest Information Hazardous waste manifest information.	
Date of Government Version: 12/31/2011 Date Data Arrived at EDR: 07/19/2012 Date Made Active in Reports: 08/28/2012 Number of Days to Update: 40	Source: Department of Environmental Protection Telephone: N/A Last EDR Contact: 04/19/2013 Next Scheduled EDR Contact: 07/29/2013 Data Release Frequency: Annually
NY MANIFEST: Facility and Manifest Data Manifest is a document that lists and tracks ha facility.	azardous waste from the generator through transporters to a TSD
Date of Government Version: 02/01/2013 Date Data Arrived at EDR: 02/07/2013 Date Made Active in Reports: 03/15/2013 Number of Days to Update: 36	Source: Department of Environmental Conservation Telephone: 518-402-8651 Last EDR Contact: 05/09/2013 Next Scheduled EDR Contact: 08/19/2013 Data Release Frequency: Annually
PA MANIFEST: Manifest Information Hazardous waste manifest information.	
Date of Government Version: 12/31/2011 Date Data Arrived at EDR: 07/23/2012 Date Made Active in Reports: 09/18/2012 Number of Days to Update: 57	Source: Department of Environmental Protection Telephone: 717-783-8990 Last EDR Contact: 04/23/2013 Next Scheduled EDR Contact: 08/05/2013 Data Release Frequency: Annually
RI MANIFEST: Manifest information Hazardous waste manifest information	
Date of Government Version: 12/31/2011 Date Data Arrived at EDR: 06/22/2012 Date Made Active in Reports: 07/31/2012 Number of Days to Update: 39	Source: Department of Environmental Management Telephone: 401-222-2797 Last EDR Contact: 02/25/2013 Next Scheduled EDR Contact: 06/10/2013 Data Release Frequency: Annually
WI MANIFEST: Manifest Information Hazardous waste manifest information.	
Date of Government Version: 12/31/2011 Date Data Arrived at EDR: 07/19/2012 Date Made Active in Reports: 09/27/2012 Number of Days to Update: 70	Source: Department of Natural Resources Telephone: N/A Last EDR Contact: 03/18/2013 Next Scheduled EDR Contact: 07/01/2013 Data Release Frequency: Annually

Oil/Gas Pipelines: This data was obtained by EDR from the USGS in 1994. It is referred to by USGS as GeoData Digital Line Graphs from 1:100,000-Scale Maps. It was extracted from the transportation category including some oil, but primarily gas pipelines.

Electric Power Transmission Line Data

Source: Rextag Strategies Corp.

Telephone: (281) 769-2247

U.S. Electric Transmission and Power Plants Systems Digital GIS Data

Sensitive Receptors: There are individuals deemed sensitive receptors due to their fragile immune systems and special sensitivity to environmental discharges. These sensitive receptors typically include the elderly, the sick, and children. While the location of all sensitive receptors cannot be determined, EDR indicates those buildings and facilities - schools, daycares, hospitals, medical centers, and nursing homes - where individuals who are sensitive receptors are likely to be located.

AHA Hospitals:

Source: American Hospital Association, Inc.

Telephone: 312-280-5991

The database includes a listing of hospitals based on the American Hospital Association's annual survey of hospitals.

Medical Centers: Provider of Services Listing Source: Centers for Medicare & Medicaid Services Telephone: 410-786-3000 A listing of hospitals with Medicare provider number, produced by Centers of Medicare & Medicaid Services, a federal agency within the U.S. Department of Health and Human Services. Nursing Homes Source: National Institutes of Health Telephone: 301-594-6248 Information on Medicare and Medicaid certified nursing homes in the United States. **Public Schools** Source: National Center for Education Statistics Telephone: 202-502-7300 The National Center for Education Statistics' primary database on elementary and secondary public education in the United States. It is a comprehensive, annual, national statistical database of all public elementary and secondary schools and school districts, which contains data that are comparable across all states. **Private Schools** Source: National Center for Education Statistics Telephone: 202-502-7300 The National Center for Education Statistics' primary database on private school locations in the United States. Daycare Centers: Licensed Facilities Source: Department of Social Services Telephone: 916-657-4041

Flood Zone Data: This data, available in select counties across the country, was obtained by EDR in 2003 & 2011 from the Federal Emergency Management Agency (FEMA). Data depicts 100-year and 500-year flood zones as defined by FEMA.

NWI: National Wetlands Inventory. This data, available in select counties across the country, was obtained by EDR in 2002 and 2005 from the U.S. Fish and Wildlife Service.

Scanned Digital USGS 7.5' Topographic Map (DRG)

Source: United States Geologic Survey

A digital raster graphic (DRG) is a scanned image of a U.S. Geological Survey topographic map. The map images are made by scanning published paper maps on high-resolution scanners. The raster image is georeferenced and fit to the Universal Transverse Mercator (UTM) projection.

STREET AND ADDRESS INFORMATION

© 2010 Tele Atlas North America, Inc. All rights reserved. This material is proprietary and the subject of copyright protection and other intellectual property rights owned by or licensed to Tele Atlas North America, Inc. The use of this material is subject to the terms of a license agreement. You will be held liable for any unauthorized copying or disclosure of this material.

GEOCHECK ®- PHYSICAL SETTING SOURCE ADDENDUM

TARGET PROPERTY ADDRESS

46828223T PARKING LOT 829 FULTON STREET FULTON MALL FRESNO, CA 93721

TARGET PROPERTY COORDINATES

Latitude (North):	36.732 - 36° 43' 55.20"
Longitude (West):	119.7886 - 119° 47' 18.96''
Universal Tranverse Mercator:	Zone 11
UTM X (Meters):	250979.0
UTM Y (Meters):	4068566.5
Elevation:	291 ft. above sea level

USGS TOPOGRAPHIC MAP

Target Property Map:	36119-F7 FRESNO SOUTH, CA
Most Recent Revision:	1981

EDR's GeoCheck Physical Setting Source Addendum is provided to assist the environmental professional in forming an opinion about the impact of potential contaminant migration.

Assessment of the impact of contaminant migration generally has two principal investigative components:

- 1. Groundwater flow direction, and
- 2. Groundwater flow velocity.

Groundwater flow direction may be impacted by surface topography, hydrology, hydrogeology, characteristics of the soil, and nearby wells. Groundwater flow velocity is generally impacted by the nature of the geologic strata.

GROUNDWATER FLOW DIRECTION INFORMATION

Groundwater flow direction for a particular site is best determined by a qualified environmental professional using site-specific well data. If such data is not reasonably ascertainable, it may be necessary to rely on other sources of information, such as surface topographic information, hydrologic information, hydrogeologic data collected on nearby properties, and regional groundwater flow information (from deep aquifers).

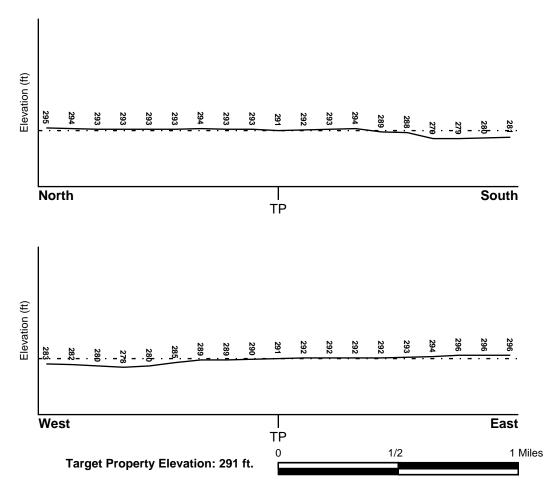
TOPOGRAPHIC INFORMATION

Surface topography may be indicative of the direction of surficial groundwater flow. This information can be used to assist the environmental professional in forming an opinion about the impact of nearby contaminated properties or, should contamination exist on the target property, what downgradient sites might be impacted.

TARGET PROPERTY TOPOGRAPHY

General Topographic Gradient: General West

SURROUNDING TOPOGRAPHY: ELEVATION PROFILES



Source: Topography has been determined from the USGS 7.5' Digital Elevation Model and should be evaluated on a relative (not an absolute) basis. Relative elevation information between sites of close proximity should be field verified.

HYDROLOGIC INFORMATION

Surface water can act as a hydrologic barrier to groundwater flow. Such hydrologic information can be used to assist the environmental professional in forming an opinion about the impact of nearby contaminated properties or, should contamination exist on the target property, what downgradient sites might be impacted.

Refer to the Physical Setting Source Map following this summary for hydrologic information (major waterways and bodies of water).

FEMA FLOOD ZONE

Ν

Target Property County FRESNO, CA	FEMA Flood <u>Electronic Data</u> YES - refer to the Overview Map and Detail Map
Flood Plain Panel at Target Property:	06019C - FEMA DFIRM Flood data
Additional Panels in search area:	Not Reported
NATIONAL WETLAND INVENTORY	NWI Electronic
NWI Quad at Target Property FRESNO SOUTH	Data Coverage YES - refer to the Overview Map and Detail Map

HYDROGEOLOGIC INFORMATION

Hydrogeologic information obtained by installation of wells on a specific site can often be an indicator of groundwater flow direction in the immediate area. Such hydrogeologic information can be used to assist the environmental professional in forming an opinion about the impact of nearby contaminated properties or, should contamination exist on the target property, what downgradient sites might be impacted.

Site-Specific Hydrogeological Data*:

Search Radius:	•	1.25 miles
Status:		Not found

AQUIFLOW®

Search Radius: 1.000 Mile.

EDR has developed the AQUIFLOW Information System to provide data on the general direction of groundwater flow at specific points. EDR has reviewed reports submitted by environmental professionals to regulatory authorities at select sites and has extracted the date of the report, groundwater flow direction as determined hydrogeologically, and the depth to water table.

MAP ID Not Reported LOCATION FROM TP GENERAL DIRECTION GROUNDWATER FLOW

GROUNDWATER FLOW VELOCITY INFORMATION

Groundwater flow velocity information for a particular site is best determined by a qualified environmental professional using site specific geologic and soil strata data. If such data are not reasonably ascertainable, it may be necessary to rely on other sources of information, including geologic age identification, rock stratigraphic unit and soil characteristics data collected on nearby properties and regional soil information. In general, contaminant plumes move more quickly through sandy-gravelly types of soils than silty-clayey types of soils.

GEOLOGIC INFORMATION IN GENERAL AREA OF TARGET PROPERTY

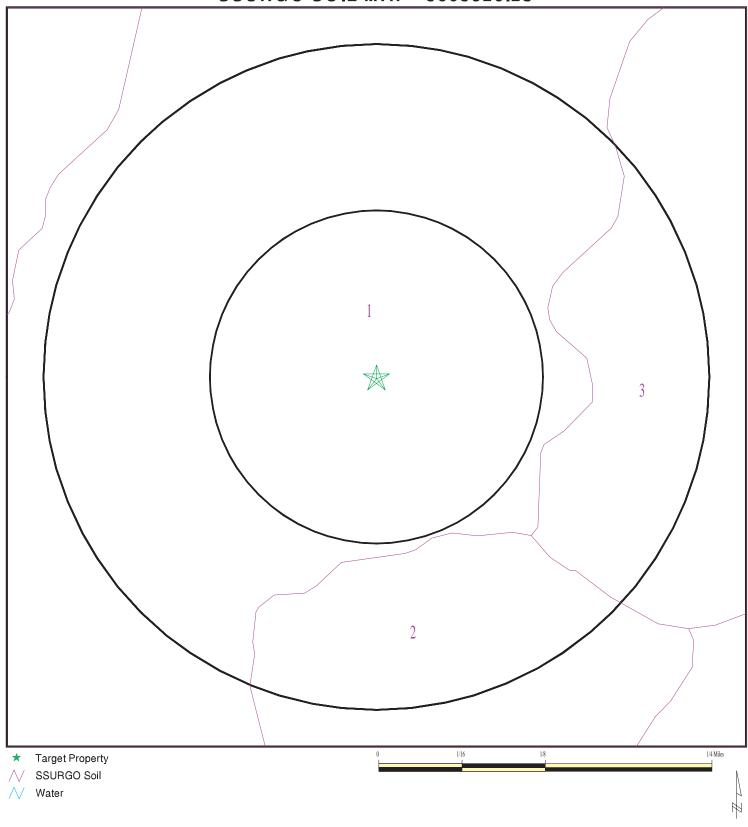
Geologic information can be used by the environmental professional in forming an opinion about the relative speed at which contaminant migration may be occurring.

ROCK STRATIGRAPHIC UNIT

GEOLOGIC AGE IDENTIFICATION

Era:	Cenozoic Category:	Stratifed Sequence
System:	Quaternary	
Series:	Quaternary	
Code:	Q (decoded above as Era, System & Series)	

Geologic Age and Rock Stratigraphic Unit Source: P.G. Schruben, R.E. Arndt and W.J. Bawiec, Geology of the Conterminous U.S. at 1:2,500,000 Scale - a digital representation of the 1974 P.B. King and H.M. Beikman Map, USGS Digital Data Series DDS - 11 (1994).



SITE NAME:	46828223T Parking Lot
ADDRESS:	829 Fulton Street Fulton Mall
	Fresno CA 93721
LAT/LONG:	36.732 / 119.7886

CONTACT: INQUIRY #:	URS Corporation Frank Gegunde 3603526.2s May 10, 2013 2:08 pm
Copyrigh	t © 2013 EDR, Inc. © 2010 Tele Atlas Rel. 07/2009.

DOMINANT SOIL COMPOSITION IN GENERAL AREA OF TARGET PROPERTY

The U.S. Department of Agriculture's (USDA) Soil Conservation Service (SCS) leads the National Cooperative Soil Survey (NCSS) and is responsible for collecting, storing, maintaining and distributing soil survey information for privately owned lands in the United States. A soil map in a soil survey is a representation of soil patterns in a landscape. The following information is based on Soil Conservation Service SSURGO data.

Soil Map ID: 1	
Soil Component Name:	DELHI
Soil Surface Texture:	loamy sand
Hydrologic Group:	Class A - High infiltration rates. Soils are deep, well drained to excessively drained sands and gravels.
Soil Drainage Class:	Somewhat excessively drained
Hydric Status: Unknown	
Corrosion Potential - Uncoated Steel:	Moderate
Depth to Bedrock Min:	> 0 inches
Depth to Watertable Min:	> 0 inches

Soil Layer Information							
	Βοι	indary	y	Classification		Saturated hydraulic	
Layer	Upper	Lower	Soil Texture Class	AASHTO Group	Unified Soil	conductivity micro m/sec	Soil Reaction (pH)
1	0 inches	7 inches	loamy sand	Granular materials (35 pct. or less passing No. 200), Silty, or Clayey Gravel and Sand.	Not reported	Max: 141 Min: 42	Max: 7.3 Min: 6.1
2	7 inches	25 inches	loamy sand	Granular materials (35 pct. or less passing No. 200), Silty, or Clayey Gravel and Sand.	Not reported	Max: 141 Min: 42	Max: 7.3 Min: 6.1
3	25 inches	59 inches	loamy sand	Granular materials (35 pct. or less passing No. 200), Silty, or Clayey Gravel and Sand.	Not reported	Max: 141 Min: 42	Max: 7.3 Min: 6.1

Soil Map ID: 2

Soil Component Name:	SAN JOAQUIN
Soil Surface Texture:	sandy clay loam
Hydrologic Group:	Class D - Very slow infiltration rates. Soils are clayey, have a high water table, or are shallow to an impervious layer.
Soil Drainage Class:	Moderately well drained
Hydric Status: Partially hydric	
Corrosion Potential - Uncoated Steel:	High
Depth to Bedrock Min:	> 0 inches
Depth to Watertable Min:	> 0 inches

	Soil Layer Information						
Boundary			Classi	Classification			
Layer	Upper	Lower	Soil Texture Class	AASHTO Group	Unified Soil	hydraulic conductivity micro m/sec	Soil Reaction (pH)
1	16 inches	27 inches	sandy clay loam	Silt-Clay Materials (more than 35 pct. passing No. 200), Clayey Soils.	COARSE-GRAINED SOILS, Sands, Sands with fines, Silty Sand.	Max: 14 Min: 4	Max: 6.5 Min: 5.6
2	27 inches	29 inches	clay	Silt-Clay Materials (more than 35 pct. passing No. 200), Clayey Soils.	COARSE-GRAINED SOILS, Sands, Sands with fines, Silty Sand.	Max: 14 Min: 4	Max: 6.5 Min: 5.6
3	29 inches	35 inches	cemented	Silt-Clay Materials (more than 35 pct. passing No. 200), Clayey Soils.	COARSE-GRAINED SOILS, Sands, Sands with fines, Silty Sand.	Max: 14 Min: 4	Max: 6.5 Min: 5.6
4	35 inches	59 inches	coarse sandy loam	Silt-Clay Materials (more than 35 pct. passing No. 200), Clayey Soils.	COARSE-GRAINED SOILS, Sands, Sands with fines, Silty Sand.	Max: 14 Min: 4	Max: 6.5 Min: 5.6
5	0 inches	16 inches	sandy loam	Silt-Clay Materials (more than 35 pct. passing No. 200), Clayey Soils.	COARSE-GRAINED SOILS, Sands, Sands with fines, Silty Sand.	Max: 14 Min: 4	Max: 6.5 Min: 5.6

Soil Map ID: 3

Soil Component Name:	MADERA
Soil Surface Texture:	loam
Hydrologic Group:	Class D - Very slow infiltration rates. Soils are clayey, have a high water table, or are shallow to an impervious layer.
Soil Drainage Class:	Moderately well drained
Hydric Status: Partially hydric	
Corrosion Potential - Uncoated Steel:	High
Depth to Bedrock Min:	> 0 inches
Depth to Watertable Min:	> 0 inches

	Soil Layer Information						
	Βοι	Indary		Classification Saturated	Saturated hydraulic		
Layer	Upper	Lower	Soil Texture Class	AASHTO Group	Unified Soil	conductivity micro m/sec	Soil Reaction (pH)
1	0 inches	20 inches	loam	Silt-Clay Materials (more than 35 pct. passing No. 200), Silty Soils.	Not reported	Max: 0.1 Min: 0.01	Max: Min:
2	20 inches	33 inches	clay	Silt-Clay Materials (more than 35 pct. passing No. 200), Silty Soils.	Not reported	Max: 0.1 Min: 0.01	Max: Min:
3	33 inches	40 inches	cemented	Silt-Clay Materials (more than 35 pct. passing No. 200), Silty Soils.	Not reported	Max: 0.1 Min: 0.01	Max: Min:

LOCAL / REGIONAL WATER AGENCY RECORDS

EDR Local/Regional Water Agency records provide water well information to assist the environmental professional in assessing sources that may impact ground water flow direction, and in forming an opinion about the impact of contaminant migration on nearby drinking water wells.

WELL SEARCH DISTANCE INFORMATION

DATABASE	SEARCH DISTANCE (miles)
Federal USGS Federal FRDS PWS	1.000 Nearest PWS within 1 mile
State Database	1.000

FEDERAL USGS WELL INFORMATION

MAP ID	WELL ID	LOCATION FROM TP
B6	USGS40000176942	1/4 - 1/2 Mile SE
B7	USGS40000176935	1/4 - 1/2 Mile SE
8	USGS40000177047	1/4 - 1/2 Mile NE
9	USGS40000177012	1/4 - 1/2 Mile WNW
11	USGS40000177074	1/2 - 1 Mile NNE
16	USGS40000176929	1/2 - 1 Mile WSW
18	USGS40000177114	1/2 - 1 Mile North
21	USGS40000176848	1/2 - 1 Mile SSW

FEDERAL FRDS PUBLIC WATER SUPPLY SYSTEM INFORMATION

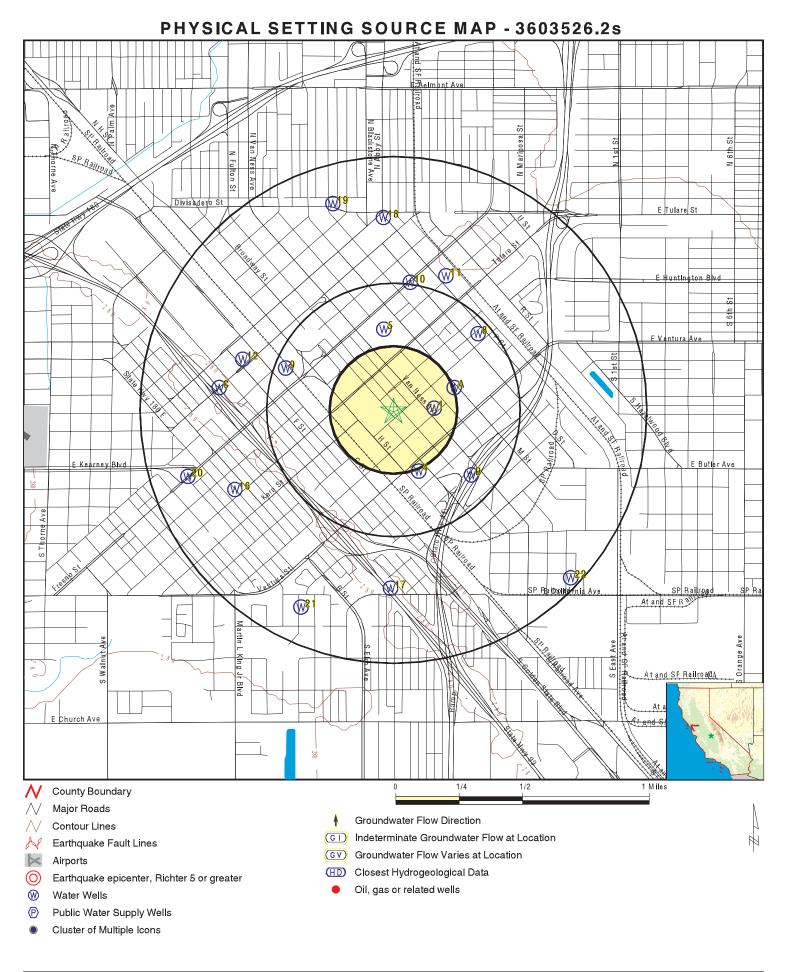
MAP ID	WELL ID	FROM TP

No PWS System Found

Note: PWS System location is not always the same as well location.

STATE DATABASE WELL INFORMATION

MAP ID	WELL ID	LOCATION FROM TP
1	CADW50000024074	1/8 - 1/4 Mile East
A2	12151	1/4 - 1/2 Mile ENE
A3	12150	1/4 - 1/2 Mile ENE
4	CADW50000024064	1/4 - 1/2 Mile SSE
5	12142	1/4 - 1/2 Mile North
10	CADW50000024151	1/2 - 1 Mile North
12	CADW50000024106	1/2 - 1 Mile WNW
C13	12147	1/2 - 1 Mile West
C14	12148	1/2 - 1 Mile West
C15	12149	1/2 - 1 Mile West
17	CADW50000024027	1/2 - 1 Mile South
19	CADW50000024187	1/2 - 1 Mile NNW
20	CADW50000024061	1/2 - 1 Mile WSW
22	CADW50000024031	1/2 - 1 Mile SE



ADDRESS: 829 Fulton Street Fulton Mall	CLIENT: URS Corporation CONTACT: Frank Gegunde INQUIRY #: 3603526.2s DATE: May 10, 2013 2:08 pm
	Copyright © 2013 EDR, Inc. © 2010 Tele Atlas Rel. 07/2009.

GEOCHECK®- PHYSICAL SETTING SOURCE MAP FINDINGS

Map ID Direction Distance Elevation			Database	EDR ID Number
1 East 1/8 - 1/4 Mile Higher			CA WELLS	CADW50000024074
Latitude : Longitude : Site code: Local well: County id: Basin cd: Ora unit n:	36.7321 119.7857 367321N1197857W001 Not Reported 10 5-22.08 South Central Region Office	Casgem sta: Casgem s 1: Basin desc: Site id:	14S20E10E001M Unknown Kings	
Org unit n:	South Central Region Office	Site Id:	CADW50000024074	
A2 ENE 1/4 - 1/2 Mile Higher			CA WELLS	12151
Water System Information Prime Station Code: FRDS Number: District Number: Water Type: Source Lat/Long: Source Name: System Number: System Name: Organization That Ope	14S/20E-10M01 M 1010007124 11 Well/Groundwater 364400.0 1194700.0 WELL 003 1010007 FRESNO, CITY OF	User ID: County: Station Type: Well Status: Precision:	AGE Fresno WELL/AMBNT/MUN/INTAK Active Untreated Undefined	E/SUPPLY
Pop Served: Area Served:	390350 CITY OF FRESNO	Connections:	99005	
A3 ENE 1/4 - 1/2 Mile Higher			CA WELLS	12150
Water System Information Prime Station Code: FRDS Number: District Number: Water Type: Source Lat/Long: Source Lat/Long: Source Name: System Number: System Name: Organization That Ope Pop Served:	14S/20E-10C01 M 1010007121 11 Well/Groundwater 364400.0 1194700.0 WELL 001A 1010007 FRESNO, CITY OF	User ID: County: Station Type: Well Status: Precision: Connections:	AGE Fresno WELL/AMBNT/MUN/INTAK Active Raw Undefined 99005	E/SUPPLY
Area Served:	CITY OF FRESNO			

GEOCHECK®- PHYSICAL SETTING SOURCE MAP FINDINGS

Map ID Direction Distance Elevation 4			Database	EDR ID Number
SSE 1/4 - 1/2 Mile Higher			CA WELLS	CADW50000024064
Latitude : Longitude : Site code: Local well: County id: Basin cd: Org unit n:	36.7285 119.7868 367285N1197868W001 03 10 5-22.08 South Central Region Office	Casgem sta: Casgem s 1: Basin desc: Site id:	14S20E10M001M Unknown Kings CADW50000024064	
5 North 1/4 - 1/2 Mile Higher			CA WELLS	12142
FRDS Number:1District Number:4Water Type:VSource Lat/Long:3Source Name:FSystem Number:1System Name:F	4S/20E-03N04 M 000088001 0 Vell/Groundwater 64412.0 1194718.0 RESNO & M ST 000088 RESNO COUNTY COURT HOUS	User ID: County: Station Type: Well Status: Precision:	10C Fresno WELL/AMBNT/MUN/INTAKE Active Raw 1,000 Feet (10 Seconds)	=
F Pop Served: 5	is System: 590 E. KINGS CANYON RD RESNO, CA 93702 00 Iot Reported	Connections:	5	
B6 SE 1/4 - 1/2 Mile Higher			FED USGS	USGS40000176942
Org. Identifier: Formal name: Monloc Identifier: Monloc name: Monloc type: Monloc desc: Huc code: Drainagearea Units: Contrib drainagearea units Longitude: Horiz Acc measure: Horiz Collection method: Horiz coord refsys: Vert measure units: Vert accmeasure units: Vert accmeasure units: Vert coord refsys: Aquifername: Formation type:	USGS-CA USGS California Water Science USGS-364343119465501 014S020E10M002M Well Not Reported 18030012 Not Reported -119.7829217 1 Interpolated from map NAD83 feet feet Interpolated from topographic man NGVD29 Central Valley aquifer system Not Reported	Drainagearea value: Contrib drainagearea: Latitude: Sourcemap scale: Horiz Acc measure unit Vert measure val: Vertacc measure val:	Not Reported Not Reported 36.7285604 24000 ts: minutes 286.00 52 US	

Aquifer type: Construction	date:	Not Reported 19540104	Welldepth:	204 247	
Welldepth ur Wellholedep		ft ft	Wellholedepth:	247	
·					
Ground-wate	,	er of Measurements: 1 Feet to			
Date	Surface	Sealevel			
1963-11-01	83.00				
7 E 4 - 1/2 Mile igher				FED USGS	USGS4000017693
Org. Identifie	er:	USGS-CA			
Formal name	e:	USGS California Water Science	e Center		
Monloc Ident	ifier:	USGS-364341119465601			
Monloc name	e:	014S020E10M001M			
Monloc type:		Well			
Monloc desc	:	Not Reported			
Huc code:		18030012	Drainagearea value:	Not Reported	
Drainageare	a Units:	Not Reported	Contrib drainagearea:	Not Reported	
	agearea units:	Not Reported	Latitude:	36.7280048	
Longitude:	•	-119.7831995	Sourcemap scale:	24000	
Horiz Acc me	easure:	1	Horiz Acc measure units:	minutes	
Horiz Collect	ion method:	Interpolated from map			
Horiz coord r	efsys:	NAD83	Vert measure val:	286.00	
Vert measure		feet	Vertacc measure val:	52	
Vert accmea	sure units:	feet			
Vertcollection	n method:	Interpolated from topographic	map		
Vert coord re	efsys:	NGVD29	Countrycode:	US	
Aquifername		Central Valley aquifer system			
Formation ty		Not Reported			
Aquifer type:		Not Reported			
Construction		192302	Welldepth:	Not Reported	
		Not Reported	Wellholedepth:	137	
Welldepth ur					

Ground-water levels, Number of Measurements: 0

8 NE 1/4 - 1/2 Mile Higher

FED USGS	USGS40000177047

Org. Identifier:	USGS-CA	o <i>i</i>
Formal name:	USGS California Water Science	Center
Monloc Identifier:	USGS-364409119465801	
Monloc name:	014S020E10C001M	
Monloc type:	Well	
Monloc desc:	Not Reported	
Huc code:	Not Reported	Drainagearea value:
Drainagearea Units:	Not Reported	Contrib drainagearea:
Contrib drainagearea units:	Not Reported	Latitude:
Longitude:	-119.7825833	Sourcemap scale:

Not Reported Not Reported 36.7363611 24000

Horiz Acc measure:	.5 Olahalaasiiiasiaasaataa (ODO)	Horiz Acc measure units:	seconds
Horiz Collection method:	Global positioning system (GPS)	-	
Horiz coord refsys:	NAD83	Vert measure val:	291
Vert measure units:	feet	Vertacc measure val:	2.5
Vert accmeasure units:	feet		
Vertcollection method:	Interpolated from topographic ma	ар	
Vert coord refsys:	NGVD29	Countrycode:	US
Aquifername:	Central Valley aquifer system		
Formation type:	Not Reported		
Aquifer type:	Not Reported		
Construction date:	19550407	Welldepth:	203
Welldepth units:	ft	Wellholedepth:	203
Wellholedepth units:	ft		

Ground-water levels, Number of Measurements: 0

9 WNW 1/4 - 1/2 Mile Lower

FED USGS USGS40000177012

Org. Identifier:	USGS-CA				
Formal name:	USGS California Water Science Center				
Monloc Identifier:	USGS-364404119474301				
Monloc name:	014S020E09B001M				
Monloc type:	Well				
Monloc desc:	Not Reported				
Huc code:	18030012	Drainagearea value:	Not Reported		
Drainagearea Units:	Not Reported	Contrib drainagearea:	Not Reported		
Contrib drainagearea units:	Not Reported	Latitude:	36.7343934		
Longitude:	-119.7962559	Sourcemap scale:	24000		
Horiz Acc measure:	1	Horiz Acc measure units:	minutes		
Horiz Collection method:	Interpolated from map				
Horiz coord refsys:	NAD83	Vert measure val:	283.00		
Vert measure units:	feet	Vertacc measure val:	52		
Vert accmeasure units:	feet				
Vertcollection method:	Interpolated from topographic ma	ар			
Vert coord refsys:	NGVD29	Countrycode:	US		
Aquifername:	Central Valley aquifer system				
Formation type:	Not Reported				
Aquifer type:	Not Reported				
Construction date:	19520216	Welldepth:	167.5		
Welldepth units:	ft	Wellholedepth:	177		
Wellholedepth units:	ft				

Ground-water levels, Number of Measurements: 1

 Feet below
 Feet to

 Date
 Surface
 Sealevel

1963-11-01 73.00

10 North 1/2 - 1 Mile Higher

CA WELLS CADW50000024151

Longitude :		119.7874			
Site code:		367393N1197874W001	Casgem sta:	14S20E03N001M	
Local well:		Not Reported	Casgem s 1:	Unknown	
County id:		10	_		
Basin cd:		5-22.08	Basin desc:	Kings	
Org unit n:		South Central Region Office	Site id:	CADW50000024151	
1 NNE /2 - 1 Mile ligher				FED USGS	USGS40000177074
Org. Identifi	er:	USGS-CA			
Formal nam		USGS California Water Science	Center		
Monloc Ider		USGS-364423119470201			
Monloc nam		014S020E03M001M			
Monloc type		Well			
Monloc des		Not Reported			
Huc code:		18030012	Drainagearea value:	Not Reported	
Drainageare	ea Units:	Not Reported	Contrib drainagearea:	Not Reported	
Contrib drai	nagearea units:	Not Reported	Latitude:	36.7396714	
Longitude:	•	-119.7848665	Sourcemap scale:	24000	
Horiz Acc m	neasure:	1	Horiz Acc measure units:	minutes	
Horiz Collec	tion method:	Interpolated from map			
Horiz coord	refsys:	NAD83	Vert measure val:	290.00	
Vert measu	re units:	feet	Vertacc measure val:	52	
Vert accmea	asure units:	feet			
Vertcollectio	on method:	Interpolated from topographic ma	ар		
Vert coord r	efsys:	NGVD29	Countrycode:	US	
Aquifernam	e:	Central Valley aquifer system			
Formation ty	ype:	Not Reported			
Aquifer type	:	Not Reported			
Construction	n date:	19580724	Welldepth:	420	
Welldepth u	nits:	ft	Wellholedepth:	553	
Wellholedep	oth units:	ft			
Ground-wat		er of Measurements: 1			
	Feet below	Feet to			
Date	Surface	Sealevel			
1963-11-01	86.00				
2					
VNW				CA WELLS	CADW5000002410
/2 - 1 Mile ower					
Latitude :		36.7349			
Longitude :		119.7993			

Longitude : 119.7993 367349N1197993W001 Casgem sta: Site code: 14S20E09B001M Local well: Casgem s 1: Not Reported Unknown County id: 10 Basin cd: 5-22.08 Basin desc: Kings Org unit n: South Central Region Office CADW50000024106 Site id:

TC3603526.2s Page A-15

Map ID Direction Distance Elevation			Database EDR ID Number
C13 West 1/2 - 1 Mile Lower			CA WELLS 12147
Water System Information	on:		
Prime Station Code:	14S/20E-09B01 M	User ID:	AGE
FRDS Number:	1010007148	County:	Fresno
District Number:	11	Station Type:	WELL/AMBNT/MUN/INTAKE/SUPPLY
Water Type:	Well/Groundwater	Well Status:	Destroyed
Source Lat/Long:	364400.0 1194800.0	Precision:	Undefined
Source Name:	WELL 022 - DESTROYED		
System Number:	1010007		
System Name:	FRESNO, CITY OF		
Organization That Ope			
	2326 FRESNO STREET		
	FRESNO, CA 93721-2988		
Pop Served:	390350	Connections:	99005
Area Served:	CITY OF FRESNO		
C14 West 1/2 - 1 Mile Lower			CA WELLS 12148
Water System Information	on:		
Prime Station Code:	14S/20E-09C01 M	User ID:	AGE
FRDS Number:	1010007149	County:	Fresno
District Number:	11	Station Type:	WELL/AMBNT/MUN/INTAKE/SUPPLY
Water Type:	Well/Groundwater	Well Status:	Active Untreated
Source Lat/Long:	364400.0 1194800.0	Precision:	Undefined
Source Name:	WELL 022A		
System Number:	1010007		
System Name:	FRESNO, CITY OF		
Organization That Ope			
	2326 FRESNO STREET		
	FRESNO, CA 93721-2988	•	
Pop Served:	390350	Connections:	99005
Area Served:	CITY OF FRESNO		
Sample Collected:	07/12/2011	Findings:	20. UNITS
Chemical:	COLOR		
Sample Collected:	07/12/2011	Findings:	4. TON
Chemical:	ODOR THRESHOLD @ 60 C	5	
		The alian area	440, 110
Sample Collected:	07/12/2011	Findings:	440. US
Chemical:	SPECIFIC CONDUCTANCE		
Sample Collected:	07/12/2011	Findings:	8.
Chemical:	PH, LABORATORY	5	
Somple Collected		Findings	160 MC/I
Sample Collected: Chemical:	07/12/2011 ALKALINITY (TOTAL) AS CACO3	Findings:	160. MG/L
Unernical.	AEVALINITI (TOTAL) AS CACOS		

Sample Collected: Chemical:	07/12/2011 BICARBONATE ALKALINITY	Findings:	190. MG/L
Sample Collected: Chemical:	07/12/2011 HARDNESS (TOTAL) AS CACO3	Findings:	170. MG/L
Sample Collected: Chemical:	07/12/2011 CALCIUM	Findings:	35. MG/L
Sample Collected: Chemical:	07/12/2011 MAGNESIUM	Findings:	20. MG/L
Sample Collected: Chemical:	07/12/2011 SODIUM	Findings:	27. MG/L
Sample Collected: Chemical:	07/12/2011 POTASSIUM	Findings:	6.1 MG/L
Sample Collected: Chemical:	07/12/2011 CHLORIDE	Findings:	21. MG/L
Sample Collected: Chemical:	07/12/2011 CHROMIUM (TOTAL)	Findings:	11. UG/L
Sample Collected: Chemical:	07/12/2011 IRON	Findings:	1200. UG/L
Sample Collected: Chemical:	07/12/2011 MANGANESE	Findings:	22. UG/L
Sample Collected: Chemical:	07/12/2011 CHLOROFORM (THM)	Findings:	2.8 UG/L
Sample Collected: Chemical:	07/12/2011 TOTAL DISSOLVED SOLIDS	Findings:	320. MG/L
Sample Collected: Chemical:	07/12/2011 LANGELIER INDEX @ 60 C	Findings:	0.21
Sample Collected: Chemical:	07/12/2011 NITRATE (AS NO3)	Findings:	25. MG/L
Sample Collected: Chemical:	07/12/2011 TURBIDITY, LABORATORY	Findings:	6.4 NTU
Sample Collected: Chemical:	07/12/2011 TOTAL TRIHALOMETHANES	Findings:	3.8 UG/L
Sample Collected: Chemical:	07/12/2011 AGGRSSIVE INDEX (CORROSIVITY)	Findings:	12.
Sample Collected: Chemical:	07/26/2011 SPECIFIC CONDUCTANCE	Findings:	490. US
Sample Collected: Chemical:	07/27/2011 SPECIFIC CONDUCTANCE	Findings:	490. US
Sample Collected: Chemical:	07/27/2011 PH, LABORATORY	Findings:	8.2
Sample Collected: Chemical:	07/27/2011 ALKALINITY (TOTAL) AS CACO3	Findings:	170. MG/L
Sample Collected: Chemical:	07/27/2011 BICARBONATE ALKALINITY	Findings:	200. MG/L

Sample Collected: Chemical:	07/27/2011 HARDNESS (TOTAL) AS CACO3	Findings:	190. MG/L
Sample Collected: Chemical:	07/27/2011 CALCIUM	Findings:	39. MG/L
Sample Collected: Chemical:	07/27/2011 MAGNESIUM	Findings:	23. MG/L
Sample Collected: Chemical:	07/27/2011 SODIUM	Findings:	27. MG/L
Sample Collected: Chemical:	07/27/2011 POTASSIUM	Findings:	6.5 MG/L
Sample Collected: Chemical:	07/27/2011 CHLORIDE	Findings:	22. MG/L
Sample Collected: Chemical:	07/27/2011 TOTAL DISSOLVED SOLIDS	Findings:	330. MG/L
Sample Collected: Chemical:	07/27/2011 LANGELIER INDEX @ 60 C	Findings:	0.48
Sample Collected: Chemical:	07/27/2011 NITRATE (AS NO3)	Findings:	29. MG/L
Sample Collected: Chemical:	07/27/2011 AGGRSSIVE INDEX (CORROSIVITY)	Findings:)	12.
Sample Collected: Chemical:	09/26/2012 NITRATE (AS NO3)	Findings:	32. MG/L

C15 West 1/2 - 1 Mile Lower

Water System Information:

Prime Station Code: FRDS Number: District Number: Water Type: Source Lat/Long:	14S/20E-09L02 M 1010007131 11 Well/Groundwater 364400.0 1194800.0	User ID: County: Station Type: Well Status: Precision:	AGE Fresno WELL/AMBNT/MUN/INTAKE/SUPPLY Active Untreated Undefined
Source Name: System Number:	WELL 009A 1010007		
System Name:	FRESNO, CITY OF		
Organization That Opera	ates System: 2326 FRESNO STREET FRESNO, CA 93721-2988		
Pop Served: Area Served:	390350 CITY OF FRESNO	Connections:	99005
Sample Collected: Chemical:	03/08/2011 NITRATE (AS NO3)	Findings:	19. MG/L
Sample Collected: Chemical:	05/12/2011 SPECIFIC CONDUCTANCE	Findings:	370. US
Sample Collected: Chemical:	05/12/2011 PH, LABORATORY	Findings:	8.

CA WELLS 12149

Sample Collected: Chemical:	05/12/2011 ALKALINITY (TOTAL) AS CACO3	Findings:	140. MG/L
Sample Collected: Chemical:	05/12/2011 BICARBONATE ALKALINITY	Findings:	170. MG/L
Sample Collected: Chemical:	05/12/2011 HARDNESS (TOTAL) AS CACO3	Findings:	140. MG/L
Sample Collected: Chemical:	05/12/2011 CALCIUM	Findings:	28. MG/L
Sample Collected: Chemical:	05/12/2011 MAGNESIUM	Findings:	16. MG/L
Sample Collected: Chemical:	05/12/2011 SODIUM	Findings:	22. MG/L
Sample Collected: Chemical:	05/12/2011 POTASSIUM	Findings:	4.8 MG/L
Sample Collected: Chemical:	05/12/2011 CHLORIDE	Findings:	12. MG/L
Sample Collected: Chemical:	05/12/2011 TOTAL DISSOLVED SOLIDS	Findings:	270. MG/L
Sample Collected: Chemical:	05/12/2011 LANGELIER INDEX @ 60 C	Findings:	6.e-002
Sample Collected: Chemical:	05/12/2011 NITRATE (AS NO3)	Findings:	20. MG/L
Sample Collected: Chemical:	05/12/2011 1,2,3-TRICHLOROPROPANE	Findings:	8.e-003 UG/L
Sample Collected: Chemical:	05/12/2011 AGGRSSIVE INDEX (CORROSIVITY)	Findings:	12.
Sample Collected: Chemical:	07/26/2011 SPECIFIC CONDUCTANCE	Findings:	400. US
Sample Collected: Chemical:	03/15/2012 RADIUM 228 COUNTING ERROR	Findings:	0.436 PCI/L
Sample Collected: Chemical:	03/20/2012 NITRATE (AS NO3)	Findings:	24. MG/L

16 WSW 1/2 - 1 Mile Lower

FED USGS USGS40000176929

USGS-CA Org. Identifier: USGS California Water Science Center Formal name: Monloc Identifier: USGS-364339119475601 014S020E09L001M Monloc name: Monloc type: Well Monloc desc: Not Reported 18030012 Huc code: Drainagearea Units: Not Reported Contrib drainagearea units: Not Reported Longitude: -119.799867

Drainagearea value: Contrib drainagearea: Latitude: Sourcemap scale:

Not Reported Not Reported 36.7274489 24000

Horiz Acc measure:	1	Horiz Acc measure units:	minutes
Horiz Collection method:	Interpolated from map		
Horiz coord refsys:	NAD83	Vert measure val:	281.00
Vert measure units:	feet	Vertacc measure val:	52
Vert accmeasure units:	feet		
Vertcollection method:	Interpolated from topographic m	ар	
Vert coord refsys:	NGVD29	Countrycode:	US
Aquifername:	Central Valley aquifer system	-	
Formation type:	Not Reported		
Aquifer type:	Not Reported		
Construction date:	192204	Welldepth:	96
Welldepth units:	ft	Wellholedepth:	170
Wellholedepth units:	ft		

Ground-water levels, Number of Measurements: 0

Formation type:

Not Reported

17 South 1/2 - 1 Mile Lower			CA WELLS	CADW50000024027
Latitude :	36.7218			
Longitude :	119.7888			
Site code:	367218N1197888W001	Casgem sta:	14S20E10N001M	
Local well:	Not Reported	Casgem s 1:	Unknown	
County id:	10			
Basin cd:	5-22.08	Basin desc:	Kings	
Org unit n:	South Central Region Office	Site id:	CADW50000024027	
18 North 1/2 - 1 Mile Higher			FED USGS	USGS40000177114
Org. Identifier:	USGS-CA			
Formal name:	USGS California Water Science	Center		
Monloc Identifier:	USGS-364435119471801			
Monloc name:	014S020E04H001M			
Monloc type:	Well			
Monloc desc:	Not Reported			
Huc code:	18030012	Drainagearea value:	Not Reported	
Drainagearea Units:	Not Reported	Contrib drainagearea:	Not Reported	
Contrib drainagearea units:		Latitude:	36.7430046	
Longitude:	-119.7893113	Sourcemap scale:	24000	
Horiz Acc measure:	1	Horiz Acc measure units:	minutes	
Horiz Collection method:	Interpolated from map			
Horiz coord refsys:	NAD83	Vert measure val:	294.00	
Vert measure units:	feet	Vertacc measure val:	52	
Vert accmeasure units:	feet			
Vertcollection method:	Interpolated from topographic ma			
Vert coord refsys:	NGVD29	Countrycode:	US	
Aquifername:	Central Valley aquifer system			
	Net Demented			

Aquifer type: Construction date: Welldepth units: Wellholedepth units:	Not Reported 192204 ft ft	Welldepth: Wellholedepth:	110 145	
Ground-water levels, Feet be	Number of Measurements: 1			
Date Surface	e Sealevel			
1963-11-01 79.00				
19 NNW 1/2 - 1 Mile Higher			CA WELLS	CADW50000024187
Latitude :	36.7438			
Longitude :	119.7929			
Site code:	367438N1197929W001	Casgem sta:	14S20E04H001M	
Local well: County id:	Not Reported 10	Casgem s 1:	Unknown	
Basin cd:	5-22.08	Basin desc:	Kings	
Org unit n:	South Central Region Offic		CADW50000024187	
20 WSW 1/2 - 1 Mile Lower			CA WELLS	CADW50000024061
Latitude :	36.7282			
Longitude : Site code:	119.8032 367282N1198032W001	Casgem sta:	14S20E09L001M	
Local well:	Not Reported	Casgem s 1:	Unknown	
County id:	10	ousgen s r.	Childian	
Basin cd:	5-22.08	Basin desc:	Kings	
Org unit n:	South Central Region Offic	e Site id:	CADW50000024061	
21 SSW 1/2 - 1 Mile Lower			FED USGS	USGS40000176848
Org. Identifier: Formal name: Monloc Identifier: Monloc name: Monloc type: Monloc desc:	USGS-CA USGS California Water Sc USGS-364314119472701 014S020E16A001M Well Not Reported			
Huc code: Drainagearea Units: Contrib drainagearea Longitude:	18030012 Not Reported units: Not Reported -119.7951667	Drainagearea value: Contrib drainagearea: Latitude: Sourcemap scale:	Not Reported Not Reported 36.7207222 24000	

Horiz Acc measure: Horiz Collection method:	.5 Global positioning system (GPS),	Horiz Acc measure units: uncorrected	seconds
Horiz coord refsys:	NAD83	Vert measure val:	283.00
Vert measure units:	feet	Vertacc measure val:	2.5
Vert accmeasure units:	feet		
Vertcollection method:	Interpolated from topographic ma	р	
Vert coord refsys:	NGVD29	Countrycode:	US
Aquifername:	Central Valley aquifer system		
Formation type:	Not Reported		
Aquifer type:	Not Reported		
Construction date:	19560507	Welldepth:	262
Welldepth units:	ft	Wellholedepth:	277
Wellholedepth units:	ft		

Ground-water levels, Number of Measurements: 1

Date	Feet below Surface	Feet to Sealevel	
1963-11-01	69.00		

22 SE 1/2 - 1 Mile Lower

> Latitude : 36.7224 Longitude : 119.776 Site code: 367224N1197760W001 Casgem sta: 14S20E10R001M Local well: Not Reported Casgem s 1: Unknown County id: 10 Basin cd: 5-22.08 Basin desc: Kings South Central Region Office Org unit n: Site id:

CA WELLS

CADW50000024031

CADW50000024031

GEOCHECK[®] - PHYSICAL SETTING SOURCE MAP FINDINGS RADON

AREA RADON INFORMATION

Federal EPA Radon Zone for FRESNO County: 2

Note: Zone 1 indoor average level > 4 pCi/L.

: Zone 2 indoor average level >= 2 pCi/L and <= 4 pCi/L. : Zone 3 indoor average level < 2 pCi/L.

Federal Area Radon Information for FRESNO COUNTY, CA

Number of sites tested: 100

Area	Average Activity	% <4 pCi/L	% 4-20 pCi/L	% >20 pCi/L
Living Area - 1st Floor	1.251 pCi/L	98%	2%	0%
Living Area - 2nd Floor	Not Reported	Not Reported	Not Reported	Not Reported
Basement	1.433 pCi/L	100%	0%	0%

TOPOGRAPHIC INFORMATION

USGS 7.5' Digital Elevation Model (DEM)

Source: United States Geologic Survey

EDR acquired the USGS 7.5' Digital Elevation Model in 2002 and updated it in 2006. The 7.5 minute DEM corresponds to the USGS 1:24,000- and 1:25,000-scale topographic quadrangle maps. The DEM provides elevation data with consistent elevation units and projection.

Scanned Digital USGS 7.5' Topographic Map (DRG)

Source: United States Geologic Survey

A digital raster graphic (DRG) is a scanned image of a U.S. Geological Survey topographic map. The map images are made by scanning published paper maps on high-resolution scanners. The raster image is georeferenced and fit to the Universal Transverse Mercator (UTM) projection.

HYDROLOGIC INFORMATION

Flood Zone Data: This data, available in select counties across the country, was obtained by EDR in 2003 & 2011 from the Federal Emergency Management Agency (FEMA). Data depicts 100-year and 500-year flood zones as defined by FEMA.

NWI: National Wetlands Inventory. This data, available in select counties across the country, was obtained by EDR in 2002 and 2005 from the U.S. Fish and Wildlife Service.

HYDROGEOLOGIC INFORMATION

AQUIFLOW^R Information System

Source: EDR proprietary database of groundwater flow information

EDR has developed the AQUIFLOW Information System (AIS) to provide data on the general direction of groundwater flow at specific points. EDR has reviewed reports submitted to regulatory authorities at select sites and has extracted the date of the report, hydrogeologically determined groundwater flow direction and depth to water table information.

GEOLOGIC INFORMATION

Geologic Age and Rock Stratigraphic Unit

Source: P.G. Schruben, R.E. Arndt and W.J. Bawiec, Geology of the Conterminous U.S. at 1:2,500,000 Scale - A digital representation of the 1974 P.B. King and H.M. Beikman Map, USGS Digital Data Series DDS - 11 (1994).

STATSGO: State Soil Geographic Database

Source: Department of Agriculture, Natural Resources Conservation Services

The U.S. Department of Agriculture's (USDA) Natural Resources Conservation Service (NRCS) leads the national Conservation Soil Survey (NCSS) and is responsible for collecting, storing, maintaining and distributing soil survey information for privately owned lands in the United States. A soil map in a soil survey is a representation of soil patterns in a landscape. Soil maps for STATSGO are compiled by generalizing more detailed (SSURGO) soil survey maps.

SSURGO: Soil Survey Geographic Database

Source: Department of Agriculture, Natural Resources Conservation Services (NRCS) Telephone: 800-672-5559

SSURGO is the most detailed level of mapping done by the Natural Resources Conservation Services, mapping scales generally range from 1:12,000 to 1:63,360. Field mapping methods using national standards are used to construct the soil maps in the Soil Survey Geographic (SSURGO) database. SSURGO digitizing duplicates the original soil survey maps. This level of mapping is designed for use by landowners, townships and county natural resource planning and management.

PHYSICAL SETTING SOURCE RECORDS SEARCHED

LOCAL / REGIONAL WATER AGENCY RECORDS

FEDERAL WATER WELLS

PWS: Public Water Systems

Source: EPA/Office of Drinking Water

Telephone: 202-564-3750

Public Water System data from the Federal Reporting Data System. A PWS is any water system which provides water to at least 25 people for at least 60 days annually. PWSs provide water from wells, rivers and other sources.

PWS ENF: Public Water Systems Violation and Enforcement Data

Source: EPA/Office of Drinking Water

Telephone: 202-564-3750

Violation and Enforcement data for Public Water Systems from the Safe Drinking Water Information System (SDWIS) after August 1995. Prior to August 1995, the data came from the Federal Reporting Data System (FRDS).

USGS Water Wells: USGS National Water Inventory System (NWIS) This database contains descriptive information on sites where the USGS collects or has collected data on surface water and/or groundwater. The groundwater data includes information on wells, springs, and other sources of groundwater.

STATE RECORDS

Water Well Database Source: Department of Water Resources Telephone: 916-651-9648

California Drinking Water Quality Database

Source: Department of Health Services

Telephone: 916-324-2319

The database includes all drinking water compliance and special studies monitoring for the state of California since 1984. It consists of over 3,200,000 individual analyses along with well and water system information.

OTHER STATE DATABASE INFORMATION

California Oil and Gas Well Locations Source: Department of Conservation Telephone: 916-323-1779 Oil and Gas well locations in the state.

RADON

State Database: CA Radon Source: Department of Health Services Telephone: 916-324-2208 Radon Database for California

Area Radon Information

Source: USGS Telephone: 703-356-4020 The National Radon Database has been developed by the U.S. Environmental Protection Agency (USEPA) and is a compilation of the EPA/State Residential Radon Survey and the National Residential Radon Survey. The study covers the years 1986 - 1992. Where necessary data has been supplemented by information collected at private sources such as universities and research institutions.

EPA Radon Zones Source: EPA Telephone: 703-356-4020 Sections 307 & 309 of IRAA directed EPA to list and identify areas of U.S. with the potential for elevated indoor radon levels.

PHYSICAL SETTING SOURCE RECORDS SEARCHED

OTHER

Airport Landing Facilities: Private and public use landing facilities Source: Federal Aviation Administration, 800-457-6656

Epicenters: World earthquake epicenters, Richter 5 or greater Source: Department of Commerce, National Oceanic and Atmospheric Administration

California Earthquake Fault Lines: The fault lines displayed on EDR's Topographic map are digitized quaternary fault lines, prepared in 1975 by the United State Geological Survey. Additional information (also from 1975) regarding activity at specific fault lines comes from California's Preliminary Fault Activity Map prepared by the California Division of Mines and Geology.

STREET AND ADDRESS INFORMATION

© 2010 Tele Atlas North America, Inc. All rights reserved. This material is proprietary and the subject of copyright protection and other intellectual property rights owned by or licensed to Tele Atlas North America, Inc. The use of this material is subject to the terms of a license agreement. You will be held liable for any unauthorized copying or disclosure of this material.

APPENDIX D HISTORICAL AERIAL PHOTOGRAPHS

46828223T Parking Lot

829 Fulton Street Fulton Mall Fresno, CA 93721

Inquiry Number: 3603526.5 May 15, 2013

The EDR Aerial Photo Decade Package



440 Wheelers Farms Road Milford, CT 06461 800.352.0050 www.edrnet.com

EDR Aerial Photo Decade Package

Environmental Data Resources, Inc. (EDR) Aerial Photo Decade Package is a screening tool designed to assist environmental professionals in evaluating potential liability on a target property resulting from past activities. EDR's professional researchers provide digitally reproduced historical aerial photographs, and when available, provide one photo per decade.

When delivered electronically by EDR, the aerial photo images included with this report are for ONE TIME USE ONLY. Further reproduction of these aerial photo images is prohibited without permission from EDR. For more information contact your EDR Account Executive.

Thank you for your business. Please contact EDR at 1-800-352-0050 with any questions or comments.

Disclaimer - Copyright and Trademark Notice

This Report contains certain information obtained from a variety of public and other sources reasonably available to Environmental Data Resources, Inc. It cannot be concluded from this Report that coverage information for the target and surrounding properties does not exist from other sources. **NO WARRANTY EXPRESSED OR IMPLIED, IS MADE WHATSOEVER IN CONNECTION WITH THIS REPORT. ENVIRONMENTAL DATA RESOURCES, INC. SPECIFICALLY DISCLAIMS THE MAKING OF ANY SUCH WARRANTIES, INCLUDING WITHOUT LIMITATION, MERCHANTABILITY OR FITNESS FOR A PARTICULAR USE OR PURPOSE. ALL RISK IS ASSUMED BY THE USER. IN NO EVENT SHALL ENVIRONMENTAL DATA RESOURCES, INC. BE LIABLE TO ANYONE, WHETHER ARISING OUT OF ERRORS OR OMISSIONS, NEGLIGENCE, ACCIDENT OR ANY OTHER CAUSE, FOR ANY LOSS OF DAMAGE, INCLUDING, WITHOUT LIMITATION, SPECIAL, INCIDENTAL, CONSEQUENTIAL, OR EXEMPLARY DAMAGES. ANY LIABILITY ON THE PART OF ENVIRONMENTAL DATA RESOURCES, INC. IS STRICTLY LIMITED TO A REFUND OF THE AMOUNT PAID FOR THIS REPORT.** Purchaser accepts this Report AS IS. Any analyses, estimates, ratings, environmental risk levels or risk codes provided in this Report are provided for illustrative purposes only, and are not intended to provide, nor should they be interpreted as providing any facts regarding, or prediction or forecast of, any environmental risk for any property. Only a Phase I Environmental Site Assessment performed by an environmental professional can provide information regarding the environmental risk for any property. Additionally, the information provided in this Report is not to be construed as legal advice.

Copyright 2013 by Environmental Data Resources, Inc. All rights reserved. Reproduction in any media or format, in whole or in part, of any report or map of Environmental Data Resources, Inc., or its affiliates, is prohibited without prior written permission.

EDR and its logos (including Sanborn and Sanborn Map) are trademarks of Environmental Data Resources, Inc. or its affiliates. All other trademarks used herein are the property of their respective owners.


Date EDR Searched Historical Sources:

Aerial Photography May 15, 2013

Target Property:

829 Fulton Street Fulton Mall Fresno, CA 93721


<u>Year</u>	Scale	<u>Details</u>	<u>Source</u>
1946	Aerial Photograph. Scale: 1"=500'	Flight Year: 1946	USGS
1957	Aerial Photograph. Scale: 1"=500'	Flight Year: 1957	Cartwright
1965	Aerial Photograph. Scale: 1"=500'	Flight Year: 1965	Cartwright
1972	Aerial Photograph. Scale: 1"=500'	Flight Year: 1972	USGS
1984	Aerial Photograph. Scale: 1"=500'	Flight Year: 1984	USGS
1987	Aerial Photograph. Scale: 1"=500'	Flight Year: 1987	USGS
1998	Aerial Photograph. Scale: 1"=500'	/Composite DOQQ - acquisition dates: 1998	EDR
2005	Aerial Photograph. Scale: 1"=500'	Flight Year: 2005	EDR
2006	Aerial Photograph. Scale: 1"=500'	Flight Year: 2006	EDR
2009	Aerial Photograph. Scale: 1"=500'	Flight Year: 2009	EDR
2010	Aerial Photograph. Scale: 1"=500'	Flight Year: 2010	EDR
2012	Aerial Photograph. Scale: 1"=500'	Flight Year: 2012	EDR




























APPENDIX E HISTORICAL TOPOGRAPHIC MAPS

46828223T Parking Lot

829 Fulton Street Fulton Mall Fresno, CA 93721

Inquiry Number: 3603526.4 May 10, 2013

EDR Historical Topographic Map Report



440 Wheelers Farms Road Milford, CT 06461 800.352.0050 www.edrnet.com

EDR Historical Topographic Map Report

Environmental Data Resources, Inc.s (EDR) Historical Topographic Map Report is designed to assist professionals in evaluating potential liability on a target property resulting from past activities. EDRs Historical Topographic Map Report includes a search of a collection of public and private color historical topographic maps, dating back to the early 1900s.

Thank you for your business. Please contact EDR at 1-800-352-0050 with any questions or comments.

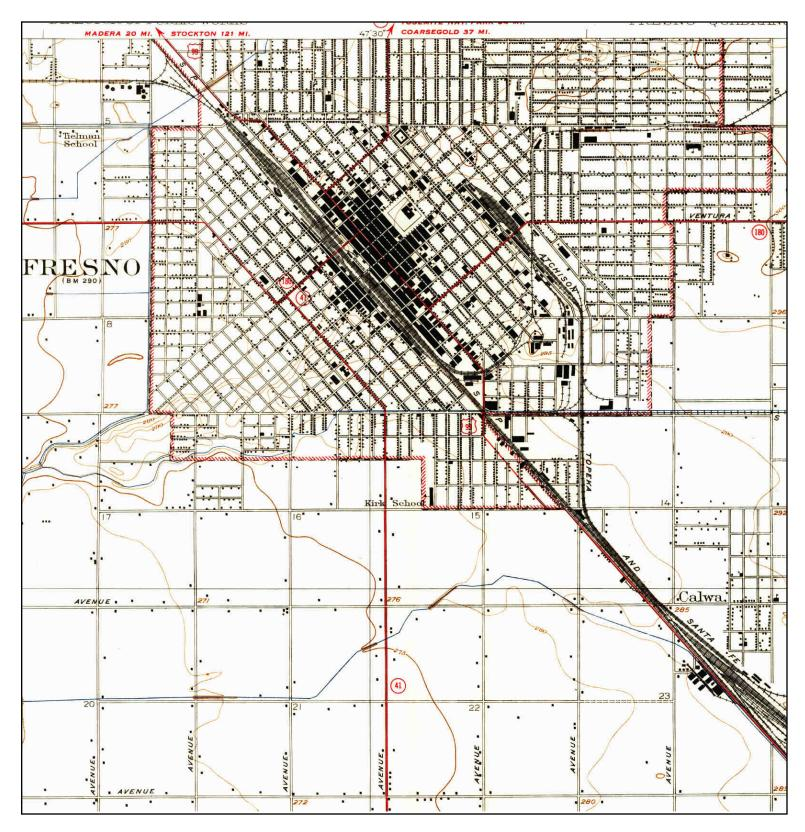
Disclaimer - Copyright and Trademark Notice

This Report contains certain information obtained from a variety of public and other sources reasonably available to Environmental Data Resources, Inc. It cannot be concluded from this Report that coverage information for the target and surrounding properties does not exist from other sources. **NO WARRANTY EXPRESSED OR IMPLIED, IS MADE WHATSOEVER IN CONNECTION WITH THIS REPORT. ENVIRONMENTAL DATA RESOURCES, INC. SPECIFICALLY DISCLAIMS THE MAKING OF ANY SUCH WARRANTIES, INCLUDING WITHOUT LIMITATION, MERCHANTABILITY OR FITNESS FOR A PARTICULAR USE OR PURPOSE. ALL RISK IS ASSUMED BY THE USER. IN NO EVENT SHALL ENVIRONMENTAL DATA RESOURCES, INC. BE LIABLE TO ANYONE, WHETHER ARISING OUT OF ERRORS OR OMISSIONS, NEGLIGENCE, ACCIDENT OR ANY OTHER CAUSE, FOR ANY LOSS OF DAMAGE, INCLUDING, WITHOUT LIMITATION, SPECIAL, INCIDENTAL, CONSEQUENTIAL, OR EXEMPLARY DAMAGES. ANY LIABILITY ON THE PART OF ENVIRONMENTAL DATA RESOURCES, INC. IS STRICTLY LIMITED TO A REFUND OF THE AMOUNT PAID FOR THIS REPORT.** Purchaser accepts this Report AS IS. Any analyses, estimates, ratings, environmental risk levels or risk codes provided in this Report are provided for illustrative purposes only, and are not intended to provide, nor should they be interpreted as providing any facts regarding, or prediction or forecast of, any environmental risk for any property. Only a Phase I Environmental Site Assessment performed by an environmental professional can provide information regarding the environmental risk for any property. Additionally, the information provided in this Report is not to be construed as legal advice.

Copyright 2013 by Environmental Data Resources, Inc. All rights reserved. Reproduction in any media or format, in whole or in part, of any report or map of Environmental Data Resources, Inc., or its affiliates, is prohibited without prior written permission.

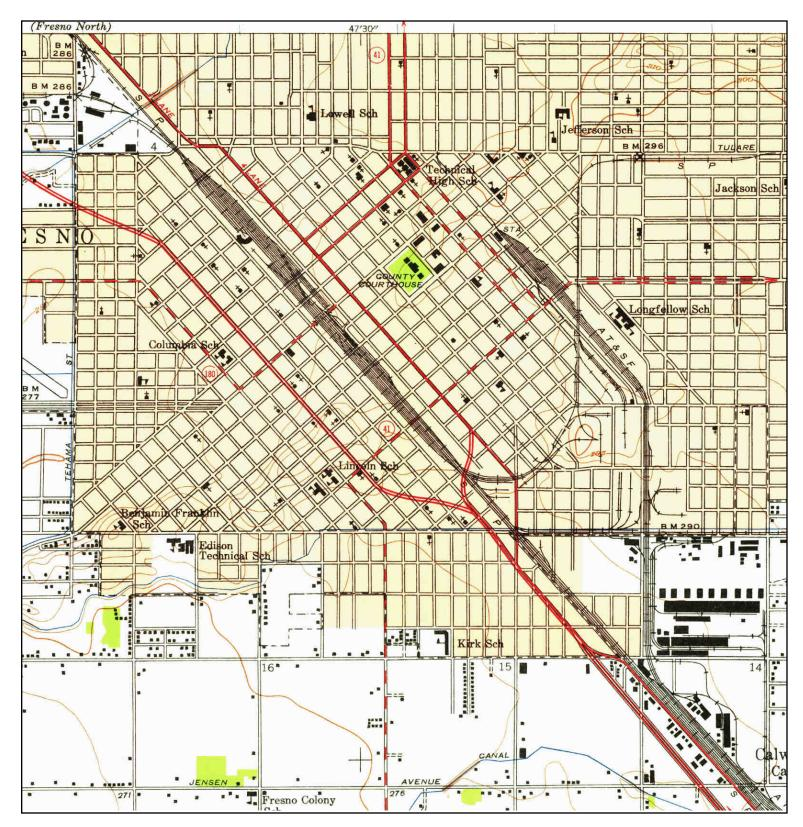
EDR and its logos (including Sanborn and Sanborn Map) are trademarks of Environmental Data Resources, Inc. or its affiliates. All other trademarks used herein are the property of their respective owners.

Historical Topographic Map



TARGET QUAD SITE NAME: 46828223T Parking Lot CLIENT: **URS** Corporation Ν NAME: FRESNO ADDRESS: 829 Fulton Street Fulton Mall CONTACT: Frank Gegunde MAP YEAR: 1942 Fresno, CA 93721 INQUIRY#: 3603526.4 RESEARCH DATE: 05/10/2013 LAT/LONG: 36.732 / -119.7886 SERIES: 7.5 SCALE: 1:31680

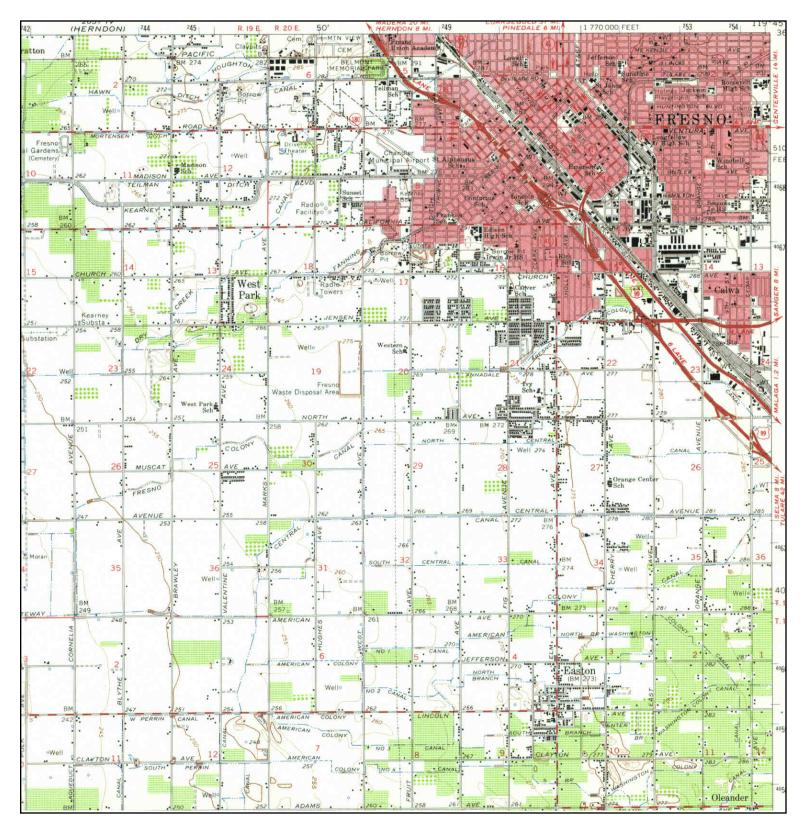
Historical Topographic Map



NAME: FRESNO SOUTH MAP YEAR: 1946 SERIES: 7.5 SCALE: 1:24000

SITE NAME: 46828223T Parking Lot ADDRESS: 829 Fulton Street Fulton Mall Fresno, CA 93721 LAT/LONG: 36.732 / -119.7886 CLIENT:URS CorporationCONTACT:Frank GegundeINQUIRY#:3603526.4RESEARCH DATE:05/10/2013

Historical Topographic Map

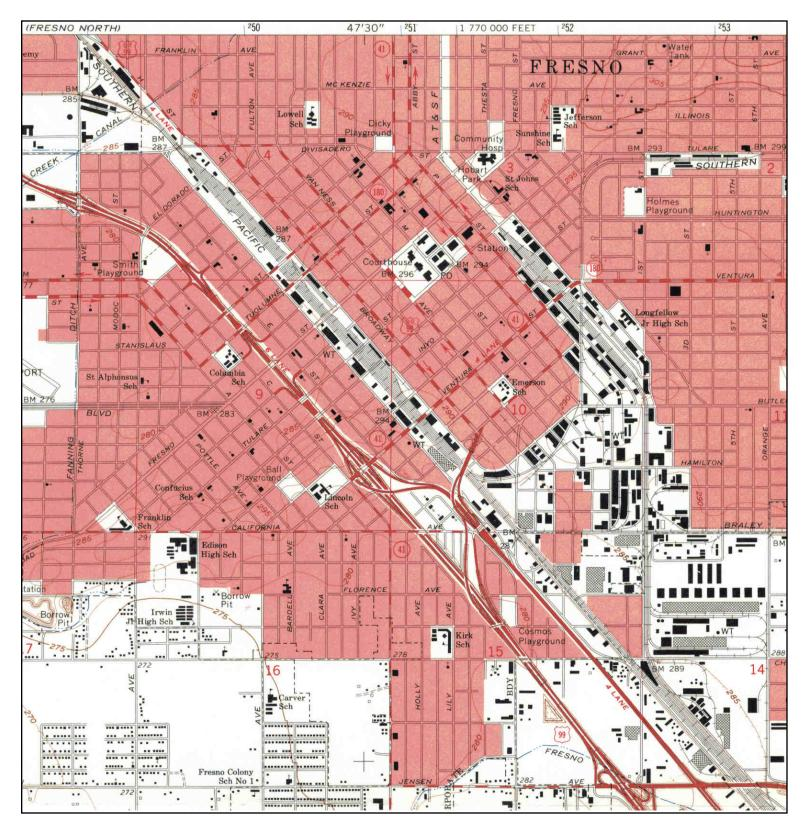


TARGET QUAD
NAME:NAME:FRESNO
MAP YEAR:MAP YEAR:1963SERIES:15
SCALE:1:62500

Ν

SITE NAME: 46828223T Parking Lot ADDRESS: 829 Fulton Street Fulton Mall Fresno, CA 93721 LAT/LONG: 36.732 / -119.7886 CLIENT:URS CorporationCONTACT:Frank GegundeINQUIRY#:3603526.4RESEARCH DATE:05/10/2013

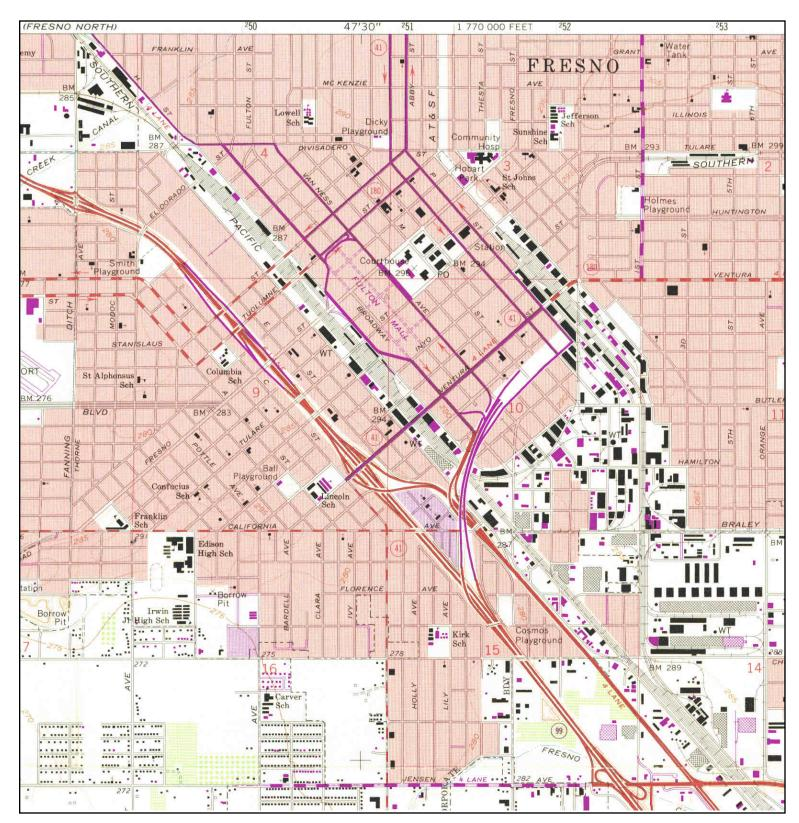
Historical Topographic Map



→ z	MAP YEAR:	FRESNO SOUTH 1963	SITE N ADDR LAT/LC
1	SERIES:	7.5	
	SCALE:	1:24000	

NAME: 46828223T Parking Lot RESS: 829 Fulton Street Fulton Mall Fresno, CA 93721 ONG: 36.732 / -119.7886 CLIENT:URS CorporationCONTACT:Frank GegundeINQUIRY#:3603526.4RESEARCH DATE:05/10/2013

Historical Topographic Map

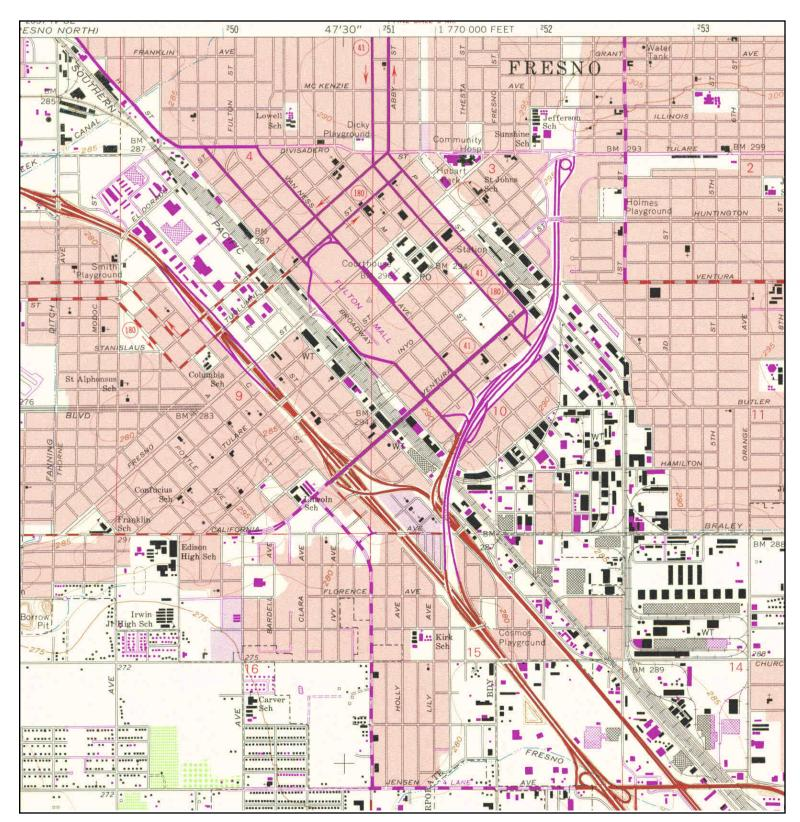


TARGET QU	AD
NAME:	FRESNO SOUTH
MAP YEAR:	
PHOTOREV	SED FROM :1963
SERIES:	7.5
SCALE:	1:24000

Ν

SITE NAME: 46828223T Parking Lot ADDRESS: 829 Fulton Street Fulton Mall Fresno, CA 93721 LAT/LONG: 36.732 / -119.7886 CLIENT:URS CorporationCONTACT:Frank GegundeINQUIRY#:3603526.4RESEARCH DATE:05/10/2013

Historical Topographic Map



TARGET QUADNAME:FRESNO SOUTHMAP YEAR:1981PHOTOREVISED FROM :1963SERIES:7.5SCALE:1:24000

Ν

SITE NAME: 46828223T Parking Lot ADDRESS: 829 Fulton Street Fulton Mall Fresno, CA 93721 LAT/LONG: 36.732 / -119.7886 CLIENT: URS Corporation CONTACT: Frank Gegunde INQUIRY#: 3603526.4 RESEARCH DATE: 05/10/2013

APPENDIX F SANBORN FIRE INSURANCE MAPS

46828223T Parking Lot

829 Fulton Street Fulton Mall Fresno, CA 93721

Inquiry Number: 3603526.3 May 10, 2013

Certified Sanborn® Map Report



440 Wheelers Farms Road Milford, CT 06461 800.352.0050 www.edrnet.com

Certified Sanborn® Map Report

Site Name:
46828223T Parking Lot
829 Fulton Street Fulton Mall
Fresno, CA 93721

EDR Inquiry # 3603526.3

Client Name:

URS Corporation 30 River Park Place West, Fresno, CA 93720

Contact: Frank Gegunde



EDR[®] Environmental Data Resources Inc

The complete Sanborn Library collection has been searched by EDR, and fire insurance maps covering the target property location provided by URS Corporation were identified for the years listed below. The certified Sanborn Library search results in this report can be authenticated by visiting www.edrnet.com/sanborn and entering the certification number. Only Environmental Data Resources Inc. (EDR) is authorized to grant rights for commercial reproduction of maps by Sanborn Library LLC, the copyright holder for the collection.

Certified Sanborn Results:

Site Name:	46828223T Parking Lot
Address:	829 Fulton Street Fulton Mall
City, State, Zip:	Fresno, CA 93721
Cross Street:	
P.O. #	18715320.30000
Project:	EPA Brownfields Assessment
Certification #	6519-4D7F-923D

Maps Provided:

1970	1888
1950	1885
1948	
1918	
1906	
1898	



Sanborn® Library search results Certification # 6519-4D7F-923D

The Sanborn Library includes more than 1.2 million Sanborn fire insurance maps, which track historical property usage in approximately 12,000 American cities and towns. Collections searched:

Library of Congress
 University Publications of America
 EDR Private Collection

The Sanborn Library LLC Since 1866™

Limited Permission To Make Copies

URS Corporation (the client) is permitted to make up to THREE photocopies of this Sanborn Map transmittal and each fire insurance map accompanying this report solely for the limited use of its customer. No one other than the client is authorized to make copies. Upon request made directly to an EDR Account Executive, the client may be permitted to make a limited number of additional photocopies. This permission is conditioned upon compliance by the client, its customer and their agents with EDR's copyright policy; a copy of which is available upon request.

Disclaimer - Copyright and Trademark notice

This Report contains certain information obtained from a variety of public and other sources reasonably available to Environmental Data Resources, Inc. It cannot be concluded from this Report that coverage information for the target and surrounding properties does not exist from other sources. NO WARRANTY EXPRESSED OR IMPLIED, IS MADE WHATSOEVER IN CONNECTION WITH THIS REPORT. ENVIRONMENTAL DATA RESOURCES, INC. SPECIFICALLY DISCLAIMS THE MAKING OF ANY SUCH WARRANTIES, INCLUDING WITHOUT LIMITATION, MERCHANTABILITY OR FITNESS FOR A PARTICULAR USE OR PURPOSE. ALL RISK IS ASSUMED BY THE USER. IN NO EVENT SHALL ENVIRONMENTAL DATA RESOURCES, INC. BE LIABLE TO ANYONE, WHETHER ARISING OUT OF ERRORS OR OMISSIONS, NEGLIGENCE, ACCIDENT OR ANY OTHER CAUSE, FOR ANY LOSS OF DAMAGE, INCLUDING, WITHOUT LIMITATION, SPECIAL, INCIDENTAL CONSEQUENTIAL, OR EXEMPLARY DAMAGES. ANY LIABILITY ON THE PART OF ENVIRONMENTAL DATA RESOURCES, INC. IS STRICTLY LIMITED TO A REFUND OF THE AMOUNT PAID FOR THIS REPORT. Purchaser accepts this Report "AS IS". Any analyses, estimates, ratings, environmental risk levels or risk codes provided in this Report are provided for illustrative purposes only, and are not intended to provide, nor should they be interpreted as providing any facts regarding, or prediction or forecast of, any environmental risk for any property. Only a Phase I Environmental Site Assessment performed by an environmental professional can provide information regarding the environmental risk for any property. Additionally, the information provided in this Report is not to be construed as legal advice.

Copyright 2013 by Environmental Data Resources, Inc. All rights reserved. Reproduction in any media or format, in whole or in part, of any report or map of Environmental Data Resources, Inc., or its affiliates, is prohibited without prior written permission.

EDR and its logos (including Sanborn and Sanborn Map) are trademarks of Environmental Data Resources, Inc. or its affiliates. All other trademarks used herein are the property of their respective owners.

Sanborn Sheet Thumbnails

This Certified Sanborn Map Report is based upon the following Sanborn Fire Insurance map sheets.



1970 Source Sheets





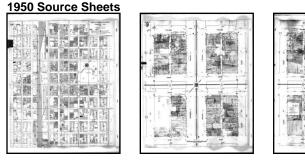


Volume 1, Sheet 9

Volume 1, Sheet 11

Volume 1, Sheet 10

Volume 1, Sheet 10



Volume 1, Sheet 9

Volume 1, Sheet 9

Volume 1, Sheet xxxx

1948 Source Sheets



Volume 1, Sheet xxxx

1918 S	ource	Sheets
tarta.	1 martin	and the second second





Volume 1, Sheet 9



Volume 1, Sheet 11

Volume 1, Sheet 10



Volume 1, Sheet 11



Volume 1, Sheet 10



1906 Source Sheets





iana Tig

-4-5-a 😤


g - 0 - 0 - 0-0

Volume 1, Sheet 43



0.00

Acres B. B.



Volume 1, Sheet 44

100

Volume 1, Sheet 33

Volume 1, Sheet 45

1898 Source Sheets

Volume 1, Sheet 27



Volume 1, Sheet 7

61 54

Ы

1888 Source Sheets

Volume 1, Sheet 4





-


Volume 1, Sheet 4

Volume 1, Sheet 13

1885 Source Sheets




Volume 1, Sheet 3

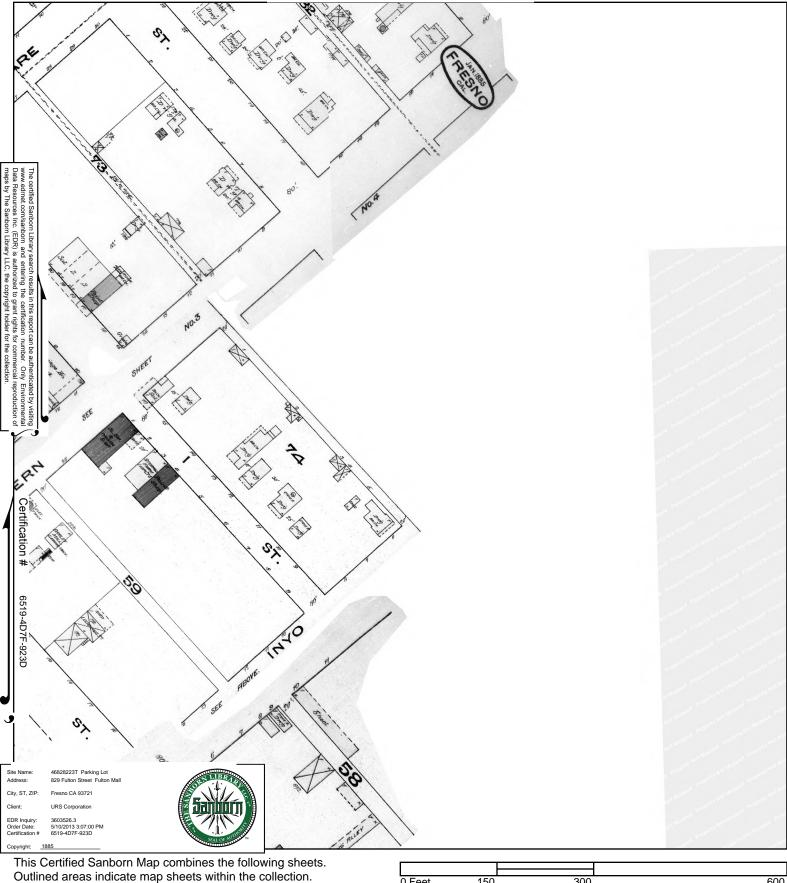




Volume 1, Sheet 3

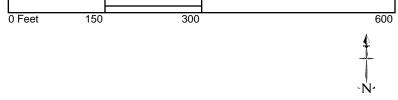


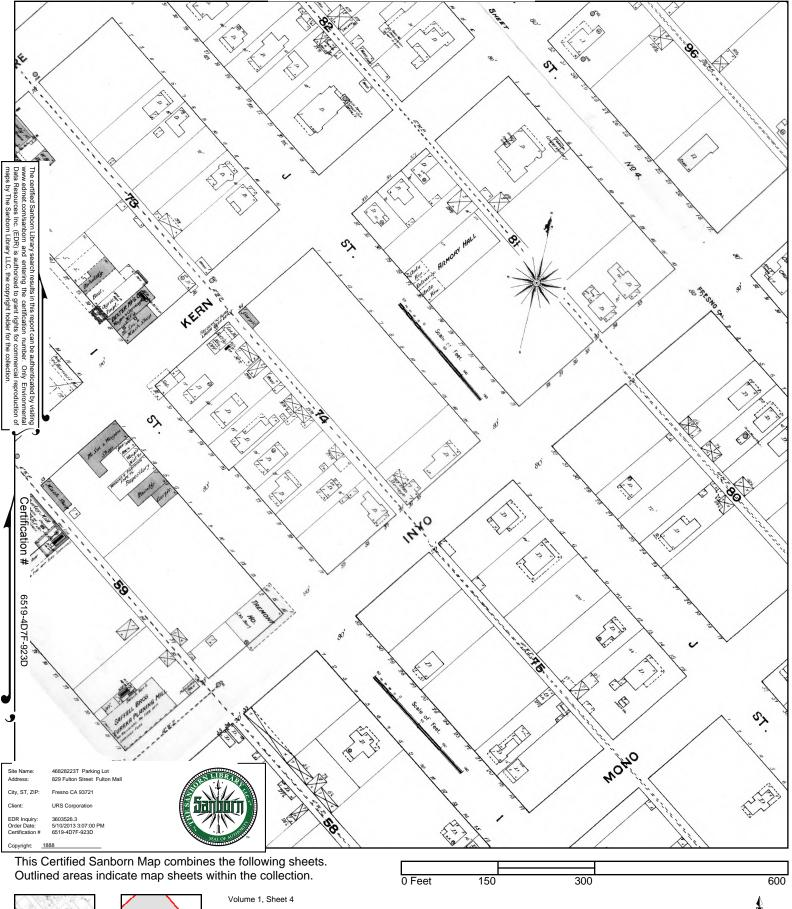
Volume 1, Sheet 4





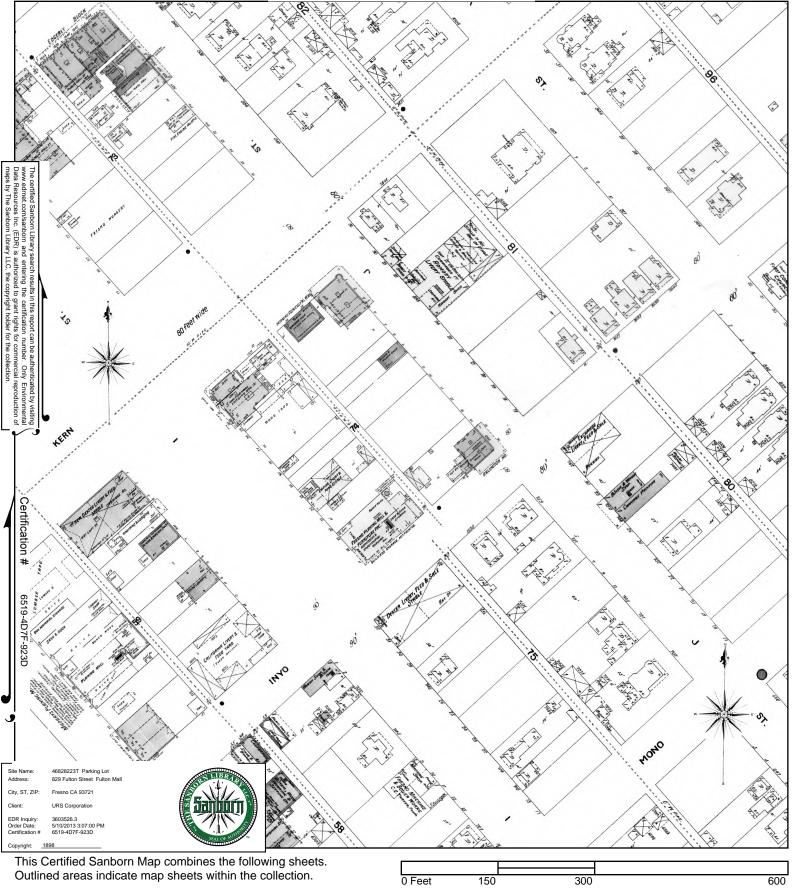
Volume 1, Sheet 3 Volume 1, Sheet 4 Volume 1, Sheet 3 Volume 1, Sheet 4





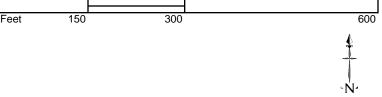


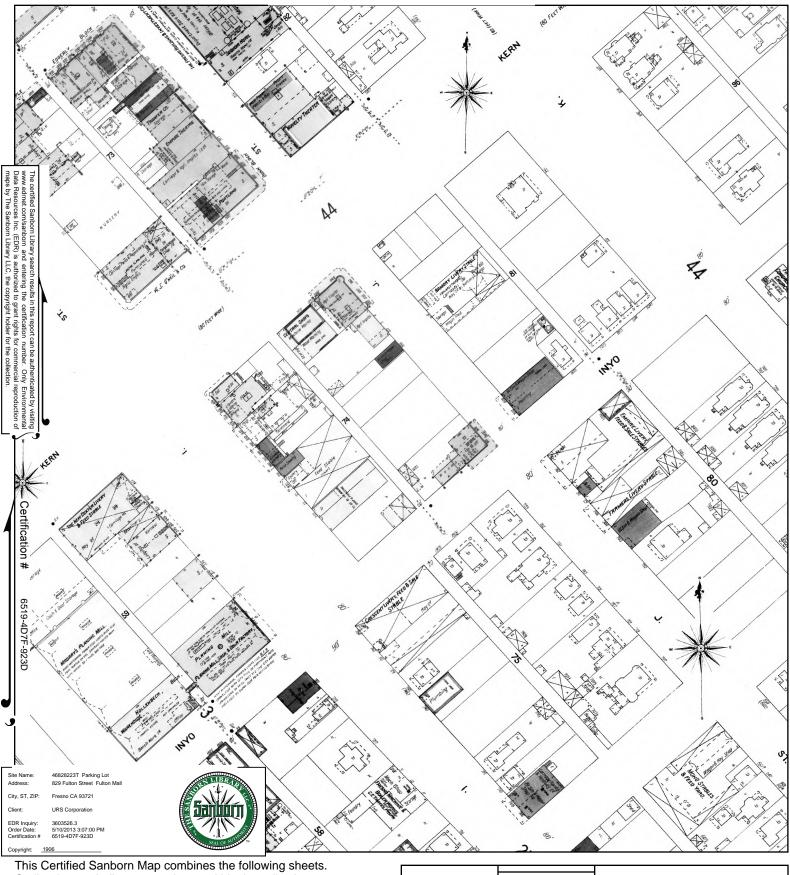


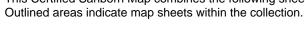




Volume 1, Sheet 4 Volume 1, Sheet 7 Volume 1, Sheet 33



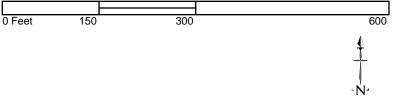












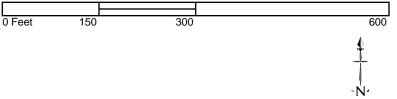


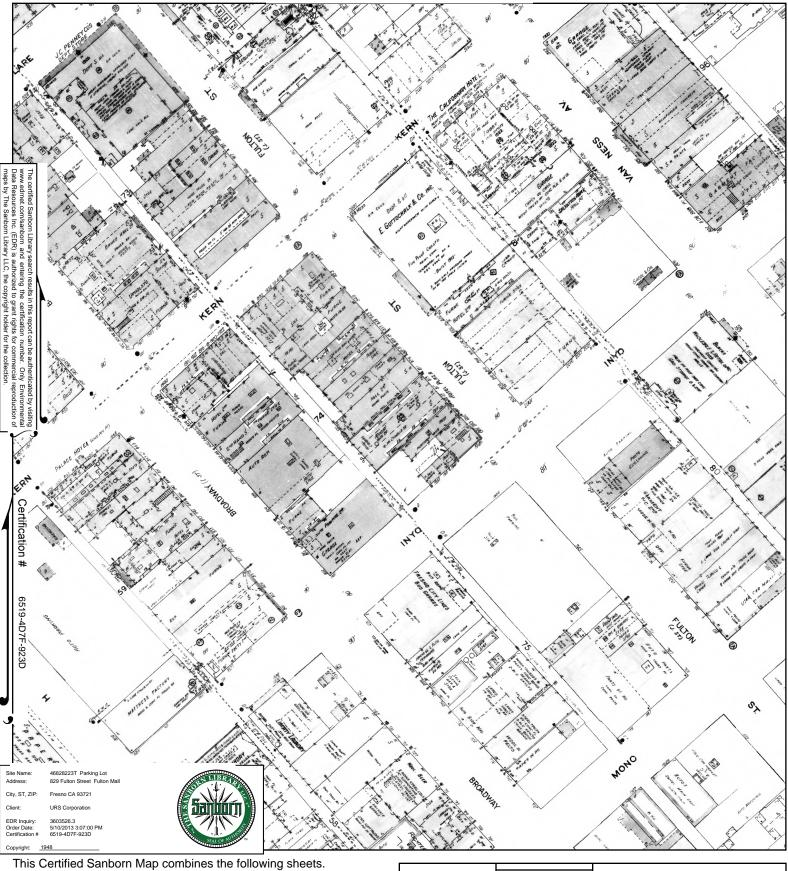
This Certified Sanborn Map combines the following sheets Outlined areas indicate map sheets within the collection.





Volume 1, Sheet xxxx Volume 1, Sheet 9 Volume 1, Sheet 10 Volume 1, Sheet 11



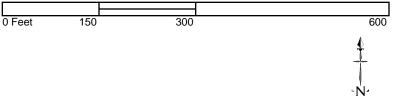


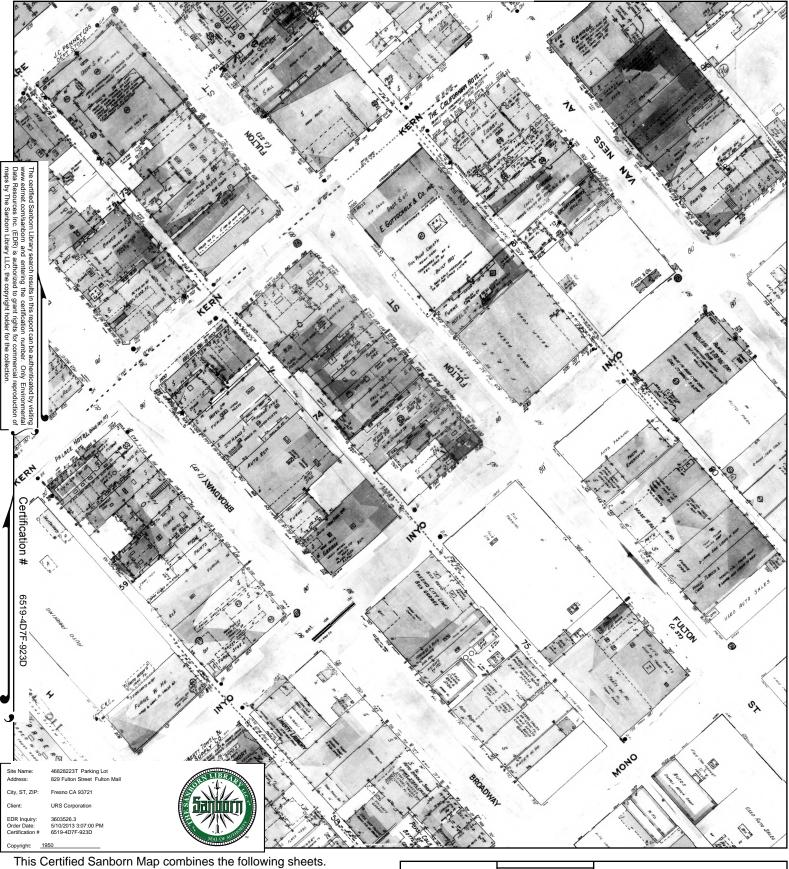
Outlined areas indicate map sheets within the collection.





Volume 1, Sheet xxxx Volume 1, Sheet 9 Volume 1, Sheet 11 Volume 1, Sheet 10



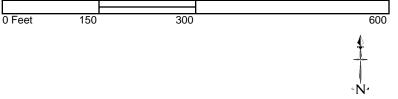


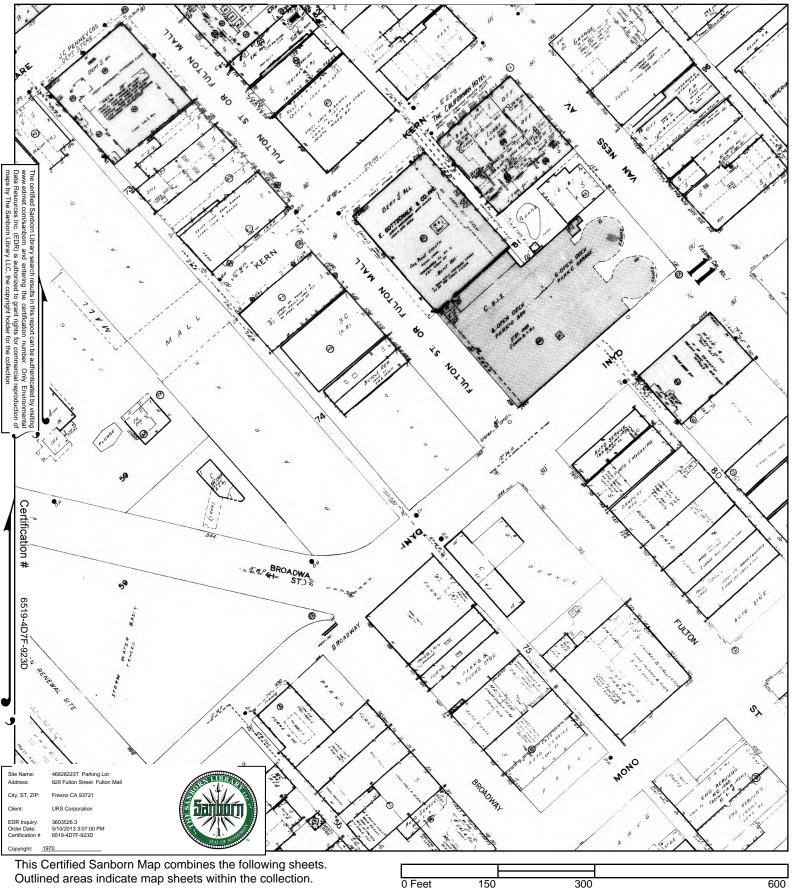
This Certified Sanborn Map combines the following sheets Outlined areas indicate map sheets within the collection.





Volume 1, Sheet xxxx Volume 1, Sheet 9 Volume 1, Sheet 10 Volume 1, Sheet 11









Volume 1, Sheet 9 Volume 1, Sheet 11 Volume 1, Sheet 10


APPENDIX G CITY DIRECTORY ABSTRACT

46828223T Parking Lot

829 Fulton Mall Fresno, CA 93721

Inquiry Number: 3603526.6 May 10, 2013

The EDR-City Directory Abstract



440 Wheelers Farms Road Milford, CT 06461 800.352.0050 www.edrnet.com

TABLE OF CONTENTS

SECTION

Executive Summary

Findings

Thank you for your business. Please contact EDR at 1-800-352-0050 with any questions or comments.

Disclaimer - Copyright and Trademark Notice

This Report contains certain information obtained from a variety of public and other sources reasonably available to Environmental Data Resources, Inc. It cannot be concluded from this Report that coverage information for the target and surrounding properties does not exist from other sources. NO WARRANTY EXPRESSED OR IMPLIED, IS MADE WHATSOEVER IN CONNECTION WITH THIS REPORT. ENVIRONMENTAL DATA RESOURCES, INC. SPECIFICALLY DISCLAIMS THE MAKING OF ANY SUCH WARRANTIES, INCLUDING WITHOUT LIMITATION, MERCHANTABILITY OR FITNESS FOR A PARTICULAR USE OR PURPOSE. ALL RISK IS ASSUMED BY THE USER. IN NO EVENT SHALL ENVIRONMENTAL DATA RESOURCES, INC. BE LIABLE TO ANYONE, WHETHER ARISING OUT OF ERRORS OR OMISSIONS, NEGLIGENCE, ACCIDENT OR ANY OTHER CAUSE, FOR ANY LOSS OR DAMAGE, INCLUDING, WITHOUT LIMITATION, SPECIAL, INCIDENTAL, CONSEQUENTIAL, OR EXEMPLARY DAMAGES. ANY LIABILITY ON THE PART OF ENVIRONMENTAL DATA RESOURCES, INC. IS STRICTLY LIMITED TO A REFUND OF THE AMOUNT PAID FOR THIS REPORT. Purchaser accepts this Report "AS IS". Any analyses, estimates, ratings, environmental risk levels or risk codes provided in this Report are provided for illustrative purposes only, and are not intended to provide, nor should they be interpreted as providing any facts regarding, or prediction orforecast of, any environmental risk for any property. Only a Phase I Environmental Site Assessment performed by an environmental professional can provide information regarding the environmental risk for any property. Additionally, the information provided in this Report is not to be construed as legal advice.

Copyright 2013 by Environmental Data Resources, Inc. All rights reserved. Reproduction in any media or format, in whole or in part, of any report or map of Environmental Data Resources, Inc. or its affiliates is prohibited without prior written permission.

EDR and its logos (including Sanborn and Sanborn Map) are trademarks of Environmental Data Resources, Inc. or its affiliates. All other trademarks used herein are the property of their respective owners.

EXECUTIVE SUMMARY

DESCRIPTION

Environmental Data Resources, Inc.'s (EDR) City Directory Abstract is a screening tool designed to assist environmental professionals in evaluating potential liability on a target property resulting from past activities. EDR's City Directory Abstract includes a search and abstract of available city directory data. For each address, the directory lists the name of the corresponding occupant at five year intervals.

Business directories including city, cross reference and telephone directories were reviewed, if available, at approximately five year intervals for the years spanning 1922 through 2012. This report compiles information gathered in this review by geocoding the latitude and longitude of properties identified and gathering information about properties within 660 feet of the target property.

A summary of the information obtained is provided in the text of this report.

RESEARCH SUMMARY

The following research sources were consulted in the preparation of this report. An "X" indicates where information was identified in the source and provided in this report.

<u>Year</u>	<u>Source</u>	<u>TP</u>	<u>Adjoining</u>	<u>Text Abstract</u>	Source Image
2012	Cole Information Services	Х	Х	Х	-
2007	Cole Information Services	Х	Х	Х	-
2002	R.L. Polk & Co Publishers	-	Х	Х	-
1996	R.L. Polk & Co Publishers	-	Х	Х	-
1990	R.L. Polk & Co Publishers	Х	Х	Х	-
1986	R.L. Polk & Co Publishers	Х	Х	Х	-
1980	R.L. Polk & Co Publishers	Х	Х	Х	-
1975	R.L. Polk & Co Publishers	Х	Х	Х	-
1970	R.L. Polk & Co Publisher	Х	Х	Х	-
1965	R.L. Polk & Co Publisher	Х	Х	Х	-
1962	Pacific Telephone	Х	Х	Х	-
1958	R.L. Polk & Co Publishers	-	Х	Х	-
1952	R.L. Polk & Co Publishers	-	Х	Х	-
1947	R.L. Polk & Co Publishers	-	Х	Х	-
1942	R.L. Polk & Co Publishers	-	Х	Х	-
1937	R.L. Polk & Co Publishers	-	Х	Х	-
1932	R.L. Polk & Co Publishers	Х	Х	Х	-
1927	R.L. Polk & Co Publishers	Х	Х	Х	-
1922	Polk: Husted Directory Co.	-	Х	Х	-

EXECUTIVE SUMMARY

MAP INFORMATION

The Overview Map provides information on nearby property parcel boundaries. Properties on this map that were selected for research are listed below the map.



SELECTED ADDRESSES

The following addresses were selected by the client. Detailed findings are contained in the findings section. An "X" indicates where information was identified.

Address	<u>Type</u>	<u>Findings</u>
829 Fulton Mall	Map ID: 1	х
860 FULTON MALL	Map ID: 11	х
748 BROADWAY ST	Map ID: 12	х
746 BROADWAY ST	Map ID: 13	х
845 FULTON MALL	Map ID: 4	х
745 FULTON ST	Map ID: 6	х
758 BROADWAY ST	Map ID: 7	Х

TARGET PROPERTY INFORMATION

ADDRESS

829 Fulton Mall Fresno, CA 93721

FINDINGS DETAIL

Target Property research detail.

829 Fulton Mall

829 Fulton Mall

<u>Year</u>	<u>Uses</u>	<u>Source</u>
1990	Tops Fashions clothing	R.L. Polk & Co Publishers
1986	Broadway Cyclery bicycles	R.L. Polk & Co Publishers
1980	Broadway Cyclery bicycles	R.L. Polk & Co Publishers
1975	Broadway Cyclery bicycles	R.L. Polk & Co Publishers
1970	Broadway Cyclery bicycles	R.L. Polk & Co Publisher
1965	BROADWAY CYCLERY BICYCLES RET	R.L. Polk & Co Publisher
1962	Vacant	Pacific Telephone
1932	Agency	R.L. Polk & Co Publishers
	Railway Express	R.L. Polk & Co Publishers
1927	American Rail	R.L. Polk & Co Publishers
	way Express Co	R.L. Polk & Co Publishers

FULTON

829 FULTON

<u>Year</u>	<u>Uses</u>	<u>Source</u>
1962	Vacant	Pacific Telephone
1932	Agency	R.L. Polk & Co Publishers
	Railway Express	R.L. Polk & Co Publishers
1927	American Rail	R.L. Polk & Co Publishers
	way Express Co	R.L. Polk & Co Publishers

FULTON MALL

829 FULTON MALL

<u>Year</u>	<u>Uses</u>	<u>Source</u>
2012	EL CABALLERO	Cole Information Services

<u>Year</u><u>Uses</u>

2007 2 HERMANOS

<u>Source</u>

Cole Information Services

FULTON ST

829 FULTON ST

<u>Year</u>	<u>Uses</u>	<u>Source</u>
1990	Tops Fashions clothing	R.L. Polk & Co Publishers
1986	Broadway Cyclery bicycles	R.L. Polk & Co Publishers
1980	Broadway Cyclery bicycles	R.L. Polk & Co Publishers
1975	Broadway Cyclery bicycles	R.L. Polk & Co Publishers
1970	Broadway Cyclery bicycles	R.L. Polk & Co Publisher
1965	BROADWAY CYCLERY BICYCLES RET	R.L. Polk & Co Publisher

ADJOINING PROPERTY DETAIL

The following Adjoining Property addresses were researched for this report. Detailed findings are provided for each address.

BROADWAY

722 BROADWAY

<u>Year</u>	<u>Uses</u>
1952	Automotive Parts & Machine Shop Co
1947	Broadway Garage
1942	Herman & Todresic wool
1937	plumb supp
	Herman & Todresic
1927	Herman & Todresie

727 BROADWAY

<u>Year</u>	<u>Uses</u>	<u>Source</u>
1952	Vacant	R.L. Polk & Co Publishers
1947	Vacant	R.L. Polk & Co Publishers
1942	Frisco Rooms	R.L. Polk & Co Publishers
	Morrow Mary	R.L. Polk & Co Publishers
1937	Broadway Hotel	R.L. Polk & Co Publishers
	Benson June Mrs	R.L. Polk & Co Publishers
1927	Lawrence Belle Mrs	R.L. Polk & Co Publishers
	Broadway Rooms	R.L. Polk & Co Publishers

729 BROADWAY

<u>Year</u>	<u>Uses</u>
1952	Baskin S L auto parts
1947	Baskin Auto Parts
1942	Prestons Auto Salvage
1937	Preston G Z auto wrecker
1927	Auto Salvage & Supp

732 BROADWAY

<u>Year</u>	<u>Uses</u>	<u>Source</u>
1927	Pierini F V batteries	R.L. Polk & Co Publishers

Source

R.L. Polk & Co Publishers
R.L. Polk & Co Publishers

R.L. Polk & Co Publishers
R.L. Polk & Co Publishers

<u>Source</u>

R.L. Polk & Co Publishers R.L. Polk & Co Publishers

740 BROADWAY

<u>Year</u>	<u>Uses</u>
1952	Melchor K A radiator repr
1947	Standard Bag & Burlap Co
1942	Samuels Jack junk
1937	Vartanian Aram auto repr
1927	Vacant

745 BROADWAY

<u>Year</u>	<u>Uses</u>	<u>Source</u>
1952	City Vulcanizing Co	R.L. Polk
	Nahigian G G	R.L. Polk
1947	City Vulcanizing Co	R.L. Polk
1942	City Vulcanizing Co	R.L. Polk
1937	Misakian Jacob auto repr	R.L. Polk
	City Vulcanizing Co	R.L. Polk
1927	Jaffe Wm tires	R.L. Polk

755 BROADWAY

<u>Year</u>	<u>Uses</u>	<u>Source</u>
1952	Benedict W R gas sta	R.L. Polk & Co Publishers

759 BROADWAY

<u>Year</u>	<u>Uses</u>
1927	Shell Co of Cal gas

761 BROADWAY

<u>Year</u>	<u>Uses</u>
1947	Peracchi J D gas sta
1942	Inyo intersects
	Cornelius W H gas sta
1937	Inyo intersects
	Koobation Chas gas sta

BROADWAY ST

716 BROADWAY ST

<u>Year</u>	<u>Uses</u>
2012	PEP BOYS AUTO
2007	PEP BOYS MANNY MOE & JACK

Source

R.L. Polk & Co Publishers
R.L. Polk & Co Publishers

Source

R.L. Polk & Co Publishers
R.L. Polk & Co Publishers

<u>Source</u> R.L. Polk & Co Publishers

<u>Source</u>

R.L. Polk & Co Publishers R.L. Polk & Co Publishers

<u>Source</u>

Cole Information Services Cole Information Services

718 BROADWAY ST

<u>Year</u>	<u>Uses</u>
1990	Vacant
1986	Jugarkis Gao

719 BROADWAY ST

<u>Year</u>	<u>Uses</u>	<u>Source</u>
1990	Kerner Christine	R.L. Polk & Co I
1986	No Return	R.L. Polk & Co I
1980	Vacant	R.L. Polk & Co I
1975	Kay Kent	R.L. Polk & Co I
1970	Bates Walter W	R.L. Polk & Co I
1965	NO RETURN	R.L. Polk & Co I

720 BROADWAY ST

<u>Year</u>	<u>Uses</u>
1990	Weldon Warren
1986	ANystrom Clarence

721 BROADWAY ST

<u>Year</u>	<u>Uses</u>
2012	POOL TABLES R US
2007	CLEAN UP MAN TATTOOING
	POOL TABLES R US
1990	Stamps Louise
	Indy Auto Stores auto parts
1986	Poole Gloria I
	Indy Auto Stores auto parts
1980	Cal Auto Stores
1975	Cal Auto Stores
1970	Lucky Auto Supply
1965	LUCKY AUTO SUPPLY CO
1962	Pops Auto Sup Co
1958	Pops Auto Sup Co

722 BROADWAY ST

<u>Year</u>	<u>Uses</u>	Source
1990	Vacant	R.L. Po
1986	Baldwin Clarence	R.L. Po
1980	No Return	R.L. Po
1975	No Return	R.L. Po

<u>Source</u>

R.L. Polk & Co Publishers R.L. Polk & Co Publishers

R.L.	Polk	&	Со	Publishers
R.L.	Polk	&	Co	Publishers
R.L.	Polk	&	Co	Publishers
R.L.	Polk	&	Co	Publishers
R.L.	Polk	&	Co	Publisher
R.L.	Polk	&	Со	Publisher

Source

R.L. Polk & Co Publishers R.L. Polk & Co Publishers

<u>Source</u>

Cole Information Services Cole Information Services Cole Information Services R.L. Polk & Co Publishers R.L. Polk & Co Publisher R.L. Polk & Co Publisher Pacific Telephone R.L. Polk & Co Publishers

<u>ce</u>

olk & Co Publishers olk & Co Publishers olk & Co Publishers olk & Co Publishers

<u>Year</u>	<u>Uses</u>
1970	Engelskirger Phillip Jr
	Automotive Parts & Machine Shop
1965	AUTOMOTIVE PARTS & MACHINE SHOP
	GRILINE MICHL T
1962	Automotive Parts & Mach Shop
1958	Shop auto repr
	Automotive Parts & Mach

724 BROADWAY ST

<u>Year</u>	<u>Uses</u>	<u>Source</u>
1990	Bosquez June	R.L. Polk & Co Publishers
1986	Bosquez June	R.L. Polk & Co Publishers

726 BROADWAY ST

<u>Year</u>	<u>Uses</u>	<u>Source</u>
1990	Barrios Fells	R.L. Polk & Co Publishers
1986	Gathright Estelle	R.L. Polk & Co Publishers

727 BROADWAY ST

<u>Year</u>	<u>Uses</u>	<u>Source</u>
1922	Harris Mrs Marie	Polk: Husted Directory Co.

728 BROADWAY ST

<u>Year</u>	<u>Uses</u>	<u>Source</u>
1980	Katen Helen	R.L. Polk & Co Publishers
1975	Katen Helen	R.L. Polk & Co Publishers
1970	Katen Helen	R.L. Polk & Co Publisher
1965	KATEN HELEN MRS	R.L. Polk & Co Publisher

729 BROADWAY ST

<u>Year</u>	<u>Uses</u>	<u>So</u>
2012	BASKIN AUTO UPHOLSTERY	Col
2002	BASKINS AUTO SUPPLY UPHOLSTRY auto antique & classic	R.L
1996	BASKINS AUTO SUPPLY	R.L
1990	Baskins Auto Supply auto uphol	R.L
1986	Baskins Auto Supply auto uphol	R.L
1980	Cressey Frances B Mrs	R.L
	Baskins Auto Supply	R.L
1975	Baakins Auto Supply	R.L

Source

R.L. Polk & Co Publisher
R.L. Polk & Co Publisher
R.L. Polk & Co Publisher
R.L. Polk & Co Publisher
Pacific Telephone
R.L. Polk & Co Publishers
R.L. Polk & Co Publishers

ource

le Information Services L. Polk & Co Publishers

L. Polk & Co Publishers L. Polk & Co Publishers L. Polk & Co Publishers L. Polk & Co Publishers L. Polk & Co Publishers L. Polk & Co Publishers

<u>Year</u>	<u>Uses</u>
1975	Cressey Frances B Mrs
1970	Cressey Frances B Mrs
	Baskins Auto Supply
1965	BASKINS AUTO SUPPLY
	CRESSEY FRANCES B MRS
1962	Baskins Auto Sup
1958	Baskins Auto Sup

736 BROADWAY ST

<u>Year</u>	<u>Uses</u>
1980	A One Lock Service
	Bare Henry A
1975	Bare Henry A
1970	Me Murray David G
1965	VACANT

737 BROADWAY ST

<u>Year</u>	<u>Uses</u>	<u>Source</u>
1980	Arakelian Ara	R.L. Polk & Co Publishers
1975	Arakelian Ara	R.L. Polk & Co Publishers
1970	Arakelian Ara	R.L. Polk & Co Publisher
1965	ARAKELIAN ARA a	R.L. Polk & Co Publisher

738 BROADWAY ST

<u>Year</u>	<u>Uses</u>	<u>Source</u>
1970	Santa Fe Barber Shop	R.L. Polk & Co I
1965	SANTA FE BARBER SHOP	R.L. Polk & Co I
1962	Santa Fe Barber Shop	Pacific Telephor
1958	Santa Fe Barber Shop	R.L. Polk & Co I

740 BROADWAY ST

<u>Year</u>	<u>Uses</u>
-------------	-------------

1958 Acme Radiator Co

745 BROADWAY ST

<u>Year</u>	<u>Uses</u>
2002	BROADWAY FURNITURE fumiture dlrs retail
1996	BROADWAY FURNITURE
1990	Broadway Furniture
1986	Vacant

Source

R.L. Polk & Co Publishers R.L. Polk & Co Publisher Pacific Telephone R.L. Polk & Co Publishers

Source

R.L. Polk & Co Publishers R.L. Polk & Co Publishers R.L. Polk & Co Publishers R.L. Polk & Co Publisher R.L. Polk & Co Publisher

Publisher Publisher one Publishers

<u>Source</u>

R.L. Polk & Co Publishers

Source

R.L. Polk & Co Publishers R.L. Polk & Co Publishers R.L. Polk & Co Publishers R.L. Polk & Co Publishers

<u>Year</u><u>Uses</u>

1980	Acme Furniture Co
1970	Acme Furniture Co
1965	ACME FURNITURE CO
1962	Budget Furn
1958	Household Trading Co furn dirs

746 BROADWAY ST

<u>Year</u>	<u>Uses</u>
2012	TIGOASEQUOIA BREWING CO
1996	WHITE TRASH
	MUSEUM GIFT SHOPPE
1990	OBrien Commercial Camera photo studio
	Rear Carmel Saddlery mfrs
1986	Josephines Furniture & Appliances
	Broadway Furniture
1980	Josephine Eddie New & Used Furniture Co
1975	Acme Furniture Co
	Josephine Eddie New & Used Furniture Co
1970	Josephine Eddie New & Used Furniture Co
1965	JCSEPHINE EDDIE NEW & USED FURNITURE CO
1962	Josephine Eddie New & Used Furn
1958	Josephine Eddie Furn Co used
1952	Josephine Eddie furn
1947	Josephine J Furn Co whs
1942	Jermagian S S 2d hd fiun
1937	Jermazian S S 2d hd furn
1927	City Vulcanizing Co

748 BROADWAY ST

<u>Year</u>	<u>Uses</u>
1996	Carmel Saddle 0022 C
	CARMEL SADDLERY
1990	Bucks Auto Supply sls
1986	Carmel Saddlery mfrs
1980	Carmels Saddlery mfrs
1975	Carmels Saddlery mf Rts
1970	Carmels Saddlery mfrs
1962	Carmel Saddlery mfrs

<u>Source</u>

R.L. Polk & Co Publishers
R.L. Polk & Co Publisher
R.L. Polk & Co Publisher
Pacific Telephone
R.L. Polk & Co Publishers

<u>Source</u>

Cole Information Services
R.L. Polk & Co Publishers
R.L. Polk & Co Publisher
R.L. Polk & Co Publisher

Pacific Telephone

R.L. Polk & Co Publishers
R.L. Polk & Co Publishers

Map ID: 12

<u>Source</u>

R.L. Polk & Co Publishers
R.L. Polk & Co Publishers
R.L. Polk & Co Publisher
Pacific Telephone

<u>Year</u> <u>Uses</u>

1958	Carmel Saddlery
1952	Melikian C B harness mfr
1947	Melikian C B harness mkr
1942	Melikian C B harness mkr
1937	Melikian C B harness mkr
1927	Melikian C B harness

755 BROADWAY ST

<u>Year</u>	<u>Uses</u>
1965	LYNCHS SHELL SERVICE
1962	Lynchs Shell Serv
1958	Lynchs Shell Serv

758 BROADWAY ST

<u>Year</u>	<u>Uses</u>	<u>Source</u>
2002	AM VETS THRIFT STORE clothing used	R.L. Polk
1996	AM VETS THRIFT STORE	R.L. Polk
1990	Amvets Thrift Store	R.L. Polk
1986	Amvets Thrift Store	R.L. Polk
1980	V & M American Furniture Co	R.L. Polk
1975	V & Ms American Furniture Co	R.L. Polk
1970	V & Ms American Furniture Co	R.L. Polk
1965	V & MS AMERICAN FURNITURE CO	R.L. Polk
1958	Fresno City Lines Inc	R.L. Polk
1952	Fresno City Lines Inc	R.L. Polk
1947	Fresno City Lines Inc	R.L. Polk
1942	Fresno City Lines Inc	R.L. Polk
1937	Kitchen Boyd Motor Co	R.L. Polk
	autos	R.L. Polk
1927	Tucker Fred autos	R.L. Polk

FULTON

695 FULTON

<u>Year</u>	<u>Uses</u>	<u>Source</u>
1962	S 1 B	Pacific Telephone
	Standard Brands Paint Co	Pacific Telephone
1958	Standard Brands Paint Co	R.L. Polk & Co Publishers

Source

Source

R.L. Polk & Co Publisher Pacific Telephone R.L. Polk & Co Publishers

Map ID: 7

e

lk & Co Publishers lk & Co Publisher lk & Co Publisher lk & Co Publishers lk & Co Publishers

699 FULTON

<u>Year</u>	<u>Uses</u>
1947	Berrys Better Used Cars
1942	Mono intersects
	Berrys Better Used Cars
1937	Mono intersects
	Berry Bernard used cars
1932	Mono intersects
	Hesse C W used cars
1927	Hess C W 2d hd autos

701 FULTON

<u>Year</u><u>Uses</u>

1962	Wilshire Paint Co The
1958	Metz Maurice J archt
	Goodman Sami Co
1952	Goodman Saml Inc auto repr
1947	Goodman Bros Inc trucks
1942	Goodman Bros Inc trucks
1937	trucks
	Goodman Bros Inc
1932	Vacant
1927	Williams H C restr
	Kazanjian Robt bar

702 FULTON

<u>Year</u>	<u>Uses</u>
1962	Vacant
1958	Vacant
1952	Slavich Bros Inc used cars
1947	Slavich Bros Inc autos
1942	Slavich Ralph used cars
	Hartford Accid
	Indem Co
	Hartford Fire Ins Co
1937	Slavich Ralph used cars
	Short Estate
1932	Slavich Ralph used
	autos
	Allyn Arth lawyer

<u>Source</u>

R.L. Polk & Co Publishers
R.L. Polk & Co Publishers

<u>Source</u>

Pacific Telephone
R.L. Polk & Co Publishers

<u>Source</u>

Pacific Telephone
R.L. Polk & Co Publishers

<u>Year</u>	<u>Uses</u>	<u>Source</u>
1932	Aten I P lawyer	R.L. Polk & Co Publishers
1927	change rm	R.L. Polk & Co Publishers
	Strain Thos jr fruit	R.L. Polk & Co Publishers
	shippers rm	R.L. Polk & Co Publishers
	Mc Henry W E real	R.L. Polk & Co Publishers
	est rm	R.L. Polk & Co Publishers
	Milholland W G	R.L. Polk & Co Publishers
	X ray laboratory	R.L. Polk & Co Publishers
	Burdick & Freeland	R.L. Polk & Co Publishers
	acct rm	R.L. Polk & Co Publishers
	Sturtevant A J jr	R.L. Polk & Co Publishers
	fruit shipper rm	R.L. Polk & Co Publishers
	Taylor J L Co fruit	R.L. Polk & Co Publishers
	pkrs rm	R.L. Polk & Co Publishers
	wreckers	R.L. Polk & Co Publishers
	Orphan Bros auto	R.L. Polk & Co Publishers
	National Fruit Ex	R.L. Polk & Co Publishers

703 FULTON

<u>Uses</u>	<u>Source</u>
Lopez T F lawyer rm	R.L. Polk & Co Publis
Kauke Frank lawyer	R.L. Polk & Co Publis
	Lopez T F lawyer rm

704 FULTON

<u>Year</u>	<u>Uses</u>		
1962	Assn appraisal dept		
	Bank of Am Nati Trust & Say		

706 FULTON

<u>Year</u>	<u>Uses</u>
1932	lawyer
	Sorensen Walter

707 FULTON

<u>Year</u>	<u>Uses</u>
1958	Green Bert M Iwyr 4 AD
	Andrews Chester R Iwyr
1937	Andrews C R lawyer
1927	Calif Transit Co

shers shers

<u>Source</u>

Pacific Telephone Pacific Telephone

Source

R.L. Polk & Co Publishers R.L. Polk & Co Publishers

Source

R.L. Polk & Co Publishers R.L. Polk & Co Publishers R.L. Polk & Co Publishers R.L. Polk & Co Publishers

710 FULTON

<u>Year</u>	<u>Uses</u>	<u>Source</u>
1958	Brennan Bernard A lwyr	R.L. Polk & Co Publishers
	Lopez & Hyde Iwyrs	R.L. Polk & Co Publishers
1942	Brown L E & Son	R.L. Polk & Co Publishers
	hides	R.L. Polk & Co Publishers
1937	Lopez T F lawyer	R.L. Polk & Co Publishers
	Savory E C lawyer	R.L. Polk & Co Publishers
1927	mere agcy rm	R.L. Polk & Co Publishers
	Valle Verde Invest	R.L. Polk & Co Publishers
	Snelling Land Co	R.L. Polk & Co Publishers
	Helm G I office	R.L. Polk & Co Publishers
	lands	R.L. Polk & Co Publishers
	Helm Frank M Inc	R.L. Polk & Co Publishers
	Clark Mc Clurg & Co	R.L. Polk & Co Publishers
	lands rm	R.L. Polk & Co Publishers
	Fresno County Land	R.L. Polk & Co Publishers
	Fresno Estate Co	R.L. Polk & Co Publishers
	Helm Co lands	R.L. Polk & Co Publishers
	Bradstreet Co The	R.L. Polk & Co Publishers
	ment Co	R.L. Polk & Co Publishers

711 FULTON

<u>Year</u> <u>Uses</u> 1962 Bank of Am Nati Trust & Sav

	Assn Agri Loan Development AM	
1958	Vacant	
1942	Dun & Bradstreet Inc	
1932	Keystone Finance	

712 FULTON

<u>Year</u>	<u>Uses</u>
1962	Associated Tobacco & Candy Co whol
1958	Associated Tobacco & Candy Co whol
1952	Assoc Tobacco & Candy Co
1947	Assoc Tobacco & Candy Co
1942	Assoc Tobacco & Candy
1937	Fresno Distributing Co
1932	Fresno Tobacco Co
1927	Fresno Tobacco

<u>Source</u>

Pacific Telephone Pacific Telephone R.L. Polk & Co Publishers R.L. Polk & Co Publishers R.L. Polk & Co Publishers

<u>Source</u>

Pacific Telephone R.L. Polk & Co Publishers R.L. Polk & Co Publishers

713 FULTON

<u>Year</u>	<u>Uses</u>	<u>Source</u>
1932	Vacant	R.L. Polk & Co Publishers
1927	Yellow Checker Cab	R.L. Polk & Co Publishers

714 FULTON

<u>Year</u>	<u>Uses</u>	<u>Source</u>
1937	Cantua Co lands	R.L. Polk & Co Publishers
	Clark Anderson & Co	R.L. Polk & Co Publishers
	lands	R.L. Polk & Co Publishers
	Fresno County Land	R.L. Polk & Co Publishers
	Fresno Estate Co	R.L. Polk & Co Publishers
	Walrond Inc lands	R.L. Polk & Co Publishers
	Helm Frank M Inc	R.L. Polk & Co Publishers
	lands	R.L. Polk & Co Publishers
	Valle Verde Inv Co	R.L. Polk & Co Publishers
	lands	R.L. Polk & Co Publishers
	Helm Co lands	R.L. Polk & Co Publishers

715 FULTON

<u>Year</u>	<u>Uses</u>
1958	Helm Co oil shippers
1932	Vacant
	Edwards G R acct
1927	Vacant

717 FULTON

<u>Year</u>	<u>Uses</u>
1958	Vacant
1942	Individual Underwrit
	ing Corp
	Pac Auto Ins Co
1937	Williams F H dental
	labtry
1932	Mattei Bidg Contd
	FULTON FROM Contd
	nity Exchange
	Pacific Auto Indem
	writing Corp auto
	Individual Under

ers rs

<u>Source</u>

R.L. Polk & Co Publishers
R.L. Polk & Co Publishers
R.L. Polk & Co Publishers
R.L. Polk & Co Publishers

<u>Source</u>

R.L. Polk & Co Publishers
R.L. Polk & Co Publishers

<u>Year</u>	<u>Uses</u>
1932	Vacant
1927	Davis R A shoe shine

718 FULTON

<u>Year</u>	<u>Uses</u>
1942	Winkler Elmore law
	Meyers H L lawyer
1932	Lovejoy G R lawyer
	Mountain Pine Sales
	Agcy whol Ibr
1927	Everts Ewing Wild
	& Everts lawyers
	Aten I P lawyer rm
	real est rm
	Thomas Montgomery
	FULTON Cont

719 FULTON

<u>Year</u>	<u>Uses</u>
1962	Margos radios
1958	Armenian Am Radio Hour
	Margos radios ad
1952	Margossian M S mus dlr
1947	Growdon Bros Paper Co whs
1942	Cummings Ernie Mrs restr
1937	Leas S B real est
	Cummings Ernie Mrs restr

720 FULTON

<u>Year</u>	<u>Uses</u>
1962	Western Surgical Sup Co
1958	Helm Building Contd
	FULTON Contd
	Thomas Montgomery real est
	Western Surgical Sup Co
1952	Famous Dept Store whse
1947	Famous Dept Store whs
	Growdon Bros Paper Co whs
1942	SRA Commodity Distr

<u>Source</u>

R.L. Polk & Co Publishers R.L. Polk & Co Publishers

<u>Source</u>

R.L. Polk & Co Publishers

<u>Source</u>

Pacific Telephone R.L. Polk & Co Publishers R.L. Polk & Co Publishers

<u>Source</u>

Pacific Telephone R.L. Polk & Co Publishers R.L. Polk & Co Publishers

<u>Year</u>	<u>Uses</u>
1932	mtlwkrs
	Faris Osborne Co sht
1927	Fresno Sheet Metal
	Fresno Roof & Paint
	roofing
	Faris Osborne Co Inc
	Chase H B acct
	Byron Jackson pumps
	Roofing Co

721 FULTON

<u>Year</u>	<u>Uses</u>
1962	Andys Owl Club card rm
	Owl Barber Shop
1958	Andys card rm
	Owl Barber Shop
1952	Eskender Anthony restr
1947	Growdon Bros Paper Co whs
1942	Warren T E dec
	Penn Mutual Life Ins
1937	Vitaloy Motor Parts Mfg
1932	Vacant
	Penn Mutual Life
	Ins Co
1927	Vacant

722 FULTON

<u>Year</u>	<u>Uses</u>
1932	Mc Guire A R mining
	Mendota Irrigation
	District

723 FULTON

<u>Year</u>	<u>Uses</u>
1962	Boyajian Onnig real est AD
	Torosian Ins Agcy
1958	Torosian Toros M Ins
1952	Nor On Semi Weekly
	Nor On Pub Co

<u>Source</u>

R.L. Polk & Co Publishers
R.L. Polk & Co Publishers

<u>Source</u>

Pacific Telephone Pacific Telephone R.L. Polk & Co Publishers R.L. Polk & Co Publishers

<u>Source</u>

R.L. Polk & Co Publishers R.L. Polk & Co Publishers R.L. Polk & Co Publishers

<u>Source</u>

Pacific Telephone Pacific Telephone R.L. Polk & Co Publishers R.L. Polk & Co Publishers R.L. Polk & Co Publishers

<u>Year</u> <u>Uses</u>

1947	Nor Or Semi Weekly
1942	Nor Or weekly
1937	Nor Or weekly
1932	Nor Or weekly
1927	Nor Or newspaper
	Pac Realty Co

726 FULTON

<u>Year</u>	<u>Uses</u>
1962	Vacant
1958	Investigation Section
	State Dept of Employment
1952	Roxies Furn & Drapery Shop
1947	Agricultural Extension Serv Farm Labor Office

727 FULTON

<u>Year</u>	<u>Uses</u>	<u>Source</u>
1962	Missirlian Leon auto repr	Pacific Telephone
	Fulton Auto Exch used cars	Pacific Telephone
1958	Fulton Auto Exch used cars	R.L. Polk & Co Publisher
	Missirlian L Leon auto repr	R.L. Polk & Co Publisher
1952	Missirlian Leon auto repr	R.L. Polk & Co Publisher
	Missirlian Aram used cars	R.L. Polk & Co Publisher
1947	Missirlian Aram used cars	R.L. Polk & Co Publisher
1942	Missirlian Aram used cars	R.L. Polk & Co Publisher
1937	Johnson Edw used cars	R.L. Polk & Co Publisher

732 FULTON

<u>Year</u>	<u>Uses</u>
1962	Thomas lithograph & Printing Co AM FROM
1958	Thomas L thograph & Printing Co
1952	Thomas Lithograph and Printing Co
1947	Thomas Lithograph and Printing Co
	Fresno Lithograph Co
1942	Graybar Electric Co
1937	Graybar Electric Co whol
1932	Empire Furn Co
1927	Vacant

Source

R.L. Polk & Co Publishers
R.L. Polk & Co Publishers

<u>Source</u>

Pacific Telephone R.L. Polk & Co Publishers R.L. Polk & Co Publishers R.L. Polk & Co Publishers R.L. Polk & Co Publishers

Pacific Telephone
Pacific Telephone
R.L. Polk & Co Publishers

Pacific Telephone
R.L. Polk & Co Publishers

733 FULTON

<u>Year</u>	<u>Uses</u>
1947	Lakovich A R

734 FULTON

<u>Year</u>	<u>Uses</u>
1952	Vacant
1947	Morse & Morse clo mfrs
1942	Vacant
1937	Vacant
1932	Calif
	National Lead Co of
1927	Darrah J F pumps
	Bass Hueter Paint Co

735 FULTON

<u>Year</u>	<u>Uses</u>	<u>Sc</u>
1937	Johnson E J used cars	R.I
	used cars	R.I
	Kitchen Boyd Motor Co	R.I

736 FULTON

<u>Year</u>	<u>Uses</u>
1962	Walter D N & E Co whol rugs
1958	Walter D N & E Co fir coverings
1952	Walter D N & E Co floor coverings
1947	Walter D N & E Co floor coverings

742 FULTON

<u>Year</u>	<u>Uses</u>
1962	Cole Mildred draperies
1958	North American Van Lines
	West Coast Van & Stge am
1952	Gundelfinger & Myers Inc ofc furn
1947	Morse & Morse fcty
1942	Vacant
1937	Prising G W Co dairy supp
1932	Vacant
1927	U S Rubber Co

<u>Source</u>

R.L. Polk & Co Publishers

Source

R.L.	Polk	&	Co	Publishers
R.L.	Polk	&	Co	Publishers
R.L.	Polk	&	Co	Publishers
R.L.	Polk	&	Co	Publishers
R.L.	Polk	&	Co	Publishers
R.L.	Polk	&	Co	Publishers
R.L.	Polk	&	Co	Publishers
R.L.	Polk	&	Co	Publishers

<u>Source</u>

R.L.	Polk &	Co	Publishers
R.L.	Polk &	Co	Publishers
R.L.	Polk &	Со	Publishers

<u>Source</u>

Pacific Telephone R.L. Polk & Co Publishers R.L. Polk & Co Publishers R.L. Polk & Co Publishers

<u>Source</u>

Pacific Telephone R.L. Polk & Co Publishers R.L. Polk & Co Publishers

745 FULTON

<u>Year</u>	<u>Uses</u>
1942	Hammond Michi used cars
1937	Vardeman L S used cars
1932	Vacant
1927	Tucker Fred used

750 FULTON

<u>Year</u>	<u>Uses</u>	
1962	Fresno Photo Engraving Co	
	Kemtron Products Co model rr mfrs	
1958	Kemtron Products Co model	
	rr mfrs	
	Fresno Photo Engraving Co	
1952	Fresno Photo Engraving Co	
1947	Fresno Photo Engraving Co	

752 FULTON

<u>Year</u>	<u>Uses</u>	<u>Source</u>
1962	Dav Is & Hovland Art Studios	Pacific T
	adv AM 6 S	Pacific 1
	Scott Drafting Serv AD	Pacific 1
1958	Davis Cliff Adv Art & Produc tion	R.L. Pol
	Scott Drafting Serv ad	R.L. Pol
1952	Franklin & Simpson archts	R.L. Pol
	Scott E E drftsmn	R.L. Pol
1947	Kegler H L eng	R.L. Pol
	Scott H L adv agcy	R.L. Pol
	Simpson Alastair archt	R.L. Pol
	Stuart R L coml artist	R.L. Pol
	Thrush J E coml artist	R.L. Pol

760 FULTON

<u>Year</u>	<u>Uses</u>
1962	Fulton & Inyo Parking Lot
1958	Merchants Auto Park
1952	Martin & Fenn auto park
1947	Martin & Fenn auto pk
1942	Morris M J jr used cars
1937	Morris M J jr used cars

Source

R.L. Polk & Co Publishers R.L. Polk & Co Publishers R.L. Polk & Co Publishers R.L. Polk & Co Publishers

Source

Pacific Telephone		
Pacific Telephone		
R.L. Polk & Co Publishers		
R.L. Polk & Co Publishers		
R.L. Polk & Co Publishers		
R.L. Polk & Co Publishers		
R.L. Polk & Co Publishers		

e

Telephone Telephone Telephone olk & Co Publishers olk & Co Publishers

Source

Pacific Telephone R.L. Polk & Co Publishers R.L. Polk & Co Publishers

762 FULTON

<u>Year</u>	<u>Uses</u>	<u>Source</u>
1932	Tucker Fred auto loans	R.L. Polk & Co Publishers
763 FULTON		
<u>Year</u>	<u>Uses</u>	<u>Source</u>
1040		D L Delle 9 Ca Dublishara

1942	Deutsch F S used cars	R.L. Polk & Co Publishers
	Inyo intersects	R.L. Polk & Co Publishers
1937	Deutsch F S used cars	R.L. Polk & Co Publishers
	Inyo intersects	R.L. Polk & Co Publishers
1932	Inyo intersects	R.L. Polk & Co Publishers
	Deutsch F S used autos	R.L. Polk & Co Publishers
1927	Deutsch F S 2d hd	R.L. Polk & Co Publishers
	autos	R.L. Polk & Co Publishers

801 FULTON

<u>Year</u>	<u>Uses</u>	<u>Source</u>
1962	a Vacant	Pacific Telephone
	b Plaza Barber Shop	Pacific Telephone
1958	Zadigian Krikor real est	R.L. Polk & Co Publishers
	b Plaza Barber Shop	R.L. Polk & Co Publishers
	Price JC lwyr	R.L. Polk & Co Publishers
	Van Ryn John C Iwyr	R.L. Polk & Co Publishers
	Wild Christensen Barnard	R.L. Polk & Co Publishers
	Wild lwyrs am	R.L. Polk & Co Publishers
1952	Vacant	R.L. Polk & Co Publishers
	Hampartzoomian K M barber	R.L. Polk & Co Publishers
1947	Borba A P liquors	R.L. Polk & Co Publishers
	Hampartzoomian K M barber	R.L. Polk & Co Publishers
1942	Hampartzoomian K M bar	R.L. Polk & Co Publishers
	Freeland & Giffen	R.L. Polk & Co Publishers
	accts	R.L. Polk & Co Publishers
1937	Everts Ewing	R.L. Polk & Co Publishers
	Wild & Everts law	R.L. Polk & Co Publishers
	Wild Everts & Carl	R.L. Polk & Co Publishers
	son lawyers	R.L. Polk & Co Publishers
	Hampartzoomian K M bar	R.L. Polk & Co Publishers
	Burdick & Freeland	R.L. Polk & Co Publishers
	accts	R.L. Polk & Co Publishers
	Conrad Bruce & Co	R.L. Polk & Co Publishers

<u>Year</u>	<u>Uses</u>	<u>Source</u>
1937	inv sec	R.L. Polk & Co Publishers
	Skoegard Mildred D	R.L. Polk & Co Publishers
	notary public	R.L. Polk & Co Publishers
1932	Avakian A S gro	R.L. Polk & Co Publishers
	Burdick & Freeland	R.L. Polk & Co Publishers
	accts	R.L. Polk & Co Publishers
	FULTON FROM Contd	R.L. Polk & Co Publishers
	Reece R E phys	R.L. Polk & Co Publishers
1927	Avakian A S gro and	R.L. Polk & Co Publishers
	meats	R.L. Polk & Co Publishers
	Fidelity Warehouse	R.L. Polk & Co Publishers
	Corp rm	R.L. Polk & Co Publishers
	Pac National Agricul	R.L. Polk & Co Publishers
	tural Credit Corp	R.L. Polk & Co Publishers
	Baruch Fred jr law	R.L. Polk & Co Publishers
	yer rm	R.L. Polk & Co Publishers
	George A A lawyer	R.L. Polk & Co Publishers
	Hawson Henry law	R.L. Polk & Co Publishers
	Minard C R lawyer	R.L. Polk & Co Publishers
	Huntington Lake Ho	R.L. Polk & Co Publishers
	tel Co rm	R.L. Polk & Co Publishers
	San Joaquin & East	R.L. Polk & Co Publishers
	ern Railroad Co rm	R.L. Polk & Co Publishers

802 FULTON

<u>Year</u>	<u>Uses</u>
1962	Fulton & Inyo Parking lot
1958	Kirkwood Furn Co
	Temporary Ofc Serv emp agcy
	Security Bank Bidg Contd
	Independant Disposal Co
1952	Kirkwood Reynold furn
1947	Kirkwood Rey furn
1942	Baruch Fred jr law
	Barstow J T lawyer
	Goodfellow A W ofc
	Eastwood Harry real
	Cory B H lawyer
	Cline Piano Co

<u>Source</u>

Pacific Telephone R.L. Polk & Co Publishers R.L. Polk & Co Publishers

Year Uses

1932	Barstow J T law
	Sturtevant A J jr
	Vacant
	fruit pkr

803 FULTON

<u>Year</u>	<u>Uses</u>
1962	Vacant
1958	Vacant
1952	Dzerigian Paul
	Arlington Hotel
1947	Arlington Hotel
1942	Arlington Hotel
	Cummings A R
1937	Arlington Hotel
	Cummings A R
	Kagan V M dentist
1932	Barbour Edw den
	Arlington Hotel
	Cochran J H
1927	Arlinton Hotel
	Barnett L L

804 FULTON

<u>Year</u>	<u>Uses</u>
1962	Lerrigo Thuesen & Thompson Iwyrs
1958	Lerrigo Thuesen Thompson
	Tihompson lwyrs
1942	Wallace I S Mrs os
	Aaronson J A ostec
1937	Wallace I S Mrs osteo
	Aaronson J A osteo
1932	tural Credit Corp
	Pac Natl Agricul
	Aaronson J A osteo
	PWallace Iva S os
	Fidelity Warehouse

<u>Source</u>

R.L. Polk & Co Publishers R.L. Polk & Co Publishers

Source

Pacific Telephone		
R.L. Polk & Co Publishers		
R.L. Polk & Co Publishers		
R.L. Polk & Co Publishers		
R.L. Polk & Co Publishers		
R.L. Polk & Co Publishers		
R.L. Polk & Co Publishers		
R.L. Polk & Co Publishers		
R.L. Polk & Co Publishers		
R.L. Polk & Co Publishers		
R.L. Polk & Co Publishers		
R.L. Polk & Co Publishers		
R.L. Polk & Co Publishers		
R.L. Polk & Co Publishers		
R.L. Polk & Co Publishers		

Pacific Telephone
R.L. Polk & Co Publishers

805 FULTON

<u>Year</u>	<u>Uses</u>	<u>Source</u>
1962	Erivan Club restr	Pacific Telephone
1958	Giragosian Martin cigars	R.L. Polk & Co Publishers
	Erivan Club card room	R.L. Polk & Co Publishers
	Vacant	R.L. Polk & Co Publishers
1952	Vartanian Antranic cigars	R.L. Polk & Co Publishers
1947	Hagopian Aram cigars	R.L. Polk & Co Publishers
1942	Hagopian Aram cigars	R.L. Polk & Co Publishers
	Dahlberg J W ins	R.L. Polk & Co Publishers
	Hickey K J ins	R.L. Polk & Co Publishers
	Oliver Dean ins	R.L. Polk & Co Publishers
	Reiss J H ins	R.L. Polk & Co Publishers
	Ross C H & Son ins	R.L. Polk & Co Publishers
	Travelers Ins Co	R.L. Polk & Co Publishers
1937	Collins Adam locksmith	R.L. Polk & Co Publishers
	Hagopian Aram cigars	R.L. Polk & Co Publishers
	Kylberg B L ins adj	R.L. Polk & Co Publishers
	Aten U R ins	R.L. Polk & Co Publishers
	Reiss J H ins	R.L. Polk & Co Publishers
	Ross C H & Son ins	R.L. Polk & Co Publishers
	Travelers Ins Co	R.L. Polk & Co Publishers
1932	Martin Thos restr	R.L. Polk & Co Publishers
	Baruch Fred jr	R.L. Polk & Co Publishers
	lawyer	R.L. Polk & Co Publishers
	Hawson Henry law	R.L. Polk & Co Publishers
1927	Martin Roy restr	R.L. Polk & Co Publishers

806 FULTON

<u>Year</u>	<u>Uses</u>
1942	inv sec
	Davis Skaggs & Co
1927	Vacant

807 FULTON

<u>Year</u>	<u>Uses</u>
1962	Mayling Cafe
1958	Mayling Cafe
1952	Chu Kenneth restr
1947	Bier A F restr

<u>Source</u>

R.L. Polk & Co Publishers R.L. Polk & Co Publishers R.L. Polk & Co Publishers

<u>Source</u>

Pacific Telephone R.L. Polk & Co Publishers R.L. Polk & Co Publishers R.L. Polk & Co Publishers

<u>Year</u>	<u>Uses</u>
1942	New Cairo Cafe
1932	Mahakian Kevork bar
1927	ing mach
	Washer Wilson wash

808 FULTON

<u>Year</u>	<u>Uses</u>	<u>Sour</u>
1947	Vacant	R.L. F
1942	Interstate Utilities Corp	R.L. F
1937	Takakjian Masiob novelties	R.L. F
1932	graph Co	R.L. F
	Schmidt Litho	R.L. F
	Vacant	R.L. F
1927	Sou Cal Edison Co	R.L. F
	Powers Lucius lawyer	R.L. F
	Rowe C L lawyer	R.L. F
	Miller & Lux lands	R.L. F
	Thompson Georgia E	R.L. F
	phys rm	R.L. F
	Newhouse Alphonse	R.L. F
	Federal Fruit Dis	R.L. F
	tributors rm	R.L. F
	Stewart Fruit Co rm	R.L. F
	real est rm	R.L. F
	1947 1942 1937 1932	1947Vacant1947Vacant1942Interstate Utilities Corp1937Takakjian Masiob novelties1932graph CoSchmidt LithoVacant1927Sou Cal Edison CoPowers Lucius lawyerRowe C L lawyerMiller & Lux landsThompson Georgia Ephys rmNewhouse AlphonseFederal Fruit Distributors rmStewart Fruit Co rm

809 FULTON

<u>Year</u>	<u>Uses</u>	<u>Source</u>
1942	Prudential Ins Co	R.L. Polk
	Street Continued	R.L. Polk
1937	Prudential Ins Co	R.L. Polk
	Papazian Satrak restr	R.L. Polk
	Roberson T C pub	R.L. Polk
1932	Street Continued	R.L. Polk
	yardists Assn	R.L. Polk
	Papazian Satrak cigars	R.L. Polk
	California Vine	R.L. Polk

<u>Source</u>

R.L. Polk & Co Publishers
R.L. Polk & Co Publishers
R.L. Polk & Co Publishers
R.L. Polk & Co Publishers

R.L. Polk & Co Publishers
R.L. Polk & Co Publishers

R.L. Polk & Co Publishers
R.L. Polk & Co Publishers

810 FULTON

<u>Year</u>	<u>Uses</u>	<u>Source</u>
1947	Vacant	R.L. Polk & Co Publishers
1942	Vacant	R.L. Polk & Co Publishers
1937	Patigian A K 2d hd furn	R.L. Polk & Co Publishers
	City Attorney	R.L. Polk & Co Publishers
	Rowe C L lawyer	R.L. Polk & Co Publishers
1932	Powers Lucius	R.L. Polk & Co Publishers
	jr lawyer	R.L. Polk & Co Publishers
	Rowe C L lawyer	R.L. Polk & Co Publishers
	Vacant	R.L. Polk & Co Publishers
	City Attorney	R.L. Polk & Co Publishers
1927	Maytag Co of Calif	R.L. Polk & Co Publishers
	washing mach	R.L. Polk & Co Publishers

811 FULTON

<u>Year</u>	<u>Uses</u>
1962	Giffen 1 Tills & Carruth accts
1958	Fulmore Geo R ins
	Giffen Hills & Carruth accts
	Street continued
1942	Sample F C ins
1937	Thomas Montgomery
	Thomas RU lawyer

812 FULTON

<u>Year</u>	<u>Uses</u>	<u>Source</u>
1947	Vacant	R.L. Polk & C
1942	Toplitzky E A janitors	R.L. Polk & C
	Aten R R ins	R.L. Polk & C
	Chase H B acct	R.L. Polk & C
	South N L lawyer	R.L. Polk & C
	Swortzel F H mining	R.L. Polk & C
1937	Janitor Supply Co	R.L. Polk & C
	Northern Disinfecting	R.L. Polk & C
1932	Vacant	R.L. Polk & C
1927	Ozias C M lawyer rm	R.L. Polk & C
	Associaion	R.L. Polk & C
	Association rm	R.L. Polk & C
	Calif Tuberculosis	R.L. Polk & C

rs rs

Pacific Telephone
R.L. Polk & Co Publishers

R.L. Polk & Co Publishers	
R.L. Polk & Co Publishers	

<u>Year</u>	<u>Uses</u>
-------------	-------------

1927 Thompson C H Iwyr Foley E Y Estate utors rm Central Fruit Distrib C S pract Gundelfinger P R Mrs Pract rm Clarke E J Mrs C S Mc Cormick M F Iaw Sanderson N C paints printers Bagley A G & Co Fresno Tuberculosis

813	FUI	TON.	

<u>Year</u>	<u>Uses</u>
1962	Plaza Hotel
	Van Buskirk Marye
1958	Plaza Hotel
	Wiefericho Anthony
1952	Englund Carl
	Hotel Plaza
1947	Calender Darwin
	Hotel Plaza
1942	Hotel Plaza
	Calender Darwin
1937	Hotel Plaza
	Calender Darwin
1932	Hotel Plaza
	Reeves C C
1927	Hotel Plaza
	Reeve C C

814 FULTON

<u>Year</u>	<u>Uses</u>
1947	Vacant
1942	S 15 Miller P J Co wholTug
	Incandescent Supply Co
1937	culosis Assn

<u>Source</u>

R.L. Polk & Co Publishers

Source

Pacific Telephone
Pacific Telephone
R.L. Polk & Co Publishers

R.L. Polk & Co Publishers
R.L. Polk & Co Publishers
R.L. Polk & Co Publishers
R.L. Polk & Co Publishers

<u>Year</u> <u>Uses</u>

1937	Fresno County Tuber
	Incandescent Supply Co
1932	Inland Light Co elec
	contrs
1927	Vacant

815 FULTON

<u>Year</u>	<u>Uses</u>	<u>Source</u>
1962	Miller P J Co leather gds	Pacific Telepl
	Cadwallader Jos M acct	Pacific Telepl
1958	securities ad	R.L. Polk & C
	Manchester Enterprises inv	R.L. Polk & C
	Miller P J Co leather gds	R.L. Polk & C
1952	Miller P J Co leather gds	R.L. Polk & C
1947	Miller P J Co leather gds	R.L. Polk & C
1937	Miller P J Co leather gds	R.L. Polk & C
1932	leather	R.L. Polk & C
	Miller P J Co whol	R.L. Polk & C
1927	Schottstaedt W E R	R.L. Polk & C
	Willson L R phys	R.L. Polk & C
	Tocher L B dentist	R.L. Polk & C
	Halley E C phys rm	R.L. Polk & C
	Pettis J H phys	R.L. Polk & C
	Scarboro E R phys	R.L. Polk & C
	Miller P J Co whol	R.L. Polk & C
	leather findings	R.L. Polk & C
	San Joaquin Valley	R.L. Polk & C
	Box Co rm	R.L. Polk & C
	Arakelian K Inc fruit	R.L. Polk & C
	pkers rm	R.L. Polk & C
	Wahtoke Vineyard Co	R.L. Polk & C
	Calif Olive Growers	R.L. Polk & C
	Inc rm	R.L. Polk & C
	Nichols & Lindley	R.L. Polk & C
	fruit pkers rm	R.L. Polk & C
	Paradise Vineyard Co	R.L. Polk & C
	Alles D I phys rm	R.L. Polk & C
	Anderson A E phys	R.L. Polk & C
	Anderson Pettis	R.L. Polk & C

<u>Source</u>

R.L. Polk & Co Publishers R.L. Polk & Co Publishers

phone phone Co Publishers Co Publishers

<u>Year</u> <u>Uses</u>

1927	Schottstaedt Madden
	& Aller phys
	Madden T F phys

816 FULTON

<u>Year</u>	<u>Uses</u>	<u>Source</u>
1958	Dadwallader Joseph M acct	R.L. Polk & Co Pu
	Harris Jack produce broker	R.L. Polk & Co Pu
1942	Ins Fund	R.L. Polk & Co Pu
	State Compensation	R.L. Polk & Co Pu
1937	Carper E R inv sec	R.L. Polk & Co Pu
	Miller & Co bonds	R.L. Polk & Co Pu
	Friant Pumicite Co	R.L. Polk & Co Pu
1932	Life Co	R.L. Polk & Co Pu
	National Guaranty	R.L. Polk & Co Pu

817 FULTON

<u>Year</u>	<u>Uses</u>	<u>Source</u>
1962	Vacant	Pacific Telephone
1958	Fresno Duplicating Serv	R.L. Polk & Co Publi
1952	Slocum Arms Co sporting gds	R.L. Polk & Co Publi
1947	Slocum Arms Co sporting gds	R.L. Polk & Co Publi
1942	Markarian Richd whol liq	R.L. Polk & Co Publi
	Segel A civ eng	R.L. Polk & Co Publi
1937	Markarian Richd whol	R.L. Polk & Co Publi
	liquors	R.L. Polk & Co Publi
	Carew John ins	R.L. Polk & Co Publi
	Keleher G G ins	R.L. Polk & Co Publi
1932	Vacant	R.L. Polk & Co Publi
1927	Vacant	R.L. Polk & Co Publi

818 FULTON

<u>Year</u>	<u>Uses</u>	<u>Source</u>
1942	Vacant	R.L. Polk &
1937	Vartanian J G do clnr	R.L. Polk 8
1932	washing mach	R.L. Polk &
	Washer Wilson Inc	R.L. Polk &
1927	Stewart J L do clnr	R.L. Polk &

<u>Source</u>

R.L. Polk & Co Publishers R.L. Polk & Co Publishers R.L. Polk & Co Publishers

R.L. Polk & Co Publishers
R.L. Polk & Co Publishers

Pacific Telephone
R.L. Polk & Co Publishers

R.L. Polk & Co Publishers	;
R.L. Polk & Co Publishers	\$
R.L. Polk & Co Publishers	\$
R.L. Polk & Co Publishers	\$
R.L. Polk & Co Publishers	5

819 FULTON

<u>Year</u>	<u>Uses</u>	<u>Source</u>
1962	Fresno Equip SIs whse	Pacific Teleph
1952	Vacant	R.L. Polk & Co
1947	Cameron H A toys	R.L. Polk & Co
1937	Street Continued	R.L. Polk & Co
	Administration	R.L. Polk & Co
	U S Works Progress	R.L. Polk & Co
1932	Vacant	R.L. Polk & Co
1927	Vacant	R.L. Polk & Co

820 FULTON

<u>Year</u>	<u>Uses</u>
1947	Vacant
1942	Sekov Reducing Stu
	Borojian Abgar shoe repr
1937	Borojian Abgar shoe repr
	Redwood Mutual Life
	Ass TI
1932	Boroian Abgar shoe repr
1927	Stewart J L embroid

821 FULTON

<u>Year</u>	<u>Uses</u>
1947	Holley E C phys
1932	grower
	Arkelian B H fruit

822 FULTON

<u>Year</u>	<u>Uses</u>	
1942	Hagopian Robt barber	
1937	Hagobian Robt barber	
1932	Wahtoke Vineyard	
	fruit shippers	
	Arakelian K Inc	
	Markarian Jacob watch	
1927	Joseph Aram real est	
	Kahriman Wm real	

Pacific Telephone				
R.L.	Polk	&	Co	Publishers
R.L.	Polk	&	Co	Publishers
R.L.	Polk	&	Co	Publishers
R.L.	Polk	&	Co	Publishers
R.L.	Polk	&	Co	Publishers
R.L.	Polk	&	Со	Publishers
R.L.	Polk	&	Со	Publishers

<u>Source</u>

R.L. Polk & Co Publishers
R.L. Polk & Co Publishers

<u>Source</u>

R.L. Polk & Co Publishers
R.L. Polk & Co Publishers
R.L. Polk & Co Publishers

R.L. Polk & Co Publishers
R.L. Polk & Co Publishers

823 FULTON

<u>Year</u>	<u>Uses</u>	<u>Source</u>
1962	Tharpes Inc	Pacific Telephone
1958	Government Employees Mart	R.L. Polk & Co Publishers
	genl mdse ad	R.L. Polk & Co Publishers
	United Serv Stores discount	R.L. Polk & Co Publishers
1952	Verbie H E whol notions	R.L. Polk & Co Publishers
1947	Verble H E whol notions	R.L. Polk & Co Publishers
1942	Verble H E staty	R.L. Polk & Co Publishers
1937	Vacant	R.L. Polk & Co Publishers
1932	Singer Sewing Mach	R.L. Polk & Co Publishers
	ine Co	R.L. Polk & Co Publishers
1927	Singer Sewing Mach	R.L. Polk & Co Publishers

824 FULTON

<u>Year</u>	<u>Uses</u>
1947	Vacant
1942	Vacant
1937	Jimmys Place beer
1932	Vacant
1927	Goset E S restr

825 FULTON

<u>Year</u>	<u>Uses</u>	<u>Source</u>
1932	Terzian H K tailor	R.L. Polk & Co Publishers
1927	washers	R.L. Polk & Co Publishers
	Cantrell Z F Co	R.L. Polk & Co Publishers

826 FULTON

<u>Year</u>	<u>Uses</u>	<u>Source</u>
1962	Hotel Rey	Pacific Telephone
	Sobers Mabel Mrs	Pacific Telephone
1958	Hotel Rey	R.L. Polk & Co Publishers
1952	Hotel Rey	R.L. Polk & Co Publishers
	Fleming R E	R.L. Polk & Co Publishers
1947	Hotel Rey	R.L. Polk & Co Publishers
	Fleming M A Mrs	R.L. Polk & Co Publishers
	Hotel Greeters	R.L. Polk & Co Publishers
	San Joaquin Valley Hotel Council	R.L. Polk & Co Publishers
	San Joaquin Valley Sierra Resort Assn	R.L. Polk & Co Publishers

R.L. Polk & Co Publishers
R.L. Polk & Co Publishers

<u>Year</u>	<u>Uses</u>	<u>Source</u>
1947	San Joaquin Valley Tourists & Travel Assn	R.L. Polk & Co Publishers
1942	Hotel Rey	R.L. Polk & Co Publishers
	Fleming M A Mrs	R.L. Polk & Co Publishers
	Hotel Greeters	R.L. Polk & Co Publishers
	San Joaquin Valley Hotel	R.L. Polk & Co Publishers
	Council	R.L. Polk & Co Publishers
	San Joaquin Valley Sierra	R.L. Polk & Co Publishers
	Resort Assn	R.L. Polk & Co Publishers
1937	Hotel Rey	R.L. Polk & Co Publishers
	Adkinson W J	R.L. Polk & Co Publishers
	Goldberg A L	R.L. Polk & Co Publishers
1932	Hotel Rey	R.L. Polk & Co Publishers
	Stanton Mary Mrs	R.L. Polk & Co Publishers
1927	Hotel Rey	R.L. Polk & Co Publishers
	Knobloch H H	R.L. Polk & Co Publishers

827 FULTON

<u>Year</u>	<u>Uses</u>	<u>Source</u>
1962	Vacant	Pacific To
1958	Vacant	R.L. Polk
1952	Vacant	R.L. Polk
1947	Culinary Workers Union Local No 62 A F of L	R.L. Polk
1942	Culinary Workers Union	R.L. Polk
1937	Culinary Workers Union	R.L. Polk
	Local No	R.L. Polk
1932	Vacant	R.L. Polk
1927	Union	R.L. Polk
	Culinary Workers	R.L. Polk

828 FULTON

<u>Year</u>	<u>Uses</u>
1942	Kurkjian Reynold furn
1937	Kurkjian Reynold furn
1932	Universal Furniture Co
1927	Universal Furn Co

830 FULTON

<u>Year</u>	<u>Uses</u>
1962	Gottschalk E & Co Inc dept store

s s s s s s s s s s s s s s ſS

Felephone lk & Co Publishers lk & Co Publishers

Source

R.L. Polk & Co Publishers R.L. Polk & Co Publishers R.L. Polk & Co Publishers R.L. Polk & Co Publishers

Source

Pacific Telephone

<u>Year</u> <u>Uses</u>

1958 Gottschalk E & Co Inc furn dept

831 FULTON

<u>Year</u>	<u>Uses</u>
1958	Northern Disinfecting Co
1952	Northern Disinfecting Co jan sups
1947	Northern Disinfecting Co jan sups
1942	Electric Constr Co
1937	Electric Constr Co
	Taylor 0 0 air condition

835 FULTON

<u>Year</u>	<u>Uses</u>
1962	Fresno Furn whse
1958	Gottschalk E & Co whse
1952	Vacant
1947	Vacant
1942	Vacant
1937	Newark G E whol dry gds
1932	Fulton Furniture Co
1927	Valley Hdwe Co

837 FULTON

<u>Year</u>	<u>Uses</u>	<u>s</u>
1962	Lancaster J C	Ρ
	Yosemite Hotel lodgings	Ρ
1958	Yosemite Hotel	F
1952	Yosemite Hotel	F
	Brooks Rose Mrs	F
1947	Brooks Rose	F
	Yosemite Hotel	R
1942	Yosemite Hotel	F
	Brooks Rose	F
1937	Yosemite Hotel	F
	Moore Jeanette	F
1932	Hotel Yosemite	F
	ONeill Sally Mrs	F
1927	Hotel Yosemite	F
	West H	F

<u>Source</u>

R.L. Polk & Co Publishers

<u>Source</u>

R.L. Polk & Co Publishers R.L. Polk & Co Publishers

<u>Source</u>

Pacific Telephone
R.L. Polk & Co Publishers

Pacific Telephone		
Pacific Telephone		
R.L. Polk & Co Publishers		
R.L. Polk & Co Publishers		
R.L. Polk & Co Publishers		
R.L. Polk & Co Publishers		
R.L. Polk & Co Publishers		
R.L. Polk & Co Publishers		
R.L. Polk & Co Publishers		
R.L. Polk & Co Publishers		
R.L. Polk & Co Publishers		
R.L. Polk & Co Publishers		
R.L. Polk & Co Publishers		
R.L. Polk & Co Publishers		
R.L. Polk & Co Publishers		

839 FULTON

<u>Year</u>	<u>Uses</u>
1932	Vacant
1927	American Furn Co

843 FULTON

<u>Year</u>	<u>Uses</u>
1962	Fulton Furn Co
1958	Fulton Furn Co
1952	Kooyumjian M S furn
1947	Kooyumjian M S furn
1942	Kooyumjian M S furn
1937	Kooyumjian M S furn dir
1932	Columbia Furniture Co
1927	Hegg E A art gds

849 FULTON

<u>Year</u>	<u>Uses</u>
1962	Varsens Furn
1958	Furniture Centre
1952	Darbinian Paul furn
1942	Barkers Furn Co
1937	Barkers Furn Co
	Streits Drapery Shoppe
1932	Large Furniture Co
	C 51 Mohamed John art gds
1927	niture Co
	Large Mc Kenzie Fur

851 FULTON

<u>Year</u>	<u>Uses</u>
1937	Tarzian Hagop tailor
1927	Terzian H K tailor

853 FULTON

<u>Year</u>	<u>Uses</u>	
1958	Steitss Drapery Shoppe	
	FULTON Contd	
1952	Streits Drapery Shoppe	
1947	Streits Drapery Shoppe	
1942	Streits Drapery Shoppe	

<u>Source</u>

R.L. Polk & Co Publishers R.L. Polk & Co Publishers

<u>Source</u>

Pacific Telephone
R.L. Polk & Co Publishers

<u>Source</u>

Pacific Telephone
R.L. Polk & Co Publishers

<u>Source</u>

R.L. Polk & Co Publishers R.L. Polk & Co Publishers

R.L. Polk & Co Publishers
R.L. Polk & Co Publishers

<u>Year</u> <u>Uses</u>

1937	Wong S Y art gds
1932	Wong S Y art gds
1927	Wong S Y art gds

855 FULTON

<u>Year</u>	<u>Uses</u>	<u>Source</u>
1932	Vacant	R.L. Polk & Co Publis
1927	furngs	R.L. Polk & Co Publis
	Schwartz J E mens	R.L. Polk & Co Publis
	Army Surplus Store	R.L. Polk & Co Publis

857 FULTON

<u>Year</u>	<u>Uses</u>
1958	Luftenburgs dept store
1952	Luftenburg P L Mrs dry gds
1947	Luftenburg P L Mrs dry gds
1942	Luftenburg Neal dry gds
1937	Frank Harry womens do
1932	Frank Harry womens

860 FULTON

<u>Year</u>	<u>Uses</u>
1962	US Post Office Sta No
1958	US Post Office Sta No
	Gottschalk E & Co Inc dept store
1952	U S P O Sub Sta No 5
	Gottschalk E & Co dept store
1947	Gottschalk E & Co dept store
	U S P O Sub Sta No 5
1942	Gottschalk E & Co dept
	store
1937	dept store
	Gottschalk E & Co Inc
1932	store
	Gottschalk E & Co dept
1927	Gottschalk E & Co
	dept store

Source

R.L. Polk & Co Publishers R.L. Polk & Co Publishers R.L. Polk & Co Publishers

shers shers shers shers

Source

R.L. Polk & Co Publishers
R.L. Polk & Co Publishers

Source

Pacific Telephone R.L. Polk & Co Publishers R.L. Polk & Co Publishers

887 FULTON

<u>Year</u>	<u>Uses</u>	<u>Source</u>
1962	Berkeleys womens do	Pacific Telephone
901 FUL	TON	
<u>Year</u>	<u>Uses</u>	<u>Source</u>
1962	Noxon Arth M psychoanalyst	Pacific Telephone
	Walter Smith mens do	Pacific Telephone
1958	Vacant	R.L. Polk & Co Pu
1942	Deeded Lands	R.L. Polk & Co Pu
	State Controller Tax	R.L. Polk & Co Pu
	Pac Southwest Real	R.L. Polk & Co Pu
	ty Co	R.L. Polk & Co Pu
1937	Ochs W J bldg contr	R.L. Polk & Co Pu
	Realty Co	R.L. Polk & Co Pu
	Pacific Southwest	R.L. Polk & Co Pu
	Pacific Furniture Co	R.L. Polk & Co Pu
1932	Thrift Department Store	R.L. Polk & Co Pu
1927	fancy gds	R.L. Polk & Co Pu
	Clarks Dollar Store	R.L. Polk & Co Pu

902 FULTON

<u>Year</u>	<u>Uses</u>
1962	West Coast Life Ins Co
	Mode ODay women r do
1958	Vacant
	Hayden Max M lwyr
	Mode ODay womens do
1952	Mode ODay womens clo
1947	Betty Maid Shop womens clo
1942	Betty Maid Shop dresses
	Staniford K J
1937	Luftenburg Neal silks
1932	Bloom Rosenblum
	buyers
	Klein Co fruit
	ens furngs
	Moss Stores Ltd wom
	Luftenburg Neal silks
1927	Samuels silks

е е ublishers ublishers

Pacific Telephone
Pacific Telephone
R.L. Polk & Co Publishers

<u>Year</u>	<u>Uses</u>
1927	iery Stores
	Moss Glove & Hos

903 FULTON

<u>Year</u>	<u>Uses</u>
1958	Fresno Mfg Jwlrs
1937	Peirsol Madge phys
	Eakin Margt A phys
1932	E phys
	Thompson Georgia

904 FULTON

<u>Year</u>	<u>Uses</u>
1962	Fleharty Berg & Guntner Iwyrs
	Vacant
1958	Miles Sears & Franson Iwyrs
	A A B C Agcy emp agcy
1942	Dau N J phys
1932	& Improvement Co
	Staniford K J phys
	real est
	Newhouse Alphonse
	Einstein Inv Co real
	Central Calif Land

905 FULTON

<u>Year</u>	<u>Uses</u>
1962	Vacant
1958	Neals Silk Shop womens do
1952	Luftenburg M C Mrs silks
1947	Luftenburg M C Mrs silks
1942	Luftenburg M C Mrs silks

906 FULTON

<u>Year</u>	<u>Uses</u>
1962	Vacant
	Reeds Millinery
1958	Reeds Millinery
	Vacant
1952	Reeds Millinery

<u>Source</u>

R.L. Polk & Co Publishers R.L. Polk & Co Publishers

<u>Source</u>

R.L. Polk & Co Publishers R.L. Polk & Co Publishers

<u>Source</u>

Pacific Telephone
Pacific Telephone
R.L. Polk & Co Publishers

<u>Source</u>

Pacific Telephone R.L. Polk & Co Publishers R.L. Polk & Co Publishers R.L. Polk & Co Publishers R.L. Polk & Co Publishers

<u>Source</u>

Pacific Telephone Pacific Telephone R.L. Polk & Co Publishers R.L. Polk & Co Publishers R.L. Polk & Co Publishers

<u>Year</u><u>Uses</u>

1947	Reeds Millinery
1942	Reeds Millinery
1937	Dau N J phys
1927	Seneca Oil Co
	Ward Oil Co
	Warlow C H lawyer
	Snow A E lawyer rm

907 FULTON

<u>Year</u>	<u>Uses</u>
1962	Vacant
1958	Fleharty Berg & Guntner Iwyrs
1942	Porter G E chiro
	practor
1937	practor
	Porter G E chiro
1932	Wishard H A law
	South N L lawyer
1927	mach attachments
	Shellman C T sewing
	Lowe Farmer
	Hotel Waldorf

908 FULTON

<u>Year</u>	<u>Uses</u>	<u>Source</u>
1942	Bagby G C ins	R.L. Polk &
	Union Central Life	R.L. Polk &
	Ins Co	R.L. Polk &
1937	Connors Infant & Juvenile	R.L. Polk &
	Shoppe	R.L. Polk &
	Young L W lawyer	R.L. Polk &
1932	Connors Infant & Ju	R.L. Polk &
	venile Shoppe	R.L. Polk &
1927	Peters E F lawyer	R.L. Polk &
	pub accts rm	R.L. Polk &
	Guntner L H & Co	R.L. Polk &
	drens furngs	R.L. Polk &
	Connors T H chil	R.L. Polk &
	Commercial Employ	R.L. Polk &

<u>Source</u>

R.L. Polk & Co Publishers
R.L. Polk & Co Publishers

Pacific Telephone
R.L. Polk & Co Publishers

R.L. Polk & Co Publishers
R.L. Polk & Co Publishers

<u>Year</u>	<u>Us</u>
-------------	-----------

<u>Year</u>	<u>Uses</u>
1927	ment Agency rm
	Metcalf H E type
	writer repr
	Mortland W J ins
	Sgobel & Day fruit
	shippers rm
	Keyes Edith G den
	tist rm
	Union Central Life
	Ins Co of Cincinnati
	Hansen Julius lawyer
	Barbour & Kellas law
	yers rm
	Welch H H capitalist
	White W A lawyer

909 FULTON

<u>Year</u>	<u>Uses</u>
1962	Smith Walter men s do
	Dealers Exch Inc tel answering
	FULTON FROM Contd
	Guarantee Savings Bldg Contd
1958	Strauss womens do NAD
1952	Strauss womens clo
1947	Strauss Benj womens clo
1942	Strauss Benj womens do
	Schmidt Lithograph
1937	Schmidt Lithograph
1927	Eastern Outfitting Co
	womens wear
	Manville V D lawyer
	Savage H A lawyer
	Christian Science
	Reading Rm rm
	Aynesworth G L
	lawyer rm
	Barber L N lawyer
	Campbell I E Mrs

Hill Collection Co rm

Source

R.L. Polk & Co Publishers R.L. Polk & Co Publishers

Source

Pacific Telephone Pacific Telephone Pacific Telephone Pacific Telephone R.L. Polk & Co Publishers R.L. Polk & Co Publishers

<u>Year</u>	<u>Uses</u>
-------------	-------------

1927	lawyer rm
	Campbell J W lawyer
	lawyers rms
	Lindsay & Gearhart
	yer rm
	Brickley Henry law
	Assn rm
	Protective Fire Ins
	Scandinavian Mutual
	Fresno Irrigation Dis
	trict rm

910 FULTON

<u>Year</u>	<u>Uses</u>	<u>Source</u>
1962	Vacant	Pacific Telephone
	Rowe Claude L lwyr	Pacific Telephone
	Woolworth F W Co dept store	Pacific Telephone
1958	Young Lawrence v V Iwyr n AD	R.L. Polk & Co Publ
	Rowe Claude L lwyr	R.L. Polk & Co Publ
	Woolworth F W Co	R.L. Polk & Co Publ
1952	Woolworth F W Co notions	R.L. Polk & Co Publ
1947	Woolworth F W Co notions	R.L. Polk & Co Publ
1942	Woolworth F W Co	R.L. Polk & Co Publ
1932	Vacant	R.L. Polk & Co Publ
	Hansen Julius law	R.L. Polk & Co Publ
	Northwestern Mu	R.L. Polk & Co Publ
	tual Fire Assn	R.L. Polk & Co Publ
1927	Holmes C C Inc	R.L. Polk & Co Publ
	womens wear	R.L. Polk & Co Publ

911 FULTON

<u>Year</u>	<u>Uses</u>
1937	Savage H A lawyer
	Manville V D lawyer
	Fresno Winery Inc

912 FULTON

<u>Year</u>	<u>Uses</u>
1962	Vacant

Source

R.L. Polk & Co Publishers R.L. Polk & Co Publishers

_

Pacific Telephone
Pacific Telephone
Pacific Telephone
R.L. Polk & Co Publishers

Source

R.L. Polk & Co Publishers R.L. Polk & Co Publishers R.L. Polk & Co Publishers

Source

Pacific Telephone

<u>Year</u>	<u>Uses</u>
1958	Arkelian K Est a AAM
1942	Downing F H phys
	Patterson E A phys
	& Co pub accts
	Guntner Le Roy
	Rowe C L lawyer
1937	Guntner Le Roy H
	& Co accts
1932	H & Co accts
	Guntner Le Roy

913 FULTON

<u>Year</u>	<u>Uses</u>
1958	L Shenson Harry H
	Guntner Le Roy H & Co accts
	Maxwell Glenn R Mc Kinsey Wm
1947	Vacant
1942	Hicks Doris dentist
1937	Peters E F lawyer
	Hicks Doris dentist
1932	Peters E F lawyer
	Goddard Doris Mrs den
1927	Mon Pere J V dentist
	Hicks Doris dentist

914 FULTON

<u>Year</u>	<u>Uses</u>
1962	Vacant
1937	Strauss Beny womens do

915 FULTON

<u>Year</u>	<u>Uses</u>	<u>Source</u>
1962	Cotton Ins Assn AD	Pacific Telephone
	Blythe & Co Inc Inv securities	Pacific Telephone
	Singer Sewing Mach Co	Pacific Telephone
1958	Cotton Ins Assn	R.L. Polk & Co Publishe
	Savage & Shepard Iwyrs	R.L. Polk & Co Publishe
	Singer Sewing Mach Co	R.L. Polk & Co Publishe
1952	Singer Sewing Mach Co	R.L. Polk & Co Publishe

Source

R.L.	Polk	&	Co	Publishers
R.L.	Polk	&	Co	Publishers
R.L.	Polk	&	Co	Publishers
R.L.	Polk	&	Co	Publishers
R.L.	Polk	&	Co	Publishers
R.L.	Polk	&	Co	Publishers
R.L.	Polk	&	Co	Publishers
R.L.	Polk	&	Co	Publishers
R.L.	Polk	&	Co	Publishers
R.L.	Polk	&	Со	Publishers

<u>Source</u>

R.L. Polk & Co Publishers
R.L. Polk & Co Publishers

<u>Source</u>

Pacific Telephone R.L. Polk & Co Publishers

ners ners ners ners

<u>Year</u>	<u>Uses</u>
1947	Singer Sewing Mach Co
1942	Singer Sewing Mach Co
1937	Daniels E C furn
1932	Strang Vere real est
	Vacant
	Missouri State Life
	Ins Co
1927	Stores notions
	Metropolitan Chain

916 FULTON

<u>Year</u> <u>Uses</u>

1962	Anderson Roy A dentist
1958	Anderson Roy A dentist
1942	Peters E F lawyer
	Young L W lawyer
	Thomas Montgomery
1937	Reeds Millinery
	Beardsley Zama Mrs
	emp agcy
1932	Vacant
	Commercial Em
	ployment Agcy
	Robinson A G real
	Fresno District
	Dental Society
	Tocher L B dentist
1927	Murray Margt mInr

917 FULTON

<u>Year</u>	<u>Uses</u>
1962	Dotty Dunn Stores mInrs
1958	Dotty Dunn Stores mInrs
1952	Dotty Dunn Stores mlnr
1942	Walkers Apparel Store
1937	Lurie M A womens do

<u>Source</u>

R.L. Polk & Co Publishers
R.L. Polk & Co Publishers

<u>Source</u>

Pacific Telephone R.L. Polk & Co Publishers R.L. Polk & Co Publishers

Pacific Telephone		
R.L. Polk & Co Publishers		
R.L. Polk & Co Publishers		
R.L. Polk & Co Publishers		
R.L. Polk & Co Publishers		

918 FULTON

<u>Year</u>	<u>Uses</u>
1958	Vacant
1942	Personal Serv Co
	collns
1937	Bests draperies
1932	Bootery The
1927	Bootery The

919 FULTON

<u>Year</u>	<u>Uses</u>	<u>Source</u>
1962	Vacant	Pacific Telephor
1958	Vacant	R.L. Polk & Co I
1947	Qualls Maude	R.L. Polk & Co I
1942	Anderson R A den	R.L. Polk & Co I

920 FULTON

<u>Year</u>	<u>Uses</u>	<u>Source</u>
1942	Campbell J W law	R.L. Polk & Co P
1937	Campbell J W lawyer	R.L. Polk & Co P
	Campbell Ida E law	R.L. Polk & Co P
	Swarts K D optom	R.L. Polk & Co P
	Gensler Lee Inc jwlrs	R.L. Polk & Co P
1932	Gensler Lee Jewelry Co	R.L. Polk & Co P
1927	Weiser J S optom	R.L. Polk & Co P

921 FULTON

<u>Year</u>	<u>Uses</u>
1962	Camerons Toy Store
1958	Camerons Toy Store
1952	Cameron H A toys
1947	K P Kut Price Drug Stores
1942	K P Kut Price Drug Store
1937	K P Kut Price Drug Store
1932	Kutprice Drug Stores
1927	cal mdse
	Allen W B Co musi

922 FULTON

<u>Year</u>	<u>Uses</u>
1962	Sorsky Elliott D phys

Source

R.L. Polk & Co Publishers
R.L. Polk & Co Publishers

one Publishers Publishers Publishers

R.L.	Polk	&	Co	Publishers
R.L.	Polk	&	Co	Publishers
R.L.	Polk	&	Co	Publishers
R.L.	Polk	&	Co	Publishers
R.L.	Polk	&	Co	Publishers
R.L.	Polk	&	Co	Publishers
R.L.	Polk	&	Со	Publishers

<u>Source</u>

Pacific Telephone R.L. Polk & Co Publishers R.L. Polk & Co Publishers

<u>Source</u>

Pacific Telephone

<u>Year</u>	<u>Uses</u>	
1059		

1958	Sorsky Eliot phys
1942	Penney J C Co
	Sorsky E D phys
1937	Penney J C Co Inc
	dept store
1927	Brown M Josephine

924 FULTON

<u>Year</u>	<u>Uses</u>
1932	Penney J C Co dept
	store
1927	Palumbo F G jwlr

925 FULTON

<u>Year</u>	<u>Uses</u>
1947	Dunnaway Rebertha Mrs
1932	Palumbo Jewelry Store

926 FULTON

<u>Year</u>	<u>Uses</u>
1962	Teds variety store AM
1958	Teds variety store
1952	Famous Dept Store
1947	Famous Dept Store
1927	Penney J C Co dry

927 FULTON

<u>Year</u>	<u>Uses</u>
1962	Karls Shoe Store
1958	Karls Shoe Store
1952	Karls Shoe Store
1947	Karls Shoe Store
1942	Karls Shoe Store
1937	Karls Shoe Store
1932	womens wear
	Towne Shoppe The
1927	ladies furngs
	Gerstenfeld Jules

<u>Source</u>

R.L. Polk & Co Publishers
R.L. Polk & Co Publishers

<u>Source</u>

R.L. Polk & Co PublishersR.L. Polk & Co PublishersR.L. Polk & Co Publishers

<u>Source</u>

R.L. Polk & Co Publishers R.L. Polk & Co Publishers

<u>Source</u>

Pacific Telephone R.L. Polk & Co Publishers R.L. Polk & Co Publishers R.L. Polk & Co Publishers R.L. Polk & Co Publishers

Source

Pacific Telephone
R.L. Polk & Co Publishers

930 FULTON

930 FULTON		
<u>Year</u>	<u>Uses</u>	
1942	Berland Shoe Store	
931 FULT	ON	
<u>Year</u>	<u>Uses</u>	
1962	Luftenburgs dept store	
1958	Vacant	
1952	Robinsons infants wear	
1947	Robinson W E infants wear	
1942	Robinson W E infants	
1937	Robinson W E infants	
1932	China Economy wom	
	ens furngs	
1927	furngs	
	China Economy ladies	

932 FULTON

<u>Year</u>	<u>Uses</u>
1962	Graysons womens do
1958	Graysons womens do
1952	Graysons womens clo
1947	Graysons womens clo
1942	Graysons womens do
1937	Woolworth F W Co dept
	store
1932	tions
	Woolworth F W Co no
1927	notions
	Woolworth F W Co

933 FULTON

<u>Year</u>	<u>Uses</u>	<u>Source</u>
1962	Modern Shoe Store	Pacific 7
1952	Marys Shoppe womens clo	R.L. Pol
1947	Maxines womens clo	R.L. Pol
1942	Hasten Sami furs	R.L. Pol
1937	Vacant	R.L. Pol
1932	Normarts Fur Shop	R.L. Pol
1927	Normart F G furrier	R.L. Pol

Source

R.L. Polk & Co Publishers

<u>Source</u>

Pacific Telephone R.L. Polk & Co Publishers R.L. Polk & Co Publishers

Source

Pacific Telephone
R.L. Polk & Co Publishers

<u>:e</u>

Pacific Telephone
R.L. Polk & Co Publishers

935 FULTON

<u>Year</u>	<u>Uses</u>
1962	Jack & Son shoe reprs
1958	Jack & Son shoe repr
1952	Janigian Hagop shoe repr
1947	Janigian Hagop shoe repr
1942	Janigian Hagop shoe repr
1937	Doyle H C shoe repr
1932	Doyle H C shoe repr
1927	Co cloaks and suits
	dept store
	Wilson F M shoe

938 FULTON

<u>Year</u>	<u>Uses</u>
1962	Duanes Shoes
1958	Freemans Shoes
1952	Longs Drugs
1947	Longs Drugs

940 FULTON

<u>Year</u>	<u>Uses</u>
1962	Expectation Shop womens do
1958	Expectation Shop do

942 FULTON

<u>Year</u>	<u>Uses</u>
1932	Stores
	Silver Department

945 FULTON

<u>Year</u>	<u>Uses</u>
1932	store
	Radin & Kamp Inc dept
	Tulare intersects

11000

959 FULTON

Voor

rear	<u>Uses</u>	
1962	Penney J C Co dept store	
1958	repr Janeta Beatuy Salon a	
	Mills Vivia M Mrs hosiery	

<u>Source</u>

Pacific Telephone R.L. Polk & Co Publishers R.L. Polk & Co Publishers

<u>Source</u>

Pacific Telephone R.L. Polk & Co Publishers R.L. Polk & Co Publishers R.L. Polk & Co Publishers

<u>Source</u>

Pacific Telephone R.L. Polk & Co Publishers

Source R.L. Polk & Co Publishers

R.L. Polk & Co Publishers

<u>Source</u>

R.L. Polk & Co PublishersR.L. Polk & Co PublishersR.L. Polk & Co Publishers

<u>Source</u>

Pacific Telephone R.L. Polk & Co Publishers R.L. Polk & Co Publishers

<u>Year</u>	<u>Uses</u>	<u>Source</u>
1958	Margossian Margos D watch	R.L. Polk & Co Publishe
	Penny J C Co	R.L. Polk & Co Publishe
1952	Penney J C Co dept store	R.L. Polk & Co Publishe
1947	Penney J C Co dept store	R.L. Polk & Co Publishe
1942	Famous Beauty Shop	R.L. Polk & Co Publishe
	Famous Book Shop	R.L. Polk & Co Publishe
	Libry	R.L. Polk & Co Publishe
	Famous Dept Store	R.L. Polk & Co Publishe
	Famous Shoe Repr Shop	R.L. Polk & Co Publishe
	Knettle A H Mrs hem	R.L. Polk & Co Publishe
	stitching	R.L. Polk & Co Publishe
	Schuman Dave sewing	R.L. Polk & Co Publishe
1937	Famous Beauty Shop	R.L. Polk & Co Publishe
	Knettle A H Mrs hem	R.L. Polk & Co Publishe
	stitching	R.L. Polk & Co Publishe
	Tulare intersects	R.L. Polk & Co Publishe
	Famous Department Store	R.L. Polk & Co Publishe

960 FULTON

<u>Year</u>	<u>Uses</u>	<u>Source</u>
1962	Natl Shoe Store IR S	Pacific Telephone
	Nati Dollar Stores	Pacific Telephone
1958	Natl Shoe Store ad	R.L. Polk & Co Publishers
	Natl Dollar Stores	R.L. Polk & Co Publishers
1952	Natl Dollar Stores	R.L. Polk & Co Publishers
1947	Natl Dollar Stores	R.L. Polk & Co Publishers
1942	Tulare intersects	R.L. Polk & Co Publishers
	Natl Dollar Stores	R.L. Polk & Co Publishers

FULTON MALL

835 FULTON MALL

<u>Year</u>	<u>Uses</u>
2007	LOS HERMANOS

845 FULTON MALL

<u>Year</u>	<u>Uses</u>
2012	DOWNTOWN ASSOCIATION OF FRESNO
	DOWNTOWN ASSOCIATION OF FRESNO
1990	Fashion Wear Accessories womens do

ers ners ners ers ners ers ners ers

<u>Source</u>

Cole Information Services

Source

Cole Information Services Cole Information Services R.L. Polk & Co Publishers

<u>Year</u>	<u>Uses</u>
1986	Fashion Flair womens do

1980 Bread Box The restr

860 FULTON MALL

<u>Year</u> <u>Uses</u> 2012 **BIBLE LIBRARY THE** TOMS CLOTH D & H JEWELRY EDEN 1 HOUR PHOTO **K S JEWELRY** JULIEANN WATCHES **KITTY TOWN** LEES TENNIS SHOES T N S LACES TOTAL FASHION **BELLAS SHOES KSPORTS WEAR** FIERRO REALTY **BROW SHAPES** CAPACETE MGMT CASA NUEVAS REALTY JENNIFERS CHILDREN EXPLENDOR BEAUTY SALON TRINYS PARTY SUPPLY P MAX EAGLES PHOTOGRAPHY FAMILY FASHION MINC WIRELESS FANTASY ACCESSORIES FRESNO DISCOUNT SWAP MALL MICHAEL ANTHONYS LLC **BIBLE LIBRARY THE** TOMS CLOTH D & H JEWELRY EDEN 1 HOUR PHOTO **K S JEWELRY** JULIEANN WATCHES **KITTY TOWN** LEES TENNIS SHOES

<u>Source</u>

R.L. Polk & Co Publishers R.L. Polk & Co Publishers

<u>Source</u>

Cole Information Services Cole Information Services Cole Information Services Cole Information Services Cole Information Services Cole Information Services Cole Information Services **Cole Information Services Cole Information Services Cole Information Services** Cole Information Services Cole Information Services Cole Information Services **Cole Information Services** Cole Information Services **Cole Information Services Cole Information Services** Cole Information Services Cole Information Services Cole Information Services **Cole Information Services Cole Information Services Cole Information Services Cole Information Services Cole Information Services** Cole Information Services Cole Information Services Cole Information Services **Cole Information Services** Cole Information Services Cole Information Services Cole Information Services Cole Information Services Cole Information Services

<u>Year</u>	<u>Uses</u>	<u>Source</u>
2012	T N S LACES	Cole Information Services
	TOTAL FASHION	Cole Information Services
	BELLAS SHOES	Cole Information Services
	KSPORTS WEAR	Cole Information Services
	FIERRO REALTY	Cole Information Services
	BROW SHAPES	Cole Information Services
	CAPACETE MGMT	Cole Information Services
	CASA NUEVAS REALTY	Cole Information Services
	JENNIFERS CHILDREN	Cole Information Services
	EXPLENDOR BEAUTY SALON	Cole Information Services
	TRINYS PARTY SUPPLY	Cole Information Services
	P MAX	Cole Information Services
	EAGLES PHOTOGRAPHY	Cole Information Services
	FAMILY FASHION	Cole Information Services
	MINC WIRELESS	Cole Information Services
	FANTASY ACCESSORIES	Cole Information Services
	FRESNO DISCOUNT SWAP MALL	Cole Information Services
	MICHAEL ANTHONYS LLC	Cole Information Services
2007	EDEN 1 HR PHOTO	Cole Information Services
	A N A FASHION	Cole Information Services
	MINC WIRELESS	Cole Information Services
	CARDOSOS ICEE STAND	Cole Information Services
	TAQUITOS TOLUCA	Cole Information Services
	SUN FASHION	Cole Information Services
	JAZZLYN JEWELRY	Cole Information Services
	NB PERFUMES	Cole Information Services
	T N S LACES	Cole Information Services
	ARTESANIAS AZTECA	Cole Information Services
	CRYSTAL RECORDS	Cole Information Services
	TING TING PAGER SERVICE	Cole Information Services
	O K JEWELRY	Cole Information Services
	TOTAL FASHION	Cole Information Services
	JAMMARS CREATIONS & COLLECTABLES	Cole Information Services
	PRINCESS JAANAI	Cole Information Services
	JULIE ANN BEAUTY SUPPLY	Cole Information Services
	SOFT TOUCH	Cole Information Services
	EDEN 1 HR PHOTO	Cole Information Services
	A N A FASHION	Cole Information Services

3603526-6

<u>Year</u>	<u>Uses</u>	<u>Source</u>
2007	MINC WIRELESS	Cole Information Services
	CARDOSOS ICEE STAND	Cole Information Services
	TAQUITOS TOLUCA	Cole Information Services
	SUN FASHION	Cole Information Services
	JAZZLYN JEWELRY	Cole Information Services
	NB PERFUMES	Cole Information Services
	T N S LACES	Cole Information Services
	ARTESANIAS AZTECA	Cole Information Services
	CRYSTAL RECORDS	Cole Information Services
	TING TING PAGER SERVICE	Cole Information Services
	O K JEWELRY	Cole Information Services
	TOTAL FASHION	Cole Information Services
	JAMMARS CREATIONS & COLLECTABLES	Cole Information Services
	PRINCESS JAANAI	Cole Information Services
	JULIE ANN BEAUTY SUPPLY	Cole Information Services
	SOFT TOUCH	Cole Information Services
1990	Gottachalks dept store	R.L. Polk & Co Publishers
1986	Gottschalks dept store	R.L. Polk & Co Publishers
	Lewis Travel Service	R.L. Polk & Co Publishers
	Gottschalks Beauty Salon	R.L. Polk & Co Publishers
	Gottschalks Garden Restaurant	R.L. Polk & Co Publishers
1980	Gottschalk E & Co Inc dept store	R.L. Polk & Co Publishers
	Lewis Travel Service	R.L. Polk & Co Publishers
	Gottschalks Garden Restaurant	R.L. Polk & Co Publishers
	Gottechalks Beauty Salon	R.L. Polk & Co Publishers
1975	Gottschalks Garden Restaurant	R.L. Polk & Co Publishers
	Gottschalk E & Co Inc dept store	R.L. Polk & Co Publishers
	Gottschalks Photo Studio	R.L. Polk & Co Publishers
	United Airlines Ticket Ofc	R.L. Polk & Co Publishers
	Gottschalks Beauty Salon	R.L. Polk & Co Publishers
1970	Gottschalk E & Co Inc dept store	R.L. Polk & Co Publisher
1965	GOTTSCHALK E & CO INC DEPT	R.L. Polk & Co Publisher
	STORE	R.L. Polk & Co Publisher
	U S POST OFFICE STA NO	R.L. Polk & Co Publisher
1962	US Post Office Sta No	Pacific Telephone
1958	Gottschalk E & Co Inc dept store	R.L. Polk & Co Publishers
	US Post Office Sta No	R.L. Polk & Co Publishers
1952	Gottschalk E & Co dept store	R.L. Polk & Co Publishers

3603526-6

<u>Year</u>	<u>Uses</u>
1952	U S P O Sub Sta No 5
1947	Gottschalk E & Co dept store
	U S P O Sub Sta No 5
1942	store
	Gottschalk E & Co dept
1937	Gottschalk E & Co Inc
	dept store
1932	Gottschalk E & Co dept
	store
1927	Gottschalk E & Co
	dept store

902 FULTON MALL

<u>Year</u>	<u>Uses</u>	<u>Source</u>
2012	CK FASHION	Cole Information
	KIM YOUNG JUN	Cole Information
	AMIGOS JEWELRY	Cole Information
	BEST JEWELRY	Cole Information
	SOUND FACTORY	Cole Information
	CJ FASHION PLUS	Cole Information
	OH NEW FASHIONS	Cole Information
	902 FULTON MALL LLC	Cole Information
	LOVE & GALLERY	Cole Information
	USTYLE	Cole Information
2007	KUSTUM AIRBRUSH	Cole Information
	TIMOTEOS JEWELRY	Cole Information
	BOTANICALS DEL SOL	Cole Information
	HERMANOS JEWELRY	Cole Information
	LA CHIQUITA CONCESSIONS	Cole Information
	SOUND FACTORY	Cole Information
	GLAMOUR FASHION 4 LESS	Cole Information
	AMIGOS JEWELRY	Cole Information
	VIVA SHOES	Cole Information
	SPORTSWEAR SHOP	Cole Information

909 FULTON MALL

- <u>Year</u> <u>Uses</u>
- 2012 LUFTENBURGS BRIDAL & TUXEDO CENTER

Source

R.L. Polk & Co Publishers R.L. Polk & Co Publishers

ion Services ion Services

Source

Cole Information Services

<u>Year</u>	<u>Uses</u>
2007	LUFTENBURGS BRIDAL
913 FULT	ON MALL
<u>Year</u>	<u>Uses</u>
2012	EL PATRON
917 FULT	ON MALL
<u>Year</u>	<u>Uses</u>
2012	BEAUTY TOWN
926 FULT	ON MALL
<u>Year</u>	<u>Uses</u>
2012	SUGAR SUGAR
2007	FAMILY TOWN
931 FULT	ON MALL
<u>Year</u>	<u>Uses</u>
2012	CHINA EXPRESS
2007	CHINA EXPRESS
932 FULT	ON MALL
<u>Year</u>	<u>Uses</u>
2012	TRES HERMANOS

Source Cole Information Services

Source **Cole Information Services**

Source Cole Information Services

<u>Source</u> Cole Information Services **Cole Information Services**

Source **Cole Information Services Cole Information Services**

Y **Source** 2 **Cole Information Services** 2007 **GALERIA MEXICO** SHOE & CLOTHING MART INC SAAB ALI

933 FULTON MALL

<u>Year</u>	<u>Uses</u>
2012	JOYERIA MEXICO
2007	JOYERIA MEXICO
	SERVICIOS DE INMIGRACION LA VILLA

938 FULTON MALL

<u>lses</u>
AKERY EXPRESS
AKERY EXPRESS

944 FULTON MALL

<u>Year</u>	<u>Uses</u>
2012	TOMMYS

Cole Information Services Cole Information Services Cole Information Services

<u>Source</u>

Cole Information Services Cole Information Services Cole Information Services

Source **Cole Information Services Cole Information Services**

Source **Cole Information Services**

950 FULTON MALL

<u>Year</u>	<u>Uses</u>
2012	AMIGOS SERVICIOS PROFESIONALES
	DOWNTOWN ASSOCIATION OF FRESNO
2007	THE MOBILE COFFEE CO
	AMIGOS SERVICIOS PROFESSIONALS
	CANDELARIA ARROYO
	LE PETT CAF
	MARILYNS SALON

966 FULTON MALL

<u>Year</u>	<u>Uses</u>	<u>Source</u>
2012	TRES HERMANOS	Cole Information Services
2007	TRES HERMANOS INC	Cole Information Services

FULTON ST

690 FULTON ST

<u>Year</u>	<u>Uses</u>
1947	Clovis Steam Laundry C L Roberts
1942	Clovis Steam Laundry E E Kenneaster
1937	Clovis Steam Laundry E E Kenneaster
1932	Clovis Steam Laundry E E Kenneaster

701 FULTON ST

<u>Year</u>	<u>Uses</u>	<u>Source</u>
2002	WILSHIRE PAINT CO paint mfrs	R.L. Polk & Co Publishers
1996	СО	R.L. Polk & Co Publishers
	WILSHIRE PAINT	R.L. Polk & Co Publishers
1990	Johnson Myrtle	R.L. Polk & Co Publishers
	Wilshire Paint Co the	R.L. Polk & Co Publishers
1986	Johnson Myrtle	R.L. Polk & Co Publishers
	Wilshire Paint Co The	R.L. Polk & Co Publishers
1980	Hathaway E	R.L. Polk & Co Publishers
	Andrews Andrews Thaxter Jones & Baxter lwyrs	R.L. Polk & Co Publishers
	Wilshire Paint Co The	R.L. Polk & Co Publishers
1975	Wilsh L e Paint Co The	R.L. Polk & Co Publishers
1970	Wilshire Paint Co The whol	R.L. Polk & Co Publisher
1965	WILSHIRE PAINT CO THE	R.L. Polk & Co Publisher

<u>Source</u>

Cole Information Services Cole Information Services

Source

R.L. Polk & Co Publishers
R.L. Polk & Co Publishers
R.L. Polk & Co Publishers
R.L. Polk & Co Publishers

3603526-6	

702 FULTON ST

<u>Year</u>	<u>Uses</u>	<u>Source</u>
2002	Trujillo Fabiola M 0 M+	R.L. Polk & Co Publishers
1990	Ward Ivan	R.L. Polk & Co Publishers
1986	Frey Margt E	R.L. Polk & Co Publishers
1980	Frey F	R.L. Polk & Co Publishers

703 FULTON ST

<u>Year</u>	<u>Uses</u>	<u>Source</u>
2002	Anderson Marilyn C B	R.L. Polk & Co Publishe
1990	Holland Raymond	R.L. Polk & Co Publishe
1986	Harper E I	R.L. Polk & Co Publishe
1980	Harper E I	R.L. Polk & Co Publishe

704 FULTON ST

<u>Year</u>	<u>Uses</u>	<u>Source</u>
2002	FULTON ST	R.L. Polk & Co Publish
	Not Verified 6 Apts	R.L. Polk & Co Publishe
1990	Brittain M	R.L. Polk & Co Publish
1986	Brittain M	R.L. Polk & Co Publishe
1980	Waite E	R.L. Polk & Co Publish
1970	Vacant	R.L. Polk & Co Publishe

705 FULTON ST

<u>Year</u>	<u>Uses</u>	<u>Sour</u>
1990	Rico Angelica	R.L. F
1986	Benton Betty	R.L. F
1980	Benton B E	R.L. F
1970	Vacant	R.L. F

706 FULTON ST

<u>Year</u>	<u>Uses</u>
1990	Austin Doris
1986	Courtney Mary
1980	Muckey L

707 FULTON ST

<u>Year</u>	<u>Uses</u>
1990	Scott Lula
1986	Me Arthur Frances
1980	Mc Arth H

Polk	&	Со	Publishers
Polk	&	Со	Publishers
Polk	&	Co	Publishers
Polk	&	Co	Publishers
	Polk Polk	Polk & Polk &	Polk & Co Polk & Co

hers hers hers hers hers her

<u>rce</u>

R.L. Polk & Co Publishers
R.L. Polk & Co Publishers
R.L. Polk & Co Publishers
R.L. Polk & Co Publisher

<u>Source</u>

R.L. Polk & Co Publishers R.L. Polk & Co Publishers R.L. Polk & Co Publishers

<u>Source</u>

R.L. Polk & Co Publishers R.L. Polk & Co Publishers R.L. Polk & Co Publishers

<u>Year</u> <u>Uses</u>

1965 ANDREWS ANDREWS 6 THAXTER LWYRS

708 FULTON ST

<u>Year</u>	<u>Uses</u>
1990	Jenison Geo
1986	Flores Emily
1980	Newsome M
1970	Vacant

709 FULTON ST

<u>Year</u>	<u>Uses</u>	<u>Source</u>
1990	Mitchell Henry	R.L. Polk & Co Publishers
1986	Parsons Opal	R.L. Polk & Co Publishers
1980	Parsons J	R.L. Polk & Co Publishers

710 FULTON ST

<u>Year</u>	Uses	<u>Source</u>
2002	Murphy Ruth	R.L. Polk & Co Publishers
1990	Dobson Gilbert	R.L. Polk & Co Publishers
1986	k Decker Beverly	R.L. Polk & Co Publishers
1980	Romero P	R.L. Polk & Co Publishers
1975	Andrews Andrews Thaxter Jones & Baxter lwyrs	R.L. Polk & Co Publishers
1965	LOPEZ THOS F LWYR	R.L. Polk & Co Publisher
	GARDNER JAMES A LWYR	R.L. Polk & Co Publisher

711 FULTON ST

<u>Year</u>	<u>Uses</u>
1970	Jensen Camera Repair

712 FULTON ST

<u>Year</u>	<u>Uses</u>
2012	712 DESIGN STUDIO
2002	Not Verified 5 Apts
1990	Pruett June
	Wilshire Paint Co Annex
1986	La Rocca J M
	Wilshire Paint Co Annex
1980	La Rocca J M
	Vacant

Source

R.L. Polk & Co Publisher

Source

R.L. Polk & Co Publishers R.L. Polk & Co Publishers R.L. Polk & Co Publishers R.L. Polk & Co Publisher

R.L. Polk & Co Publishers
R.L. Polk & Co Publishers
R.L. Polk & Co Publisher
R.L. Polk & Co Publisher

Source

R.L. Polk & Co Publisher

Source

Cole Information Services R.L. Polk & Co Publishers R.L. Polk & Co Publishers

<u>Year</u>	<u>Uses</u>
1980	Associated Tobacco & Candy Co whol
1975	Associated Tobacco & Candy Co whol
	Vacant
1970	Associated Tobacco & Candy Co whol
1965	ASSOCIATED TOBACCO & CANDY CO WHOL

713 FULTON ST

<u>Year</u>	<u>Uses</u>	<u>Source</u>
1990	Leon Albert	R.L. Polk & Co Publishers
1986	Rosas R	R.L. Polk & Co Publishers
1980	Rosas R	R.L. Polk & Co Publishers

714 FULTON ST

<u>Year</u>	<u>Uses</u>	<u>Source</u>
1990	Benedict Marian	R.L. Polk & Co Publishers
1986	Cabral G	R.L. Polk & Co Publishers
1980	Cabral G	R.L. Polk & Co Publishers

715 FULTON ST

<u>Year</u>	<u>Uses</u>	<u>Source</u>
1990	Kroeker Harvey	R.L. Polk & Co Pu
1986	Kroeker Harvey	R.L. Polk & Co Pu
1980	Kroeker L	R.L. Polk & Co Pu
1965	HELM COMPANY INVESTMENTS	R.L. Polk & Co Pu

716 FULTON ST

<u>Year</u>	<u>Uses</u>	2
1990	Van Ray M	ł
1986	Van Ray G	I
1980	Van Ray G	I
1975	Helm Company investments	I

717 FULTON ST

<u>Year</u>	<u>Uses</u>	<u>Source</u>
2002	Perez Manuel M El	R.L. Polk &
1990	Harris F	R.L. Polk &
1986	Harris M	R.L. Polk &
1980	Harris M	R.L. Polk &
1975	Capital Credit Corporation Of Fresno collections splsts	R.L. Polk &

<u>Source</u>

R.L. Polk & Co Publishers
R.L. Polk & Co Publishers
R.L. Polk & Co Publishers
R.L. Polk & Co Publisher
R.L. Polk & Co Publisher

R.L.	Polk	&	Со	Publishers
R.L.	Polk	&	Co	Publishers
R.L.	Polk	&	Со	Publishers

R.L. Polk & Co Publishers	
R.L. Polk & Co Publishers	
R.L. Polk & Co Publishers	
R.L. Polk & Co Publisher	

<u>Source</u>

R.L. Polk & Co Publishers
R.L. Polk & Co Publishers
R.L. Polk & Co Publishers
R.L. Polk & Co Publishers

R.L.	Polk	&	Со	Publishers
R.L.	Polk	&	Co	Publishers
R.L.	Polk	&	Co	Publishers
R.L.	Polk	&	Co	Publishers
R.L.	Polk	&	Со	Publishers

<u>Year</u> <u>Uses</u>

1965 VACANT

718 FULTON ST

<u>Year</u>	<u>Uses</u>
2002	Not Verified 9 Apts
1990	Wallace D
1986	Wallace B
1980	Wallace B
1975	Vacant
1965	VACANT

719 FULTON ST

<u>Year</u>	<u>Uses</u>	<u>Source</u>
1990	Firestein Wm	R.L. Polk & Co Publisher
1986	Firestien W	R.L. Polk & Co Publisher
1980	Ulrich R	R.L. Polk & Co Publisher
1975	Vacant	R.L. Polk & Co Publisher
1970	Margos phonograph records	R.L. Polk & Co Publisher
1965	MARGOS RADIOS	R.L. Polk & Co Publisher

720 FULTON ST

<u>Year</u>	<u>Uses</u>	<u>Source</u>
1990	Gray Min	R.L. Polk &
1986	Gray Min	R.L. Polk &
1975	Vacant	R.L. Polk &
1970	Daniels Columbia Furniture Co Whse	R.L. Polk &
1965	DANIELS COLUMBIA FURNITURE CO	R.L. Polk &
	VACANT	R.L. Polk &
	WHSE	R.L. Polk &

721 FULTON ST

<u>Year</u>	<u>Uses</u>	<u>Sc</u>
1990	Vacant	R.I
	r Arikawa F	R.I
1986	Vacant	R.I
	Houser Lou Ella	R.I
1980	Lynn Alice J	R.I
	Andys Owl Club card room & restr	R.I
1975	Andys Owl Club card room & restr	R.I
	Owl Barber Shop	R.I

<u>Source</u>

R.L. Polk & Co Publisher

<u>Source</u>

R.L. Polk & Co Publishers R.L. Polk & Co Publisher

R.L. Polk & Co Publishers
R.L. Polk & Co Publishers
R.L. Polk & Co Publishers
R.L. Polk & Co Publishers
R.L. Polk & Co Publisher
R.L. Polk & Co Publisher

R.L. Polk & Co Publishers	
R.L. Polk & Co Publishers	
R.L. Polk & Co Publishers	
R.L. Polk & Co Publisher	

ource

R.L. Polk & Co Publishers
R.L. Polk & Co Publishers

<u>Year</u> <u>Uses</u>

1970	Owl Barber Shop
	Andys Owl Club card room & restr
1965	ANDYS OWL CLUB CARD ROOM & RESTR
	OWL BARBER SHOP

722 FULTON ST

<u>Year</u>	<u>Uses</u>	<u>So</u>
1990	Zepeda Julia	R.L
1986	Zepeda Julia	R.L
1980	Seivera L	R.L

723 FULTON ST

<u>Year</u>	<u>Uses</u>	<u>Source</u>
1970	Vacant	R.L. Polk & Co Publisher
1965	TOROSIAN INSURANCE AGENCY	R.L. Polk & Co Publisher
	BOYAJIAN ONNIG REAL ESTATE	R.L. Polk & Co Publisher

726 FULTON ST

<u>Year</u>	<u>Uses</u>	<u>Source</u>
1970	Vacant	R.L. Polk & Co Publisher
1965	VACANT	R.L. Polk & Co Publisher

727 FULTON ST

<u>Year</u>	<u>Uses</u>	<u>Source</u>
1990	Parking Lot	R.L. Polk & Co Pul
1986	Parking Lot	R.L. Polk & Co Pul
1980	Parking Lot	R.L. Polk & Co Pul
1975	Leos Garage	R.L. Polk & Co Pul
1970	Missirlian Leon auto repr	R.L. Polk & Co Pul
1965	MISSIRLIAN LEON AUTO REPR	R.L. Polk & Co Pul

728 FULTON ST

<u>Year</u>	<u>Uses</u>
1990	Vacant

732 FULTON ST

<u>Year</u>	<u>Uses</u>
2012	MECCA BILLIARDS
	MECCA BILLIARDS
2007	MECCA BILLIARDS

Source

R.L. Polk & Co Publisher R.L. Polk & Co Publisher R.L. Polk & Co Publisher R.L. Polk & Co Publisher

<u>Source</u>

R.L.	Polk	&	Со	Publishers
R.L.	Polk	&	Co	Publishers
R.L.	Polk	&	Со	Publishers

R.L. Polk & Co Publishers
R.L. Polk & Co Publishers
R.L. Polk & Co Publishers
R.L. Polk & Co Publishers
R.L. Polk & Co Publisher
R.L. Polk & Co Publisher

<u>Source</u>

R.L. Polk & Co Publishers

<u>Source</u>

Cole Information Services Cole Information Services Cole Information Services

<u>Year</u>	<u>Uses</u>
2002	MECCA BILLIARDS billiard equip/supl
1996	MECCA BILLIARDS
1990	Mecca Billiard room & sup ret
1986	Vacant
1980	West Type
	Thomas Lithograph & Printing Co
1975	Thomas Lithograph & Printing Co
1970	Thomas Lithograph & Printing Co
1965	THOMAS LIT HUGRAPH & PRINTING CO

734 FULTON ST

<u>Year</u>	<u>Uses</u>
1975	Vacant

736 FULTON ST

<u>Year</u>	<u>Uses</u>	<u>Source</u>
2012	VISUAL VARIANCE	Cole Infor
	SPECIALIZE FLOOR COVERING	Cole Infor
1980	Sun Stereo	R.L. Polk
1975	Vacant	R.L. Polk
1970	Vacant	R.L. Polk
1965	WALTER D N & E & CO WHOL RUGS	R.L. Polk

742 FULTON ST

<u>Year</u>	<u>Uses</u>	<u>Source</u>
1980	Warehouse Sound Co	R.L. Polk & Co Publishe
1975	Cole Mildred Draperies Inc	R.L. Polk & Co Publishe
1970	Cole Mildred Draperies Inc draperies	R.L. Polk & Co Publishe
1965	COLE MILDRED DRAPERIES DRAPERIES	R.L. Polk & Co Publishe

745 FULTON ST

<u>Year</u>	<u>Uses</u>	<u>Source</u>
2012	THE TALUS PROJECT INC	Cole Information Services
1990	Goodyear Tire Center	R.L. Polk & Co Publishers
	Good Guys Tire Center tire d Ir & repr	R.L. Polk & Co Publishers
	Good Guys Tire Center tire d Ir & repr	R.L. Polk & Co Publishers
	Goodyear Tire Center	R.L. Polk & Co Publishers
1986	Goodyear Tire Center	R.L. Polk & Co Publishers
	Goodyear Tire Center	R.L. Polk & Co Publishers
1980	Goodyear Tire & Rubber Co	R.L. Polk & Co Publishers

<u>Source</u>

R.L. Polk & Co Publishers
R.L. Polk & Co Publishers
R.L. Polk & Co Publisher
R.L. Polk & Co Publisher

<u>Source</u>

R.L. Polk & Co Publishers

Cole Information Services
Cole Information Services
R.L. Polk & Co Publishers
R.L. Polk & Co Publishers
R.L. Polk & Co Publisher
R.L. Polk & Co Publisher

R.L.	Polk	&	Со	Publishers
R.L.	Polk	&	Со	Publishers
R.L.	Polk	&	Со	Publisher
R.L.	Polk	&	Со	Publisher

Cole Information Services
R.L. Polk & Co Publishers

<u>Year</u>	<u>Uses</u>
1980	Goodyear Tire & Rubber Co
1975	Goodyear Tire & Rubber Co
	Goodyear Tire & Rubber Co
1970	Merchants Auto Park
	Merchants Auto Park
1965	MERCHANTS AUTO PARK
	MERCHANTS AUTO PARK
1942	Hammond Michi used cars
1937	Vardeman L S used cars
1932	Vacant
1927	Tucker Fred used

750 FULTON ST

<u>Year</u>	<u>Uses</u>	<u>Source</u>
1980	Vacant	R.L. Polk & Co Publisher
1975	U S Hobbies Inc	R.L. Polk & Co Publisher
1970	Vacant	R.L. Polk & Co Publisher
1965	VACANT	R.L. Polk & Co Publisher

752 FULTON ST

<u>Year</u>	<u>Uses</u>
1980	Saga West Publishing Co publrs
	Davis Advertising
1975	Saga West Publishing Co publrs
	Davis Advertising
1970	Davis Advertising
	Scott Earle E archt
	Saga West Publishing Co publrs
1965	DAVIS CLIFF ADVERTISING
	SCOTT EARLE E ARCHT
	SAGA WEST PUBLISHING CO PUBLRS

760 FULTON ST

<u>Year</u>	<u>Uses</u>	<u>Source</u>
2012	DOWNTOWN AUTO CARE	Cole Informat
2007	DOWNTOWN AUTO CARE	Cole Informat
2002	DOWNTOWN AUTO CARE auto rpr & serv	R.L. Polk & C
1996	DOWNTOWN AUTO CARE	R.L. Polk & C
	PARTS INC	R.L. Polk & C

<u>Source</u>

R.L. Polk & Co Publishers
R.L. Polk & Co Publishers
R.L. Polk & Co Publishers
R.L. Polk & Co Publisher
R.L. Polk & Co Publishers

R.L. Polk & Co Publishers
R.L. Polk & Co Publishers
R.L. Polk & Co Publisher
R.L. Polk & Co Publisher

<u>Source</u>

R.L. Polk & Co Publishers
R.L. Polk & Co Publishers
R.L. Polk & Co Publishers
R.L. Polk & Co Publishers
R.L. Polk & Co Publisher

Cole Information Services
Cole Information Services
R.L. Polk & Co Publishers
R.L. Polk & Co Publishers
R.L. Polk & Co Publishers

<u>Year</u>	<u>Uses</u>
1996	P & J FRESNO
1990	Parnelli Jones tire dirs
1986	Gottschalks Auto Center
1980	Gottschalk E & Co Inc auto center
1975	Gottachalk E & Co Inc auto center
1970	Gottschalks E & Co Inc Auto Center
1965	GOTTSCHALKS E & CO INC AUTO
	CENTER

800 FULTON ST

<u>Year</u>	<u>Uses</u>
1980	Vacant
1970	National Bank Of Agriculture Admn Hqs

801 FULTON ST

<u>Year</u>	<u>Uses</u>	5
1990	Story Dorothy	F
1986	Lerrigo Snyder Nibler Moss & Barryman lwyrs	F
	Krigbaum Mary	F
1980	Mooney L	F
1975	Wild Christensen Carter & Hamlin Iwyrs	F
1965	WILD CHRISTENSEN CARTER & BLANK LWYRS	F
	A VACANT	F
	PLAZA BARBER SHOP	F

802 FULTON ST

<u>Year</u>	<u>Uses</u>	<u>Source</u>
1990	Fulton & Inyo Parking Lot No 6a	R.L. Polk & Co
	Bach Emma Mrs	R.L. Polk & Co
1986	Bach Emma Mrs	R.L. Polk & Co
	Coleman Wm H Iwyr	R.L. Polk & Co
	Fulton & Inyo Parking Lot No 6a	R.L. Polk & Co
1980	Naughton Thos R	R.L. Polk & Co
	Fulton & Inyo Parking Lot No 6a	R.L. Polk & Co
1975	Fulton & Inyo Parking Lot No 6a	R.L. Polk & Co
1970	Vacant	R.L. Polk & Co
	Fulton & Inyo Parking Lot	R.L. Polk & Co
1965	FULTON F INYO PARKING LOT	R.L. Polk & Co

<u>Source</u>

R.L. Polk & Co Publishers
R.L. Polk & Co Publishers
R.L. Polk & Co Publisher
R.L. Polk & Co Publisher
R.L. Polk & Co Publisher

<u>Source</u>

R.L. Polk & Co Publishers R.L. Polk & Co Publisher

<u>Source</u>

R.L.	Polk	&	Co	Publishers
R.L.	Polk	&	Co	Publishers
R.L.	Polk	&	Co	Publishers
R.L.	Polk	&	Co	Publishers
R.L.	Polk	&	Co	Publishers
R.L.	Polk	&	Со	Publisher
R.L.	Polk	&	Co	Publisher
R.L.	Polk	&	Со	Publisher

R.L. Polk & Co Publishers
R.L. Polk & Co Publishers
R.L. Polk & Co Publisher
R.L. Polk & Co Publisher
R.L. Polk & Co Publisher

803 FULTON ST

<u>Year</u>	<u>Uses</u>	<u>Sc</u>
1990	Dirkaen I	R.I
1986	Dirksen I	R.I
	Bennett Catherine Adams Iwyr	R.I
1980	Johnson L	R.I
1970	Reliable Agency Of Fresno emp agcy	R.I
1965	VACANT	R.I

804 FULTON ST

<u>Year</u>	<u>Uses</u>	<u>Source</u>
1990	Mitchell John	R.L. Polk & Co Publishers
1986	ABurns Leana	R.L. Polk & Co Publishers
1980	La Rock S	R.L. Polk & Co Publishers

805 FULTON ST

<u>Year</u>	<u>Uses</u>	<u>Source</u>
1990	Paxton Nana	R.L. Polk & Co Publishers
1986	Clifford A M	R.L. Polk & Co Publishers
1980	Clfford A M	R.L. Polk & Co Publishers
1970	Vacant	R.L. Polk & Co Publisher
1965	VACANT	R.L. Polk & Co Publisher

806 FULTON ST

<u>Year</u>	<u>Uses</u>	<u>Source</u>
2002	Omspoch Mary K	R.L. Polk & Co Publishe
1990	Black Lula	R.L. Polk & Co Publishe
1986	Black Lula	R.L. Polk & Co Publishe
1980	Kemplin Whitt	R.L. Polk & Co Publishe

807 FULTON ST

<u>Year</u>	<u>Uses</u>
2002	Hopkins Katie B
1990	Hildebrand R P
1986	Hildebrand R P
1980	Hildebrand R P
1965	MAYLING CAFE

808 FULTON ST

<u>Year</u>	<u>Uses</u>
1990	Lotz Edgar

ource

R.L.	Polk	&	Со	Publishers
R.L.	Polk	&	Co	Publishers
R.L.	Polk	&	Co	Publishers
R.L.	Polk	&	Со	Publishers
R.L.	Polk	&	Со	Publisher
R.L.	Polk	&	Со	Publisher

R.L.	Polk	&	Co	Publishers
R.L.	Polk	&	Co	Publishers
R.L.	Polk	&	Со	Publishers
R.L.	Polk	&	Со	Publisher
R.L.	Polk	&	Со	Publisher

R.L.	Polk	&	Со	Publishers
R.L.	Polk	&	Co	Publishers
R.L.	Polk	&	Co	Publishers
R.L.	Polk	&	Со	Publishers

<u>Source</u>

R.L. Polk & Co Publishers
R.L. Polk & Co Publishers
R.L. Polk & Co Publishers
R.L. Polk & Co Publishers
R.L. Polk & Co Publisher

<u>Source</u>

R.L. Polk & Co Publishers

<u>Year</u>	<u>Uses</u>
1986	Lotz Edgar
1980	Bandy W H
	Eggebraaten And Associates certified shorthand reporters

809 FULTON ST

<u>Year</u>	<u>Uses</u>	<u>Source</u>
2002	Not Verified 11 Apts	R.L. Polk & Co Publishers
1990	Vartanian Durkine	R.L. Polk & Co Publishers
1986	Vartanian Durkee	R.L. Polk & Co Publishers
1980	Wallingford C	R.L. Polk & Co Publishers
1970	Vacant	R.L. Polk & Co Publisher

810 FULTON ST

<u>Year</u>	<u>Uses</u>	<u>Source</u>
1990	Sanossian Garabed	R.L. Polk & Co Publishers
1986	Frost Ed	R.L. Polk & Co Publishers
1980	Sommers B	R.L. Polk & Co Publishers
1970	Vacant	R.L. Polk & Co Publisher

811 FULTON ST

<u>Year</u>	<u>Uses</u>
1980	Fresno County Water Works Dists
1970	Vacant
1965	MC DERMOTT WM J LWYR

812 FULTON ST

<u>Year</u>	<u>Uses</u>
1990	Huff G
1986	Huff G
1980	Huff G
1970	STREET CONTINUED
	Vacant

813 FULTON ST

<u>Year</u>	<u>Uses</u>	<u>Source</u>
1990	Lopez Joe M	R.L. Polk & Co Publishers
1986	Lopez Jose M	R.L. Polk & Co Publishers
1980	Lopez M	R.L. Polk & Co Publishers
1965	FENNELL REX E	R.L. Polk & Co Publisher

<u>Source</u>

R.L. Polk & Co Publishers
R.L. Polk & Co Publishers
R.L. Polk & Co Publishers

C

<u>Source</u>

R.L. Polk & Co Publishers
R.L. Polk & Co Publisher
R.L. Polk & Co Publisher

<u>Source</u>

R.L. Polk & Co Publishers
R.L. Polk & Co Publishers
R.L. Polk & Co Publishers
R.L. Polk & Co Publisher
R.L. Polk & Co Publisher

<u>Year</u> <u>Uses</u>

1965 PLAZA HOTEL

814 FULTON ST

<u>Year</u>	<u>Uses</u>
1990	Johnsey Aubrey
1986	Oglivie James
1980	Goode R

815 FULTON ST

<u>Year</u>	<u>Uses</u>
1990	Garrison Albert
1986	Garrison Albert
1965	GOMES F LOUTIS LWYR
	MILLER P J CO LEATHER GOODS

816 FULTON ST

<u>Year</u>	<u>Uses</u>	<u>Source</u>
1990	Lukken Carl	R.L. Polk & Co Publisher
1986	Lukkem Carl	R.L. Polk & Co Publisher
1980	Thornton H	R.L. Polk & Co Publisher
1965	BELYEA GEO F ACCT	R.L. Polk & Co Publisher
	BELYEA GEO P JR	R.L. Polk & Co Publisher

817 FULTON ST

<u>Year</u>	<u>Uses</u>	<u>Source</u>
1990	Licon Esther	R.L. Polk & Co Publishers
1986	Lehr Nathelia	R.L. Polk & Co Publishers
1980	Mallard K	R.L. Polk & Co Publishers
1965	AMERICAN CONTINENTAL VAN LINES	R.L. Polk & Co Publisher
	GLOBAL VAN LINES INC	R.L. Polk & Co Publisher
	HORSFIELD JAMES H	R.L. Polk & Co Publisher

818 FULTON ST

<u>Year</u>	<u>Uses</u>	<u>Source</u>
1990	Fields Dorothy	R.L. Polk & Co Publi
1986	Fields Dorothy	R.L. Polk & Co Publi
1980	Mallard P	R.L. Polk & Co Publi
1965	BJORKLUND VERNON E LWYR	R.L. Polk & Co Publi

Source

R.L. Polk & Co Publisher

<u>Source</u>

R.L. Polk & Co Publishers R.L. Polk & Co Publishers R.L. Polk & Co Publishers

Source

R.L. Polk & Co Publishers R.L. Polk & Co Publishers R.L. Polk & Co Publisher R.L. Polk & Co Publisher

ers ers ers er er

R.L.	Polk	&	Со	Publishers
R.L.	Polk	&	Co	Publishers
R.L.	Polk	&	Co	Publishers
R.L.	Polk	&	Со	Publisher

819 FULTON ST

<u>Year</u>	<u>Uses</u>
1990	Ogilvie James
1986	Chafian Arax
1980	Pinque Alma M
1970	Cave Hubert H real est
1965	WHSE
	A & M AMERICAN FURNITURE CO

820 FULTON ST

<u>Year</u>	<u>Uses</u>	<u>Source</u>
1990	Bosquez Ruben	R.L. Polk & Co Publisher
1986	Johnson A	R.L. Polk & Co Publisher
1980	Ramirez C	R.L. Polk & Co Publisher

821 FULTON ST

<u>Year</u>	<u>Uses</u>	<u>Source</u>
1990	Hevle A	R.L. Polk & Co Publishe
1986	Hevle A	R.L. Polk & Co Publisher
1980	Hummell J	R.L. Polk & Co Publishe

822 FULTON ST

<u>Year</u>	<u>Uses</u>
2002	DScott Michael D
	Demery Cleo E E
	Scott Michelle L
1990	Hartog M
1986	Hartog M
1980	Hartog L

823 FULTON ST

<u>Year</u>	<u>Uses</u>
1965	VACANT

825 FULTON ST

<u>Year</u>	<u>Uses</u>	
1965	VACANT	
826 FULTON ST		

<u>Year</u>	<u>Uses</u>
1965	HOTEL REY

<u>Source</u>

R.L. Polk & Co Publishers
R.L. Polk & Co Publishers
R.L. Polk & Co Publishers
R.L. Polk & Co Publisher
R.L. Polk & Co Publisher
R.L. Polk & Co Publisher

~

R.L. Polk & Co Publishers	
R.L. Polk & Co Publishers	
R.L. Polk & Co Publishers	

R.L. Polk & Co Publishers
R.L. Polk & Co Publishers
R.L. Polk & Co Publishers

<u>Source</u>

R.L. Polk & Co Publishers
R.L. Polk & Co Publishers

<u>Source</u>

R.L. Polk & Co Publisher

<u>Source</u> R.L. Polk & Co Publisher

<u>Source</u> R.L. Polk & Co Publisher

<u>Year</u><u>Uses</u>

1965 BOYAJIAN ONNIG

827 FULTON ST

 Year
 Uses

 1965
 VACANT

835 FULTON ST

<u>Year</u>	<u>Uses</u>
1990	Gay Twenty Fashions Inc womens c lo
1986	Gay Twenty Fashions Inc womens do
1980	Gay Twenty Fashions Inc womens do
1975	Gay Twenty Fashions Inc womens do
1970	Gay Twenty Fashions Inc womens do
1965	GAY TWENTY FASHIONS INC WOMENS CLO

837 FULTON ST

<u>Year</u>	<u>Uses</u>	<u>Source</u>
1975	Vacant	R.L. Polk & Co Publishers
1965	YOSEMITE HOTEL	R.L. Polk & Co Publisher
	SHEIDLER WANDA MRS	R.L. Polk & Co Publisher

843 FULTON ST

<u>Year</u> <u>Uses</u>

1965 FULTON FURNITURE CO

845 FULTON ST

<u>Year</u>	<u>Uses</u>
1990	Fashion Wear Accessories womens do
1986	Fashion Flair womens do
1980	Bread Box The restr

849 FULTON ST

<u>Year</u>	<u>Uses</u>
1965	VARSENS FURNITURE

851 FULTON ST

<u>Year</u>	<u>Uses</u>
1980	Hollingshead A M

<u>Source</u>

R.L. Polk & Co Publisher

<u>Source</u>

R.L. Polk & Co Publisher

<u>Source</u>

R.L. F	olk &	Co	Publishers
R.L. F	olk &	Co	Publishers
R.L. F	olk &	Co	Publishers
R.L. F	olk &	Co	Publishers
R.L. F	olk &	Со	Publisher
R.L. F	olk &	Со	Publisher

<u>Source</u>

R.L. Polk & Co Publisher

<u>Source</u>

R.L. Polk & Co Publishers
R.L. Polk & Co Publishers
R.L. Polk & Co Publishers

<u>Source</u>

R.L. Polk & Co Publisher

<u>Source</u>

R.L. Polk & Co Publishers

855 FULTON ST

<u>Year</u>	<u>Uses</u>
1990	Dalenas College of Beauty addl ap
1986	Dalenas College Of Beauty add! sp
1980	Spomer Earl G optom
1975	Spomer Earl G optom

860 FULTON ST

<u>Year</u>	<u>Uses</u>	<u>Sour</u>
1990	Gottachalks dept store	R.L. F
1986	Gottschalks dept store	R.L. F
	Lewis Travel Service	R.L. F
	Gottschalks Garden Restaurant	R.L. F
	Gottschalks Beauty Salon	R.L. F
1980	Gottschalk E & Co Inc dept store	R.L. F
	Lewis Travel Service	R.L. F
	Gottschalks Garden Restaurant	R.L. F
	Gottechalks Beauty Salon	R.L. F
1975	Gottschalk E & Co Inc dept store	R.L. F
	Gottschalks Garden Restaurant	R.L. F
	Gottschalks Photo Studio	R.L. F
	United Airlines Ticket Ofc	R.L. F
	Gottschalks Beauty Salon	R.L. F
1970	Gottschalk E & Co Inc dept store	R.L. F
1965	GOTTSCHALK E & CO INC DEPT	R.L. F
	STORE	R.L. F
	U S POST OFFICE STA NO	R.L. F

865 FULTON ST

<u>Year</u>	<u>Uses</u>	<u>Source</u>
1990	Dalenas College of Beauty	R.L. Polk
1986	Dalenas College Of Beauty	R.L. Polk
1980	Delenas College Of Beauty	R.L. Polk
1975	Marinello Beauty College	R.L. Polk
	Marinello Beauty Supply retail beauty sup	R.L. Polk

875 FULTON ST

<u>Year</u>	<u>Uses</u>
1990	Dalenas College of Beauty addl sp
1986	Dalenas College Of Beauty add! sp

Source

R.L. Polk & Co Publishers R.L. Polk & Co Publishers R.L. Polk & Co Publishers R.L. Polk & Co Publishers

<u>rce</u>

R.L. Polk & Co Publishers
R.L. Polk & Co Publishers
R.L. Polk & Co Publisher

& Co Publishers & Co Publishers & Co Publishers & Co Publishers & Co Publishers

Source

R.L. Polk & Co Publishers R.L. Polk & Co Publishers

<u>Year</u>	<u>Uses</u>
1980	Salad Bar restr
1975	Kinney Shoes retail shoes

887 FULTON ST

<u>Year</u>	<u>Uses</u>
1990	Three Dollar & Nine Cent Store dept store
1986	Vacant
1980	Berkeleys womens do
1975	Berkeleys Ransohofms womens do
1970	Berkeleys womens do
1965	BERKELEYS WOMENS CLO

890 FULTON ST

<u>Year</u>	<u>Uses</u>
1932	Jewett Jos Helen auto wrecker

900 FULTON ST

<u>Year</u>	<u>Uses</u>
1990	Crossland Crossland Chambers & Mac Arthur

901 FULTON ST

<u>Year</u>	<u>Uses</u>	<u>Source</u>
1986	Vacant	R.L. Polk & Co Pu
1980	Owdom Deborah D lwyr	R.L. Polk & Co Pu
	Fleharty & Berg lwyrs	R.L. Polk & Co Pu
1975	Vacant	R.L. Polk & Co Pu
	Rockas Chris E lwyr	R.L. Polk & Co Pu
1970	Vacant	R.L. Polk & Co Pu
	Vacant	R.L. Polk & Co Pu
1965	VACANT	R.L. Polk & Co Pu
	MEYERS ROST H ACCT	R.L. Polk & Co Pu

902 FULTON ST

<u>Year</u>	<u>Uses</u>	<u>Source</u>
1990	Vacant	R.L. Polk & Co Publishers
1986	Harvest House Coffee Shop	R.L. Polk & Co Publishers
	Woolworth F W Co dept store	R.L. Polk & Co Publishers
1980	Quip Systems	R.L. Polk & Co Publishers
	Harvest House Coffee Shop restr	R.L. Polk & Co Publishers
	Woolworth F W Co dept store	R.L. Polk & Co Publishers

<u>Source</u>

R.L. Polk & Co Publishers R.L. Polk & Co Publishers

<u>Source</u>

R.L. Polk & Co Publishers
R.L. Polk & Co Publishers
R.L. Polk & Co Publishers
R.L. Polk & Co Publishers
R.L. Polk & Co Publisher
R.L. Polk & Co Publisher

<u>Source</u>

R.L. Polk & Co Publishers

<u>Source</u>

R.L. Polk & Co Publishers

R.L. Polk & Co Publishers
R.L. Polk & Co Publishers
R.L. Polk & Co Publisher

R.L. Polk & Co Publishers
R.L. Polk & Co Publishers

<u>Year</u>	<u>Uses</u>		
1975	Wild M Bruce Iwyr		
	Harvest House Coffee Shop restr		
	Woolworth F W Co dept store		
1970	Sequoia Room restr		
	Woolworth F W Co dept store		
1965	WOOLWORTH F W CO VARIETY STOR		
	SEQUOIA ROOM RESTR		

903 FULTON ST

<u>Year</u>	<u>Uses</u>	
1975	Vacant	
1970	Capital Credit Corp Of Fresno	
1965	SECURITY BANK BULDOG	
	FULTON ST	
	VACANT	

904 FULTON ST

<u>Year</u>	<u>Uses</u>	<u>Source</u>
1980	Me Dermott Wm J Iwyr	R.L. Polk & Co F
1975	Mc Dermott Wm J Iwyr	R.L. Polk & Co F
1970	Me Dermott Wm J Iwyr	R.L. Polk & Co F
	Kimble Mac Michael Runner & Jackson lwyrs	R.L. Polk & Co F
1965	KIMBLE MAC MICHAEL & RUNNER LWYRS	R.L. Polk & Co F
	VACANT	R.L. Polk & Co F

906 FULTON ST

<u>Year</u>	<u>Uses</u>
1975	Vacant
	Ardzrooni Edw S Jr Iwyr
1970	Ardzrooni Edw S Iwyr

907 FULTON ST

<u>Year</u>	<u>Uses</u>	<u>Source</u>
1975	Fleharty Berg & Guntner Iwyrs	R.L. Polk
	Vacant	R.L. Polk
1970	Fleharty Berg & Guntner Iwyrs	R.L. Polk
1965	VACANT	R.L. Polk
	FLEHARTY BERG & GUNTNER LWYRS	R.L. Polk

<u>Source</u>

Source

R.L. Polk & Co Publishers
R.L. Polk & Co Publisher

R.L. Polk & Co Publishers
R.L. Polk & Co Publishers
R.L. Polk & Co Publisher

<u>Source</u>

R.L. Polk & Co Publishers
R.L. Polk & Co Publishers
R.L. Polk & Co Publisher

R.L.	Polk	&	Co	Publishers
R.L.	Polk	&	Co	Publishers
R.L.	Polk	&	Со	Publisher
R.L.	Polk	&	Co	Publisher
R.L.	Polk	&	Со	Publisher

908 FULTON ST

<u>Year</u>	<u>Uses</u>	<u>Source</u>
1980	State Of Califorinia 30th Dist	R.L. Polk & Co P
	FULTON ST Contd	R.L. Polk & Co P
	Hunt & Gash Attorneys	R.L. Polk & Co P
1975	Wild Christensen Carter & Hamlin investigating ofc	R.L. Polk & Co P
1970	Vacant	R.L. Polk & Co P
1965	VACANT	R.L. Polk & Co P

909 FULTON ST

<u>Year</u>	<u>Uses</u>	<u>Source</u>
1990	Luftenburgas Bridal	R.L. Polk & Co Publishers
	Luftenburgs Fabric Center	R.L. Polk & Co Publishers
1986	Luftenburgs Fabric Center	R.L. Polk & Co Publishers
	Luftenburgs Bridal	R.L. Polk & Co Publishers
1980	Smith Walter mens & boys do	R.L. Polk & Co Publishers
1975	Carter Geo Iwyr	R.L. Polk & Co Publishers
	Smith Walter mens & boys do	R.L. Polk & Co Publishers
1970	Smith Walter mens do	R.L. Polk & Co Publisher
1965	SMITH WALTER MENS CLO	R.L. Polk & Co Publisher

910 FULTON ST

<u>Year</u>	<u>Uses</u>	<u>Source</u>
1986	Lerrigo Snyder Nibler Moss & Berryman ofc	R.L. Polk & Co Publish
1980	Vacant	R.L. Polk & Co Publish
1975	Vacant	R.L. Polk & Co Publish
	Enmark M Nelson Iwyr	R.L. Polk & Co Publish
1970	Schutter David C Iwyr	R.L. Polk & Co Publish
	Rowe Claude L lwyr	R.L. Polk & Co Publish
1965	ROWE CLAUDE L LWYR	R.L. Polk & Co Publish
	HAHESY JEFFERSON E LWYR	R.L. Polk & Co Publish

912 FULTON ST

<u>Year</u>	<u>Uses</u>	Sour
1980	Gerard Vergil L Annex	R.L. P
1975	State Inheritance Tax Referee	R.L. F
913 FULTON ST		

<u>Year</u>	<u>Uses</u>	<u>Source</u>
1990	Millionaire Merchandise	R.L. Polk & Co Pu

~

R.L. Polk & Co Publishers
R.L. Polk & Co Publishers
R.L. Polk & Co Publishers
R.L. Polk & Co Publishers
R.L. Polk & Co Publisher
R.L. Polk & Co Publisher

R.L. Polk & Co Publishers
R.L. Polk & Co Publishers
R.L. Polk & Co Publisher
R.L. Polk & Co Publisher

R.L. I	Polk	&	Co	Publishers
R.L. I	Polk	&	Co	Publishers
R.L. I	Polk	&	Co	Publishers
R.L. I	Polk	&	Co	Publishers
R.L. I	Polk	&	Co	Publisher
R.L. I	Polk	&	Co	Publisher
R.L. I	Polk	&	Co	Publisher
R.L. I	Polk	&	Co	Publisher

<u>rce</u>

R.L. Polk & Co Publishers	
R.L. Polk & Co Publishers	

Publishers

<u>Year</u> <u>l</u>	<u>Jses</u>
----------------------	-------------

1986	Millionaire Luggage
1980	Singer Co The sewing machines
1975	Modern Shoe Store shoes retail
1970	Vacant
	Modemrn Shoe Store
1965	MODERN SHOE STORE RET
	VACANT

914 FULTON ST

<u>Year</u>	<u>Uses</u>
1975	Richardson & Gaskill lwyrs

915 FULTON ST

<u>Year</u>	<u>Uses</u>	<u>Source</u>
1986	Gregory James V Iwyr	R.L. Polk &
	Fiske Wm S lwyr	R.L. Polk &
1980	Gerard Vergil L Iwyr	R.L. Polk &
1970	Shepard Savage & De Vaney Iwyrs	R.L. Polk &
	Blyth & Co Inc inv securities	R.L. Polk &
1965	APEX INSURANCE CORP GENL AGCY	R.L. Polk &
	COTTON INSURANCE ASSN	R.L. Polk &
	SAVAGE & SHEPARD LWYR	R.L. Polk &
	BLYTH & CO INC INV SECURITIES	R.L. Polk &

916 FULTON ST

<u>Year</u>	<u>Uses</u>
1975	Gerard Vergil L Iwyr
1970	Stefanich Wood Tank Co mfrs

917 FULTON ST

<u>Year</u>	<u>Uses</u>
1990	Tops Plus ret womens do store
1986	Vacant
1980	Moralez And Assoc
	Modern Shoe Store
1975	Vacant
	Singer Co The
1970	Singer Co The
1965	SINGER SEWING MACHINE CO

<u>Source</u>

R.L. Polk & Co Publishers
R.L. Polk & Co Publishers
R.L. Polk & Co Publishers
R.L. Polk & Co Publisher

<u>Source</u>

R.L. Polk & Co Publishers

R.L.	Polk	&	Co	Publishers
R.L.	Polk	&	Co	Publishers
R.L.	Polk	&	Co	Publishers
R.L.	Polk	&	Со	Publisher
R.L.	Polk	&	Co	Publisher
R.L.	Polk	&	Co	Publisher
R.L.	Polk	&	Co	Publisher
R.L.	Polk	&	Co	Publisher
R.L.	Polk	&	Co	Publisher

<u>Source</u>

R.L. Polk & Co Publishers
R.L. Polk & Co Publisher

<u>Source</u>

R.L. Polk & Co Publishers R.L. Polk & Co Publisher R.L. Polk & Co Publisher

918 FULTON ST

<u>Year</u>	<u>Uses</u>
1975	Vacant
1970	Vacant

919 FULTON ST

<u>Year</u>	<u>Uses</u>
1980	Vacant
1965	MC NULTY HUGH OFC

920 FULTON ST

<u>Year</u>	<u>Uses</u>	<u>Source</u>
1970	Vacant	R.L. Polk & Co Publisher
	I Othfl Vacant	R.L. Polk & Co Publisher
	STREET CONTINUED	R.L. Polk & Co Publisher
1965	DETECTIVE AGENCY INC THE	R.L. Polk & Co Publisher
	BURNS WM F INTERNATIONAL	R.L. Polk & Co Publisher

921 FULTON ST

<u>Year</u>	<u>Uses</u>
1990	Gottschalks Corp Ofca
1986	Bobbie West womens do ret
1980	Bobbie West womens do ret
1975	Bobbie West do retail
1970	Vacant
1965	CAMERONS TOY STORE

922 FULTON ST

<u>Year</u>	<u>Uses</u>
1970	Sorsky Eliot D phys
1965	SORSKY ELIOT D PHYS

926 FULTON ST

<u>Year</u>	<u>Uses</u>	<u>s</u>
1990	National Dollar Store dept store	R
1986	National Dollar Store dept store	R
1980	National Dollar Store dept store	R
1975	National Dollar Store dept	R
1970	National Dollar Store dept	R

<u>Source</u>

R.L. Polk & Co Publishers R.L. Polk & Co Publisher

<u>Source</u>

R.L. Polk & Co Publishers R.L. Polk & Co Publisher

R.L. Polk & Co Publisher
R.L. Polk & Co Publisher

Source

R.L. Polk & Co Publishers R.L. Polk & Co Publisher R.L. Polk & Co Publisher

Source

R.L. Polk & Co Publisher R.L. Polk & Co Publisher

<u>Source</u>

R.L. Polk & Co Publishers R.L. Polk & Co Publisher

927 FULTON ST

<u>Year</u>	<u>Uses</u>
1990	Nita II womens ret do
1986	Nita Two womens ret do
1980	Mark Hallmark Cards greeting cards
1975	Mark Hallmark Cards greeting cards
1970	Thom Me An shoes
1965	KARLS SHOE STORE LTD

931 FULTON ST

<u>Year</u>	<u>Uses</u>	<u>Source</u>
1990	Canada Shoes	R.L. Polk & Co Publishers
1986	Canada Shoes	R.L. Polk & Co Publishers
1980	Luftenburgs dry goods	R.L. Polk & Co Publishers
1975	Luftenburgs Bridal Shop	R.L. Polk & Co Publishers
	Luftenburgs dry goods	R.L. Polk & Co Publishers
1970	Luftenburgs dept store	R.L. Polk & Co Publisher
1965	LUFTENBURGS DRY GDS	R.L. Polk & Co Publisher

932 FULTON ST

<u>Year</u>	<u>Uses</u>
1990	Shoe & Clothing Mart variety store
1986	Teds General Merchandise Inc variety store
1980	Teds variety store
1975	Teds variety store
1970	Teds variety store
1965	TEDS VARIETY STORE

933 FULTON ST

<u>Year</u>	<u>Uses</u>
1990	Joyeria Mexico jwlry store
1986	Joyeria Mexico jwlry store
1970	Tooms & Lewis jwlrs
1965	TOOMS & LEWIS JWLRS

935 FULTON ST

<u>Year</u>	<u>Uses</u>
1980	Garcia Glor
	Luftenburgs Bridal Shop
1975	Tooms Jewelry
1970	Jack & Son shoe repr

Source

R.L. Polk & Co Publishers
R.L. Polk & Co Publishers
R.L. Polk & Co Publishers
R.L. Polk & Co Publishers
R.L. Polk & Co Publisher
R.L. Polk & Co Publisher

R.L. Polk & Co Publ	ishers
R.L. Polk & Co Publ	ishers
R.L. Polk & Co Publ	ishers
R.L. Polk & Co Publ	ishers
R.L. Polk & Co Publ	ishers
R.L. Polk & Co Publ	isher
R.L. Polk & Co Publ	isher

<u>Source</u>

R.L. Polk & Co Publishers R.L. Polk & Co Publisher R.L. Polk & Co Publisher

<u>Source</u>

R.L. Polk & Co Publishers R.L. Polk & Co Publishers R.L. Polk & Co Publisher R.L. Polk & Co Publisher

<u>Source</u>

R.L. Polk & Co Publishers R.L. Polk & Co Publishers R.L. Polk & Co Publishers R.L. Polk & Co Publisher

<u>Year</u> <u>Uses</u>

1965 JACK F SON SHOE REPR

938 FULTON ST

<u>Year</u>	<u>Uses</u>
1990	Bakery Express
1986	Bakery Express
1980	Karshs Bakery
1975	Karshs Bakery
1970	Karshs Bakery
1965	KARSHS BAKERY BAKERY

939 FULTON ST

1990 Vacant

944 FULTON ST

<u>Year</u>	<u>Uses</u>	<u>Source</u>
1990	Bagel Basket No 4 restr	R.L. Polk & Co Publishers

959 FULTON ST

<u>Year</u>	<u>Uses</u>	<u>Source</u>
1990	Vacant	R.L. Polk & Co Publishers
1986	Vacant	R.L. Polk & Co Publishers
1980	Penney J C Co Inc dept store	R.L. Polk & Co Publishers
1975	Penney J C Co Inc dept store	R.L. Polk & Co Publishers
1970	Penney J C Co dept store	R.L. Polk & Co Publisher
1965	PENNEY J C CO DEPT STORE	R.L. Polk & Co Publisher

966 FULTON ST

<u>Year</u>	<u>Uses</u>	<u>Source</u>
1990	Great Western Bank	R.L. Polk & Co Publisher
1986	Vacant	R.L. Polk & Co Publisher
1980	Coffees men & womens do	R.L. Polk & Co Publisher
1975	Fresno Athletic Hall Of Fame	R.L. Polk & Co Publisher
	Coffees men & womens do	R.L. Polk & Co Publisher
1970	Coffees University Shop mens do	R.L. Polk & Co Publisher
	Coffees Harry Inc men & womens do	R.L. Polk & Co Publisher
1965	COFFEES UNIVERSITY SHOP MENS CLO	R.L. Polk & Co Publisher
	COFFEES MEN F WOMENS CLO	R.L. Polk & Co Publisher

Source

R.L. Polk & Co Publisher

<u>Source</u>

R.L. Polk & Co Publishers R.L. Polk & Co Publisher R.L. Polk & Co Publisher

<u>Source</u>

R.L. Polk & Co Publishers

R.L. Polk & Co Publishers
R.L. Polk & Co Publishers
R.L. Polk & Co Publishers
R.L. Polk & Co Publishers
R.L. Polk & Co Publisher
R.L. Polk & Co Publisher

ers ers ers ers ers er er er R.L. Polk & Co Publisher

<u>INYO</u>

1827 INYO

<u>Year</u>	<u>Uses</u>
1962	Vacant
1958	Shelburnes Stationery and Ofc Equip AA M
1952	Johnson Bradner Co hotel sups
1947	Valley Bedding & Furn Co
1942	Valley Bedding & Furn Co
1937	Valley Bedding & Furniture
1932	Western Specialty
	Pharmacal Corp
	chemists
1927	Fairbanks Morse
	Co gas eng

1830 INYO

<u>Year</u>	<u>Uses</u>	<u>Source</u>
1962	Fresno Steam Lndry side entr	Pacific Tel
1958	Fresno Steam Lndry	R.L. Polk &
1952	Fresno Steam Lndry coll ofc	R.L. Polk &
1947	Fresno Steam Lndy coll ofc	R.L. Polk a
1942	Broadway intersects	R.L. Polk a
	Liberty Lndy	R.L. Polk &
1937	Liberty Laundry	R.L. Polk &
	B roadway intersects	R.L. Polk &
1932	Liberty Laundry	R.L. Polk &
	Broadway intersects	R.L. Polk &

1914 INYO

<u>Year</u>	<u>Uses</u>
1927	Vacant

1928 INYO

<u>Year</u>	<u>Uses</u>
1922	Daley Helen A

1937 INYO

<u>Year</u>	<u>Uses</u>
1962	New Yoi:k Hatters cins A D
1958	New York Hatter

<u>Source</u>

Pacific Telephone
R.L. Polk & Co Publishers

Pacific Telephone
R.L. Polk & Co Publishers

<u>Source</u>

R.L. Polk & Co Publishers

<u>Source</u>

Polk: Husted Directory Co.

<u>Source</u>

Pacific Telephone R.L. Polk & Co Publishers

<u>Year</u> <u>U</u>	<u>ses</u>
----------------------	------------

1952	Kuljian Victor clo cln
1947	Papazian Sarkis sign pntr
1942	Vacant
1937	Manoogian Harry cbtmkr
1932	Manoog Harry
1927	Stenberg F 0 signs

1941 INYO

<u>Year</u>	<u>Uses</u>
1962	Coffee Pot The restr
1958	Henrys Cafe
1952	Sagatelian Hrant restr
1947	Sagatelian Hrant restr
1942	Fulton intersects
	Watanabe Shuhie restr
1937	Watanabe Shuhie restr
	Fulton intersects
1932	Fulton intersects
	Watanabe S restr

1991 INYO

<u>Year</u>	<u>Uses</u>	<u>Source</u>
1927	Oriental	R.L. Polk & Co Publishers
	used car dept	R.L. Polk & Co Publishers

2015 INYO

<u>Year</u>	<u>Uses</u>
1947	Vacant
1942	Janigian Manoog cigars
1937	Mardirossian Leon cigars
1932	Vacant

2017 INYO

<u>Year</u>	<u>Uses</u>
1937	Vacant
1932	Vacant
1927	Erivan Club

<u>Source</u>

R.L. Polk & Co Publishers
R.L. Polk & Co Publishers

<u>Source</u>

Pacific Telephone		
R.L. Polk & Co Publishers		
R.L. Polk & Co Publishers		
R.L. Polk & Co Publishers		
R.L. Polk & Co Publishers		
R.L. Polk & Co Publishers		
R.L. Polk & Co Publishers		
R.L. Polk & Co Publishers		
R.L. Polk & Co Publishers		
R.L. Polk & Co Publishers		

<u>Source</u>

R.L. Polk & Co Publishers
R.L. Polk & Co Publishers
R.L. Polk & Co Publishers
R.L. Polk & Co Publishers

<u>Source</u>

R.L. Polk & Co Publishers R.L. Polk & Co Publishers R.L. Polk & Co Publishers

2021 INYO

<u>Year</u>	<u>Uses</u>	<u>Source</u>
1947	Vacant	R.L. Polk & Co Publishers
1942	Van Ness intersects	R.L. Polk & Co Publishers
	Fassett E L mfrs agt	R.L. Polk & Co Publishers
1937	Fassett E L mfrs agt	R.L. Polk & Co Publishers
1932	Vacant	R.L. Polk & Co Publishers
1927	Vacant	R.L. Polk & Co Publishers

2025 INYO

<u>Year</u>	<u>Uses</u>	<u>Source</u>
1932	Nielsen Bros used autos	R.L. Poll

2107 INYO

<u>Year</u>	<u>Uses</u>	<u>Source</u>
1962	Pac Tel & Tel Co plant sch	Pacific Telephone
1958	Pac Tel & Tel Co plant sch	R.L. Polk & Co Publishe
1952	U S Dept of Interior Bur of Reclamation	R.L. Polk & Co Publishe
	Federal Housing Admin	R.L. Polk & Co Publishe
1947	Fresno Mfg Co mens clo mfrs	R.L. Polk & Co Publishe
1942	Vacant	R.L. Polk & Co Publishe
1937	County Public Welfare	R.L. Polk & Co Publishe
1932	office	R.L. Polk & Co Publishe
	Union Service Stations	R.L. Polk & Co Publishe
	California Peach & Fig	R.L. Polk & Co Publishe
	Growers Assn	R.L. Polk & Co Publishe
	Union Oil Co	R.L. Polk & Co Publishe
1927	Calif Peach & Fig	R.L. Polk & Co Publishe
	Growers Assn	R.L. Polk & Co Publishe

2109 INYO

<u>Year</u>	<u>Uses</u>	<u>Source</u>
1952	U S Veterans Admin	R.L. Polk & Co Publishers
1947	US Dept of Agri Production & Marketing Admin	R.L. Polk & Co Publishers

2111 INYO

<u>Year</u>	<u>Uses</u>	<u>Source</u>
1942	Vacant	R.L. Polk & Co Publishers
1937	ministration Emp Div	R.L. Polk & Co Publishers
	U S Works Progress Ad	R.L. Polk & Co Publishers

R.L. Polk & Co Publishers
R.L. Polk & Co Publishers

e

lk & Co Publishers

<u>Year</u> <u>Uses</u>

1932	Droge Peter real est	
	Droge Le Roy fruit pkr	
1927	Droge Peter real est	

2115 INYO

<u>Year</u>	<u>Uses</u>
1962	Vacant
1958	Rand Corp ad
	Shaver Div of Sperry
	Remington Rand Inc Elec
1952	Vacant
1947	Agriculture Workers Health & Med Assn
1942	Agri Wkrs Health & Medi
	cal Assn
1932	Royal Typewriter Co
1927	Royal Typewriter Co

2117 INYO

<u>Year</u>	<u>Uses</u>	<u>Source</u>
1962	Vacant	Pacific T
1958	Tandy Leather Co AAM 4 239 Q	R.L. Poll
1952	Bangs Robt retsr sups	R.L. Poll
1947	Catholic Womens Sunshine Club 2d hd clo	R.L. Poll
1942	Vacant	R.L. Poll
1932	California Breeders Fi	R.L. Poll
	nance Corp	R.L. Poll
	California Breeders	R.L. Poll
	Service Co auction	R.L. Poll
1927	vice Co	R.L. Poll
	Calif Breeders Ser	R.L. Poll
	nance Co	R.L. Poll
	Calif Breeders Fi	R.L. Poll

2121 INYO

<u>Year</u>	<u>Uses</u>	<u>Source</u>
1932	Fresno News Agency	R.L. Polk & Co Publishers
1927	Vacant	R.L. Polk & Co Publishers

<u>Source</u>

R.L. Polk & Co Publishers R.L. Polk & Co Publishers R.L. Polk & Co Publishers

<u>Source</u>

Pacific Telephone
R.L. Polk & Co Publishers

e

Pacific Telephone
R.L. Polk & Co Publishers

2122 INYO

<u>Year</u> <u>Uses</u> 1922 Harvey Mrs S J

2123 INYO

<u>Year</u>	<u>Uses</u>
1962	Vacant
1958	AAM 6 992 i
	Claif Business Mach Co
1952	Bureau of Reclamation Staty Sup Dept
1947	Berryhill Equipment Co
1942	Vacant
1932	Otis Elevator Co
1927	Otis Elevator Co

2125 INYO

<u>Year</u>	<u>Uses</u>	<u>Source</u>
1952	Priest I F used cars	R.L. Polk & Co Publi
1947	Priest I F used cars	R.L. Polk & Co Publi
1942	Priest I F used cars	R.L. Polk & Co Publi
1937	Fresno Automart Inc used	R.L. Polk & Co Publi
1922	Melikian John	Polk: Husted Directo

2126 INYO

<u>Year</u>	<u>Uses</u>	<u>Source</u>
1962	Pac Tent & Awning Co	Pacific Tel
1958	Pac Tent & Awning Co	R.L. Polk &
1952	Pac Tent & Awning Co	R.L. Polk &
1947	Pac Tent & Awning Co	R.L. Polk &
1937	Carnie Goodwin Pendleton	R.L. Polk &
	Pacific Tent and Awning	R.L. Polk &
	Co tents & awnings	R.L. Polk &
1932	dleton Co canvas gds	R.L. Polk &
	Carnie Goodwin Pen	R.L. Polk &
1927	ing Co	R.L. Polk &
	Pacific Tent & Awn	R.L. Polk &

2127 INYO

<u>Year</u>	<u>Uses</u>
1958	Brase Signs AAD

Source

Polk: Husted Directory Co.

Source

Pacific Telephone R.L. Polk & Co Publishers R.L. Polk & Co Publishers

olishers olishers olishers olishers ory Co.

Pacific Telephone
R.L. Polk & Co Publishers

Source

R.L. Polk & Co Publishers

2135 INYO

 Year
 Uses

 1958
 R & L Richfield Serv

2136 INYO

<u>Year</u>	<u>Uses</u>
1942	Pac Tent & Awning Co

2145 INYO

YearUses1932Burns Harry auto park

2146 INYO

<u>Year</u>	<u>Uses</u>
1962	Bangs Robt L Co restr sups
1958	Bangs Robt Co restr sups
1952	Vacant
1947	State Dept of Emp
1942	L intersects
	State Dept of Emp
1937	L intersects
	Vacant
1932	L intersects
	Cabco Supply Stores
	household furngs
	Sunland Sulphur Co Inc
1927	Cabco S upply Stores
	house furngs

INYO ST

1830 INYO ST

<u>Year</u>	<u>Uses</u>	<u>Source</u>	
1965	VACANT	R.L. Polk & Co Publisher	
1937 INYO ST			
<u>Year</u>	<u>Uses</u>	<u>Source</u>	
1965	NEW YORK HATTERS	R.L. Polk & Co Publisher	

Source R.L. Polk & Co Publishers

Source R.L. Polk & Co Publishers

Source R.L. Polk & Co Publishers

<u>Source</u>

Pacific Telephone R.L. Polk & Co Publishers R.L. Polk & Co Publishers

1941 INYO ST

<u>Year</u>	<u>Uses</u>
1965	C & B CAFE

2107 INYO ST

<u>Year</u>	<u>Uses</u>
1990	Parking Lot
1975	Vacant
1970	Vacant
1965	TELEGRAPH CO PLANT SCH
	PACIFIC TELEPHONE

2115 INYO ST

<u>Year</u>	<u>Uses</u>	<u>Source</u>
1975	Vacant	R.L. Polk & Co Publishers
1970	Vacant	R.L. Polk & Co Publisher
1965	VACANT	R.L. Polk & Co Publisher

2117 INYO ST

<u>Year</u>	<u>Uses</u>	<u>Source</u>
1980	Vacant	R.L. Polk & Co Publishers
1975	Fresno Grocery	R.L. Polk & Co Publishers
1970	Stellas Liquor	R.L. Polk & Co Publisher
1965	VACANT	R.L. Polk & Co Publisher

2123 INYO ST

<u>Year</u>	<u>Uses</u>	<u>Source</u>
1990	Vacant	R.L. Polk & Co Publishe
1986	Vacant	R.L. Polk & Co Publishe
1980	Kays Cleaners & Laundry	R.L. Polk & Co Publishe
1975	Kays Cleaners & Laundry	R.L. Polk & Co Publishe
1970	Kays Cleaners & Laundry	R.L. Polk & Co Publishe
1965	KAYS CLEANFRS & LAUNDRY	R.L. Polk & Co Publishe

2126 INYO ST

<u>Year</u>	<u>Uses</u>	<u>Source</u>
2012	UNITED SECURITY BANCSHARES	Cole Information S
	UNITED SECURITY BANK	Cole Information S
2007	BUTTERFIELD DOWNTOWN BREWERY	Cole Information S
	UNITED SECURITY BANCSHARES	Cole Information S

<u>Source</u>

R.L. Polk & Co Publisher

<u>Source</u>

R.L. Polk & Co Publishers R.L. Polk & Co Publishers R.L. Polk & Co Publisher R.L. Polk & Co Publisher R.L. Polk & Co Publisher

R.L. Polk & Co Publishers
R.L. Polk & Co Publishers
R.L. Polk & Co Publishers
R.L. Polk & Co Publishers
R.L. Polk & Co Publisher
R.L. Polk & Co Publisher

Services Services Services Services

<u>Year</u>	<u>Uses</u>	
2002	BUTTERFIELD DOWNTOWN BREWERY caterers	
1990	Vacant	
1986	Paupers Palace Antiques	
1980	Paupers Palace Antiques	
1975	Pacific Tent	
1970	Pacific Tent	
1965	PACIFIC TENT 6 AWNING CO	
2127 INYO ST		

<u>Year</u>	<u>Uses</u>	<u>Source</u>
2012	SUPER 8 FRESNO CONVENTION CENTRE ARE	Cole Information Serv
2007	SUPER 8 MOTEL	Cole Information Serv
2002	SUPER 8 MOTEL hotels & motels	R.L. Polk & Co Publis
1996	FRESNO	R.L. Polk & Co Publis
	DOWNTOWN MOTEL	R.L. Polk & Co Publis
1990	r Panchal Andy	R.L. Polk & Co Publis
	Fresno Downtown Motel	R.L. Polk & Co Publis
1986	Harris Jerry	R.L. Polk & Co Publis
	Fresno Downtown Motel	R.L. Polk & Co Publis
1980	Pinnix Bob	R.L. Polk & Co Publis
	Imperial Four Hundred Motel	R.L. Polk & Co Publis
1975	Armbruster Leonard	R.L. Polk & Co Publis
	Imperial Four Hundred Motel	R.L. Polk & Co Publis
1970	Imperial 400 Motel	R.L. Polk & Co Publis
1965	IMPERIAL 400 MOTEL	R.L. Polk & Co Publis

<u>KERN</u>

1942 KERN

<u>Year</u>	<u>Uses</u>	<u>Source</u>
1958	Murray Arth Dance Studio ad	R.L. Polk & Co Publishers
	Barringer L T & Co cotton	R.L. Polk & Co Publishers
1952	Murray Arth Dance Studio	R.L. Polk & Co Publishers
1947	Janigian Michl restr	R.L. Polk & Co Publishers
1942	Fulton intersects	R.L. Polk & Co Publishers
	Gorgodian G H restr	R.L. Polk & Co Publishers
1937	Fulton intersects	R.L. Polk & Co Publishers
	Sergius Abr printer	R.L. Polk & Co Publishers

<u>Source</u>

R.L. Polk & Co Publishers
R.L. Polk & Co Publishers
R.L. Polk & Co Publisher
R.L. Polk & Co Publisher

rvices

rvices ishers isher isher

<u>Year</u>	<u>Uses</u>
1937	Andrews John cigars
	High Club
1932	Andrews John cigars
	Sergius Abr printer
	Mrcaich Peter restr
	Fulton intersects
1922	Terzian H K
	Babasinian J K

2013 KERN

<u>Year</u>	<u>Uses</u>
1937	Ohanesian J H barber
1932	Vacant

2015 KERN

<u>Year</u>	<u>Uses</u>
1932	Vacant

2017 KERN

<u>Year</u>	<u>Uses</u>
1937	Hertweck E A sporting gds
1932	St Columbia Guild
	church gds

2019 KERN

<u>Year</u>	<u>Uses</u>
1937	Gundelfinger & Myers Inc
	office supplies
1932	Inc office supp
	Gundelfinger & Myers

2024 KERN

<u>Year</u>	<u>Uses</u>
1937	Hotel Californian Coffee
1932	Californian Hotel Cof
	fee Shop

2027 KERN

<u>Year</u>	<u>Uses</u>
1962	Fresno Bible House

<u>Source</u>

R.L. Polk & Co Publishers
Polk: Husted Directory Co.
Polk: Husted Directory Co.

<u>Source</u>

R.L. Polk & Co Publishers R.L. Polk & Co Publishers

<u>Source</u>

R.L. Polk & Co Publishers

<u>Source</u>

R.L. Polk & Co Publishers R.L. Polk & Co Publishers R.L. Polk & Co Publishers

<u>Source</u>

R.L. Polk & Co Publishers R.L. Polk & Co Publishers R.L. Polk & Co Publishers R.L. Polk & Co Publishers

<u>Source</u>

R.L. Polk & Co Publishers R.L. Polk & Co Publishers R.L. Polk & Co Publishers

<u>Source</u>

Pacific Telephone

<u>Year</u>	<u>Uses</u>
1958	Fresno Bible House
1952	Wilson Benj coml artist
	Fresno Bible House
	A 1 Printers
1947	Fresno Bible House ch sups
1942	Cleinman Joe furn
1937	Vacant
1932	Hertweck J J sporting

2030 KERN

<u>Year</u>	<u>Uses</u>
1932	Brown M Josephine

2031 KERN

<u>Year</u>	<u>Uses</u>
1962	Paramount Beauty Salon AD
1958	Paramount Beauty Salon
1952	Paramount Beauty Salon
1947	Paramount Beauty Salon
1937	Parsons Boucher Flower
1932	Mac Marr Stores Ltd gro
	ber Supply Co

2035 KERN

<u>Year</u>	<u>Uses</u>
1962	Chinese Bazaar Gift Shop
1958	Chinese Bazaar gift shop
1952	Chinese Bazaar gifts
1947	Chinese Bazaar
1942	Chinese Bazaar
1937	Vacant
1932	ber Supply Co
	Fresno Butcher & Bar

2036 KERN

<u>Uses</u>	
Parsons Boucher Flower	
Parsons Boucher	
Flower Shop	

<u>Source</u>

R.L. Polk & Co Publishers
R.L. Polk & Co Publishers

<u>Source</u>

R.L. Polk & Co Publishers

Source

Pacific Telephone
R.L. Polk & Co Publishers

Source

Pacific Telephone
R.L. Polk & Co Publishers

<u>Source</u>

R.L. Polk & Co Publishers R.L. Polk & Co Publishers R.L. Polk & Co Publishers

2038 KERN

<u>Year</u>	<u>Uses</u>
1962	Hotel Californian Coffee Shop
1958	Hotel Californian Coffee Shop

2039 KERN

<u>Year</u>	<u>Uses</u>
1962	Clover Club tavern AM
1958	Clover Club tavern
1952	Clover Club tavern
1947	Moradian G R liquors
1942	Petersen A P shoes
1937	Petersen A P shoes
1932	Petersen A P shoes

2040 KERN

<u>Year</u>	<u>Uses</u>	<u>Source</u>
1962	Hotel Californiam	Pacific Telephone
	Wingo Ernest AM	Pacific Telephone
	Adv Club	Pacific Telephone
	Calif Funeral Directors Assn AD	Pacific Telephone
1958	Hotel Californian	R.L. Polk & Co Publishers
	Lloyd John M	R.L. Polk & Co Publishers
	lobby Coast Ret Cigar Stores	R.L. Polk & Co Publishers
	Central Cclif Optometric Soc	R.L. Polk & Co Publishers
	Kiwanis Club	R.L. Polk & Co Publishers
	Lions Club	R.L. Polk & Co Publishers
	Polynesian Room restr am	R.L. Polk & Co Publishers
	Rotary Club n AD	R.L. Polk & Co Publishers
	Somoan Cocktail Lounge AM	R.L. Polk & Co Publishers
	United Air Lines ticket ofc ad	R.L. Polk & Co Publishers
	Theosophical Society	R.L. Polk & Co Publishers
1952	Hotel Californian	R.L. Polk & Co Publishers
	Business and Professional Womens Club	R.L. Polk & Co Publishers
	Coast Retail Cigar Stores Co	R.L. Polk & Co Publishers
	Kiwanis Club	R.L. Polk & Co Publishers
	LAmico	R.L. Polk & Co Publishers
	Lions Club	R.L. Polk & Co Publishers
	Polynesian Room	R.L. Polk & Co Publishers
	Rotary Club	R.L. Polk & Co Publishers

<u>Source</u>

Pacific Telephone R.L. Polk & Co Publishers

<u>Source</u>

Pacific Telephone R.L. Polk & Co Publishers R.L. Polk & Co Publishers

<u>Year</u>	<u>Uses</u>	<u>Source</u>
1952	Shrine Club	R.L. Polk & Co Publishers
	Twenty Thirty 20 30 Club	R.L. Polk & Co Publishers
1947	Shrine Club	R.L. Polk & Co Publishers
	Stanley A A	R.L. Polk & Co Publishers
	United Air Lines ticket ofc	R.L. Polk & Co Publishers
	Zonta Club	R.L. Polk & Co Publishers
	Hotel Californian	R.L. Polk & Co Publishers
	Business and Professional Womens Club	R.L. Polk & Co Publishers
	Kiwanis Club	R.L. Polk & Co Publishers
	Plaum Ethel cigars	R.L. Polk & Co Publishers
1942	Hotel Californian	R.L. Polk & Co Publishers
	Breakfast Club	R.L. Polk & Co Publishers
	Rotary Club	R.L. Polk & Co Publishers
	Shrine Club	R.L. Polk & Co Publishers
	Snorgrass G V	R.L. Polk & Co Publishers
	Transcontinental & West	R.L. Polk & Co Publishers
	ern Air Inc ticket o fc	R.L. Polk & Co Publishers
	United Air Lines ticket ofc	R.L. Polk & Co Publishers
	W U Teleg Co	R.L. Polk & Co Publishers
1937	Californian Hotel	R.L. Polk & Co Publishers
	Lake H W	R.L. Polk & Co Publishers
	Samuels Smoke House	R.L. Polk & Co Publishers
	Transcontinental Western	R.L. Polk & Co Publishers
	Air Lines Inc	R.L. Polk & Co Publishers
	United Air Lines office	R.L. Polk & Co Publishers
	Western Union Telegraph	R.L. Polk & Co Publishers
1932	Californian Hotel The	R.L. Polk & Co Publishers
	Century Pacific Lines	R.L. Polk & Co Publishers
	Lake H W	R.L. Polk & Co Publishers
	Samuels Smoke House	R.L. Polk & Co Publishers
2042 KER	PN .	

2042 KERN

<u>Year</u>	<u>Uses</u>	<u>Source</u>
1958	Bobo Esther M corsetiere	R.L. Polk & Co Publishers
1952	Bobo E M Mrs womens furngs	R.L. Polk & Co Publishers
1947	Bobo E M Mrs womens furngs	R.L. Polk & Co Publishers
1942	furngs	R.L. Polk & Co Publishers
	Bobo E M Mrs womens	R.L. Polk & Co Publishers
1937	ens do	R.L. Polk & Co Publishers

<u>Year</u>	<u>Uses</u>	
1932	Newman N H Mrs art	
2044 KER	N	
<u>Year</u>	<u>Uses</u>	
1942	Marantz Sid shoes	
1932	ens wear	
2048 KERN		
<u>Year</u>	Uses	
1958	Sehwabacher & Co inv securit ies	
1952	Schwabacher & Co investments	
2116 KERN		
<u>Year</u>	<u>Uses</u>	
1952	Waite H W tire repr	
2118 KERN		
<u>Year</u>	<u>Uses</u>	
1932	Thorp A F batteries	
2120 KERN		

<u>Year</u>	<u>Uses</u>	<u>Source</u>
1958	Vacant	R.L. Polk & Co Publis
1952	Sunset McKee Standard Register SIs Co	R.L. Polk & Co Publis
1932	Churches	R.L. Polk & Co Publis
	Fresno Council of	R.L. Polk & Co Publis

2125 KERN

<u>Year</u>	<u>Uses</u>	<u>Source</u>
1958	Hotel Virginia AAD	R.L. Polk & Co Publishers
1952	Hotel Virginia	R.L. Polk & Co Publishers
1947	Hotel Virginia	R.L. Polk & Co Publishers
	Lamberson Virginia Mrs	R.L. Polk & Co Publishers
1937	Hotel Virginia	R.L. Polk & Co Publishers
	restr	R.L. Polk & Co Publishers
	Lamberson Virginia Mrs	R.L. Polk & Co Publishers
	Stretters Jos pntr	R.L. Polk & Co Publishers
	Jochimsen Lorraine Mrs	R.L. Polk & Co Publishers
1932	Lamberson Virginia	R.L. Polk & Co Publishers
	Hotel Virginia	R.L. Polk & Co Publishers

<u>Source</u> R.L. Polk & Co Publishers

<u>Source</u>		
R.L. Polk & Co Publishers		
R.L. Polk & Co Publishers		

<u>Source</u>	
R.L. Polk & Co Publishers	
R.L. Polk & Co Publishers	

<u>Source</u>

R.L. Polk & Co Publishers

<u>Source</u> R.L. Polk & Co Publishers

ishers ishers ishers ishers

<u>Year</u> <u>Uses</u>

1922 Lamberson Mrs Virginia Hotel Virginia

2126 KERN

<u>Year</u>	<u>Uses</u>
1942	Hotel Virginia
	Lamberson Virginia Mrs

2128 KERN

<u>Year</u>	<u>Uses</u>
1952	Tarquino A A

2130 KERN

<u>Year</u>	<u>Uses</u>
1958	Fresno Republican Printery Co
1952	Fresno Republican Printery Co
1947	Fresno Republican Printery Co
1942	ery Co
	Fresno Republican Print
1937	Fresno Republican Printery
1932	Printery Co
	Fresno Republican

2131 KERN

<u>Year</u>	<u>Uses</u>
1958	Vacant
1952	Gospel Music & Supply Co
1947	Bartenders Union Local No 516
1942	Rustigian Arakel barber
	Avedisian J H window
1937	Rustigian Arakel barber
1932	Vacant

2133 KERN

<u>Year</u>	<u>Uses</u>	<u>Source</u>
1952	Ginder Ada L beauty shop	R.L. Polk & Co Publishe
1947	Virginia Beauty Salon	R.L. Polk & Co Publishe
1942	Ginder A J beauty shop	R.L. Polk & Co Publishe
1932	real est	R.L. Polk & Co Publishe
	Cooper M G & Son Inc	R.L. Polk & Co Publishe

Source

Polk: Husted Directory Co. Polk: Husted Directory Co.

<u>Source</u>

R.L. Polk & Co Publishers R.L. Polk & Co Publishers

<u>Source</u>

R.L. Polk & Co Publishers

Source

R.L. Polk & Co Publishers
R.L. Polk & Co Publishers

Source

R.L. Polk & Co Publishers
R.L. Polk & Co Publishers

R.L.	Polk	&	Co	Publishers
R.L.	Polk	&	Co	Publishers
R.L.	Polk	&	Co	Publishers
R.L.	Polk	&	Co	Publishers
R.L.	Polk	&	Со	Publishers

2137 KERN

<u>Year</u>	<u>Uses</u>
1958	Vacant
1952	Fresno Natl Farm Loan Assn
1947	Fresno Natl Farm Loan Assn
1942	Kerman Nati Farm Loan
1937	Kerman Natl Farm Loan
1932	Mohr Carlie Mrs restr

2139 KERN

<u>Year</u>	<u>Uses</u>
1942	Smith A R sewing machs
1937	Adams Jessielee Mrs hem
	stitching
	Smith A R sewing machs
	L intersects
1932	Smith A R sewing
	L intersects
	stitching
	Smith Jessielee hem
	machines

2148 KERN

<u>Year</u><u>Uses</u>

1958	H & H Sunland Serv gas sta n AD
1952	Fullerton Howard gas sta
1947	Rustigan V J gas sta
1942	L intersects
	Silman P G gas sta

KERN ST

2024 KERN ST

<u>Year</u>	<u>Uses</u>	<u>Source</u>
1990	Vacant	R.L. Polk & Co Publishers
1980	Vacant	R.L. Polk & Co Publishers

2027 KERN ST

<u>Year</u>	<u>Uses</u>
1990	Vacant
1986	Vacant

<u>Source</u>

R.L. Polk & Co Publishers
R.L. Polk & Co Publishers

<u>Source</u>

R.L. Polk & Co Publishers
R.L. Polk & Co Publishers

<u>Source</u>

R.L. Polk & Co Publishers
R.L. Polk & Co Publishers

<u>Source</u>

R.L. Polk & Co Publishers R.L. Polk & Co Publishers

<u>Year</u>	<u>Uses</u>
1975	Fresno Bible House
1970	Fresno Bible House
1965	FRESNO BIBLE HOUSE

2028 KERN ST

<u>Year</u>	<u>Uses</u>	<u>Source</u>
2002	INTERNATIONAL IMMIGRATION SVC photographers passport	R.L. Polk & Co Publishe
	INTERNATIONAL TAX PREPARATION tax return preparationtfiling	R.L. Polk & Co Publishe
1996	TAX PREPARATION	R.L. Polk & Co Publishe
	INTERNATIONAL	R.L. Polk & Co Publishe
1990	Angelicas Flowers & Gifts	R.L. Polk & Co Publishe
1980	Happy Herbs travel agcy	R.L. Polk & Co Publishe

2030 KERN ST

<u>Year</u>	<u>Uses</u>	<u>Source</u>
1975	Vacant	R.L. Polk & Co Publishers

2031 KERN ST

<u>Year</u>	<u>Uses</u>	<u>Source</u>
1990	Vacant	R.L. Polk & Co Publishers
1986	Vacant	R.L. Polk & Co Publishers
1980	Vacant	R.L. Polk & Co Publishers
1975	Vacant	R.L. Polk & Co Publisher
1970	Vacant	R.L. Polk & Co Publisher
1965	PARAMOUNT BEAUTY SALON	R.L. Polk & Co Publisher

2032 KERN ST

<u>Year</u>	<u>Uses</u>	<u>Source</u>
1996	FRIENDSHIP	R.L. Polk & C
	CENTER FOR BLIND	R.L. Polk & C
1990	Friendship Center for the Blind Inc Ofc	R.L. Polk & C
1986	Friendship Center For The Blind Inc Ofc	R.L. Polk & C
1980	Fiendship Center For The Blind Inc Ofc	R.L. Polk & C

2035 KERN ST

<u>Year</u>	<u>Uses</u>	<u>Source</u>
1996	DUKES TUB	R.L. Polk & Co Publishers
1990	Vacant	R.L. Polk & Co Publishers
	Friendship Center for the Blind Inc	R.L. Polk & Co Publishers

<u>Source</u>

R.L. Polk & Co Publishers
R.L. Polk & Co Publisher
R.L. Polk & Co Publisher

R.L. Polk & Co Publishers
R.L. Polk & Co Publishers

R.L.	Polk	&	Co	Publishers
R.L.	Polk	&	Co	Publishers
R.L.	Polk	&	Co	Publishers
R.L.	Polk	&	Co	Publishers
R.L.	Polk	&	Co	Publisher
R.L.	Polk	&	Со	Publisher

R.L. Po	olk & (Co P	ublishers
R.L. Po	olk & (Co P	ublishers
R.L. Po	olk & (Co P	ublishers
R.L. Po	olk & (Co P	ublishers
R.L. Po	olk & (Co P	ublishers

<u>Year</u> <u>Uses</u>

1986	Vacant
1980	Vacant
1975	Shellys Tall Girl
1970	Shellys Tall Girl
1965	CHINESE BAZAAR GIFT SHOP

2036 KERN ST

<u>Year</u>	<u>Uses</u>
1986	Friendship Center For The Blind Inc
1980	Friendship Center For The Blind Inc
1970	United Air Lines ticket ofc
1965	UNITED AIR LINES TICKET OFC

2039 KERN ST

<u>Year</u>	<u>Uses</u>	<u>Sou</u>
2012	DUKES COCKTAIL LOUNGE	Cole
	J DEL CARMEN LOUNGE	Cole
	KARMA RESTAURANT & LOUNGE KOREAN BBQ	Cole
2007	DIAMOND SPORTS BAR & CASINO	Cole
2002	DUKES CASINO casinos	R.L.
	DUKES COCKTAIL LOUNGE cocktail lounges I I	R.L.
1996	COCKTAIL LOUNGE	R.L.
	DUKES	R.L.
1990	Dukes Cocktail Lounge bar	R.L.
1986	Vacant	R.L.
1980	Dukes Cocktail Lounge	R.L.
1975	Dukes Cocktail Lounge cocktails	R.L.
1970	Clover Club tavern	R.L.
1965	CLOVER CLUB TAVERN	R.L.
2040 KERN ST		

<u>Year</u> <u>Uses</u> Source 1990 F Friendship Center for the Blind Inc Addi Ofc 1980 Vacant F 1975 F Vacant 1970 F Hotel Californian Coffee Shop Mezzanine F Hertz Rent A Car F

<u>Source</u>

R.L. Polk & Co Publishers
R.L. Polk & Co Publishers
R.L. Polk & Co Publishers
R.L. Polk & Co Publisher
R.L. Polk & Co Publisher

<u>Source</u>

R.L. Polk & Co Publishers
R.L. Polk & Co Publishers
R.L. Polk & Co Publisher
R.L. Polk & Co Publisher

<u>Source</u>

Cole Information Services Cole Information Services Cole Information Services Cole Information Services R.L. Polk & Co Publishers R.L. Polk & Co Publishers

R.L. Polk & Co Publishers	
R.L. Polk & Co Publishers	
R.L. Polk & Co Publishers	
R.L. Polk & Co Publisher	
R.L. Polk & Co Publisher	
R.L. Polk & Co Publisher	

<u>Year</u>	<u>Uses</u>	<u>Source</u>
1970	Hotel Californian	R.L. Polk & Co
	Lobby Coast Retail Cigar Store	R.L. Polk & Co
	Pavilion Room cocktail lounge	R.L. Polk & Co
1965	HOTEL CALIFORNIAN	R.L. Polk & Co
	DE LONG ROBT	R.L. Polk & Co
	LOBBY	R.L. Polk & Co
	COAST RETAIL CIGAR STORE	R.L. Polk & Co
	MEZZANINE	R.L. Polk & Co
	HOTEL CALIFORNIAN COFFEE	R.L. Polk & Co
	K R D U RADIO STATION RADIO	R.L. Polk & Co
	STA SLS OFC	R.L. Polk & Co
	LIONS CLUB	R.L. Polk & Co
	PAVILION ROOM COCKTAIL LOUNGE	R.L. Polk & Co

2042 KERN ST

<u>Year</u>	<u>Uses</u>	<u>Source</u>
1990	Vacant	R.L. Polk & Co Publishe
1980	City Commission On Aging Info & Referral Serv	R.L. Polk & Co Publishe
1975	Vacant	R.L. Polk & Co Publishe
1970	Audiphone Co	R.L. Polk & Co Publishe
1965	BO 0880 ESTHER M MRS CORSETIERE	R.L. Polk & Co Publishe

2048 KERN ST

<u>Year</u>	<u>Uses</u>	<u>Source</u>
2002	DE RAQUEL HAIR STUDIO II beauty salons	R.L. Polk & Co Publishers
1996	DE RAQUEL HAIR STUDIO II	R.L. Polk & Co Publishers
1990	De Raquel Hair Studio II beauty salon	R.L. Polk & Co Publishers
1986	Vacant	R.L. Polk & Co Publishers
	Vacant	R.L. Polk & Co Publishers
1980	Youth Manpower Service	R.L. Polk & Co Publishers
1975	Vacant	R.L. Polk & Co Publishers
1970	Crossroads Tours Inc travel bur	R.L. Polk & Co Publisher
1965	SCHWABACHER & CO INV SECURITIES	R.L. Polk & Co Publisher

2115 KERN ST

<u>Year</u>	<u>Uses</u>	<u>S</u>
2012	EATON & EATON INSURANCE BROKERS	C
	LOCAL AGENCY FORMATION COMMISSION	C

R.L. Polk & Co Publisher	
R.L. Polk & Co Publisher	

R.L. Polk & Co Publishers
R.L. Polk & Co Publishers
R.L. Polk & Co Publishers
R.L. Polk & Co Publisher
R.L. Polk & Co Publisher

R.L. Polk & Co Publishers
R.L. Polk & Co Publishers
R.L. Polk & Co Publisher
R.L. Polk & Co Publisher

<u>Source</u>

Cole Information Services Cole Information Services

<u>Year</u>	<u>Uses</u>	<u>Source</u>
2012	GOBLE THOMAS J	Cole Information Services
	SPL EXPRESS	Cole Information Services
	EATON R GREGORY	Cole Information Services
	HIRE UP STAFFING SERVICES	Cole Information Services
	CALIFORNIA RURAL LEGAL ASSISTANT	Cole Information Services
	ACE PARKING	Cole Information Services
	CENTRAL CALIFORNIA LEGAL SERVICE	Cole Information Services
	INNOVATIVE GAMING SOLUTION	Cole Information Services
	INNOVATIVE MARKETING SOLUTIONS	Cole Information Services
	ORMONDE ERIN ATTORNEY	Cole Information Services
	BRIGHT HORIZON HOSPICE SERVICES	Cole Information Services
	CA RURAL LEGAL ASSISTANCE	Cole Information Services
	DIVORCE CENTER	Cole Information Services
	RAMOS DOCUMENT ASSSISTANCE SERVICES	Cole Information Services
	ORMONDE ERIN ATTORNEY AT LAW	Cole Information Services
2007	LATINO PAGES	Cole Information Services
	SEPULVEDA VICTOR ATTORNEY AT LAW	Cole Information Services
	FRESNO HOME LOANS	Cole Information Services
	CAPITAL SERVICES	Cole Information Services
	ORMONDE ERIN A PROFESSIONAL CORP	Cole Information Services
	CA RURAL LEGAL ASSISTANCE	Cole Information Services
	CHARLES MAGILL	Cole Information Services
	KEVIN G LITTLE ATTORNEY AT LAW	Cole Information Services
	INNOVATIVE SOLUTIONS	Cole Information Services
	STEVEN R HERDLICKA & ASSOCIATES	Cole Information Services
	EATON & EATON INSURANCE	Cole Information Services
	EL ENLACE	Cole Information Services
	RUDY BANUELOS ATTORNEY AT LAW	Cole Information Services
	LEONORE V SENG ASIA	Cole Information Services
	FRANKWOOD HOLDINGS LTD	Cole Information Services
	ARVAL LEGAL SERVICE KINGS & TULARE	Cole Information Services
	U S LOSS MITIGATION	Cole Information Services
	CAPITAL COLLECTIONS LLC	Cole Information Services
	GLASS & SEEBODE ATTORNEYS	Cole Information Services
	STOP ZONE INC	Cole Information Services
	FRESNO LEGAL SERVICES	Cole Information Services
	CA RULE LEGAL ASSISTANTS ORGN INC	Cole Information Services

<u>Year</u>	<u>Uses</u>	<u>Source</u>
2002	DANIEL L HARRALSON LAW OFFICES attorneys I I	R.L. Polk & Co Publishers
	RURAL HEALTH ADVOCACY INST I I	R.L. Polk & Co Publishers
1996	AAARPE LEGAL	R.L. Polk & Co Publishers
	& BUSINESS SVC	R.L. Polk & Co Publishers
	CALIFORNIA	R.L. Polk & Co Publishers
	RURAL	R.L. Polk & Co Publishers
	LEGAL ASSTNC	R.L. Polk & Co Publishers
	CURTIS & ASSOC	R.L. Polk & Co Publishers
	E MARSHALL HODGKINS	R.L. Polk & Co Publishers
	EARLY	R.L. Polk & Co Publishers
	OUTREACH SVC UCSC	R.L. Polk & Co Publishers
	GLASS & SEEBODE	R.L. Polk & Co Publishers
	LUTZ SENG	R.L. Polk & Co Publishers
	BOUDREAU	R.L. Polk & Co Publishers
	MICHAEL FANNON	R.L. Polk & Co Publishers
	STEVEN R	R.L. Polk & Co Publishers
	HRDLICKA & ASSOC	R.L. Polk & Co Publishers
	VALLEY	R.L. Polk & Co Publishers
	ADOPTION SVC	R.L. Polk & Co Publishers
	Boudreau Michael T	R.L. Polk & Co Publishers
	Hodgkins E M	R.L. Polk & Co Publishers
	Lutz James M	R.L. Polk & Co Publishers
	Sang Leonore V	R.L. Polk & Co Publishers
	Smith Ronald D	R.L. Polk & Co Publishers
1990	Building	R.L. Polk & Co Publishers
	Slater & Company acctg firm	R.L. Polk & Co Publishers
1986	Bnilding	R.L. Polk & Co Publishers
	Migliore & Slater acctg firm	R.L. Polk & Co Publishers
	Merrill Lynch Annex	R.L. Polk & Co Publishers
	No Return	R.L. Polk & Co Publishers
	Oakley arch eng	R.L. Polk & Co Publishers
	Bronzan Bruce assemblymn 31st diet	R.L. Polk & Co Publishers
	Klein Flnancial	R.L. Polk & Co Publishers
	Mullins Paul & Assocs marketing design	R.L. Polk & Co Publishers
	Vebre Roger K lwyr	R.L. Polk & Co Publishers
	Forrest Theo R lwyr	R.L. Polk & Co Publishers
	Mc Laughlin Wm T lwyr	R.L. Polk & Co Publishers
	Wall Jeffrey L Iwyr	R.L. Polk & Co Publishers

2120 KERN ST

<u>s</u>
C
C
F
F
F
F
F
F

2125 KERN ST

<u>Year</u>	<u>Uses</u>
2012	BEEBE & CO
	SHARP INSPECTION GROUP
	HILDA MONTOY ATTORNEY AT LAW
1990	Vacant
1986	Hotel Virgin
1980	Hotel Virgin
1975	Hotel Virgin
	KERN ST Conatd ONeil Kay Mrs
1970	Hotel Virgin
	ONeil Kay Mrs
1965	HOTEL VIRGIN
	ONEILL KAY MRS

2130 KERN ST

<u>Year</u>	<u>Uses</u>
1990	Vacant
1986	Vacant
1980	Fresno Republican Printery Co
1975	Fresno Republican Printery Co
1970	Fresno Republican Printery Co
1965	FRESNO REPUBLICAN PRINTERY CO

2131 KERN ST

<u>Year</u>	<u>Uses</u>
1990	Vacant
1986	County Opportunities Commission refugee dept
1980	Secretariat The professional typing serv

<u>Source</u>

Cole Information Services Cole Information Services R.L. Polk & Co Publishers R.L. Polk & Co Publishers

<u>Source</u>

Cole Information Services
Cole Information Services
Cole Information Services
R.L. Polk & Co Publishers
R.L. Polk & Co Publisher

<u>Source</u>

R.L. Polk & Co Publishers
R.L. Polk & Co Publishers
R.L. Polk & Co Publishers
R.L. Polk & Co Publishers
R.L. Polk & Co Publisher
R.L. Polk & Co Publisher

<u>Source</u>

R.L. Polk & Co Publishers
R.L. Polk & Co Publishers

R.L. Polk & Co Publishers

<u>Year</u> <u>Uses</u>

1975	Vacant	R.L. Polk
1970	Vacant	R.L. Polk
1965	VACANT	R.L. Polk

2133 KERN ST

<u>Year</u>	<u>Uses</u>
2002	FRESNO LEGAL SVC process servers
1986	County Opportunities Commission
1980	Indochinese Service Center
1975	Manpower Temporary Services temporary business serv
1970	Manpower & Sales Power Inc emp agcy
1965	VACANT

2134 KERN ST

<u>Year</u>	<u>Uses</u>	<u>Source</u>
2012	KERN COFFEE HOUSE	Cole Inform
2007	KERN STREET COFFEE COMPANY	Cole Inforr
	BAKER & STATHAM COFFEE INC	Cole Inform
2002	KERN STREET COFFEE SHOP coffee shops	R.L. Polk &

2135 KERN ST

<u>Year</u>	<u>Uses</u>
2007	DIVORCE CENTER
2002	DIVORCE CENTER divorce assistance

2137 KERN ST

<u>Year</u>	<u>Uses</u>	<u>Source</u>
2012	IRON BIRD MASSAGE STUDIO	Cole Informatio
1996	VAN NESS SOCIAL CLUB	R.L. Polk & Co
1990	Van Ness Social Club	R.L. Polk & Co
1986	Van Ness Social Club	R.L. Polk & Co
1980	Van Ness Club	R.L. Polk & Co
1975	Van Ness Club	R.L. Polk & Co
1970	Van Ness Club	R.L. Polk & Co
1965	VACANT	R.L. Polk & Co

2139 KERN ST

<u>Year</u>	<u>Uses</u>
2012	HOUSE OF HOLLYWOOD GRILL

Source

R.L.	Polk	& C	o P	ublish	ners
R.L.	Polk	& C	o P	ublisł	ner
R.L.	Polk	& C	o P	ublish	ner

Source

R.L. Polk	& Co Publishers
R.L. Polk	& Co Publishers
R.L. Polk	& Co Publishers
R.L. Polk	& Co Publishers
R.L. Polk	& Co Publisher

R.L. Polk & Co Publisher

rmation Services rmation Services rmation Services & Co Publishers

Source

Cole Information Services R.L. Polk & Co Publishers

on Services Publishers Publishers Publishers Publishers Publishers Publisher Publisher

<u>Source</u>

Cole Information Services

Year Uses

2007 THE OLIVE PRESS

2148 KERN ST

<u>Year</u>	<u>Uses</u>
1975	Fennells Sunland Service gas sta
1970	Fennells Sunland Service gas sta
1965	FENNELLS SUNLAND SERVICE GAS ST

<u>MONO</u>

1928 MONO

<u>Year</u> <u>Uses</u> Source 1947 R.L. Polk & Co Publishers Merino J E saw filer 1942 Merino J J saw filer R.L. Polk & Co Publishers R.L. Polk & Co Publishers Fulton intersects 1937 R.L. Polk & Co Publishers Borg P A blksmith R.L. Polk & Co Publishers Malone J L welder R.L. Polk & Co Publishers Merino J J saw filer R.L. Polk & Co Publishers Fulton intersects 1927 R.L. Polk & Co Publishers Borg P A blksmth

1940 MONO

<u>Year</u>	<u>Uses</u>
1952	Universal Enterprises War Surplus

1945 MONO

<u>Year</u>	<u>Uses</u>
1958	Foreign Mtr Sis
1952	Brittsan Motors

2014 MONO

<u>Year</u>	<u>Uses</u>
1922	Knight J H

2018 MONO

YearUses1922Krulonovich John

2024 MONO

<u>Year</u>	<u>Uses</u>
1922	Clement Mrs M L

<u>Source</u>

Cole Information Services

<u>Source</u>

R.L. Polk & Co Publishers R.L. Polk & Co Publisher R.L. Polk & Co Publisher

Source R.L. Polk & Co Publishers

Source R.L. Polk & Co Publishers R.L. Polk & Co Publishers

<u>Source</u> Polk: Husted Directory Co.

Source Polk: Husted Directory Co.

Source Polk: Husted Directory Co.

2025 MONO

<u>Year</u>	<u>Uses</u>
1942	Vacant
1937	Vacant

2026 MONO

<u>Year</u>	<u>Uses</u>
1922	Raulston HE

2027 MONO

<u>Year</u>	<u>Uses</u>
1927	Boyer C P & Co tires

2039 MONO

<u>Year</u>	<u>Uses</u>
1947	Roberts D E

MONO ST

1928 MONO ST

<u>Year</u>	<u>Uses</u>	<u>Source</u>
1932	Borg P A blksmth	R.L. Polk & Co Publishers
	Fulton intersects	R.L. Polk & Co Publishers

2020 MONO ST

 Year
 Uses

 2012
 JIC SPORTING GOODS OF FRESNO

2027 MONO ST

<u>Year</u>	<u>Uses</u>	
1932	chines	
	Hyde W J vending ca	

2036 MONO ST

<u>Year</u>	<u>Uses</u>
1932	Childers G A used autos

VAN NESS

719 VAN NESS

<u>Year</u>	<u>Uses</u>
1922	Vacant

<u>Source</u>

R.L. Polk & Co Publishers R.L. Polk & Co Publishers

Source Polk: Husted Directory Co.

Source R.L. Polk & Co Publishers

Source R.L. Polk & Co Publishers

<u>Source</u> Cole Information Services

Source R.L. Polk & Co Publishers R.L. Polk & Co Publishers

Source R.L. Polk & Co Publishers

<u>Source</u> Polk: Husted Directory Co.

729 VAN NESS

<u>Year</u>	<u>Uses</u>	
1922	Hughes J A	
731 VAN I	NESS	
<u>Year</u>	<u>Uses</u>	
1922	Patton Mrs Maggie	
	Wills P A	
739 VAN I	NESS	
<u>Year</u>	<u>Uses</u>	
1922	Hammond J T	
749 VAN	NESS	
<u>Year</u>	<u>Uses</u>	
1922	Marshall F B	
754 VAN	NESS	
<u>Year</u>	<u>Uses</u>	
1922	ingmens Hotel	
	Salvation Army Work	
822 VAN NESS		
822 VAN I	NESS	
822 VAN I <u>Year</u>		
<u>Year</u>	<u>Uses</u> Vacant	
<u>Year</u> 1922	<u>Uses</u> Vacant NESS	
<u>Year</u> 1922 823 VAN	<u>Uses</u> Vacant NESS <u>Uses</u>	
<u>Year</u> 1922 823 VAN I <u>Year</u>	<u>Uses</u> Vacant NESS <u>Uses</u> Sadoyan Peter	
Year 1922 823 VAN 1 <u>Year</u> 1922 827 VAN 1	<u>Uses</u> Vacant NESS <u>Uses</u> Sadoyan Peter	
Year 1922 823 VAN 1 <u>Year</u> 1922 827 VAN 1	Uses Vacant NESS Uses Sadoyan Peter NESS	
Year 1922 823 VAN 1 Year 1922 827 VAN 1 Year	Uses Vacant NESS Uses Sadoyan Peter NESS Uses Salvation Army Citadel	
Year 1922 823 VAN 1 Year 1922 827 VAN 1 Year 1922	Uses Vacant NESS Uses Sadoyan Peter NESS Uses Salvation Army Citadel	
Year 1922 823 VAN 1 Year 1922 827 VAN 1 Year 1922 854 VAN 1	Uses Vacant NESS Uses Sadoyan Peter NESS Uses Salvation Army Citadel	
Year 1922 823 VAN 1 Year 1922 827 VAN 1 Year 1922 854 VAN 1 Year	Uses Vacant NESS Uses Sadoyan Peter NESS Uses Salvation Army Citadel NESS Uses Haney Mrs G K	
Year 1922 823 VAN 1 Year 1922 827 VAN 1 Year 1922 854 VAN 1 Year 1922 912 VAN 1	Uses Vacant NESS Uses Sadoyan Peter NESS Uses Salvation Army Citadel NESS Uses Haney Mrs G K	
Year 1922 823 VAN 1 Year 1922 827 VAN 1 Year 1922 854 VAN 1 Year 1922 912 VAN 1	Uses Vacant NESS Uses Sadoyan Peter NESS Uses Salvation Army Citadel NESS Uses Haney Mrs G K NESS	

Source Polk: Husted Directory Co.

Source Polk: Husted Directory Co. Polk: Husted Directory Co.

Source Polk: Husted Directory Co.

Source Polk: Husted Directory Co.

Source Polk: Husted Directory Co. Polk: Husted Directory Co.

Source Polk: Husted Directory Co.

Source Polk: Husted Directory Co.

Source Polk: Husted Directory Co.

<u>Source</u> Polk: Husted Directory Co.

Source Polk: Husted Directory Co. Polk: Husted Directory Co.

925 VAN NESS

<u>Year</u>	<u>Uses</u>	<u>Source</u>
1922	Sequoia Hotel	Polk: Husted

VAN NESS AVE

717 VAN NESS AVE

<u>Year</u>	<u>Uses</u>
2012	EMERALD THRIFT STORE
	CANCER FEDERATION INC
2007	JAMES COMMINS
	CANCER FEDERATION INC
	EMERALD THRIFT STORE

718 VAN NESS AVE

<u>Year</u>	<u>Uses</u>	<u>Source</u>
1990	b Vacant	R.L. Polk & Co Publishers
1932	Ritchey L R	R.L. Polk & Co Publishers

719 VAN NESS AVE

<u>Year</u>	<u>Uses</u>	<u>Source</u>
1990	Vacant	R.L. Polk & Co Publishers
1958	dept	R.L. Polk & Co Publishers
	Beckett Frank E Co uphol	R.L. Polk & Co Publishers
1942	Budde L L auto trmr	R.L. Polk & Co Publishers
1937	Budde L L auto trmr	R.L. Polk & Co Publishers
1932	stering	R.L. Polk & Co Publishers
	Budde L L auto uphol	R.L. Polk & Co Publishers

720 VAN NESS AVE

<u>Year</u>	<u>Uses</u>
1990	aShultz Charles
	bBorn August
1958	Junior Achievement of Fresno
	County Inc am
1952	Fire Dept Sta 2
1947	Fire Dept Sta 2
1942	Fire Dept Sta
1937	City Fire Dept Sta No
1932	Fire Dept sta

d Directory Co.

Source

Cole Information Services Cole Information Services Cole Information Services Cole Information Services Cole Information Services

c

Source

R.L. Polk & Co Publishers R.L. Polk & Co Publishers

721 VAN NESS AVE

<u>Year</u>	<u>Uses</u>	<u>Source</u>
1990	Vacant	R.L. Polk & Co Publishers
1937	Mc Farland H B radiator	R.L. Polk & Co Publishers
1932	Mc Farland H B radiator	R.L. Polk & Co Publishers

<u>Year</u> <u>Source</u> <u>Uses</u> 1990 R.L. Polk & Co Publishers Hernandez Basilio

723 VAN NESS AVE

722 VAN NESS AVE

<u>Year</u>	<u>Uses</u>	<u>Source</u>
1990	Gross Mary Ann	R.L. Polk & Co P

724 VAN NESS AVE

<u>Year</u>	<u>Uses</u>	<u>Source</u>
1990	Cruz Jessie	R.L. Polk & Co Publishers
1952	Fire Dept hdqtrs	R.L. Polk & Co Publishers
1947	Fire Dept hdqrs	R.L. Polk & Co Publishers
1942	Fire Dept hdqrs	R.L. Polk & Co Publishers
1937	City Fire Dept hdqtrs	R.L. Polk & Co Publishers
1932	Fire Dept hdqtrs	R.L. Polk & Co Publishers

725 VAN NESS AVE

<u>Year</u>	<u>Uses</u>
1990	Vacant

726 VAN NESS AVE

<u>Year</u>	<u>Uses</u>
1990	Strelo Timothy

727 VAN NESS AVE

<u>Year</u>	<u>Uses</u>	<u>Source</u>
2012	AMERICAN VINTAGE THRIFT	Cole Information Service
	BIG BROTHERS BIG SISTERS FOR DONATIO	Cole Information Service
2007	AMERICAN VINTAGE THRIFT	Cole Information Service
2002	AMERICAN VINTAGE THRIFT thrift shops	R.L. Polk & Co Publishe
	BIG BIROTHERS & BIG SISTERS thrift shops	R.L. Polk & Co Publishe
1990	Rodriguez Mark S	R.L. Polk & Co Publishe
	Alvarado Manuel	R.L. Polk & Co Publishe

Publishers

Sourco

<u>Source</u>

R.L. Polk & Co Publishers

<u>Source</u>

R.L. Polk & Co Publishers

ces ces

ces ers ers

ers ers

<u>Year</u>	<u>Uses</u>	<u>s</u>
1986	Good Samaritan Thrift Store Inc	R
1980	Vacant	R
1975	Vacant	R
1970	Veterans Thrift Store used mdse	R
1965	VETERANS THRIFT STORE USED MDSE	R
1962	Veterans Thrift Store used mdse	Ρ
1958	Vacant	R
1952	Beckett Frank E Co parts dept	R
1947	Beckett F E Co autos	R
1942	Black F P gro	R
1937	Sears Roebuck & Co dept	R
	store	R
1932	Sears Roebuck & Co	R
	dept store	R

728 VAN NESS AVE

<u>Year</u>	<u>Uses</u>	<u>Source</u>
1990	Martin Ronald	R.L. Polk & Co Publishers

729 VAN NESS AVE

<u>Year</u>	<u>Uses</u>	<u>Source</u>
1990	Jakusz Mike	R.L. Polk & Co Publishers

730 VAN NESS AVE

<u>Year</u>	<u>Uses</u>
1990	Vacant
	Vacant
1986	Vacant
1980	Vacant
1975	Central Valley Taxidermy
1970	Vacant
1965	HIGHLAND CLUB
1962	Vacant
1958	Atlantic Club restr
1952	Eskender Geo restr
1947	Eskender Geo restr
1942	Eskender Geo liquors
1937	Eskender Geo beer
1932	Mc Neese G J tires

<u>Source</u>

R.L. Polk & Co Publishers
R.L. Polk & Co Publishers
R.L. Polk & Co Publishers
R.L. Polk & Co Publisher
R.L. Polk & Co Publisher
Pacific Telephone
R.L. Polk & Co Publishers

<u>Source</u>

R.L. Polk & Co Publishers
R.L. Polk & Co Publishers
R.L. Polk & Co Publisher
R.L. Polk & Co Publisher
Pacific Telephone
Pacific Telephone R.L. Polk & Co Publishers
R.L. Polk & Co Publishers
R.L. Polk & Co Publishers R.L. Polk & Co Publishers
R.L. Polk & Co Publishers R.L. Polk & Co Publishers R.L. Polk & Co Publishers

<u>Year</u> <u>Uses</u>

1927 Golden State Garage

731 VAN NESS AVE

<u>Uses</u> <u>Year</u>

1990 Johnson Leo

732 VAN NESS AVE

<u>Year</u>	<u>Uses</u>
1970	Vacant
1962	Jacobs Garage auto reprs
	Jacobs Harry auto body repr AD
1958	Jacobs Garage auto reprs
	Jacobs Harry H auto body repr ad
1952	Jacobs H H auto pntr
1947	Jacobs Garage
1942	Vacant
1937	Herrold F E auto repr
1932	Pattersons Garage
1927	Budde L L auto tops
	Patijian A K

734 VAN NESS AVE

<u>Year</u>	<u>Uses</u>	<u>Source</u>
1986	Vacant	R.L. Polk & Co Publisher
1980	Asteco Lithographics	R.L. Polk & Co Publisher
1975	State Employment Development Dept Casual Lab Ofc	R.L. Polk & Co Publisher
1970	Vacant	R.L. Polk & Co Publisher
1965	VACANT	R.L. Polk & Co Publisher
1962	Adv Design Serv agcy	Pacific Telephone
1958	Maries Cafe	R.L. Polk & Co Publisher
1952	LaCasse E J restr	R.L. Polk & Co Publisher
1947	La Casse E J restr	R.L. Polk & Co Publisher
1942	Snelson C E restr	R.L. Polk & Co Publisher
1937	Ragsdale D F restr	R.L. Polk & Co Publisher
1932	Wells Birdie restr	R.L. Polk & Co Publisher
1927	Mc Farland H B radio	R.L. Polk & Co Publisher

Source

R.L. Polk & Co Publishers

Source R.L. Polk & Co Publishers

Source

R.L. Polk & Co Publisher Pacific Telephone Pacific Telephone R.L. Polk & Co Publishers R.L. Polk & Co Publishers

R.L. Polk & Co Publishers
R.L. Polk & Co Publishers
R.L. Polk & Co Publishers
R.L. Polk & Co Publisher
R.L. Polk & Co Publisher
Pacific Telephone
R.L. Polk & Co Publishers

736 VAN NESS AVE

<u>Year</u>	<u>Uses</u>
1975	Vacant
1970	Vacant
1965	VACANT
1958	Ryan Jos A acct AAM
1952	Ryan J A acct
1947	Eskender A E barber
1942	Owl Barber Shop
1937	Eskender Geo barber
1932	Eskender Geo barber
1927	Vacant

738 VAN NESS AVE

<u>Year</u>	<u>Uses</u>	<u>Source</u>
1990	Vacant	R.L. Polk & C
1986	Pauls Cleaners & Hatters	R.L. Polk & C
1980	Pauls Cleaners & Hatters	R.L. Polk & C
1975	Pauls Cleaners & Hatters	R.L. Polk & C
1970	Pauls Cleaners	R.L. Polk & C
1965	PAULS CLEANERS	R.L. Polk & C
1962	Pauls Cins do	Pacific Teleph
1958	Pauls Clns AAM	R.L. Polk & C
1952	Najimian Paul clo clnr	R.L. Polk & C
1947	Najimian Paul clo clnr	R.L. Polk & C
1942	Najimian Paul do clnr	R.L. Polk & C
1937	Najimian Paul do clnr	R.L. Polk & C
1932	Vacant	R.L. Polk & C

747 VAN NESS AVE

<u>Year</u>	<u>Uses</u>
1958	Blacks Auto Park
1952	Blacks Auto Park
1947	Blacks Auto Park
1942	Blacks Auto Park
1937	Blacks Auto Park
1932	Blacks Auto Park

<u>Source</u>

R.L. Polk & Co Publishers
R.L. Polk & Co Publisher
R.L. Polk & Co Publisher
R.L. Polk & Co Publishers

~

R.L. Polk & Co Publishers
R.L. Polk & Co Publishers
R.L. Polk & Co Publishers
R.L. Polk & Co Publishers
R.L. Polk & Co Publisher
R.L. Polk & Co Publisher
Pacific Telephone
R.L. Polk & Co Publishers

<u>Source</u>

R.L. Polk & Co Publishers
R.L. Polk & Co Publishers

750 VAN NESS AVE

<u>Year</u>	<u>Uses</u>	<u>Source</u>
2002	VAN NESS INYO PARKING parking stations & garages	R.L. Polk & Co Publishers
1996	VAN NESS INYO PARKING	R.L. Polk & Co Publishers
1990	Van Ness Inyo Parking Lot	R.L. Polk & Co Publishers
1986	Inyo Van Ness Parking Lot	R.L. Polk & Co Publishers
1980	Inyo Van Ness Parking Lot	R.L. Polk & Co Publishers
1975	Lesco Service elec shaver repr	R.L. Polk & Co Publishers
1970	Remington Rand Elec Shaver Div Sperry Rand Corp	R.L. Polk & Co Publisher
1965	DIV SPERRY RAND CORP	R.L. Polk & Co Publisher
	REMINGTON RAND ELEC SHAVEP	R.L. Polk & Co Publisher
1962	VAN NESS AV FROM Contd	Pacific Telephone
	Div of Sperry Rand Corp AD	Pacific Telephone
	Remington Rand Elec Shaver	Pacific Telephone
1952	Kissler Rudolph restr	R.L. Polk & Co Publishers
1947	Kissler Rudolph	R.L. Polk & Co Publishers
1942	King C H restr	R.L. Polk & Co Publishers

755 VAN NESS AVE

<u>Uses</u>	<u>Source</u>
AMERICAN BLUES TRADING	Cole Information Ser
THRIFT MART	Cole Information Ser
VINTAGE VOOLA	Cole Information Ser
THRIFT MART	Cole Information Ser
AMERICAN BLUES TRADING thrift shops N	R.L. Polk & Co Publi
Gottachalks Distribution Cntr	R.L. Polk & Co Publi
Gottechalks Distribution Cntr	R.L. Polk & Co Publi
Gottschalk E & Co Inc distribution center	R.L. Polk & Co Publi
Gottschalks E & Co Inc distribution	R.L. Polk & Co Publi
center	R.L. Polk & Co Publi
Gottschalks E & Co Inc Stge	R.L. Polk & Co Publi
STGE	R.L. Polk & Co Publi
GOTTSCHALKS E & CO INC	R.L. Polk & Co Publi
Gottschalks E Co Inc servbldg	Pacific Telephone
Mayfair Mkts div ofc	R.L. Polk & Co Publi
Blacks gro	R.L. Polk & Co Publi
Blacks gro	R.L. Polk & Co Publi
Black F P gro	R.L. Polk & Co Publi
	AMERICAN BLUES TRADING THRIFT MART VINTAGE VOOLA THRIFT MART AMERICAN BLUES TRADING thrift shops N Gottachalks Distribution Cntr Gottechalks Distribution Cntr Gottschalk E & Co Inc distribution center Gottschalks E & Co Inc distribution center Gottschalks E & Co Inc Stge STGE GOTTSCHALKS E & CO INC Gottschalks E Co Inc servbldg Mayfair Mkts div ofc Blacks gro

R.L. Polk & Co Publishers
R.L. Polk & Co Publishers
R.L. Polk & Co Publisher
R.L. Polk & Co Publisher
R.L. Polk & Co Publisher
Pacific Telephone
Pacific Telephone
Pacific Telephone
R.L. Polk & Co Publishers
R.L. Polk & Co Publishers
R.L. Polk & Co Publishers

Cole Information Services
Cole Information Services
Cole Information Services
Cole Information Services
R.L. Polk & Co Publishers
R.L. Polk & Co Publisher
R.L. Polk & Co Publisher
R.L. Polk & Co Publisher
Pacific Telephone
R.L. Polk & Co Publishers

<u>Year</u>	<u>Uses</u>
1937	Pugsley & Green meats
	Kollmeyer Wiley baker
	Blacks Package Co Inc
1932	meats
	Shaughnessy W E
	Le Masters Roy bakery
	Goset E S restr
	Blacks Package Co gro
1927	Inc gro
	Blacks Package Co

757 VAN NESS AVE

<u>Year</u>	<u>Uses</u>
1937	King C H restr

760 VAN NESS AVE

<u>Year</u>	<u>Uses</u>
1975	David Parking auto parking
1970	Troys Auto Parking
1965	TROYS AUTO PARKING
1962	Inyo Intersects
	Center Parking
1937	Inyo intersects
	Fearon Ernest gas sta
1932	Inyo intersects
	Standard Stations Inc

801 VAN NESS AVE

<u>Year</u>	<u>Uses</u>	<u>Source</u>
2012	ACE PARKING	Cole Information Serv
2002	MPCO SYSTEM PARKING parking stations & garages	R.L. Polk & Co Publis
	Not Verified 7 Apts	R.L. Polk & Co Publis
	Lowe Larry D	R.L. Polk & Co Publis
1996	PARKING PLACE	R.L. Polk & Co Publis
1990	Parking Place the	R.L. Polk & Co Publis
	Mares Henry	R.L. Polk & Co Publis
1986	Mall Parking Lot No	R.L. Polk & Co Publis
1980	Mall Parking Lot No	R.L. Polk & Co Publis
1975	Mall Parking Lot No	R.L. Polk & Co Publis

Source

R.L. Polk & Co Publishers R.L. Polk & Co Publishers

<u>Source</u>

R.L. Polk & Co Publishers

Source

R.L. Polk & Co Publishers R.L. Polk & Co Publisher R.L. Polk & Co Publisher Pacific Telephone Pacific Telephone R.L. Polk & Co Publishers R.L. Polk & Co Publishers R.L. Polk & Co Publishers R.L. Polk & Co Publishers

vices shers shers shers shers shers shers shers shers shers

<u>Year</u>	<u>Uses</u>	<u>Source</u>
1965	CALIFORNIAN HOTEL AUTO PARK	R.L. Polk
1962	Californian Hotel Auto Park	Pacific Te
1958	Californian Hotel Auto Park	R.L. Polk
1952	R & L Shell Sta	R.L. Polk
1947	Thomas E H gas sta	R.L. Polk
1942	Davenports Servicenter	R.L. Polk
1937	Shell Oil Co gas sta	R.L. Polk
1932	Shell Oil Co gas sta	R.L. Polk
	S 02 Madsen H J ins	R.L. Polk
	Pomona Pump Co	R.L. Polk
1927	Shell Co of Cal gas	R.L. Polk

802 VAN NESS AVE

<u>Year</u>	<u>Uses</u>	<u>Source</u>
1990	Vacant Apts	R.L. Polk & Co Publishers
	Vacant	R.L. Polk & Co Publishers
1986	Vacant	R.L. Polk & Co Publishers
1980	Adult World	R.L. Polk & Co Publishers
1975	Zebs Inn Crowd cocktails	R.L. Polk & Co Publishers
1970	Vacant	R.L. Polk & Co Publisher
1965	SARIS COCTAIL LOUNGE & RFSTR	R.L. Polk & Co Publisher
1962	Saris Pink Cloud Cocktail lounge and restr	Pacific Telephone
1958	Hamburger Heaven restr	R.L. Polk & Co Publishers
1952	Gundunas P K restr	R.L. Polk & Co Publishers
1947	Donabedian John restr	R.L. Polk & Co Publishers
1942	Johnnies Cafe	R.L. Polk & Co Publishers
1937	Booras Peter restr	R.L. Polk & Co Publishers
1927	Pomona Mfg Co	R.L. Polk & Co Publishers
	pumps	R.L. Polk & Co Publishers
	Madsen H J ins	R.L. Polk & Co Publishers
	March R A mech eng	R.L. Polk & Co Publishers

804 VAN NESS AVE

<u>Year</u>	<u>Uses</u>	<u>Source</u>
1990	aReininghaus Christine	R.L. Polk & Co Publishers
	b Tarin Trinidad	R.L. Polk & Co Publishers
	County Probation Department	R.L. Polk & Co Publishers
	County Baliff Servs Supvr	R.L. Polk & Co Publishers
1986	Probation Department	R.L. Polk & Co Publishers

& Co Publisher elephone & Co Publishers & Co Publishers

R.L. Polk & Co Publishers
R.L. Polk & Co Publishers
R.L. Polk & Co Publisher
R.L. Polk & Co Publisher
Pacific Telephone
R.L. Polk & Co Publishers

L.	POIK	à	0.0	Publishers
L.	Polk	&	Co	Publishers
L.	Polk	&	Co	Publishers
L.	Polk	&	Co	Publishers
L.	Polk	&	Со	Publishers

<u>Year</u><u>Uses</u>

1980 STREET CONTINUED Probation Department

805 VAN NESS AVE

Year Uses

806 VAN NESS AVE

<u>Year</u>	<u>Uses</u>
1990	Silvey Ronald
1952	Torosian T M ins
	Barsamian H S real est
1947	Torosian T M ins
1942	Vacant
1937	County Adult State Aid
1932	Cicerello Frank tailor
1927	Cicerello Frank tailor

807 VAN NESS AVE

<u>Year</u>	<u>Uses</u>	<u>Source</u>
1990	Platzek Ethel	R.L. Polk & Co Publishers
1927	Yezdan Dickram	R.L. Polk & Co Publishers

808 VAN NESS AVE

<u>Year</u>	<u>Uses</u>
1990	OMc Fadden Roe L
1932	Northington T B office
1927	ers Conference
	National Automobile
	Pacific Coast Auto
	mobile Underwrit

809 VAN NESS AVE

<u>Year</u>	<u>Uses</u>
1990	Egigian Paul

810 VAN NESS AVE

<u>Year</u>	<u>Uses</u>

1990 it Najarian Joel

<u>Source</u>

R.L. Polk & Co Publishers R.L. Polk & Co Publishers

<u>Source</u>

R.L. Polk & Co Publishers

<u>Source</u>

R.L. Polk & Co Publishers
R.L. Polk & Co Publishers

<u>Source</u>

R.L. Polk & Co Publishers

<u>Source</u>

R.L. Polk & Co Publishers

<u>Source</u>

R.L. Polk & Co Publishers

811 VAN NESS AVE

<u>Year</u>	<u>Uses</u>	<u>Source</u>
2002	Buchanan Neal	R.L. Polk & Co Publishers
	Buchanan Leslie N	R.L. Polk & Co Publishers
	Not Verified 14 Apts	R.L. Polk & Co Publishers
1990	Thomas Austin	R.L. Polk & Co Publishers

812 VAN NESS AVE

<u>Year</u>	<u>Uses</u>	<u>Source</u>
1990	Vacant	R.L. Polk & Co P
	Amaya Jose	R.L. Polk & Co P
1986	Vacant	R.L. Polk & Co P
1980	Dinos Sports Center billiards	R.L. Polk & Co P
1975	Dinos Sports Center billiards	R.L. Polk & Co P
1970	Play Pool	R.L. Polk & Co P
1965	VACANT	R.L. Polk & Co P
1962	Vacant	Pacific Telephon
1958	Nason R N & Co paint	R.L. Polk & Co P
1952	Nason R N & Co paint	R.L. Polk & Co P
1947	Wright J E real est	R.L. Polk & Co P
	Wright M E real est	R.L. Polk & Co P
1942	Wright J E real est	R.L. Polk & Co P
1937	Valley Liquor Stores	R.L. Polk & Co P
1932	Vetter E R bottlers	R.L. Polk & Co P
1927	Beazell A G mfrs agt	R.L. Polk & Co P
	Johnson C E mfrs agt	R.L. Polk & Co P

813 VAN NESS AVE

<u>Year</u>	<u>Uses</u>

1990 Mallot Bruce

814 VAN NESS AVE

<u>Year</u>	<u>Uses</u>	<u>Source</u>
1990	Ramirez Jose	R.L. Polk & Co Publish
	Jehoshuss Copy Service copying	R.L. Polk & Co Publish
	Open Door Spirit Center the cntr	R.L. Polk & Co Publish
	Artist At Work studio & gallery	R.L. Polk & Co Publish
1986	Artist At Work	R.L. Polk & Co Publish
1980	Vacant	R.L. Polk & Co Publish
1975	Crest Jewelers	R.L. Polk & Co Publish

R.L. Polk & Co Publishers
R.L. Polk & Co Publishers
R.L. Polk & Co Publisher
R.L. Polk & Co Publisher
Pacific Telephone
R.L. Polk & Co Publishers

<u>Source</u>

R.L. Polk & Co Publishers

hers hers hers hers hers hers hers

<u>Year</u>	<u>Uses</u>	
1970	Crest Jewelers	
1965	SONDERGARDS ATHLETIC SUPPLY CO WHOL & RETAIL	
1962	Sondergards Athletic Sup Co whol	
1958	Vacant	
1952	Arbaugh C M & Co cotton gds mfrs	
1947	Malazian Oscar restr	
1942	Malazian Oscar restr	
1927	Samuels Aaron	

815 VAN NESS AVE

<u>Uses</u>
Hopkins Bobby
Priest & Harm used

816 VAN NESS AVE

<u>Year</u>	<u>Uses</u>	<u>Source</u>
2002	TUR AMERICA travel agencies & bureaus	R.L. Polk &
	TOUR AMERICA	R.L. Polk &
1996	TUR AMERICA	R.L. Polk &
1990	Derrick Bonnie	R.L. Polk &
	Dinos Bar lounge	R.L. Polk &
1986	Dinos Sports Center	R.L. Polk &
1980	Fresno Grocery	R.L. Polk &
1975	Vacant	R.L. Polk &
1970	Vacant	R.L. Polk &
1962	Vacant	Pacific Tel
1958	Byrne John C cotton dir	R.L. Polk &
1952	Howard Cotton Co	R.L. Polk &
	Murphey & McCain cotton	R.L. Polk &
1947	Taylor A E real est	R.L. Polk &
	Sloan R L real est	R.L. Polk &
	Spot Realty Service	R.L. Polk &
1942	Vacant	R.L. Polk &
1937	Peoples Used Car Market	R.L. Polk &

817 VAN NESS AVE

<u>Year</u>	<u>Uses</u>	<u>Source</u>
1990	Tucker Marlene	R.L. Polk & Co Publishers

<u>Source</u>

R.L. Polk & Co Publisher R.L. Polk & Co Publisher

Pacific Telephone R.L. Polk & Co Publishers R.L. Polk & Co Publishers

<u>Source</u>

R.L. Polk & Co Publishers R.L. Polk & Co Publishers

R.L. Polk & Co Publishers
R.L. Polk & Co Publishers
R.L. Polk & Co Publisher
Pacific Telephone
Pacific Telephone R.L. Polk & Co Publishers
R.L. Polk & Co Publishers
R.L. Polk & Co Publishers R.L. Polk & Co Publishers
R.L. Polk & Co Publishers R.L. Polk & Co Publishers R.L. Polk & Co Publishers
R.L. Polk & Co Publishers R.L. Polk & Co Publishers R.L. Polk & Co Publishers R.L. Polk & Co Publishers
R.L. Polk & Co Publishers R.L. Polk & Co Publishers R.L. Polk & Co Publishers R.L. Polk & Co Publishers R.L. Polk & Co Publishers
R.L. Polk & Co Publishers R.L. Polk & Co Publishers

818 VAN NESS AVE

<u>Year</u>	<u>Uses</u>	<u>Source</u>
1990	bEchols Perry	R.L. Polk & Co Publishers
	aFry Addle L	R.L. Polk & Co Publishers

819 VAN NESS AVE

<u>Year</u>	<u>Uses</u>
1990	Vacant
1952	Sherrys Liquor Store
1947	Sherrys Liquor Stores
1937	Davenports Servicenter gas

820 VAN NESS AVE

<u>Year</u>	<u>Uses</u>	<u>Source</u>
2012	HEROS SPORTS LOUNGE & PIZZA COMPANY	Cole Information Services
1990	a Vacant	R.L. Polk & Co Publishers
	b Vacant	R.L. Polk & Co Publishers
	Vacant	R.L. Polk & Co Publishers
1986	Daniels Interiors interior designing & gifts	R.L. Polk & Co Publishers
1980	Daniels Columbia Whse	R.L. Polk & Co Publishers
1975	Daniels Columbia Whse	R.L. Polk & Co Publishers
1970	Daniels Columbia Whse	R.L. Polk & Co Publisher
1965	HEARD PERRY M WHOL MENS CLO	R.L. Polk & Co Publisher
1962	Heard Perry M whol ne ns do	Pacific Telephone
1958	Heard Perry M whol mens do	R.L. Polk & Co Publishers
1952	Asher Sidney shoes	R.L. Polk & Co Publishers
1947	Fisher Glassford Hardware Co	R.L. Polk & Co Publishers
1942	Fisher Glassford Hdw Co	R.L. Polk & Co Publishers
1937	Herring & Kieffer used cars	R.L. Polk & Co Publishers
1932	Herzog J A used cars	R.L. Polk & Co Publishers
1927	Williams & Mc Alis	R.L. Polk & Co Publishers
	ter used cars	R.L. Polk & Co Publishers

821 VAN NESS AVE

<u>Year</u>	<u>Uses</u>	<u>Source</u>
1990	Palacios Robert	R.L. Polk & Co Publishers
1952	Salvation Army Welfare Office	R.L. Polk & Co Publishers
1927	Givens W B	R.L. Polk & Co Publishers

<u>Source</u>

R.L. Polk & Co Publishers
R.L. Polk & Co Publishers
R.L. Polk & Co Publishers
R.L. Polk & Co Publishers

<u>Source</u>

R.L. Polk & Co Publishers
R.L. Polk & Co Publishers
R.L. Polk & Co Publisher
R.L. Polk & Co Publisher
Pacific Telephone
Pacific Telephone R.L. Polk & Co Publishers
·
R.L. Polk & Co Publishers
R.L. Polk & Co Publishers R.L. Polk & Co Publishers
R.L. Polk & Co Publishers R.L. Polk & Co Publishers R.L. Polk & Co Publishers
R.L. Polk & Co Publishers R.L. Polk & Co Publishers R.L. Polk & Co Publishers R.L. Polk & Co Publishers
R.L. Polk & Co Publishers R.L. Polk & Co Publishers R.L. Polk & Co Publishers R.L. Polk & Co Publishers R.L. Polk & Co Publishers

olk & Co Publishers	

822 VAN NESS AVE

<u>Year</u>	<u>Uses</u>
1990	Vacant
1927	Brayton C F

823 VAN NESS AVE

<u>Year</u>	<u>Uses</u>
1990	Baker Herbert
1952	Sirian Haji shoe repr
1947	Sirian Haji shoe repr
1942	Menzoian S K shoe repr
1937	Jelalian Abr shoe repr
1932	Jelalian Abr shoe repr
	S 25 Salvation Army Hall
1927	Galalian A shoe repr

824 VAN NESS AVE

<u>Year</u>	<u>Uses</u>
1990	De Fonseka Tyrone

825 VAN NESS AVE

<u>Year</u>	<u>Uses</u>	<u>Source</u>
1990	OAvalos Pedro	R.L. Polk & Co Publishers
1952	Salvation Army Citadel Corps	R.L. Polk & Co Publishers
1947	Salvation Army Citadel Corps	R.L. Polk & Co Publishers
1942	Salvation Army Citadel	R.L. Polk & Co Publishers
	Corps	R.L. Polk & Co Publishers
1937	Salvation Army Hall	R.L. Polk & Co Publishers
1927	Salvation Army Hall	R.L. Polk & Co Publishers

826 VAN NESS AVE

<u>Year</u>	<u>Uses</u>	<u>Sourc</u>
1990	Choochian Housep	R.L. Po
1958	Valley Motor Lines salvage store	R.L. Po
1952	Heard P M whol mens furngs	R.L. Po
1947	Heard P M whol mens furngs	R.L. Po
1942	Heard P M mens furngs	R.L. Po
1937	Heard P M whol mens	R.L. Po
	furngs	R.L. Po
1932	Vacant	R.L. Po
1927	Mullen Jas whol	R.L. Po

<u>Source</u>

R.L. Polk & Co Publishers R.L. Polk & Co Publishers

<u>Source</u>

R.L. Polk & Co Publishers
R.L. Polk & Co Publishers

<u>Source</u>

R.L. Polk & Co Publishers

се

R.L. Polk & Co Publishers
R.L. Polk & Co Publishers

<u>Year</u> <u>Uses</u>

1927 mens furngs

827 VAN NESS AVE

<u>Year</u>	<u>Uses</u>	<u>Source</u>
1990	Darrett Ernestine	R.L. Polk & Co Publishers
1965	CALIFORNIAN HOTEL AUTO PARK	R.L. Polk & Co Publisher
	ANNEX	R.L. Polk & Co Publisher
1962	k Californian Hotel Auto Park	Pacific Telephone
	Annex	Pacific Telephone
1958	k Californian Hotel Auto	R.L. Polk & Co Publishers
	Park Annex	R.L. Polk & Co Publishers
1952	Avedisian B Z tailor	R.L. Polk & Co Publishers
	Salvation Army Citadel Hotel	R.L. Polk & Co Publishers
	Coats L J	R.L. Polk & Co Publishers
1947	Citadel Hotel	R.L. Polk & Co Publishers
	Avedisian B Z tailor	R.L. Polk & Co Publishers
	Hall E E	R.L. Polk & Co Publishers
1942	Citadel Hotel furn rms	R.L. Polk & Co Publishers
	Little J M	R.L. Polk & Co Publishers
	Bal I A Z tailor	R.L. Polk & Co Publishers
1937	Namen M M	R.L. Polk & Co Publishers
	furn rms	R.L. Polk & Co Publishers
	Salvation Army Citadel	R.L. Polk & Co Publishers
	Ball A Z tailor	R.L. Polk & Co Publishers
1932	Citadel Hotel	R.L. Polk & Co Publishers
	Chick Philip	R.L. Polk & Co Publishers
	Ball A Z tailor	R.L. Polk & Co Publishers
1927	Wood Fred	R.L. Polk & Co Publishers
	Avedisian Bagdassar	R.L. Polk & Co Publishers
	tailor	R.L. Polk & Co Publishers
	V/2 Citadel Hotel	R.L. Polk & Co Publishers
	Salvation Army	R.L. Polk & Co Publishers

828 VAN NESS AVE

<u>Year</u>	<u>Uses</u>	<u>Source</u>
1990	Cumming David	R.L. Polk & Co Publishers

<u>Source</u>

R.L. Polk & Co Publishers

3603526-6

829 VAN NESS AVE

<u>Year</u>	<u>Uses</u>	<u>Source</u>	
1990	Barry E J	R.L. Polk & Co Publishers	
830 VAN	NESS AVE		
<u>Year</u>	<u>Uses</u>	<u>Source</u>	
2002	Not Verified 2 Apts	R.L. Polk & Co Publishers	
1996	MEXICAN	R.L. Polk & Co Publishers	
	REPRESENTATION IMSS	R.L. Polk & Co Publishers	
1990	5 D C Southwest Development Co sch	R.L. Polk & Co Publishers	
	Martinez Lionil A	R.L. Polk & Co Publishers	
1986	Vacant	R.L. Polk & Co Publishers	
1980	Ofc Building	R.L. Polk & Co Publishers	
	A Vacant	R.L. Polk & Co Publishers	
	D Vacant	R.L. Polk & Co Publishers	
1975	Ofc Building	R.L. Polk & Co Publishers	
	Tehran Temple orgn benefit & fraternal	R.L. Polk & Co Publishers	
1970	A Central Calif Securities Div Of B J Lerner Inc inv	R.L. Polk & Co Publisher	
	B Vacant	R.L. Polk & Co Publisher	
	C Vacant	R.L. Polk & Co Publisher	
	VAN NESS AV Contd	R.L. Polk & Co Publisher	
	D Vacant	R.L. Polk & Co Publisher	
	E Vacant	R.L. Polk & Co Publisher	
	F Vacant	R.L. Polk & Co Publisher	
	G Vacant	R.L. Polk & Co Publisher	
	H Vacant	R.L. Polk & Co Publisher	
	Ofc Building	R.L. Polk & Co Publisher	
1965	OFC BUILDING	R.L. Polk & Co Publisher	
	A CENTRAL CALIFORNIA	R.L. Polk & Co Publisher	
	SECURITIES INC INV	R.L. Polk & Co Publisher	
	B VACANT	R.L. Polk & Co Publisher	
	C VACANT	R.L. Polk & Co Publisher	
	CENTRAL CALIFORNIA SERVICE INC TRAVEL AGCY	R.L. Polk & Co Publisher	
	E FREDERICK RALPH E JR	R.L. Polk & Co Publisher	
	FINANCIAL CONSULTANT	R.L. Polk & Co Publisher	
	KARP FLOYD FINANCIAL CONSULTANT	R.L. Polk & Co Publisher	
	LABOSSIER ARMAND ACCT	R.L. Polk & Co Publisher	
	F VACANT	R.L. Polk & Co Publisher	

<u>Year</u>	<u>Uses</u>	<u>Source</u>
1965	G VACANT	R.L. Polk & Co F
	H KLEIN ROBT C ASSOCS REAL EST COML LOANS	R.L. Polk & Co F
1962	Building California Investors	Pacific Telephor
	A Vacant	Pacific Telephor
	B Vacant	Pacific Telephor
	C Vacant	Pacific Telephor
	D Vacant	Pacific Telephor
	E Frederick Ralph E acct AM	Pacific Telephor
	Karp Floyd acct AM	Pacific Telephor
	F Vacant	Pacific Telephor
	G Vacant	Pacific Telephor
	H Vacant	Pacific Telephor
1958	Little Denmark restr	R.L. Polk & Co F
1952	Forest & Thomsen restr	R.L. Polk & Co F
1947	Forest & Thomsen restr	R.L. Polk & Co F
1942	Jessen & Forest restr	R.L. Polk & Co F
1937	Jessen & Forest restr	R.L. Polk & Co F
1932	Christensen Carl cigars	R.L. Polk & Co F
1927	Sorensen H C cigars	R.L. Polk & Co F

831 VAN NESS AVE

<u>Year</u>	<u>Uses</u>	<u>Source</u>
2012	JOES STEAK HOUSE & GRILLE	Cole Information Se
2007	JOES STEAKHOUSE & GRILL	Cole Information Se
2002	TAQUERIA GARIBALDI restaurants	R.L. Polk & Co Pub
1996	MAXIM RESTAURANT	R.L. Polk & Co Pub
1990	Mayims Restaurant	R.L. Polk & Co Pub
	Biggs Robert	R.L. Polk & Co Pub
1986	Panda Inn	R.L. Polk & Co Pub
1980	Sambos restr	R.L. Polk & Co Pub
1975	Sambos	R.L. Polk & Co Pub
1970	Sambos restr	R.L. Polk & Co Pub

834 VAN NESS AVE

<u>Year</u>	<u>Uses</u>	<u>Source</u>
1958	Vacant	R.L. Polk & Co Publishers
1952	Shoe Warehouse	R.L. Polk & Co Publishers
1947	Koharian Haig liquors	R.L. Polk & Co Publishers

Publisher Publisher

one Publishers Publishers Publishers Publishers Publishers Publishers Publishers

Cole Information Services			
Cole Information Services			
R.L. Polk & Co Publishers			
R.L. Polk & Co Publishers			
R.L. Polk & Co Publishers			
R.L. Polk & Co Publishers			
R.L. Polk & Co Publishers			
R.L. Polk & Co Publishers			
R.L. Polk & Co Publishers			
R.L. Polk & Co Publisher			

ses

1942	Koharian Haig liquors	
1932	Koharian Haig whol	
	tobacco	
1927	Vacant	

835 VAN NESS AVE

<u>Year</u>	<u>Uses</u>	<u>Source</u>
1958	Hertz Rent A Car Truck Sta	R.L. Polk & Co Publishers
	Hertz Corp The Rent A Car Div am	R.L. Polk & Co Publishers
	Hotel Californian Garage AAM	R.L. Polk & Co Publishers
1952	Hotel Californian Garage	R.L. Polk & Co Publishers
1947	Beard R E garage	R.L. Polk & Co Publishers
1942	Wesley L C garage	R.L. Polk & Co Publishers
1937	Wesley L C garage	R.L. Polk & Co Publishers
	Hoeffler C H auto repr	R.L. Polk & Co Publishers
	Koharian Haig liquors	R.L. Polk & Co Publishers
1932	Bramhall G A garage	R.L. Polk & Co Publishers
1927	Rosenberg Leon	R.L. Polk & Co Publishers
	speedometers	R.L. Polk & Co Publishers
	Rose & Mc Curry	R.L. Polk & Co Publishers
	Bramhall G A garage	R.L. Polk & Co Publishers

836 VAN NESS AVE

<u>Year</u>	<u>Uses</u>
1962	Broadway Barber Shop
1958	Wells Robt E & Co cotton brokers
1952	Azarian Mark barber
1947	Azarian Mark barber
1942	Azarian Mark barber
1937	Azarian N G barber

838 VAN NESS AVE

<u>Year</u>	<u>Uses</u>
1952	Fry Clayton garage
1947	Golden West Garage
1942	Golden West Garage
1937	Bramhall G A garage
1932	autos
	Rodman & Roth Inc

<u>Source</u>

R.L. Polk & Co Publishers
R.L. Polk & Co Publishers
R.L. Polk & Co Publishers
R.L. Polk & Co Publishers

R.L. Polk & Co Publishers
R.L. Polk & Co Publishers
R I Polk & Co Publishers

<u>Source</u>

Pacific Telephone		
R.L. Polk & Co Publishers		
R.L. Polk & Co Publishers		
R.L. Polk & Co Publishers		
R.L. Polk & Co Publishers		
R.L. Polk & Co Publishers		

<u>Source</u>

R.L. Polk & Co Publishers
R.L. Polk & Co Publishers

<u>Year</u> <u>Uses</u>

1927 Hoeffler C M autos

840 VAN NESS AVE

<u>Year</u> <u>Uses</u>

1962 Erase Signs

841 VAN NESS AVE

<u>Year</u>	<u>Uses</u>	<u>Sour</u>
1996	FANNS LANDSCAPING	R.L. F
1990	Californian Hotel Activity Rm Annex	R.L. F
1986	California Activity Room The	R.L. F
	Annex	R.L. F
1980	Vacant	R.L. F
1975	Vacant	R.L. F
1970	Hotel Californian Beauty Salon	R.L. F
1965	HOTEL CALIFORNIAN BEAUTY SALON	R.L. F
1962	Hotel Californian Beauty Salon	Pacifi
1958	Hotel Californian Beauty Salon	R.L. F
1952	Montgomery B S beauty shop	R.L. F
1947	Montgomery B S beauty shop	R.L. F
1942	Vacant	R.L. F
1937	State Board of Equaliza	R.L. F
1932	Vacant	R.L. F
1927	Fresno Investment	R.L. F
	Guaranty Bldg	R.L. F
	Loan Assn	R.L. F
	Hughson Swett	R.L. F
	Reiss real est	R.L. F

842 VAN NESS AVE

<u>Year</u>	<u>Uses</u>	<u>Source</u>
1962	Cecils Fountain Lunch	Pacific Telephone
1958	Cecils Fountain Lunch	R.L. Polk & Co Publi
1952	Eagle Restr	R.L. Polk & Co Publi
1947	Eagle Restr	R.L. Polk & Co Publi
1942	Klamian Richd restr	R.L. Polk & Co Publi
1937	Klamian Richd restr	R.L. Polk & Co Publi

Source

R.L. Polk & Co Publishers

Source

Pacific Telephone

<u>rce</u>

Polk & Co Publishers Polk & Co Publisher Polk & Co Publisher fic Telephone Polk & Co Publishers Polk & Co Publishers

lishers lishers lishers lishers lishers

843 VAN NESS AVE

<u>Year</u>	<u>Uses</u>
1990	Annex
	Californian Hotel Activity Rm
1986	Vacant
1980	Vacant
1975	Vacant
1965	CALIFORNIAN VALET SERVICE CLO CLNS
	VAN NESS AV
1962	Californian Valet Serv do c Ins
1958	Californian Valet Serv do clns
1952	Ungaro Leo tailor
	Simon O V Mrs clo clnr
1947	Simon O V Mrs clo clnr
1942	Rehn H C do clnr
1932	Reiss J A real est

844 VAN NESS AVE

<u>Year</u>	<u>Uses</u>
1990	Marias Furniture
1986	Marias Furniture
1980	Daniels Columbia Furniture Co
1975	Daniels Columbia Furniture Co
1970	Daniels Columbia Furniture Co
1965	DANIELS COLUMBIA FURNITURE CO
1962	Fresno County Democratic
	Central Committee AM
1958	Democratic State Central Com mittee
1952	Ouzoonian V M photog sups
1947	Hoonanian Carney clo clnr
1942	Hooaniap Carney do cInr
1937	Reiss Joe real est
1927	Fathy Geo

845 VAN NESS AVE

<u>Year</u>	<u>Uses</u>

2012	CALIFORNIAN HOTEL BARBER SHOP
2007	CALIFORNIAN HOTEL BARBER SHOP
2002	CALIFORNIAN HOTEL BARBER barbers
1996	CALIFORNIAN HOTEL BARBER

Source

R.L. Polk & Co Publishers
R.L. Polk & Co Publishers
R.L. Polk & Co Publisher
R.L. Polk & Co Publisher
Pacific Telephone
Pacific Telephone R.L. Polk & Co Publishers
·
R.L. Polk & Co Publishers
R.L. Polk & Co Publishers R.L. Polk & Co Publishers
R.L. Polk & Co Publishers R.L. Polk & Co Publishers R.L. Polk & Co Publishers

<u>Source</u>

R.L. Polk & Co Publishers
R.L. Polk & Co Publishers
R.L. Polk & Co Publishers
R.L. Polk & Co Publishers
R.L. Polk & Co Publisher
R.L. Polk & Co Publisher
Pacific Telephone
Pacific Telephone
R.L. Polk & Co Publishers
R.L. Polk & Co Publishers
R.L. Polk & Co Publishers
R.L. Polk & Co Publishers R.L. Polk & Co Publishers
R.L. Polk & Co Publishers

<u>Source</u>

Cole Information Services Cole Information Services R.L. Polk & Co Publishers R.L. Polk & Co Publishers

<u>Year</u>	<u>Uses</u>
1990	Californian Hotel Barber Shop
1986	Californian Hotel Barber Shop
1980	Californian Hotel Barber Shop
1975	Californian Hotel Barber Shop
1970	Californian Hotel Barber Shop
1965	CALIFORNIAN HOTEL BARBER SHOP
1962	Californian Hotel Barber Shop
1958	Californian Hotel Barber Shop
1952	Snyder R L barber
1947	Snyder R L barber
1942	Snyder R L barber
1937	Snyder R L barber
1932	Snyder R L barber
1927	Snyder R L barber
	Kasparian G M

846 VAN NESS AVE

<u>Year</u>	<u>Uses</u>	<u>Source</u>
1990	Vacant	R.L. Pol
1986	Vacant	R.L. Pol
1980	Vacant	R.L. Pol
1975	Vacant	R.L. Pol
1970	Oscar Studio photog	R.L. Pol
1965	HOLLYWOOD LIQUOR & GIFT SHOP	R.L. Pol
1962	Hollywood Liquor & Gift Shop Inc	Pacific
1958	Hollywood Liquor & Gift Store Inc	R.L. Pol
1952	Federico V J radios	R.L. Pol
1947	Noroian Geo confy	R.L. Pol
1942	Vacant	R.L. Pol
1937	Vacant	R.L. Pol

851 VAN NESS AVE

<u>Year</u>	<u>Uses</u>	<u>Source</u>
2012	CALIFORNIAN THE	Cole Information Services
2007	NPI PROPERTY MANAGEMENT CORP	Cole Information Services
	THE CALIFORNIAN	Cole Information Services
2002	CALIFORNIAN apartments	R.L. Polk & Co Publishers
	Lowe Kimberly	R.L. Polk & Co Publishers
1996	Gutierrez B M	R.L. Polk & Co Publishers

Source

R.L. Polk & Co Publishers R.L. Polk & Co Publisher R.L. Polk & Co Publisher Pacific Telephone R.L. Polk & Co Publishers R.L. Polk & Co Publishers

:e

olk & Co Publishers olk & Co Publishers olk & Co Publishers olk & Co Publishers olk & Co Publisher olk & Co Publisher Telephone olk & Co Publishers olk & Co Publishers olk & Co Publishers olk & Co Publishers olk & Co Publishers

<u>Year</u>	<u>Uses</u>	<u>Source</u>
1996	VAN NESS AVE con Yd	R.L. Polk & Co Publishers
	Hamilton John	R.L. Polk & Co Publishers
	Hodges Robert	R.L. Polk & Co Publishers
	Jacobsen Lewis	R.L. Polk & Co Publishers
	Jones R	R.L. Polk & Co Publishers
	Leonard Vema M	R.L. Polk & Co Publishers
	Upsey Jeremi M	R.L. Polk & Co Publishers
	Lofuis Freddie	R.L. Polk & Co Publishers
	Mares H	R.L. Polk & Co Publishers
	Morenzoni Larry R	R.L. Polk & Co Publishers
	Morgan Willie L	R.L. Polk & Co Publishers
	Patino Frank R	R.L. Polk & Co Publishers
	Redd D J	R.L. Polk & Co Publishers
	Reyesgonzalez Juan	R.L. Polk & Co Publishers
	Roberts Billy	R.L. Polk & Co Publishers
	Rodriguez Ricardo	R.L. Polk & Co Publishers
	Stewart Wilson	R.L. Polk & Co Publishers
	Torrez P	R.L. Polk & Co Publishers
	Walls Fred	R.L. Polk & Co Publishers
	Wittel Bernard	R.L. Polk & Co Publishers
	CALIFORNIAN	R.L. Polk & Co Publishers
	Bany E J	R.L. Polk & Co Publishers
	Bohannon Roy L	R.L. Polk & Co Publishers
	Delgado Lilly	R.L. Polk & Co Publishers
	Gaines V	R.L. Polk & Co Publishers
	Garduno Perea H	R.L. Polk & Co Publishers
	Graves L C 2 6 2637 C	R.L. Polk & Co Publishers
	Guinn Louis	R.L. Polk & Co Publishers
1990	Californian the retirement hotel apt	R.L. Polk & Co Publishers
1986	Californian The retirement hotel apt	R.L. Polk & Co Publishers
1975	Californian Hotel The retirement hotel	R.L. Polk & Co Publishers
	Marshall Joyce Mrs	R.L. Polk & Co Publishers
1970	House Of Fashion womens do	R.L. Polk & Co Publisher
1965	HOUSE OF FASHION WOMFNS CLO	R.L. Polk & Co Publisher
1962	Wine Advisory Board AD	Pacific Telephone
	Wine Institute AD	Pacific Telephone
	San Joaquin Valley Wine Growers Assn	Pacific Telephone
1958	Wine Advisory Board ad	R.L. Polk & Co Publishers

<u>Year</u> <u>Uses</u>

1958	Wine Institute ad	
	San Joaquin Valley Wine Grow ers ad	
	Kyer Fritz Wine broker	
1952	Sweet Wine Producers Assn	
	Wine Institute	

853 VAN NESS AVE

<u>Year</u>	<u>Uses</u>	<u>Source</u>
2007	SAFE HARBOR ADULT DAY HEALTH CARE IN	Cole Information
2002	SAFE HARBOR ADULT DAY HEALTH day care centers adult	R.L. Polk & Co Pu
1996	R & W MINI MART	R.L. Polk & Co Pu
1986	Vacant	R.L. Polk & Co Pu
1980	Marcus Bail Bonds	R.L. Polk & Co Pu
1975	Vacant	R.L. Polk & Co Pu
1970	Par Cal Realty	R.L. Polk & Co Pu
1965	PAR CAL R ALTY	R.L. Polk & Co Pu
1962	Par Cal Realty	Pacific Telephone
	Webster Laura F Mrs pub sten AM	Pacific Telephone
1958	Par Cal Realty Co	R.L. Polk & Co Pu
	Pilibos Bros ranches am	R.L. Polk & Co Pu
	Webster Laura F pub sten	R.L. Polk & Co Pu
	KBIF Inc broadcasting AAM	R.L. Polk & Co Pu
	Poole John Broadcasting Co ad	R.L. Polk & Co Pu
1952	Boucher I H Mrs mInr	R.L. Polk & Co Pu
1947	Coldbank Inv Co	R.L. Polk & Co Pu
	Hughson & Swett real est	R.L. Polk & Co Pu
	Wilsett Investment Co	R.L. Polk & Co Pu
1942	Hughson & Swett realtors	R.L. Polk & Co Pu
1937	Fresno Investment Co	R.L. Polk & Co Pu
	Hughson & Swett real est	R.L. Polk & Co Pu
1932	Vacant	R.L. Polk & Co Pu
1927	Fresno Guarantee	R.L. Polk & Co Pu
	Building Loan Assn	R.L. Polk & Co Pu

854 VAN NESS AVE

<u>Year</u>	<u>Uses</u>	<u>Source</u>
1932	Fresno	R.L. Polk & Co Publishers
	General Tire Co of	R.L. Polk & Co Publishers

<u>Source</u>

R.L. Polk & Co Publishers
R.L. Polk & Co Publishers

Cole Information Services
R.L. Polk & Co Publishers
R.L. Polk & Co Publisher
R.L. Polk & Co Publisher
acific Telephone
Pacific Telephone
R.L. Polk & Co Publishers

857 VAN NESS AVE

<u>Year</u>	<u>Uses</u>
1962	KBIF Radio Stam
1947	Cal State Automobile Assn
1942	Hill Delia Mrs beauty
1937	Californian Beauty Shoppe
1932	Fisher B W Mrs beauty
	Kern intersects
1927	beauty parlor
	Caughell B W Mrs

862 VAN NESS AVE

<u>Year</u>	<u>Uses</u>	<u>Source</u>
1980	Vacant	R.L. Polk & Co Publisher
	Rear Vacant	R.L. Polk & Co Publisher
1975	Arco Garage auto parking	R.L. Polk & Co Publisher
	Rear Parkers Rent A Car	R.L. Polk & Co Publisher
1970	Richfield Garage auto parking	R.L. Polk & Co Publisher
	Rear Bairds Rent A Car	R.L. Polk & Co Publisher
1965	RICHFIELD GARAGE AUTO PARKING	R.L. Polk & Co Publisher
	REAR BAIRDWS RENt T A CAR	R.L. Polk & Co Publisher
1962	Richfield Garage auto parking	Pacific Telephone
	2ar Bairds Rent A Car AM	Pacific Telephone
1958	Richfield Garage auto parking	R.L. Polk & Co Publisher
1952	Armored Transport of Fresno Inc	R.L. Polk & Co Publisher
	Hughes F A auto wash	R.L. Polk & Co Publisher
	Morris R E auto repr	R.L. Polk & Co Publisher
	Richfield Garage	R.L. Polk & Co Publisher
1947	Sneed Arth shoe shiner	R.L. Polk & Co Publisher
	Richfield Super Garage	R.L. Polk & Co Publisher
	Morris R E auto repr	R.L. Polk & Co Publisher
	Jones Ambulance Service	R.L. Polk & Co Publisher
	Waite H W tire repr	R.L. Polk & Co Publisher
1942	Kern interseots	R.L. Polk & Co Publisher
	Richfield Super Garage	R.L. Polk & Co Publisher
	Morris R E auto repr	R.L. Polk & Co Publisher
	Mc Neece G J tires	R.L. Polk & Co Publisher
	Jones Ambulance Service	R.L. Polk & Co Publisher
	Hughes A N auto Indy	R.L. Polk & Co Publisher
1937	Kern intersects	R.L. Polk & Co Publisher

<u>Source</u>

Pacific Telephone R.L. Polk & Co Publishers R.L. Polk & Co Publishers

ers ers ers ers r er er er ers ers

<u>Year</u> <u>Uses</u>

1937	Richfield Super Garage
	Hills & Hughes auto Indy
1927	Cook C C gas sta

863 VAN NESS AVE

<u>Year</u>	<u>Uses</u>
1990	Vacant

900 VAN NESS AVE

<u>Year</u>	<u>Uses</u>
1947	Slater Furn Co
1942	Slater Furn Co
1937	Slater L N furn
1932	Chicago Furniture
1927	Chicago Furniture Co

901 VAN NESS AVE

<u>Year</u>	<u>Uses</u>	<u>Source</u>
2012	NIKKOS SALON	Cole Information Services
2007	KRISTALIN IONICS	Cole Information Services
	FRANKLIN LIFE INSURANCE	Cole Information Services
	TOMASSIAN PIMENTEL & SHAPAZIAN	Cole Information Services
2002	LANGUAGE ENTERPRISES translators & interpreters	R.L. Polk & Co Publishers
	FRANKLIN LIFE INSURANCE CO pension & profit sharing plans	R.L. Polk & Co Publishers
1996	ENTERPRISES	R.L. Polk & Co Publishers
	LANGUAGE	R.L. Polk & Co Publishers
	FRANKLIN LIFE INSURANCE	R.L. Polk & Co Publishers
1990	Franklin Life Insurance the	R.L. Polk & Co Publishers
1986	Vacant	R.L. Polk & Co Publishers
1980	Tinas Wigs ret	R.L. Polk & Co Publishers
1975	Tinas Wig Shop wigs ret	R.L. Polk & Co Publishers
1970	Vacant	R.L. Polk & Co Publisher
1965	VACANT	R.L. Polk & Co Publisher
1962	Patigian Frank M card room	Pacific Telephone
1958	Hadley F E & Sons dried fruits	R.L. Polk & Co Publishers
1952	Liberty Pharmacy	R.L. Polk & Co Publishers
	Workman Faye Mrs restr	R.L. Polk & Co Publishers
1947	Liberty Pharmacy	R.L. Polk & Co Publishers

<u>Source</u>

R.L. Polk & Co Publishers
R.L. Polk & Co Publishers
R.L. Polk & Co Publishers

<u>Source</u>

R.L. Polk & Co Publishers

<u>Source</u>

R.L. Polk & Co Publishers
R.L. Polk & Co Publishers

Cole Information Services
Cole Information Services
Cole Information Services
Cole Information Services
R.L. Polk & Co Publishers
R.L. Polk & Co Publisher
R.L. Polk & Co Publisher
Pacific Telephone
R.L. Polk & Co Publishers

<u>Year</u> <u>Uses</u>

1942	Liberty Pharmacy
1937	Liberty Pharmacy
1932	Liberty Pharmacy
1927	Liberty Pharmacy

904 VAN NESS AVE

<u>Year</u>	<u>Uses</u>	<u>Source</u>
1970	Administrative Ofcs Of The Courts Criminal Div	R.L. Polk & Co Publisher
	Municipal Court	R.L. Polk & Co Publisher
	Court Interperter	R.L. Polk & Co Publisher
	Traffic Dept	R.L. Polk & Co Publisher
	Municipal Court	R.L. Polk & Co Publisher
	Court House Cafeteria restr	R.L. Polk & Co Publisher
	Bldgs & Grounds Mtce	R.L. Polk & Co Publisher
	County Public Administrators Office	R.L. Polk & Co Publisher
	Jury Comn	R.L. Polk & Co Publisher
	Civil Service Comn	R.L. Polk & Co Publisher
	Vacant Rms 105 Thru	R.L. Polk & Co Publisher
	Municipal Court Clerk	R.L. Polk & Co Publisher
	Municipal Court	R.L. Polk & Co Publisher
	Municipal Court	R.L. Polk & Co Publisher
	Municipal Court	R.L. Polk & Co Publisher
	Municipal Court	R.L. Polk & Co Publisher
	Vacant Rms 302 Thru	R.L. Polk & Co Publisher
	Civil Defense	R.L. Polk & Co Publisher
	Veterans Service Ofc	R.L. Polk & Co Publisher
	County Clerk	R.L. Polk & Co Publisher
	Vacant	R.L. Polk & Co Publisher
	Superior Court Dept No	R.L. Polk & Co Publisher
	Superior Court Reporter Dept No	R.L. Polk & Co Publisher
	Superior Court Reporter Dept No	R.L. Polk & Co Publisher
	Superior Court Reporter Dept No	R.L. Polk & Co Publisher
	Superior Court Reporter Dept No	R.L. Polk & Co Publisher
	Superior Court Reporter Dept No	R.L. Polk & Co Publisher
	Superior Court Reporter Dept No	R.L. Polk & Co Publisher
	Superior Court Reporter Dept No	R.L. Polk & Co Publisher
	Superior Court Dept No	R.L. Polk & Co Publisher
	Superior Court Dept No	R.L. Polk & Co Publisher

Source

R.L. Polk & Co Publishers
R.L. Polk & Co Publishers
R.L. Polk & Co Publishers
R.L. Polk & Co Publishers

Source

1970 Superior Court Dept No R.L. Polk & Co Publisher Law Library R.L. Polk & Co Publisher Superior Court Dept No R.L. Polk & Co Publisher Superior Court Dept No R.L. Polk & Co Publisher Superior Court Dept No R.L. Polk & Co Publisher Superior Court Dept No R.L. Polk & Co Publisher Probation Dept R.L. Polk & Co Publisher District Attorney R.L. Polk & Co Publisher STREET CONTINUED R.L. Polk & Co Publisher 1965 MUNICIPAL COURT DEPT NO R.L. Polk & Co Publisher	<u>ar</u>	<u>Year</u>	<u>Uses</u>	<u>Source</u>
Superior Court Dept NoR.L. Polk & Co PublisherSuperior Court Dept NoR.L. Polk & Co PublisherSuperior Court DeptR.L. Polk & Co PublisherProbation DeptR.L. Polk & Co PublisherDistrict AttorneyR.L. Polk & Co PublisherSTREET CONTINUEDR.L. Polk & Co Publisher	0	1970	Superior Court Dept No	R.L. Polk & Co Publisher
Superior Court Dept NoR.L. Polk & Co PublisherSuperior Court DeptR.L. Polk & Co PublisherProbation DeptR.L. Polk & Co PublisherDistrict AttorneyR.L. Polk & Co PublisherSTREET CONTINUEDR.L. Polk & Co Publisher			Law Library	R.L. Polk & Co Publisher
Superior Court DeptR.L. Polk & Co PublisherProbation DeptR.L. Polk & Co PublisherDistrict AttorneyR.L. Polk & Co PublisherSTREET CONTINUEDR.L. Polk & Co Publisher			Superior Court Dept No	R.L. Polk & Co Publisher
Probation DeptR.L. Polk & Co PublisherDistrict AttorneyR.L. Polk & Co PublisherSTREET CONTINUEDR.L. Polk & Co Publisher			Superior Court Dept No	R.L. Polk & Co Publisher
District Attorney R.L. Polk & Co Publisher STREET CONTINUED R.L. Polk & Co Publisher			Superior Court Dept	R.L. Polk & Co Publisher
STREET CONTINUED R.L. Polk & Co Publisher			Probation Dept	R.L. Polk & Co Publisher
			District Attorney	R.L. Polk & Co Publisher
1965 MUNICIPAL COURT DEPT NO R L Polk & Co Publisher			STREET CONTINUED	R.L. Polk & Co Publisher
	5	1965	MUNICIPAL COURT DEPT NO	R.L. Polk & Co Publisher
MUNICIPAL COURT DEPT NO R.L. Polk & Co Publisher			MUNICIPAL COURT DEPT NO	R.L. Polk & Co Publisher
OSTENDORF HOPE C MRS INTERPRETER R.L. Polk & Co Publisher			OSTENDORF HOPE C MRS INTERPRETER	R.L. Polk & Co Publisher
FRESNO BEE PRESS ROOM R.L. Polk & Co Publisher			FRESNO BEE PRESS ROOM	R.L. Polk & Co Publisher
SUPERIOR COURT DEPT NO R.L. Polk & Co Publisher			SUPERIOR COURT DEPT NO	R.L. Polk & Co Publisher
MUNICIPAL COURT CLERK R.L. Polk & Co Publisher			MUNICIPAL COURT CLERK	R.L. Polk & Co Publisher
SUPERIOR COURT DEPT NO R.L. Polk & Co Publisher			SUPERIOR COURT DEPT NO	R.L. Polk & Co Publisher
MUNICIPAL COURT DEPT NO R.L. Polk & Co Publisher			MUNICIPAL COURT DEPT NO	R.L. Polk & Co Publisher
SUPERIOR COURT REPORTER R.L. Polk & Co Publisher			SUPERIOR COURT REPORTER	R.L. Polk & Co Publisher
CIVIL DEFENSE R.L. Polk & Co Publisher			CIVIL DEFENSE	R.L. Polk & Co Publisher
VETERANS SERVICE DEPT R.L. Polk & Co Publisher			VETERANS SERVICE DEPT	R.L. Polk & Co Publisher
SUPERIOR COURT DEPT NO R.L. Polk & Co Publisher			SUPERIOR COURT DEPT NO	R.L. Polk & Co Publisher
SUPERIOR COURT DEPT NO R.L. Polk & Co Publisher			SUPERIOR COURT DEPT NO	R.L. Polk & Co Publisher
SUPERIOR COURT SECRETARY R.L. Polk & Co Publisher			SUPERIOR COURT SECRETARY	R.L. Polk & Co Publisher
JURY COMMISSIONER R.L. Polk & Co Publisher			JURY COMMISSIONER	R.L. Polk & Co Publisher
SUPERIOR COURT DEPT NO R.L. Polk & Co Publisher			SUPERIOR COURT DEPT NO	R.L. Polk & Co Publisher
SUPERIOR COURT DEPT NO R.L. Polk & Co Publisher			SUPERIOR COURT DEPT NO	R.L. Polk & Co Publisher
SUPERIOR COURT DEPT NO R.L. Polk & Co Publisher			SUPERIOR COURT DEPT NO	R.L. Polk & Co Publisher
MUNICIPAL COURT DEPT NO R.L. Polk & Co Publisher			MUNICIPAL COURT DEPT NO	R.L. Polk & Co Publisher
MUNICIPAL COURT DEPT NO R.L. Polk & Co Publisher			MUNICIPAL COURT DEPT NO	R.L. Polk & Co Publisher
STREET CONTINUED R.L. Polk & Co Publisher			STREET CONTINUED	R.L. Polk & Co Publisher

905 VAN NESS AVE

<u>Year</u>	<u>Uses</u>	<u>Source</u>
1937	Vacant	R.L. Polk & Co Publishers
1927	Newell Gergia M	R.L. Polk & Co Publishers

906 VAN NESS AVE

<u>Year</u>	<u>Uses</u>	<u>Source</u>
1990	Vacant	R.L. Polk & Co Publishers

<u>Year</u>	<u>Uses</u>
1986	Merrill Lynch Pierce Fenner & Smith Inc stocks & bonds brokers
1980	Vacant
1975	Slater Furniture Co
1970	Slater Furniture Co
1965	SLATER FURNITURF CO
1962	Slater Furn Co
1958	Slater Furn
1952	Slater Furniture Co

907 VAN NESS AVE

<u>Year</u>	<u>Uses</u>
1996	SIMON & SON CLEANERS
1990	Simon & Son Cleaners
1986	Simon & Son Cleaners
1980	Simon & Son Cleaners
1975	Simon & Son Cleaners
1970	Simon & Son Cleaners
1965	TOWNSMENS BARBER SHOP
1962	Townsmens Barber Shop
1958	Vukovich John tailor
1952	Vukovich John tailor
1947	George Shadrack tlr
1942	Sneed Arth shoe shiner
	Liberty Barber Shop
1937	Liberty Barber Shop
	Johnson Jas shoe shiner
1932	Sneed Arth shoe shiner
	Rush & Neunzig barbers
1927	Glynn J R Mrs
	Loftin J A barber

909 VAN NESS AVE

<u>Year</u>	<u>Uses</u>
2012	PARADISE CAFE
2007	PARADISE CAFE
2002	PARADISE CAFE INC restaurants
1996	PARADISE CAFE INC
1990	Paradise Cafe restr

Source

R.L. Polk & Co Publishers R.L. Polk & Co Publishers R.L. Polk & Co Publisher R.L. Polk & Co Publisher Pacific Telephone R.L. Polk & Co Publishers R.L. Polk & Co Publishers

Source

R.L. Polk & Co Publishers R.L. Polk & Co Publisher R.L. Polk & Co Publisher Pacific Telephone R.L. Polk & Co Publishers R.L. Polk & Co Publishers

Source

Cole Information Services **Cole Information Services** R.L. Polk & Co Publishers R.L. Polk & Co Publishers R.L. Polk & Co Publishers

<u>Year</u>	<u>Uses</u>
1986	Paradise Cafe restr
1980	Kassos restr
1975	Daylight Grill restr
1970	Daylight Grill
1965	DAYLIGHT GQIILL OFSTR
1962	Daylight Grill restr
1958	Daylight Grill restr
1952	Andersen Carlo restr
1947	Andersen Carlo restr
1942	Andersen Carlo restr
1937	Andersen Carlo restr
1932	Andersen Carlo restr
1927	Lauridsen & Ander
	son restr

911 VAN NESS AVE

<u>Year</u>	<u>Uses</u>
1990	Carmines Books & Video
1986	Carmen Bookstore
1980	Swingers Enterprises bookstore
1975	Swingers Enterprises bookstore
1970	Vacant
1965	VUKOVICH JOHN V TAILOR
1962	Uukovich John V tailor
1952	Olympic Paint Co
1947	Haneys Jewelers
1942	Colwin A L jwlr
1937	Hoonanian C C do clnr
1932	Vacant
1927	Vacant

912 VAN NESS AVE

YearUses1980Hotel Kern Kay1975Hotel Kern Kay1970Hotel Kern Kay1965ANDERSON L GGATHRIGHT JACKHOTEL KERN KAY

<u>Source</u>

R.L. Polk & Co Publishers
R.L. Polk & Co Publishers
R.L. Polk & Co Publisher
R.L. Polk & Co Publisher
Pacific Telephone
R.L. Polk & Co Publishers

<u>Source</u>

R.L. Polk & Co Publishers
R.L. Polk & Co Publishers
R.L. Polk & Co Publishers
R.L. Polk & Co Publisher
R.L. Polk & Co Publisher
Pacific Telephone
R.L. Polk & Co Publishers

Source

R.L. Polk & Co Publishers
R.L. Polk & Co Publishers
R.L. Polk & Co Publisher

<u>Uses</u>
Hotel Kern Kay
Rohrsheib Allie
Hotel Kern Kay
Wilson Violet Mrs
Hotel Kern Kay
Glos Emil
Adkinson W J
Hotel Kern Kay
Adkinson W J
Hotel Kern Kay
May D A
Hotel Kern Kay
May D A
Hotel Kern Kay
Kern Kay Hotel
Long A M Mrs

915 VAN NESS AVE

<u>Year</u>	<u>Uses</u>
2012	EL PASO RESTAURANT
2007	VALLARTA MEXICAN RESTAURANT
2002	MAMA TINAS restaurants
1996	GUADALAJARA RESTAURANT
1986	Vacant
1980	Apple Eddies restr
1975	Happy Herbs Broiler
1970	Kagys Broiler restr
1965	MANHATTAN CO INVESTMENT SECURITIES
1962	Manhattan Co nv
1958	Fresno Guarantee Sav & Loan Assn AAJ
1952	Fresno Guarantee Bldg Loan Assn
1947	Fresno Guarantee Bldg Loan Assn
1942	Fresno Guarantee Bldg
	Loan Assn
1937	Fresno Guarantee Building
	Loan Assn
1932	Mona Lisa Shoppe
	womens do

<u>Source</u>

Pacific Telephone Pacific Telephone R.L. Polk & Co Publishers R.L. Polk & Co Publishers

Source

Cole Information Services Cole Information Services R.L. Polk & Co Publishers R.L. Polk & Co Publisher R.L. Polk & Co Publisher

Pacific Telephone

R.L. Polk & Co Publishers

<u>Year</u> <u>Uses</u>

1927 Hobbs Parson Co seeds

916 VAN NESS AVE

<u>Year</u>	<u>Uses</u>
1990	El Paso Mexican Restaurant

917 VAN NESS AVE

<u>Year</u>	<u>Uses</u>
1927	Economic Food Co

919 VAN NESS AVE

<u>Year</u>	<u>Uses</u>
1970	Bergesons Surgical surgical appliances
1965	HITTENBERGER CO ORTHOPEDIC APPLIANCES
1962	Hittenbergers orthopedic appis
1958	Hittenberger Co orthopedic appls
	Zenith Hearing Aids lam
1952	Munger Hanson seeds
1947	Munger & Hanson seeds
1942	Hobbs Parsons Co seed and
	pet shop
1937	Hobbs Parsons Co seed and
	pet supp
1932	Hobbs Parsons Co seed

920 VAN NESS AVE

<u>Year</u>	<u>Uses</u>	<u>Source</u>
1942	Sequoia Garage	R.L. Polk & Co Publis
1937	Sequoia Garage	R.L. Polk & Co Publis
1932	Whitley A W jwlr	R.L. Polk & Co Publis
	Mac Marr Stores Ltd gro	R.L. Polk & Co Publis

921 VAN NESS AVE

<u>Year</u>	<u>Uses</u>
1970	Dukes cocktail lounge
1965	VACANT
1962	Olie & Sinittys tavern
1958	Bachelors Grill tavern

Source

R.L. Polk & Co Publishers R.L. Polk & Co Publishers

<u>Source</u>

R.L. Polk & Co Publishers

<u>Source</u>

R.L. Polk & Co Publishers

<u>Source</u>

R.L. Polk & Co Publisher
R.L. Polk & Co Publisher
Pacific Telephone
R.L. Polk & Co Publishers

R.L.	Polk	&	Со	Publishers
R.L.	Polk	&	Со	Publishers
R.L.	Polk	&	Co	Publishers
R.L.	Polk	&	Со	Publishers

<u>Source</u>

R.L. Polk & Co Publisher R.L. Polk & Co Publisher Pacific Telephone R.L. Polk & Co Publishers

Source

<u>Year</u><u>Uses</u>

1952	Bachelors Grill	R.L. Polk & Co Publishers
1947	Davis R M Mrs liquors	R.L. Polk & Co Publishers
1942	Davis H G restr	R.L. Polk & Co Publishers
1937	Costa J A restr	R.L. Polk & Co Publishers
1932	Costa J J restr	R.L. Polk & Co Publishers
1927	Costa Bros restr	R.L. Polk & Co Publishers

922 VAN NESS AVE

<u>Year</u>	<u>Uses</u>	<u>Source</u>
2012	ALANON ALATEEN	Cole Information Services
	COLLATERAL LENDERS OF FRESNO	Cole Information Services
2007	COLLATERAL LENDERS OF FRESNO	Cole Information Services
	AUTO PAWN OF FRESNO	Cole Information Services
	SHOW & SELL HOME STAGING & CONSULT	Cole Information Services
2002	COLLATERAL LENDERS OF FRESNO jewelers retail	R.L. Polk & Co Publishers
	AUTO PAWN OF FRESNO auto dirs used cars	R.L. Polk & Co Publishers
1996	COPENHAGEN FURNITURE	R.L. Polk & Co Publishers
1990	Copenhagen Furniture	R.L. Polk & Co Publishers
1986	Copenhagen Fresno Inc furn	R.L. Polk & Co Publishers
1980	Copenhagen Fresno Inc furn	R.L. Polk & Co Publishers
1975	Josephines Furniture Co furn ret	R.L. Polk & Co Publishers
1970	Josephine Furniture Co furn ret	R.L. Polk & Co Publisher
1965	JOSEPHINE FURNITURE CO FURN RET	R.L. Polk & Co Publisher
1962	Josephine Furn Co	Pacific Telephone
1958	Josephine Furn Co	R.L. Polk & Co Publishers
1952	Josephine Furn Co	R.L. Polk & Co Publishers
1947	Josephine Furn Co	R.L. Polk & Co Publishers

923 VAN NESS AVE

<u>Year</u>	<u>Uses</u>	<u>Source</u>
2012	ESCAMILLA ERIC P LAW OFFICE OF	Cole Information Services
	POESCHEL DIRK LAND DEVELOPMENT SERVI	Cole Information Services
2007	SMURR JOHN B	Cole Information Services
	TIMOTHY R GELEGAN A PROF CO	Cole Information Services
	SMURR & GELEGAN LAW OFFICES OF	Cole Information Services
	LAND DEVELOPMENT SERVICES	Cole Information Services
	POESCHEL DIRK LAND DEV SERVICE	Cole Information Services

925 VAN NESS AVE

<u>Year</u>	<u>Uses</u>
1975	Vacant
1970	Walston & Co Inc investments
1965	WALSTON & CO INC INVESTMENTS
1932	Reliable Shoe Store
1927	Reliable Shoe Co

926 VAN NESS AVE

<u>Year</u>	<u>Uses</u>	<u>Source</u>
1965	JOSEPHINES BUDGET SHOP FURN	R.L. Polk & Co Publisher
1932	Liberty Market	R.L. Polk & Co Publishers
	Burt M E Mrs baker	R.L. Polk & Co Publishers
	Coletta Antonio fruit	R.L. Polk & Co Publishers
	Harpain Rudolph meats	R.L. Polk & Co Publishers
	Jorgensen N P delica	R.L. Polk & Co Publishers
	tessen	R.L. Polk & Co Publishers
	Liberty Fish Market	R.L. Polk & Co Publishers
	Shipman Maude Mrs	R.L. Polk & Co Publishers
	coffee	R.L. Polk & Co Publishers
	Wagner Lillie Mrs restr	R.L. Polk & Co Publishers
1927	meats	R.L. Polk & Co Publishers
	Harpain Rudolph	R.L. Polk & Co Publishers
	fruits	R.L. Polk & Co Publishers
	Di Muccio Michl	R.L. Polk & Co Publishers
	coffees	R.L. Polk & Co Publishers
	De Roos F L teas and	R.L. Polk & Co Publishers
	Bopp J C bakery	R.L. Polk & Co Publishers
	Liberty Market	R.L. Polk & Co Publishers
	Kikkert Nich restr	R.L. Polk & Co Publishers
	Liberty Fish Market	R.L. Polk & Co Publishers
	Marderosian M D	R.L. Polk & Co Publishers
	meats	R.L. Polk & Co Publishers
	National Pressure	R.L. Polk & Co Publishers
	Cooker Co	R.L. Polk & Co Publishers
	Williams W D butter	R.L. Polk & Co Publishers
	and eggs	R.L. Polk & Co Publishers
	Xedes & Swartz	R.L. Polk & Co Publishers
	confy	R.L. Polk & Co Publishers
	Henmi S fruits	R.L. Polk & Co Publishers

<u>Source</u>

R.L. Polk & Co Publishers
R.L. Polk & Co Publisher
R.L. Polk & Co Publisher
R.L. Polk & Co Publishers
R.L. Polk & Co Publishers

927 VAN NESS AVE

<u>Year</u>	<u>Uses</u>	<u>Sourc</u>
1962	Vacant	Pacific
1958	Vacant	R.L. P
1952	Sequoia Restr	R.L. P
1947	Sequoia Restr	R.L. P
1942	Mardikian G M restr	R.L. P
1937	Mardikian G M restr	R.L. P

929 VAN NESS AVE

<u>Year</u>	<u>Uses</u>	<u>Source</u>
2012	A PLUS DISH NETWORK RETAILER	Cole Information Service

930 VAN NESS AVE

<u>Year</u>	<u>Uses</u>	<u>Source</u>
1962	Josephines Maple Shop furn	Pacific Telephone
1958	Josephines Maple Shop Turn	R.L. Polk & Co Publishe
1952	Swifts Cafeteria	R.L. Polk & Co Publishe
1947	Vianello R D restr	R.L. Polk & Co Publishe
1942	Porter G W restr	R.L. Polk & Co Publishe
1937	Swift J M cafeteria	R.L. Polk & Co Publishe
1932	Swift J M restr	R.L. Polk & Co Publishe
1927	Swift J M cafeteria	R.L. Polk & Co Publishe

931 VAN NESS AVE

<u>Year</u>	<u>Uses</u>	<u>Source</u>
1990	Vacant	R.L. Polk & Co Publishers
1962	Vacant	Pacific Telephone
1958	Hotel Sequoia AAD	R.L. Polk & Co Publishers
	Zapp Julian	R.L. Polk & Co Publishers
	Sequoia Hotel Beauty Salon	R.L. Polk & Co Publishers
1952	Otis Elevator Co	R.L. Polk & Co Publishers
	Zlokovich Stewart cigars	R.L. Polk & Co Publishers
	Hotel Sequoia	R.L. Polk & Co Publishers
	Dormand W L	R.L. Polk & Co Publishers
	Higbee J W beauty shop	R.L. Polk & Co Publishers
	OBryant J C barber	R.L. Polk & Co Publishers
1947	Hotel Sequoia	R.L. Polk & Co Publishers
	Montgomery B S beauty shop	R.L. Polk & Co Publishers
	Otis Elevator Co	R.L. Polk & Co Publishers

<u>се</u>

c Telephone Polk & Co Publishers Polk & Co Publishers Polk & Co Publishers Polk & Co Publishers Polk & Co Publishers

es

ers ners ers ers ners ners ers

cific Telephone			
Polk & Co Publishers			
Polk & Co Publishers			
Polk & Co Publishers			
Polk & Co Publishers			
Polk & Co Publishers			
Polk & Co Publishers			
Polk & Co Publishers			
Polk & Co Publishers			
Polk & Co Publishers			
Polk & Co Publishers			
Polk & Co Publishers			
Polk & Co Publishers			

<u>Year</u>	<u>Uses</u>	<u>Source</u>
1942	Hotel Sequoia	R.L. Polk & Co Publishers
	Congdon J A Mrs cigars	R.L. Polk & Co Publishers
	Otis Elevator Co	R.L. Polk & Co Publishers
	Williams J R mfrs agt	R.L. Polk & Co Publishers
1937	Hotel Sequoia	R.L. Polk & Co Publishers
	Aydelotte Grace Mrs pub	R.L. Polk & Co Publishers
	Otis Elevator Co	R.L. Polk & Co Publishers
	Torre Antonio cigars	R.L. Polk & Co Publishers
	Utility Pre Cooling Service	R.L. Polk & Co Publishers
1932	Hotel Sequoia	R.L. Polk & Co Publishers
	Altman Bros & Freed	R.L. Polk & Co Publishers
	man fruit pkrs	R.L. Polk & Co Publishers
	Anderson Donna D pub	R.L. Polk & Co Publishers
	Howard G A cigars	R.L. Polk & Co Publishers
1927	Sequoia Hotel	R.L. Polk & Co Publishers
	Altman Bros	R.L. Polk & Co Publishers
	Freedman fruit	R.L. Polk & Co Publishers
	shippers	R.L. Polk & Co Publishers
	Howard G A cigars	R.L. Polk & Co Publishers

932 VAN NESS AVE

<u>Year</u>	<u>Uses</u>	0,1
1965	JOSEPHINE FURN CO WHSF	F
1958	Bufords elec appl	F
1952	Bufords elec appl	F
1947	Bufords elec appl	F
1942	Bufords dec appi	F
1937	Buford Washing Machine	F
1932	Buford Washing	F
	Machine Co	F
	Hamilton Beach Vac	F
	uum Cleaners	F
1927	Buford Washing Ma	F
	chine Co	F

933 VAN NESS AVE

<u>Year</u>	<u>Uses</u>
2002	FINK & SKOPP HOME FURNISHINGS furniture dlrs retail

rs rs rs rs rs rs ſS ſS rs rs rs rs rs ſS rs rs rs rs rs

<u>Source</u>

R.L. Polk & Co Publisher R.L. Polk & Co Publishers R.L. Polk & Co Publishers

<u>Source</u>

R.L. Polk & Co Publishers

<u>Year</u>	<u>Uses</u>	<u>Source</u>
1996	FINK & SKOPP	R.L. Polk & C
	HOME FURNISHINGS	R.L. Polk & C
1990	Fink & Skopp Home Furnishings Inc	R.L. Polk & C
1986	Fink & Skopp Home Furnishings Inc	R.L. Polk & C
1980	Fink & Skopp Home Furnishings Inc furn	R.L. Polk & C
1975	Fink & Skopp Home Furnishings Inc furn	R.L. Polk & C
1970	Fink & Skopp furn	R.L. Polk & C
1965	FINK & SKOPP FURN RET	R.L. Polk & C
1962	Fink & Skopp Inc furn	Pacific Telep
1958	Lich Pharmacy	R.L. Polk & C
1952	Lich Pharmacy	R.L. Polk & C
1947	Lich Pharmacy	R.L. Polk & C
1942	Lich Pharmacy	R.L. Polk & C
1937	Lich Pharmacy	R.L. Polk & C
1932	Lich Pharmacy	R.L. Polk & C
1927	Lich Pharmacy	R.L. Polk & C

935 VAN NESS AVE

<u>Year</u>	<u>Uses</u>	<u>Source</u>
1962	Vacant	Pacific Telephone
1958	Mdna Lisa womens do	R.L. Polk & Co Publishers
1952	Mona Lisa womens clo	R.L. Polk & Co Publishers
1942	Saroyan M B womens do	R.L. Polk & Co Publishers
1937	Gerstenfelds womens do	R.L. Polk & Co Publishers
1932	Egger G W barber	R.L. Polk & Co Publishers
1927	Kirk H E barber	R.L. Polk & Co Publishers

936 VAN NESS AVE

<u>Year</u>	<u>Uses</u>
1990	Independent Vocational Evaluations clinic

939 VAN NESS AVE

<u>Year</u>	<u>Uses</u>
1932	Alchian Alex jwlr
1927	Alchian Alex jwlr

Co Publishers Co Publishers Co Publishers Co Publishers Co Publishers Co Publishers Co Publisher Co Publisher phone Co Publishers Co Publishers Co Publishers Co Publishers Co Publishers Co Publishers Co Publishers

Source

R.L. Polk & Co Publishers

<u>Source</u>

R.L. Polk & Co Publishers R.L. Polk & Co Publishers

TARGET PROPERTY: ADDRESS NOT IDENTIFIED IN RESEARCH SOURCE

The following Target Property addresses were researched for this report, and the addresses were not identified in the research source.

Address Not Identified in Research Source

829 Fulton Mall 20

2002, 1996, 1958, 1952, 1947, 1942, 1937, 1922

ADJOINING PROPERTY: ADDRESSES NOT IDENTIFIED IN RESEARCH SOURCE

The following Adjoining Property addresses were researched for this report, and the addresses were not identified in research source.

Address Researched	Address Not Identified in Research Source
1827 INYO	2012, 2007, 2002, 1996, 1990, 1986, 1980, 1975, 1970, 1965, 1922
1830 INYO	2012, 2007, 2002, 1996, 1990, 1986, 1980, 1975, 1970, 1965, 1927, 1922
1830 INYO ST	2012, 2007, 2002, 1996, 1990, 1986, 1980, 1975, 1970, 1962, 1958, 1952, 1947, 1942, 1937, 1932, 1927, 1922
1914 INYO	2012, 2007, 2002, 1996, 1990, 1986, 1980, 1975, 1970, 1965, 1962, 1958, 1952, 1947, 1942, 1937, 1932, 1922
1928 INYO	2012, 2007, 2002, 1996, 1990, 1986, 1980, 1975, 1970, 1965, 1962, 1958, 1952, 1947, 1942, 1937, 1932, 1927
1928 MONO	2012, 2007, 2002, 1996, 1990, 1986, 1980, 1975, 1970, 1965, 1962, 1958, 1952, 1932, 1922
1928 MONO ST	2012, 2007, 2002, 1996, 1990, 1986, 1980, 1975, 1970, 1965, 1962, 1958, 1952, 1947, 1942, 1937, 1927, 1922
1937 INYO	2012, 2007, 2002, 1996, 1990, 1986, 1980, 1975, 1970, 1965, 1922
1937 INYO ST	2012, 2007, 2002, 1996, 1990, 1986, 1980, 1975, 1970, 1962, 1958, 1952, 1947, 1942, 1937, 1932, 1927, 1922
1940 MONO	2012, 2007, 2002, 1996, 1990, 1986, 1980, 1975, 1970, 1965, 1962, 1958, 1947, 1942, 1937, 1932, 1927, 1922
1941 INYO	2012, 2007, 2002, 1996, 1990, 1986, 1980, 1975, 1970, 1965, 1927, 1922
1941 INYO ST	2012, 2007, 2002, 1996, 1990, 1986, 1980, 1975, 1970, 1962, 1958, 1952, 1947, 1942, 1937, 1932, 1927, 1922
1942 KERN	2012, 2007, 2002, 1996, 1990, 1986, 1980, 1975, 1970, 1965, 1962, 1927
1945 MONO	2012, 2007, 2002, 1996, 1990, 1986, 1980, 1975, 1970, 1965, 1962, 1947, 1942, 1937, 1932, 1927, 1922
1991 INYO	2012, 2007, 2002, 1996, 1990, 1986, 1980, 1975, 1970, 1965, 1962, 1958, 1952, 1947, 1942, 1937, 1932, 1922
2013 KERN	2012, 2007, 2002, 1996, 1990, 1986, 1980, 1975, 1970, 1965, 1962, 1958, 1952, 1947, 1942, 1927, 1922
2014 MONO	2012, 2007, 2002, 1996, 1990, 1986, 1980, 1975, 1970, 1965, 1962, 1958, 1952, 1947, 1942, 1937, 1932, 1927
2015 INYO	2012, 2007, 2002, 1996, 1990, 1986, 1980, 1975, 1970, 1965, 1962, 1958, 1952, 1927, 1922
2015 KERN	2012, 2007, 2002, 1996, 1990, 1986, 1980, 1975, 1970, 1965, 1962, 1958, 1952, 1947, 1942, 1937, 1927, 1922
2017 INYO	2012, 2007, 2002, 1996, 1990, 1986, 1980, 1975, 1970, 1965, 1962, 1958, 1952, 1947, 1942, 1922
2017 KERN	2012, 2007, 2002, 1996, 1990, 1986, 1980, 1975, 1970, 1965, 1962, 1958, 1952, 1947, 1942, 1927, 1922

Address Researched	Address Not Identified in Research Source
2018 MONO	2012, 2007, 2002, 1996, 1990, 1986, 1980, 1975, 1970, 1965, 1962, 1958, 1952, 1947, 1942, 1937, 1932, 1927
2019 KERN	2012, 2007, 2002, 1996, 1990, 1986, 1980, 1975, 1970, 1965, 1962, 1958, 1952, 1947, 1942, 1927, 1922
2020 MONO ST	2007, 2002, 1996, 1990, 1986, 1980, 1975, 1970, 1965, 1962, 1958, 1952, 1947, 1942, 1937, 1932, 1927, 1922
2021 INYO	2012, 2007, 2002, 1996, 1990, 1986, 1980, 1975, 1970, 1965, 1962, 1958, 1952, 1922
2024 KERN	2012, 2007, 2002, 1996, 1990, 1986, 1980, 1975, 1970, 1965, 1962, 1958, 1952, 1947, 1942, 1927, 1922
2024 KERN ST	2012, 2007, 2002, 1996, 1986, 1975, 1970, 1965, 1962, 1958, 1952, 1947, 1942, 1937, 1932, 1927, 1922
2024 MONO	2012, 2007, 2002, 1996, 1990, 1986, 1980, 1975, 1970, 1965, 1962, 1958, 1952, 1947, 1942, 1937, 1932, 1927
2025 INYO	2012, 2007, 2002, 1996, 1990, 1986, 1980, 1975, 1970, 1965, 1962, 1958, 1952, 1947, 1942, 1937, 1927, 1922
2025 MONO	2012, 2007, 2002, 1996, 1990, 1986, 1980, 1975, 1970, 1965, 1962, 1958, 1952, 1947, 1932, 1927, 1922
2026 MONO	2012, 2007, 2002, 1996, 1990, 1986, 1980, 1975, 1970, 1965, 1962, 1958, 1952, 1947, 1942, 1937, 1932, 1927
2027 KERN	2012, 2007, 2002, 1996, 1990, 1986, 1980, 1975, 1970, 1965, 1927, 1922
2027 KERN ST	2012, 2007, 2002, 1996, 1980, 1962, 1958, 1952, 1947, 1942, 1937, 1932, 1927, 1922
2027 MONO	2012, 2007, 2002, 1996, 1990, 1986, 1980, 1975, 1970, 1965, 1962, 1958, 1952, 1947, 1942, 1937, 1932, 1922
2027 MONO ST	2012, 2007, 2002, 1996, 1990, 1986, 1980, 1975, 1970, 1965, 1962, 1958, 1952, 1947, 1942, 1937, 1927, 1922
2028 KERN ST	2012, 2007, 1986, 1975, 1970, 1965, 1962, 1958, 1952, 1947, 1942, 1937, 1932, 1927, 1922
2030 KERN	2012, 2007, 2002, 1996, 1990, 1986, 1980, 1975, 1970, 1965, 1962, 1958, 1952, 1947, 1942, 1937, 1927, 1922
2030 KERN ST	2012, 2007, 2002, 1996, 1990, 1986, 1980, 1970, 1965, 1962, 1958, 1952, 1947, 1942, 1937, 1932, 1927, 1922
2031 KERN	2012, 2007, 2002, 1996, 1990, 1986, 1980, 1975, 1970, 1965, 1942, 1927, 1922
2031 KERN ST	2012, 2007, 2002, 1996, 1962, 1958, 1952, 1947, 1942, 1937, 1932, 1927, 1922
2032 KERN ST	2012, 2007, 2002, 1975, 1970, 1965, 1962, 1958, 1952, 1947, 1942, 1937, 1932, 1927, 1922
2035 KERN	2012, 2007, 2002, 1996, 1990, 1986, 1980, 1975, 1970, 1965, 1927, 1922
2035 KERN ST	2012, 2007, 2002, 1962, 1958, 1952, 1947, 1942, 1937, 1932, 1927, 1922
2036 KERN	2012, 2007, 2002, 1996, 1990, 1986, 1980, 1975, 1970, 1965, 1962, 1958, 1952, 1947, 1937, 1927, 1922
2036 KERN ST	2012, 2007, 2002, 1996, 1990, 1975, 1962, 1958, 1952, 1947, 1942, 1937, 1932, 1927, 1922
2036 MONO ST	2012, 2007, 2002, 1996, 1990, 1986, 1980, 1975, 1970, 1965, 1962, 1958, 1952, 1947, 1942, 1937, 1927, 1922
2038 KERN	2012, 2007, 2002, 1996, 1990, 1986, 1980, 1975, 1970, 1965, 1952, 1947, 1942, 1937, 1932, 1927, 1922
2039 KERN	2012, 2007, 2002, 1996, 1990, 1986, 1980, 1975, 1970, 1965, 1927, 1922
2039 KERN ST	2012, 2007, 1962, 1958, 1952, 1947, 1942, 1937, 1932, 1927, 1922
2039 KERN ST	2002, 1996, 1990, 1986, 1980, 1975, 1970, 1965, 1962, 1958, 1952, 1947, 1942, 1937, 1932, 1927, 1922

Address Researched	Address Not Identified in Research Source
2039 MONO	2012, 2007, 2002, 1996, 1990, 1986, 1980, 1975, 1970, 1965, 1962, 1958, 1952, 1942, 1937, 1932, 1927, 1922
2040 KERN	2012, 2007, 2002, 1996, 1990, 1986, 1980, 1975, 1970, 1965, 1927, 1922
2040 KERN ST	2012, 2007, 2002, 1996, 1986, 1962, 1958, 1952, 1947, 1942, 1937, 1932, 1927, 1922
2042 KERN	2012, 2007, 2002, 1996, 1990, 1986, 1980, 1975, 1970, 1965, 1962, 1927, 1922
2042 KERN ST	2012, 2007, 2002, 1996, 1986, 1962, 1958, 1952, 1947, 1942, 1937, 1932, 1927, 1922
2044 KERN	2012, 2007, 2002, 1996, 1990, 1986, 1980, 1975, 1970, 1965, 1962, 1958, 1952, 1947, 1937, 1927, 1922
2048 KERN	2012, 2007, 2002, 1996, 1990, 1986, 1980, 1975, 1970, 1965, 1962, 1947, 1942, 1937, 1932, 1927, 1922
2048 KERN ST	2012, 2007, 1962, 1958, 1952, 1947, 1942, 1937, 1932, 1927, 1922
2107 INYO	2012, 2007, 2002, 1996, 1990, 1986, 1980, 1975, 1970, 1965, 1922
2107 INYO ST	2012, 2007, 2002, 1996, 1986, 1980, 1962, 1958, 1952, 1947, 1942, 1937, 1932, 1927, 1922
2109 INYO	2012, 2007, 2002, 1996, 1990, 1986, 1980, 1975, 1970, 1965, 1962, 1958, 1942, 1937, 1932, 1927, 1922
2111 INYO	2012, 2007, 2002, 1996, 1990, 1986, 1980, 1975, 1970, 1965, 1962, 1958, 1952, 1947, 1922
2115 INYO	2012, 2007, 2002, 1996, 1990, 1986, 1980, 1975, 1970, 1965, 1937, 1922
2115 INYO ST	2012, 2007, 2002, 1996, 1990, 1986, 1980, 1962, 1958, 1952, 1947, 1942, 1937, 1932, 1927, 1922
2115 KERN ST	2012, 2007, 1980, 1975, 1970, 1965, 1962, 1958, 1952, 1947, 1942, 1937, 1932, 1927, 1922
2115 KERN ST	2002, 1996, 1990, 1986, 1980, 1975, 1970, 1965, 1962, 1958, 1952, 1947, 1942, 1937, 1932, 1927, 1922
2116 KERN	2012, 2007, 2002, 1996, 1990, 1986, 1980, 1975, 1970, 1965, 1962, 1958, 1947, 1942, 1937, 1932, 1927, 1922
2117 INYO	2012, 2007, 2002, 1996, 1990, 1986, 1980, 1975, 1970, 1965, 1937, 1922
2117 INYO ST	2012, 2007, 2002, 1996, 1990, 1986, 1962, 1958, 1952, 1947, 1942, 1937, 1932, 1927, 1922
2118 KERN	2012, 2007, 2002, 1996, 1990, 1986, 1980, 1975, 1970, 1965, 1962, 1958, 1952, 1947, 1942, 1937, 1927, 1922
2120 KERN	2012, 2007, 2002, 1996, 1990, 1986, 1980, 1975, 1970, 1965, 1962, 1947, 1942, 1937, 1927, 1922
2120 KERN ST	2012, 2007, 1975, 1970, 1965, 1962, 1958, 1952, 1947, 1942, 1937, 1932, 1927, 1922
2120 KERN ST	2002, 1996, 1990, 1986, 1980, 1975, 1970, 1965, 1962, 1958, 1952, 1947, 1942, 1937, 1932, 1927, 1922
2121 INYO	2012, 2007, 2002, 1996, 1990, 1986, 1980, 1975, 1970, 1965, 1962, 1958, 1952, 1947, 1942, 1937, 1922
2122 INYO	2012, 2007, 2002, 1996, 1990, 1986, 1980, 1975, 1970, 1965, 1962, 1958, 1952, 1947, 1942, 1937, 1932, 1927
2123 INYO	2012, 2007, 2002, 1996, 1990, 1986, 1980, 1975, 1970, 1965, 1937, 1922
2123 INYO ST	2012, 2007, 2002, 1996, 1962, 1958, 1952, 1947, 1942, 1937, 1932, 1927, 1922
2125 INYO	2012, 2007, 2002, 1996, 1990, 1986, 1980, 1975, 1970, 1965, 1962, 1958, 1932, 1927
2125 KERN	2012, 2007, 2002, 1996, 1990, 1986, 1980, 1975, 1970, 1965, 1962, 1942, 1927
2125 KERN ST	2012, 2007, 2002, 1996, 1962, 1958, 1952, 1947, 1942, 1937, 1932, 1927, 1922

Address Researched	Address Not Identified in Research Source
2125 KERN ST	2007, 2002, 1996, 1990, 1986, 1980, 1975, 1970, 1965, 1962, 1958, 1952, 1947, 1942, 1937, 1932, 1927, 1922
2126 INYO	2012, 2007, 2002, 1996, 1990, 1986, 1980, 1975, 1970, 1965, 1942, 1922
2126 INYO ST	2012, 2007, 1996, 1962, 1958, 1952, 1947, 1942, 1937, 1932, 1927, 1922
2126 INYO ST	2002, 1996, 1990, 1986, 1980, 1975, 1970, 1965, 1962, 1958, 1952, 1947, 1942, 1937, 1932, 1927, 1922
2126 KERN	2012, 2007, 2002, 1996, 1990, 1986, 1980, 1975, 1970, 1965, 1962, 1958, 1952, 1947, 1937, 1932, 1927, 1922
2127 INYO	2012, 2007, 2002, 1996, 1990, 1986, 1980, 1975, 1970, 1965, 1962, 1952, 1947, 1942, 1937, 1932, 1927, 1922
2127 INYO ST	2012, 2007, 1962, 1958, 1952, 1947, 1942, 1937, 1932, 1927, 1922
2127 INYO ST	2002, 1996, 1990, 1986, 1980, 1975, 1970, 1965, 1962, 1958, 1952, 1947, 1942, 1937, 1932, 1927, 1922
2128 KERN	2012, 2007, 2002, 1996, 1990, 1986, 1980, 1975, 1970, 1965, 1962, 1958, 1947, 1942, 1937, 1932, 1927, 1922
2130 KERN	2012, 2007, 2002, 1996, 1990, 1986, 1980, 1975, 1970, 1965, 1962, 1927, 1922
2130 KERN ST	2012, 2007, 2002, 1996, 1962, 1958, 1952, 1947, 1942, 1937, 1932, 1927, 1922
2131 KERN	2012, 2007, 2002, 1996, 1990, 1986, 1980, 1975, 1970, 1965, 1962, 1927, 1922
2131 KERN ST	2012, 2007, 2002, 1996, 1962, 1958, 1952, 1947, 1942, 1937, 1932, 1927, 1922
2133 KERN	2012, 2007, 2002, 1996, 1990, 1986, 1980, 1975, 1970, 1965, 1962, 1958, 1937, 1927, 1922
2133 KERN ST	2012, 2007, 1996, 1990, 1962, 1958, 1952, 1947, 1942, 1937, 1932, 1927, 1922
2134 KERN ST	2012, 2007, 1996, 1990, 1986, 1980, 1975, 1970, 1965, 1962, 1958, 1952, 1947, 1942, 1937, 1932, 1927, 1922
2134 KERN ST	2002, 1996, 1990, 1986, 1980, 1975, 1970, 1965, 1962, 1958, 1952, 1947, 1942, 1937, 1932, 1927, 1922
2135 INYO	2012, 2007, 2002, 1996, 1990, 1986, 1980, 1975, 1970, 1965, 1962, 1952, 1947, 1942, 1937, 1932, 1927, 1922
2135 KERN ST	2012, 2007, 1996, 1990, 1986, 1980, 1975, 1970, 1965, 1962, 1958, 1952, 1947, 1942, 1937, 1932, 1927, 1922
2135 KERN ST	2012, 2002, 1996, 1990, 1986, 1980, 1975, 1970, 1965, 1962, 1958, 1952, 1947, 1942, 1937, 1932, 1927, 1922
2136 INYO	2012, 2007, 2002, 1996, 1990, 1986, 1980, 1975, 1970, 1965, 1962, 1958, 1952, 1947, 1937, 1932, 1927, 1922
2137 KERN	2012, 2007, 2002, 1996, 1990, 1986, 1980, 1975, 1970, 1965, 1962, 1927, 1922
2137 KERN ST	2012, 2007, 2002, 1962, 1958, 1952, 1947, 1942, 1937, 1932, 1927, 1922
2137 KERN ST	2007, 2002, 1996, 1990, 1986, 1980, 1975, 1970, 1965, 1962, 1958, 1952, 1947, 1942, 1937, 1932, 1927, 1922
2139 KERN	2012, 2007, 2002, 1996, 1990, 1986, 1980, 1975, 1970, 1965, 1962, 1958, 1952, 1947, 1927, 1922
2139 KERN ST	2002, 1996, 1990, 1986, 1980, 1975, 1970, 1965, 1962, 1958, 1952, 1947, 1942, 1937, 1932, 1927, 1922
2145 INYO	2012, 2007, 2002, 1996, 1990, 1986, 1980, 1975, 1970, 1965, 1962, 1958, 1952, 1947, 1942, 1937, 1927, 1922
2146 INYO	2012, 2007, 2002, 1996, 1990, 1986, 1980, 1975, 1970, 1965, 1922
2148 KERN	2012, 2007, 2002, 1996, 1990, 1986, 1980, 1975, 1970, 1965, 1962, 1937, 1932, 1927, 1922
2148 KERN ST	2012, 2007, 2002, 1996, 1990, 1986, 1980, 1962, 1958, 1952, 1947, 1942, 1937, 1932, 1927, 1922

Address Researched	Address Not Identified in Research Source
690 FULTON ST	2012, 2007, 2002, 1996, 1990, 1986, 1980, 1975, 1970, 1965, 1962, 1958, 1952, 1927, 1922
695 FULTON	2012, 2007, 2002, 1996, 1990, 1986, 1980, 1975, 1970, 1965, 1952, 1947, 1942, 1937, 1932, 1927, 1922
699 FULTON	2012, 2007, 2002, 1996, 1990, 1986, 1980, 1975, 1970, 1965, 1962, 1958, 1952, 1922
701 FULTON	2012, 2007, 2002, 1996, 1990, 1986, 1980, 1975, 1970, 1965, 1922
701 FULTON ST	2012, 2007, 1962, 1958, 1952, 1947, 1942, 1937, 1932, 1927, 1922
702 FULTON	2012, 2007, 2002, 1996, 1990, 1986, 1980, 1975, 1970, 1965, 1922
702 FULTON ST	2012, 2007, 1996, 1975, 1970, 1965, 1962, 1958, 1952, 1947, 1942, 1937, 1932, 1927, 1922
703 FULTON	2012, 2007, 2002, 1996, 1990, 1986, 1980, 1975, 1970, 1965, 1962, 1958, 1952, 1947, 1942, 1937, 1932, 1922
703 FULTON ST	2012, 2007, 1996, 1975, 1970, 1965, 1962, 1958, 1952, 1947, 1942, 1937, 1932, 1927, 1922
704 FULTON	2012, 2007, 2002, 1996, 1990, 1986, 1980, 1975, 1970, 1965, 1958, 1952, 1947, 1942, 1937, 1932, 1927, 1922
704 FULTON ST	2012, 2007, 1996, 1975, 1965, 1962, 1958, 1952, 1947, 1942, 1937, 1932, 1927, 1922
705 FULTON ST	2012, 2007, 2002, 1996, 1975, 1965, 1962, 1958, 1952, 1947, 1942, 1937, 1932, 1927, 1922
706 FULTON	2012, 2007, 2002, 1996, 1990, 1986, 1980, 1975, 1970, 1965, 1962, 1958, 1952, 1947, 1942, 1937, 1927, 1922
706 FULTON ST	2012, 2007, 2002, 1996, 1975, 1970, 1965, 1962, 1958, 1952, 1947, 1942, 1937, 1932, 1927, 1922
707 FULTON	2012, 2007, 2002, 1996, 1990, 1986, 1980, 1975, 1970, 1965, 1962, 1952, 1947, 1942, 1932, 1922
707 FULTON ST	2012, 2007, 2002, 1996, 1975, 1970, 1962, 1958, 1952, 1947, 1942, 1937, 1932, 1927, 1922
708 FULTON ST	2012, 2007, 2002, 1996, 1975, 1965, 1962, 1958, 1952, 1947, 1942, 1937, 1932, 1927, 1922
709 FULTON ST	2012, 2007, 2002, 1996, 1975, 1970, 1965, 1962, 1958, 1952, 1947, 1942, 1937, 1932, 1927, 1922
710 FULTON	2012, 2007, 2002, 1996, 1990, 1986, 1980, 1975, 1970, 1965, 1962, 1952, 1947, 1932, 1922
710 FULTON ST	2012, 2007, 1996, 1970, 1962, 1958, 1952, 1947, 1942, 1937, 1932, 1927, 1922
711 FULTON	2012, 2007, 2002, 1996, 1990, 1986, 1980, 1975, 1970, 1965, 1952, 1947, 1937, 1927, 1922
711 FULTON ST	2012, 2007, 2002, 1996, 1990, 1986, 1980, 1975, 1965, 1962, 1958, 1952, 1947, 1942, 1937, 1932, 1927, 1922
712 FULTON	2012, 2007, 2002, 1996, 1990, 1986, 1980, 1975, 1970, 1965, 1922
712 FULTON ST	2012, 2007, 1996, 1962, 1958, 1952, 1947, 1942, 1937, 1932, 1927, 1922
712 FULTON ST	2007, 2002, 1996, 1990, 1986, 1980, 1975, 1970, 1965, 1962, 1958, 1952, 1947, 1942, 1937, 1932, 1927, 1922
713 FULTON	2012, 2007, 2002, 1996, 1990, 1986, 1980, 1975, 1970, 1965, 1962, 1958, 1952, 1947, 1942, 1937, 1922
713 FULTON ST	2012, 2007, 2002, 1996, 1975, 1970, 1965, 1962, 1958, 1952, 1947, 1942, 1937, 1932, 1927, 1922
714 FULTON	2012, 2007, 2002, 1996, 1990, 1986, 1980, 1975, 1970, 1965, 1962, 1958, 1952, 1947, 1942, 1932, 1927, 1922
714 FULTON ST	2012, 2007, 2002, 1996, 1975, 1970, 1965, 1962, 1958, 1952, 1947, 1942, 1937, 1932, 1927, 1922

Address Researched	Address Not Identified in Research Source
715 FULTON	2012, 2007, 2002, 1996, 1990, 1986, 1980, 1975, 1970, 1965, 1962, 1952, 1947, 1942, 1937, 1922
715 FULTON ST	2012, 2007, 2002, 1996, 1975, 1970, 1962, 1958, 1952, 1947, 1942, 1937, 1932, 1927, 1922
716 BROADWAY ST	2002, 1996, 1990, 1986, 1980, 1975, 1970, 1965, 1962, 1958, 1952, 1947, 1942, 1937, 1932, 1927, 1922
716 FULTON ST	2012, 2007, 2002, 1996, 1970, 1965, 1962, 1958, 1952, 1947, 1942, 1937, 1932, 1927, 1922
717 FULTON	2012, 2007, 2002, 1996, 1990, 1986, 1980, 1975, 1970, 1965, 1962, 1952, 1947, 1922
717 FULTON ST	2012, 2007, 1996, 1970, 1962, 1958, 1952, 1947, 1942, 1937, 1932, 1927, 1922
717 VAN NESS AVE	2002, 1996, 1990, 1986, 1980, 1975, 1970, 1965, 1962, 1958, 1952, 1947, 1942, 1937, 1932, 1927, 1922
718 BROADWAY ST	2012, 2007, 2002, 1996, 1980, 1975, 1970, 1965, 1962, 1958, 1952, 1947, 1942, 1937, 1932, 1927, 1922
718 FULTON	2012, 2007, 2002, 1996, 1990, 1986, 1980, 1975, 1970, 1965, 1962, 1958, 1952, 1947, 1937, 1922
718 FULTON ST	2012, 2007, 1996, 1970, 1962, 1958, 1952, 1947, 1942, 1937, 1932, 1927, 1922
718 VAN NESS AVE	2012, 2007, 2002, 1996, 1986, 1980, 1975, 1970, 1965, 1962, 1958, 1952, 1947, 1942, 1937, 1927, 1922
719 BROADWAY ST	2012, 2007, 2002, 1996, 1962, 1958, 1952, 1947, 1942, 1937, 1932, 1927, 1922
719 FULTON	2012, 2007, 2002, 1996, 1990, 1986, 1980, 1975, 1970, 1965, 1932, 1927, 1922
719 FULTON ST	2012, 2007, 2002, 1996, 1962, 1958, 1952, 1947, 1942, 1937, 1932, 1927, 1922
719 VAN NESS	2012, 2007, 2002, 1996, 1990, 1986, 1980, 1975, 1970, 1965, 1962, 1958, 1952, 1947, 1942, 1937, 1932, 1927
719 VAN NESS AVE	2012, 2007, 2002, 1996, 1986, 1980, 1975, 1970, 1965, 1962, 1952, 1947, 1927, 1922
720 BROADWAY ST	2012, 2007, 2002, 1996, 1980, 1975, 1970, 1965, 1962, 1958, 1952, 1947, 1942, 1937, 1932, 1927, 1922
720 FULTON	2012, 2007, 2002, 1996, 1990, 1986, 1980, 1975, 1970, 1965, 1937, 1922
720 FULTON ST	2012, 2007, 2002, 1996, 1980, 1962, 1958, 1952, 1947, 1942, 1937, 1932, 1927, 1922
720 VAN NESS AVE	2012, 2007, 2002, 1996, 1986, 1980, 1975, 1970, 1965, 1962, 1927, 1922
721 BROADWAY ST	2012, 2007, 2002, 1996, 1952, 1947, 1942, 1937, 1932, 1927, 1922
721 BROADWAY ST	2002, 1996, 1990, 1986, 1980, 1975, 1970, 1965, 1962, 1958, 1952, 1947, 1942, 1937, 1932, 1927, 1922
721 FULTON	2012, 2007, 2002, 1996, 1990, 1986, 1980, 1975, 1970, 1965, 1922
721 FULTON ST	2012, 2007, 2002, 1996, 1962, 1958, 1952, 1947, 1942, 1937, 1932, 1927, 1922
721 VAN NESS AVE	2012, 2007, 2002, 1996, 1986, 1980, 1975, 1970, 1965, 1962, 1958, 1952, 1947, 1942, 1927, 1922
722 BROADWAY	2012, 2007, 2002, 1996, 1990, 1986, 1980, 1975, 1970, 1965, 1962, 1958, 1932, 1922
722 BROADWAY ST	2012, 2007, 2002, 1996, 1952, 1947, 1942, 1937, 1932, 1927, 1922
722 FULTON	2012, 2007, 2002, 1996, 1990, 1986, 1980, 1975, 1970, 1965, 1962, 1958, 1952, 1947, 1942, 1937, 1927, 1922
722 FULTON ST	2012, 2007, 2002, 1996, 1975, 1970, 1965, 1962, 1958, 1952, 1947, 1942, 1937, 1932, 1927, 1922
722 VAN NESS AVE	2012, 2007, 2002, 1996, 1986, 1980, 1975, 1970, 1965, 1962, 1958, 1952, 1947, 1942, 1937, 1932, 1927, 1922

Address Researched	Address Not Identified in Research Source
723 FULTON	2012, 2007, 2002, 1996, 1990, 1986, 1980, 1975, 1970, 1965, 1922
723 FULTON ST	2012, 2007, 2002, 1996, 1990, 1986, 1980, 1975, 1962, 1958, 1952, 1947, 1942, 1937, 1932, 1927, 1922
723 VAN NESS AVE	2012, 2007, 2002, 1996, 1986, 1980, 1975, 1970, 1965, 1962, 1958, 1952, 1947, 1942, 1937, 1932, 1927, 1922
724 BROADWAY ST	2012, 2007, 2002, 1996, 1980, 1975, 1970, 1965, 1962, 1958, 1952, 1947, 1942, 1937, 1932, 1927, 1922
724 VAN NESS AVE	2012, 2007, 2002, 1996, 1986, 1980, 1975, 1970, 1965, 1962, 1958, 1927, 1922
725 VAN NESS AVE	2012, 2007, 2002, 1996, 1986, 1980, 1975, 1970, 1965, 1962, 1958, 1952, 1947, 1942, 1937, 1932, 1927, 1922
726 BROADWAY ST	2012, 2007, 2002, 1996, 1980, 1975, 1970, 1965, 1962, 1958, 1952, 1947, 1942, 1937, 1932, 1927, 1922
726 FULTON	2012, 2007, 2002, 1996, 1990, 1986, 1980, 1975, 1970, 1965, 1942, 1937, 1932, 1927, 1922
726 FULTON ST	2012, 2007, 2002, 1996, 1990, 1986, 1980, 1975, 1962, 1958, 1952, 1947, 1942, 1937, 1932, 1927, 1922
726 VAN NESS AVE	2012, 2007, 2002, 1996, 1986, 1980, 1975, 1970, 1965, 1962, 1958, 1952, 1947, 1942, 1937, 1932, 1927, 1922
727 BROADWAY	2012, 2007, 2002, 1996, 1990, 1986, 1980, 1975, 1970, 1965, 1962, 1958, 1932, 1922
727 BROADWAY ST	2012, 2007, 2002, 1996, 1990, 1986, 1980, 1975, 1970, 1965, 1962, 1958, 1952, 1947, 1942, 1937, 1932, 1927
727 FULTON	2012, 2007, 2002, 1996, 1990, 1986, 1980, 1975, 1970, 1965, 1932, 1927, 1922
727 FULTON ST	2012, 2007, 2002, 1996, 1962, 1958, 1952, 1947, 1942, 1937, 1932, 1927, 1922
727 VAN NESS AVE	2012, 2007, 1996, 1927, 1922
727 VAN NESS AVE	2002, 1996, 1990, 1986, 1980, 1975, 1970, 1965, 1962, 1958, 1952, 1947, 1942, 1937, 1932, 1927, 1922
728 BROADWAY ST	2012, 2007, 2002, 1996, 1990, 1986, 1962, 1958, 1952, 1947, 1942, 1937, 1932, 1927, 1922
728 FULTON ST	2012, 2007, 2002, 1996, 1986, 1980, 1975, 1970, 1965, 1962, 1958, 1952, 1947, 1942, 1937, 1932, 1927, 1922
728 VAN NESS AVE	2012, 2007, 2002, 1996, 1986, 1980, 1975, 1970, 1965, 1962, 1958, 1952, 1947, 1942, 1937, 1932, 1927, 1922
729 BROADWAY	2012, 2007, 2002, 1996, 1990, 1986, 1980, 1975, 1970, 1965, 1962, 1958, 1932, 1922
729 BROADWAY ST	2012, 2007, 1952, 1947, 1942, 1937, 1932, 1927, 1922
729 BROADWAY ST	2007, 2002, 1996, 1990, 1986, 1980, 1975, 1970, 1965, 1962, 1958, 1952, 1947, 1942, 1937, 1932, 1927, 1922
729 VAN NESS	2012, 2007, 2002, 1996, 1990, 1986, 1980, 1975, 1970, 1965, 1962, 1958, 1952, 1947, 1942, 1937, 1932, 1927
729 VAN NESS AVE	2012, 2007, 2002, 1996, 1986, 1980, 1975, 1970, 1965, 1962, 1958, 1952, 1947, 1942, 1937, 1932, 1927, 1922
730 VAN NESS AVE	2012, 2007, 2002, 1996, 1922
731 VAN NESS	2012, 2007, 2002, 1996, 1990, 1986, 1980, 1975, 1970, 1965, 1962, 1958, 1952, 1947, 1942, 1937, 1932, 1927
731 VAN NESS AVE	2012, 2007, 2002, 1996, 1986, 1980, 1975, 1970, 1965, 1962, 1958, 1952, 1947, 1942, 1937, 1932, 1927, 1922
732 BROADWAY	2012, 2007, 2002, 1996, 1990, 1986, 1980, 1975, 1970, 1965, 1962, 1958, 1952, 1947, 1942, 1937, 1932, 1922
732 FULTON	2012, 2007, 2002, 1996, 1990, 1986, 1980, 1975, 1970, 1965, 1922

Address Researched	Address Not Identified in Research Source
732 FULTON ST	2012, 2007, 1962, 1958, 1952, 1947, 1942, 1937, 1932, 1927, 1922
732 FULTON ST	2002, 1996, 1990, 1986, 1980, 1975, 1970, 1965, 1962, 1958, 1952, 1947, 1942, 1937, 1932, 1927, 1922
732 VAN NESS AVE	2012, 2007, 2002, 1996, 1990, 1986, 1980, 1975, 1965, 1922
733 FULTON	2012, 2007, 2002, 1996, 1990, 1986, 1980, 1975, 1970, 1965, 1962, 1958, 1952, 1942, 1937, 1932, 1927, 1922
734 FULTON	2012, 2007, 2002, 1996, 1990, 1986, 1980, 1975, 1970, 1965, 1962, 1958, 1922
734 FULTON ST	2012, 2007, 2002, 1996, 1990, 1986, 1980, 1970, 1965, 1962, 1958, 1952, 1947, 1942, 1937, 1932, 1927, 1922
734 VAN NESS AVE	2012, 2007, 2002, 1996, 1990, 1922
735 FULTON	2012, 2007, 2002, 1996, 1990, 1986, 1980, 1975, 1970, 1965, 1962, 1958, 1952, 1947, 1942, 1932, 1927, 1922
736 BROADWAY ST	2012, 2007, 2002, 1996, 1990, 1986, 1962, 1958, 1952, 1947, 1942, 1937, 1932, 1927, 1922
736 FULTON	2012, 2007, 2002, 1996, 1990, 1986, 1980, 1975, 1970, 1965, 1942, 1937, 1932, 1927, 1922
736 FULTON ST	2012, 2007, 2002, 1996, 1990, 1986, 1962, 1958, 1952, 1947, 1942, 1937, 1932, 1927, 1922
736 FULTON ST	2007, 2002, 1996, 1990, 1986, 1980, 1975, 1970, 1965, 1962, 1958, 1952, 1947, 1942, 1937, 1932, 1927, 1922
736 VAN NESS AVE	2012, 2007, 2002, 1996, 1990, 1986, 1980, 1962, 1922
737 BROADWAY ST	2012, 2007, 2002, 1996, 1990, 1986, 1962, 1958, 1952, 1947, 1942, 1937, 1932, 1927, 1922
738 BROADWAY ST	2012, 2007, 2002, 1996, 1990, 1986, 1980, 1975, 1952, 1947, 1942, 1937, 1932, 1927, 1922
738 VAN NESS AVE	2012, 2007, 2002, 1996, 1927, 1922
739 VAN NESS	2012, 2007, 2002, 1996, 1990, 1986, 1980, 1975, 1970, 1965, 1962, 1958, 1952, 1947, 1942, 1937, 1932, 1927
740 BROADWAY	2012, 2007, 2002, 1996, 1990, 1986, 1980, 1975, 1970, 1965, 1962, 1958, 1932, 1922
740 BROADWAY ST	2012, 2007, 2002, 1996, 1990, 1986, 1980, 1975, 1970, 1965, 1962, 1952, 1947, 1942, 1937, 1932, 1927, 1922
742 FULTON	2012, 2007, 2002, 1996, 1990, 1986, 1980, 1975, 1970, 1965, 1922
742 FULTON ST	2012, 2007, 2002, 1996, 1990, 1986, 1962, 1958, 1952, 1947, 1942, 1937, 1932, 1927, 1922
745 BROADWAY	2012, 2007, 2002, 1996, 1990, 1986, 1980, 1975, 1970, 1965, 1962, 1958, 1932, 1922
745 BROADWAY ST	2012, 2007, 1975, 1952, 1947, 1942, 1937, 1932, 1927, 1922
745 FULTON	2012, 2007, 2002, 1996, 1990, 1986, 1980, 1975, 1970, 1965, 1962, 1958, 1952, 1947, 1922
745 FULTON ST	2012, 2007, 2002, 1996, 1962, 1958, 1952, 1947, 1942, 1937, 1932, 1927, 1922
745 FULTON ST	2012, 2007, 2002, 1996, 1962, 1958, 1952, 1947, 1922
745 FULTON ST	2007, 2002, 1996, 1990, 1986, 1980, 1975, 1970, 1965, 1962, 1958, 1952, 1947, 1942, 1937, 1932, 1927, 1922
746 BROADWAY ST	2007, 2002, 1996, 1990, 1986, 1980, 1975, 1970, 1965, 1962, 1958, 1952, 1947, 1942, 1937, 1932, 1927, 1922
746 BROADWAY ST	2012, 2007, 2002, 1932, 1922
747 VAN NESS AVE	2012, 2007, 2002, 1996, 1990, 1986, 1980, 1975, 1970, 1965, 1962, 1927, 1922

Address Researched	Address Not Identified in Research Source
748 BROADWAY ST	2012, 2007, 2002, 1965, 1932, 1922
749 VAN NESS	2012, 2007, 2002, 1996, 1990, 1986, 1980, 1975, 1970, 1965, 1962, 1958, 1952, 1947, 1942, 1937, 1932, 1927
750 FULTON	2012, 2007, 2002, 1996, 1990, 1986, 1980, 1975, 1970, 1965, 1942, 1937, 1932, 1927, 1922
750 FULTON ST	2012, 2007, 2002, 1996, 1990, 1986, 1962, 1958, 1952, 1947, 1942, 1937, 1932, 1927, 1922
750 VAN NESS AVE	2012, 2007, 1958, 1937, 1932, 1927, 1922
752 FULTON	2012, 2007, 2002, 1996, 1990, 1986, 1980, 1975, 1970, 1965, 1942, 1937, 1932, 1927, 1922
752 FULTON ST	2012, 2007, 2002, 1996, 1990, 1986, 1962, 1958, 1952, 1947, 1942, 1937, 1932, 1927, 1922
754 VAN NESS	2012, 2007, 2002, 1996, 1990, 1986, 1980, 1975, 1970, 1965, 1962, 1958, 1952, 1947, 1942, 1937, 1932, 1927
755 BROADWAY	2012, 2007, 2002, 1996, 1990, 1986, 1980, 1975, 1970, 1965, 1962, 1958, 1947, 1942, 1937, 1932, 1927, 1922
755 BROADWAY ST	2012, 2007, 2002, 1996, 1990, 1986, 1980, 1975, 1970, 1952, 1947, 1942, 1937, 1932, 1927, 1922
755 VAN NESS AVE	2012, 2007, 1996, 1922
755 VAN NESS AVE	2002, 1996, 1990, 1986, 1980, 1975, 1970, 1965, 1962, 1958, 1952, 1947, 1942, 1937, 1932, 1927, 1922
757 VAN NESS AVE	2012, 2007, 2002, 1996, 1990, 1986, 1980, 1975, 1970, 1965, 1962, 1958, 1952, 1947, 1942, 1932, 1927, 1922
758 BROADWAY ST	2012, 2007, 1962, 1932, 1922
759 BROADWAY	2012, 2007, 2002, 1996, 1990, 1986, 1980, 1975, 1970, 1965, 1962, 1958, 1952, 1947, 1942, 1937, 1932, 1922
760 FULTON	2012, 2007, 2002, 1996, 1990, 1986, 1980, 1975, 1970, 1965, 1932, 1927, 1922
760 FULTON ST	2012, 2007, 1962, 1958, 1952, 1947, 1942, 1937, 1932, 1927, 1922
760 FULTON ST	2002, 1996, 1990, 1986, 1980, 1975, 1970, 1965, 1962, 1958, 1952, 1947, 1942, 1937, 1932, 1927, 1922
760 VAN NESS AVE	2012, 2007, 2002, 1996, 1990, 1986, 1980, 1958, 1952, 1947, 1942, 1927, 1922
761 BROADWAY	2012, 2007, 2002, 1996, 1990, 1986, 1980, 1975, 1970, 1965, 1962, 1958, 1952, 1932, 1927, 1922
762 FULTON	2012, 2007, 2002, 1996, 1990, 1986, 1980, 1975, 1970, 1965, 1962, 1958, 1952, 1947, 1942, 1937, 1927, 1922
763 FULTON	2012, 2007, 2002, 1996, 1990, 1986, 1980, 1975, 1970, 1965, 1962, 1958, 1952, 1947, 1922
800 FULTON ST	2012, 2007, 2002, 1996, 1990, 1986, 1975, 1965, 1962, 1958, 1952, 1947, 1942, 1937, 1932, 1927, 1922
801 FULTON	2012, 2007, 2002, 1996, 1990, 1986, 1980, 1975, 1970, 1965, 1922
801 FULTON ST	2012, 2007, 2002, 1996, 1970, 1962, 1958, 1952, 1947, 1942, 1937, 1932, 1927, 1922
801 VAN NESS AVE	2012, 2007, 1970, 1922
801 VAN NESS AVE	2007, 2002, 1996, 1990, 1986, 1980, 1975, 1970, 1965, 1962, 1958, 1952, 1947, 1942, 1937, 1932, 1927, 1922
802 FULTON	2012, 2007, 2002, 1996, 1990, 1986, 1980, 1975, 1970, 1965, 1927, 1922
802 FULTON ST	2012, 2007, 2002, 1996, 1962, 1958, 1952, 1947, 1942, 1937, 1932, 1927, 1922
802 VAN NESS AVE	2012, 2007, 2002, 1996, 1932, 1922

Address Researched	Address Not Identified in Research Source
803 FULTON	2012, 2007, 2002, 1996, 1990, 1986, 1980, 1975, 1970, 1965, 1922
803 FULTON ST	2012, 2007, 2002, 1996, 1975, 1962, 1958, 1952, 1947, 1942, 1937, 1932, 1927, 1922
804 FULTON	2012, 2007, 2002, 1996, 1990, 1986, 1980, 1975, 1970, 1965, 1952, 1947, 1927, 1922
804 FULTON ST	2012, 2007, 2002, 1996, 1975, 1970, 1965, 1962, 1958, 1952, 1947, 1942, 1937, 1932, 1927, 1922
804 VAN NESS AVE	2012, 2007, 2002, 1996, 1975, 1970, 1965, 1962, 1958, 1952, 1947, 1942, 1937, 1932, 1927, 1922
805 FULTON	2012, 2007, 2002, 1996, 1990, 1986, 1980, 1975, 1970, 1965, 1922
805 FULTON ST	2012, 2007, 2002, 1996, 1975, 1962, 1958, 1952, 1947, 1942, 1937, 1932, 1927, 1922
805 VAN NESS AVE	2012, 2007, 2002, 1996, 1986, 1980, 1975, 1970, 1965, 1962, 1958, 1952, 1947, 1942, 1937, 1932, 1927, 1922
806 FULTON	2012, 2007, 2002, 1996, 1990, 1986, 1980, 1975, 1970, 1965, 1962, 1958, 1952, 1947, 1937, 1932, 1922
806 FULTON ST	2012, 2007, 1996, 1975, 1970, 1965, 1962, 1958, 1952, 1947, 1942, 1937, 1932, 1927, 1922
806 VAN NESS AVE	2012, 2007, 2002, 1996, 1986, 1980, 1975, 1970, 1965, 1962, 1958, 1922
807 FULTON	2012, 2007, 2002, 1996, 1990, 1986, 1980, 1975, 1970, 1965, 1937, 1922
807 FULTON ST	2012, 2007, 1996, 1975, 1970, 1962, 1958, 1952, 1947, 1942, 1937, 1932, 1927, 1922
807 VAN NESS AVE	2012, 2007, 2002, 1996, 1986, 1980, 1975, 1970, 1965, 1962, 1958, 1952, 1947, 1942, 1937, 1932, 1922
808 FULTON	2012, 2007, 2002, 1996, 1990, 1986, 1980, 1975, 1970, 1965, 1962, 1958, 1952, 1922
808 FULTON ST	2012, 2007, 2002, 1996, 1975, 1970, 1965, 1962, 1958, 1952, 1947, 1942, 1937, 1932, 1927, 1922
808 VAN NESS AVE	2012, 2007, 2002, 1996, 1986, 1980, 1975, 1970, 1965, 1962, 1958, 1952, 1947, 1942, 1937, 1922
809 FULTON	2012, 2007, 2002, 1996, 1990, 1986, 1980, 1975, 1970, 1965, 1962, 1958, 1952, 1947, 1927, 1922
809 FULTON ST	2012, 2007, 1996, 1975, 1965, 1962, 1958, 1952, 1947, 1942, 1937, 1932, 1927, 1922
809 VAN NESS AVE	2012, 2007, 2002, 1996, 1986, 1980, 1975, 1970, 1965, 1962, 1958, 1952, 1947, 1942, 1937, 1932, 1927, 1922
810 FULTON	2012, 2007, 2002, 1996, 1990, 1986, 1980, 1975, 1970, 1965, 1962, 1958, 1952, 1922
810 FULTON ST	2012, 2007, 2002, 1996, 1975, 1965, 1962, 1958, 1952, 1947, 1942, 1937, 1932, 1927, 1922
810 VAN NESS AVE	2012, 2007, 2002, 1996, 1986, 1980, 1975, 1970, 1965, 1962, 1958, 1952, 1947, 1942, 1937, 1932, 1927, 1922
811 FULTON	2012, 2007, 2002, 1996, 1990, 1986, 1980, 1975, 1970, 1965, 1952, 1947, 1932, 1927, 1922
811 FULTON ST	2012, 2007, 2002, 1996, 1990, 1986, 1975, 1962, 1958, 1952, 1947, 1942, 1937, 1932, 1927, 1922
811 VAN NESS AVE	2012, 2007, 1996, 1986, 1980, 1975, 1970, 1965, 1962, 1958, 1952, 1947, 1942, 1937, 1932, 1927, 1922
812 FULTON	2012, 2007, 2002, 1996, 1990, 1986, 1980, 1975, 1970, 1965, 1962, 1958, 1952, 1922
812 FULTON ST	2012, 2007, 2002, 1996, 1975, 1965, 1962, 1958, 1952, 1947, 1942, 1937, 1932, 1927, 1922

Address Researched	Address Not Identified in Research Source
812 VAN NESS AVE	2012, 2007, 2002, 1996, 1922
813 FULTON	2012, 2007, 2002, 1996, 1990, 1986, 1980, 1975, 1970, 1965, 1922
813 FULTON ST	2012, 2007, 2002, 1996, 1975, 1970, 1962, 1958, 1952, 1947, 1942, 1937, 1932, 1927, 1922
813 VAN NESS AVE	2012, 2007, 2002, 1996, 1986, 1980, 1975, 1970, 1965, 1962, 1958, 1952, 1947, 1942, 1937, 1932, 1927, 1922
814 FULTON	2012, 2007, 2002, 1996, 1990, 1986, 1980, 1975, 1970, 1965, 1962, 1958, 1952, 1922
814 FULTON ST	2012, 2007, 2002, 1996, 1975, 1970, 1965, 1962, 1958, 1952, 1947, 1942, 1937, 1932, 1927, 1922
814 VAN NESS AVE	2012, 2007, 2002, 1996, 1937, 1932, 1922
815 FULTON	2012, 2007, 2002, 1996, 1990, 1986, 1980, 1975, 1970, 1965, 1942, 1922
815 FULTON ST	2012, 2007, 2002, 1996, 1980, 1975, 1970, 1962, 1958, 1952, 1947, 1942, 1937, 1932, 1927, 1922
815 VAN NESS AVE	2012, 2007, 2002, 1996, 1986, 1980, 1975, 1970, 1965, 1962, 1958, 1952, 1947, 1942, 1937, 1927, 1922
816 FULTON	2012, 2007, 2002, 1996, 1990, 1986, 1980, 1975, 1970, 1965, 1962, 1952, 1947, 1927, 1922
816 FULTON ST	2012, 2007, 2002, 1996, 1975, 1970, 1962, 1958, 1952, 1947, 1942, 1937, 1932, 1927, 1922
816 VAN NESS AVE	2012, 2007, 1965, 1932, 1927, 1922
817 FULTON	2012, 2007, 2002, 1996, 1990, 1986, 1980, 1975, 1970, 1965, 1922
817 FULTON ST	2012, 2007, 2002, 1996, 1975, 1970, 1962, 1958, 1952, 1947, 1942, 1937, 1932, 1927, 1922
817 VAN NESS AVE	2012, 2007, 2002, 1996, 1986, 1980, 1975, 1970, 1965, 1962, 1958, 1952, 1947, 1942, 1937, 1932, 1927, 1922
818 FULTON	2012, 2007, 2002, 1996, 1990, 1986, 1980, 1975, 1970, 1965, 1962, 1958, 1952, 1947, 1922
818 FULTON ST	2012, 2007, 2002, 1996, 1975, 1970, 1962, 1958, 1952, 1947, 1942, 1937, 1932, 1927, 1922
818 VAN NESS AVE	2012, 2007, 2002, 1996, 1986, 1980, 1975, 1970, 1965, 1962, 1958, 1952, 1947, 1942, 1937, 1932, 1927, 1922
819 FULTON	2012, 2007, 2002, 1996, 1990, 1986, 1980, 1975, 1970, 1965, 1958, 1942, 1922
819 FULTON ST	2012, 2007, 2002, 1996, 1975, 1962, 1958, 1952, 1947, 1942, 1937, 1932, 1927, 1922
819 VAN NESS AVE	2012, 2007, 2002, 1996, 1986, 1980, 1975, 1970, 1965, 1962, 1958, 1942, 1932, 1927, 1922
820 FULTON	2012, 2007, 2002, 1996, 1990, 1986, 1980, 1975, 1970, 1965, 1962, 1958, 1952, 1922
820 FULTON ST	2012, 2007, 2002, 1996, 1975, 1970, 1965, 1962, 1958, 1952, 1947, 1942, 1937, 1932, 1927, 1922
820 VAN NESS AVE	2012, 2007, 2002, 1996, 1922
820 VAN NESS AVE	2007, 2002, 1996, 1990, 1986, 1980, 1975, 1970, 1965, 1962, 1958, 1952, 1947, 1942, 1937, 1932, 1927, 1922
821 FULTON	2012, 2007, 2002, 1996, 1990, 1986, 1980, 1975, 1970, 1965, 1962, 1958, 1952, 1942, 1937, 1927, 1922
821 FULTON ST	2012, 2007, 2002, 1996, 1975, 1970, 1965, 1962, 1958, 1952, 1947, 1942, 1937, 1932, 1927, 1922
821 VAN NESS AVE	2012, 2007, 2002, 1996, 1986, 1980, 1975, 1970, 1965, 1962, 1958, 1947, 1942, 1937, 1932, 1922

Address Researched	Address Not Identified in Research Source
822 FULTON	2012, 2007, 2002, 1996, 1990, 1986, 1980, 1975, 1970, 1965, 1962, 1958, 1952, 1947, 1922
822 FULTON ST	2012, 2007, 1996, 1975, 1970, 1965, 1962, 1958, 1952, 1947, 1942, 1937, 1932, 1927, 1922
822 VAN NESS	2012, 2007, 2002, 1996, 1990, 1986, 1980, 1975, 1970, 1965, 1962, 1958, 1952, 1947, 1942, 1937, 1932, 1927
822 VAN NESS AVE	2012, 2007, 2002, 1996, 1986, 1980, 1975, 1970, 1965, 1962, 1958, 1952, 1947, 1942, 1937, 1932, 1922
823 FULTON	2012, 2007, 2002, 1996, 1990, 1986, 1980, 1975, 1970, 1965, 1922
823 FULTON ST	2012, 2007, 2002, 1996, 1990, 1986, 1980, 1975, 1970, 1962, 1958, 1952, 1947, 1942, 1937, 1932, 1927, 1922
823 VAN NESS	2012, 2007, 2002, 1996, 1990, 1986, 1980, 1975, 1970, 1965, 1962, 1958, 1952, 1947, 1942, 1937, 1932, 1927
823 VAN NESS AVE	2012, 2007, 2002, 1996, 1986, 1980, 1975, 1970, 1965, 1962, 1958, 1922
824 FULTON	2012, 2007, 2002, 1996, 1990, 1986, 1980, 1975, 1970, 1965, 1962, 1958, 1952, 1922
824 VAN NESS AVE	2012, 2007, 2002, 1996, 1986, 1980, 1975, 1970, 1965, 1962, 1958, 1952, 1947, 1942, 1937, 1932, 1927, 1922
825 FULTON	2012, 2007, 2002, 1996, 1990, 1986, 1980, 1975, 1970, 1965, 1962, 1958, 1952, 1947, 1942, 1937, 1922
825 FULTON ST	2012, 2007, 2002, 1996, 1990, 1986, 1980, 1975, 1970, 1962, 1958, 1952, 1947, 1942, 1937, 1932, 1927, 1922
825 VAN NESS AVE	2012, 2007, 2002, 1996, 1986, 1980, 1975, 1970, 1965, 1962, 1958, 1932, 1922
826 FULTON	2012, 2007, 2002, 1996, 1990, 1986, 1980, 1975, 1970, 1965, 1922
826 FULTON ST	2012, 2007, 2002, 1996, 1990, 1986, 1980, 1975, 1970, 1962, 1958, 1952, 1947, 1942, 1937, 1932, 1927, 1922
826 VAN NESS AVE	2012, 2007, 2002, 1996, 1986, 1980, 1975, 1970, 1965, 1962, 1922
827 FULTON	2012, 2007, 2002, 1996, 1990, 1986, 1980, 1975, 1970, 1965, 1922
827 FULTON ST	2012, 2007, 2002, 1996, 1990, 1986, 1980, 1975, 1970, 1962, 1958, 1952, 1947, 1942, 1937, 1932, 1927, 1922
827 VAN NESS	2012, 2007, 2002, 1996, 1990, 1986, 1980, 1975, 1970, 1965, 1962, 1958, 1952, 1947, 1942, 1937, 1932, 1927
827 VAN NESS AVE	2012, 2007, 2002, 1996, 1986, 1980, 1975, 1970, 1922
828 FULTON	2012, 2007, 2002, 1996, 1990, 1986, 1980, 1975, 1970, 1965, 1962, 1958, 1952, 1947, 1922
828 VAN NESS AVE	2012, 2007, 2002, 1996, 1986, 1980, 1975, 1970, 1965, 1962, 1958, 1952, 1947, 1942, 1937, 1932, 1927, 1922
829 VAN NESS AVE	2012, 2007, 2002, 1996, 1986, 1980, 1975, 1970, 1965, 1962, 1958, 1952, 1947, 1942, 1937, 1932, 1927, 1922
830 FULTON	2012, 2007, 2002, 1996, 1990, 1986, 1980, 1975, 1970, 1965, 1952, 1947, 1942, 1937, 1932, 1927, 1922
830 VAN NESS AVE	2012, 2007, 1922
831 FULTON	2012, 2007, 2002, 1996, 1990, 1986, 1980, 1975, 1970, 1965, 1962, 1932, 1927, 1922
831 VAN NESS AVE	2012, 2007, 1965, 1962, 1958, 1952, 1947, 1942, 1937, 1932, 1927, 1922
831 VAN NESS AVE	2002, 1996, 1990, 1986, 1980, 1975, 1970, 1965, 1962, 1958, 1952, 1947, 1942, 1937, 1932, 1927, 1922
834 VAN NESS AVE	2012, 2007, 2002, 1996, 1990, 1986, 1980, 1975, 1970, 1965, 1962, 1937, 1922
835 FULTON	2012, 2007, 2002, 1996, 1990, 1986, 1980, 1975, 1970, 1965, 1922

Address Researched	Address Not Identified in Research Source
835 FULTON MALL	2012, 2002, 1996, 1990, 1986, 1980, 1975, 1970, 1965, 1962, 1958, 1952, 1947, 1942, 1937, 1932, 1927, 1922
835 FULTON ST	2012, 2007, 2002, 1996, 1962, 1958, 1952, 1947, 1942, 1937, 1932, 1927, 1922
835 VAN NESS AVE	2012, 2007, 2002, 1996, 1990, 1986, 1980, 1975, 1970, 1965, 1962, 1922
836 VAN NESS AVE	2012, 2007, 2002, 1996, 1990, 1986, 1980, 1975, 1970, 1965, 1932, 1927, 1922
837 FULTON	2012, 2007, 2002, 1996, 1990, 1986, 1980, 1975, 1970, 1965, 1922
837 FULTON ST	2012, 2007, 2002, 1996, 1990, 1986, 1980, 1970, 1962, 1958, 1952, 1947, 1942, 1937, 1932, 1927, 1922
838 VAN NESS AVE	2012, 2007, 2002, 1996, 1990, 1986, 1980, 1975, 1970, 1965, 1962, 1958, 1922
839 FULTON	2012, 2007, 2002, 1996, 1990, 1986, 1980, 1975, 1970, 1965, 1962, 1958, 1952, 1947, 1942, 1937, 1922
840 VAN NESS AVE	2012, 2007, 2002, 1996, 1990, 1986, 1980, 1975, 1970, 1965, 1958, 1952, 1947, 1942, 1937, 1932, 1927, 1922
841 VAN NESS AVE	2012, 2007, 2002, 1922
842 VAN NESS AVE	2012, 2007, 2002, 1996, 1990, 1986, 1980, 1975, 1970, 1965, 1932, 1927, 1922
843 FULTON	2012, 2007, 2002, 1996, 1990, 1986, 1980, 1975, 1970, 1965, 1922
843 FULTON ST	2012, 2007, 2002, 1996, 1990, 1986, 1980, 1975, 1970, 1962, 1958, 1952, 1947, 1942, 1937, 1932, 1927, 1922
843 VAN NESS AVE	2012, 2007, 2002, 1996, 1970, 1937, 1927, 1922
844 VAN NESS AVE	2012, 2007, 2002, 1996, 1932, 1922
845 FULTON MALL	2007, 2002, 1996, 1990, 1986, 1980, 1975, 1970, 1965, 1962, 1958, 1952, 1947, 1942, 1937, 1932, 1927, 1922
845 FULTON MALL	2007, 2002, 1996, 1990, 1986, 1980, 1975, 1970, 1965, 1962, 1958, 1952, 1947, 1942, 1937, 1932, 1927, 1922
845 FULTON MALL	2012, 2007, 2002, 1996, 1975, 1970, 1965, 1962, 1958, 1952, 1947, 1942, 1937, 1932, 1927, 1922
845 FULTON ST	2012, 2007, 2002, 1996, 1975, 1970, 1965, 1962, 1958, 1952, 1947, 1942, 1937, 1932, 1927, 1922
845 VAN NESS AVE	2012, 2007, 1922
845 VAN NESS AVE	2002, 1996, 1990, 1986, 1980, 1975, 1970, 1965, 1962, 1958, 1952, 1947, 1942, 1937, 1932, 1927, 1922
846 VAN NESS AVE	2012, 2007, 2002, 1996, 1932, 1927, 1922
849 FULTON	2012, 2007, 2002, 1996, 1990, 1986, 1980, 1975, 1970, 1965, 1947, 1922
849 FULTON ST	2012, 2007, 2002, 1996, 1990, 1986, 1980, 1975, 1970, 1962, 1958, 1952, 1947, 1942, 1937, 1932, 1927, 1922
851 FULTON	2012, 2007, 2002, 1996, 1990, 1986, 1980, 1975, 1970, 1965, 1962, 1958, 1952, 1947, 1942, 1932, 1922
851 FULTON ST	2012, 2007, 2002, 1996, 1990, 1986, 1975, 1970, 1965, 1962, 1958, 1952, 1947, 1942, 1937, 1932, 1927, 1922
851 VAN NESS AVE	2012, 2007, 1980, 1947, 1942, 1937, 1932, 1927, 1922
851 VAN NESS AVE	2002, 1996, 1990, 1986, 1980, 1975, 1970, 1965, 1962, 1958, 1952, 1947, 1942, 1937, 1932, 1927, 1922
853 FULTON	2012, 2007, 2002, 1996, 1990, 1986, 1980, 1975, 1970, 1965, 1962, 1922
853 VAN NESS AVE	2012, 2007, 1990, 1922
853 VAN NESS AVE	2012, 2002, 1996, 1990, 1986, 1980, 1975, 1970, 1965, 1962, 1958, 1952, 1947, 1942, 1937, 1932, 1927, 1922

Address Researched	Address Not Identified in Research Source
854 VAN NESS	2012, 2007, 2002, 1996, 1990, 1986, 1980, 1975, 1970, 1965, 1962, 1958, 1952, 1947, 1942, 1937, 1932, 1927
854 VAN NESS AVE	2012, 2007, 2002, 1996, 1990, 1986, 1980, 1975, 1970, 1965, 1962, 1958, 1952, 1947, 1942, 1937, 1927, 1922
855 FULTON	2012, 2007, 2002, 1996, 1990, 1986, 1980, 1975, 1970, 1965, 1962, 1958, 1952, 1947, 1942, 1937, 1922
855 FULTON ST	2012, 2007, 2002, 1996, 1970, 1965, 1962, 1958, 1952, 1947, 1942, 1937, 1932, 1927, 1922
857 FULTON	2012, 2007, 2002, 1996, 1990, 1986, 1980, 1975, 1970, 1965, 1962, 1927, 1922
857 VAN NESS AVE	2012, 2007, 2002, 1996, 1990, 1986, 1980, 1975, 1970, 1965, 1958, 1952, 1922
860 FULTON	2012, 2007, 2002, 1996, 1990, 1986, 1980, 1975, 1970, 1965, 1922
860 FULTON MALL	2002, 1996, 1990, 1986, 1980, 1975, 1970, 1965, 1962, 1958, 1952, 1947, 1942, 1937, 1932, 1927, 1922
860 FULTON MALL	2002, 1996, 1990, 1986, 1980, 1975, 1970, 1965, 1962, 1958, 1952, 1947, 1942, 1937, 1932, 1927, 1922
860 FULTON MALL	2012, 2007, 2002, 1996, 1922
860 FULTON ST	2012, 2007, 2002, 1996, 1962, 1958, 1952, 1947, 1942, 1937, 1932, 1927, 1922
862 VAN NESS AVE	2012, 2007, 2002, 1996, 1990, 1986, 1932, 1922
863 VAN NESS AVE	2012, 2007, 2002, 1996, 1986, 1980, 1975, 1970, 1965, 1962, 1958, 1952, 1947, 1942, 1937, 1932, 1927, 1922
865 FULTON ST	2012, 2007, 2002, 1996, 1970, 1965, 1962, 1958, 1952, 1947, 1942, 1937, 1932, 1927, 1922
875 FULTON ST	2012, 2007, 2002, 1996, 1970, 1965, 1962, 1958, 1952, 1947, 1942, 1937, 1932, 1927, 1922
887 FULTON	2012, 2007, 2002, 1996, 1990, 1986, 1980, 1975, 1970, 1965, 1958, 1952, 1947, 1942, 1937, 1932, 1927, 1922
887 FULTON ST	2012, 2007, 2002, 1996, 1962, 1958, 1952, 1947, 1942, 1937, 1932, 1927, 1922
890 FULTON ST	2012, 2007, 2002, 1996, 1990, 1986, 1980, 1975, 1970, 1965, 1962, 1958, 1952, 1947, 1942, 1937, 1927, 1922
900 FULTON ST	2012, 2007, 2002, 1996, 1986, 1980, 1975, 1970, 1965, 1962, 1958, 1952, 1947, 1942, 1937, 1932, 1927, 1922
900 VAN NESS AVE	2012, 2007, 2002, 1996, 1990, 1986, 1980, 1975, 1970, 1965, 1962, 1958, 1952, 1922
901 FULTON	2012, 2007, 2002, 1996, 1990, 1986, 1980, 1975, 1970, 1965, 1952, 1947, 1922
901 FULTON ST	2012, 2007, 2002, 1996, 1990, 1962, 1958, 1952, 1947, 1942, 1937, 1932, 1927, 1922
901 VAN NESS AVE	2012, 2007, 1922
901 VAN NESS AVE	2002, 1996, 1990, 1986, 1980, 1975, 1970, 1965, 1962, 1958, 1952, 1947, 1942, 1937, 1932, 1927, 1922
902 FULTON	2012, 2007, 2002, 1996, 1990, 1986, 1980, 1975, 1970, 1965, 1922
902 FULTON MALL	2002, 1996, 1990, 1986, 1980, 1975, 1970, 1965, 1962, 1958, 1952, 1947, 1942, 1937, 1932, 1927, 1922
902 FULTON ST	2012, 2007, 2002, 1996, 1962, 1958, 1952, 1947, 1942, 1937, 1932, 1927, 1922
903 FULTON	2012, 2007, 2002, 1996, 1990, 1986, 1980, 1975, 1970, 1965, 1962, 1952, 1947, 1942, 1927, 1922
903 FULTON ST	2012, 2007, 2002, 1996, 1990, 1986, 1980, 1962, 1958, 1952, 1947, 1942, 1937, 1932, 1927, 1922
904 FULTON	2012, 2007, 2002, 1996, 1990, 1986, 1980, 1975, 1970, 1965, 1952, 1947, 1937, 1927, 1922

Address Researched	Address Not Identified in Research Source
904 FULTON ST	2012, 2007, 2002, 1996, 1990, 1986, 1962, 1958, 1952, 1947, 1942, 1937, 1932, 1927, 1922
904 VAN NESS AVE	2012, 2007, 2002, 1996, 1990, 1986, 1980, 1975, 1962, 1958, 1952, 1947, 1942, 1937, 1932, 1927, 1922
905 FULTON	2012, 2007, 2002, 1996, 1990, 1986, 1980, 1975, 1970, 1965, 1937, 1932, 1927, 1922
905 VAN NESS AVE	2012, 2007, 2002, 1996, 1990, 1986, 1980, 1975, 1970, 1965, 1962, 1958, 1952, 1947, 1942, 1932, 1922
906 FULTON	2012, 2007, 2002, 1996, 1990, 1986, 1980, 1975, 1970, 1965, 1932, 1922
906 FULTON ST	2012, 2007, 2002, 1996, 1990, 1986, 1980, 1965, 1962, 1958, 1952, 1947, 1942, 1937, 1932, 1927, 1922
906 VAN NESS AVE	2012, 2007, 2002, 1996, 1947, 1942, 1937, 1932, 1927, 1922
907 FULTON	2012, 2007, 2002, 1996, 1990, 1986, 1980, 1975, 1970, 1965, 1952, 1947, 1922
907 FULTON ST	2012, 2007, 2002, 1996, 1990, 1986, 1980, 1962, 1958, 1952, 1947, 1942, 1937, 1932, 1927, 1922
907 VAN NESS AVE	2012, 2007, 2002, 1922
908 FULTON	2012, 2007, 2002, 1996, 1990, 1986, 1980, 1975, 1970, 1965, 1962, 1958, 1952, 1947, 1922
908 FULTON ST	2012, 2007, 2002, 1996, 1990, 1986, 1962, 1958, 1952, 1947, 1942, 1937, 1932, 1927, 1922
909 FULTON	2012, 2007, 2002, 1996, 1990, 1986, 1980, 1975, 1970, 1965, 1932, 1922
909 FULTON MALL	2002, 1996, 1990, 1986, 1980, 1975, 1970, 1965, 1962, 1958, 1952, 1947, 1942, 1937, 1932, 1927, 1922
909 FULTON ST	2012, 2007, 2002, 1996, 1962, 1958, 1952, 1947, 1942, 1937, 1932, 1927, 1922
909 VAN NESS AVE	2012, 2007, 1922
909 VAN NESS AVE	2002, 1996, 1990, 1986, 1980, 1975, 1970, 1965, 1962, 1958, 1952, 1947, 1942, 1937, 1932, 1927, 1922
910 FULTON	2012, 2007, 2002, 1996, 1990, 1986, 1980, 1975, 1970, 1965, 1937, 1922
910 FULTON ST	2012, 2007, 2002, 1996, 1990, 1962, 1958, 1952, 1947, 1942, 1937, 1932, 1927, 1922
911 FULTON	2012, 2007, 2002, 1996, 1990, 1986, 1980, 1975, 1970, 1965, 1962, 1958, 1952, 1947, 1942, 1932, 1927, 1922
911 VAN NESS AVE	2012, 2007, 2002, 1996, 1958, 1922
912 FULTON	2012, 2007, 2002, 1996, 1990, 1986, 1980, 1975, 1970, 1965, 1952, 1947, 1927, 1922
912 FULTON ST	2012, 2007, 2002, 1996, 1990, 1986, 1970, 1965, 1962, 1958, 1952, 1947, 1942, 1937, 1932, 1927, 1922
912 VAN NESS	2012, 2007, 2002, 1996, 1990, 1986, 1980, 1975, 1970, 1965, 1962, 1958, 1952, 1947, 1942, 1937, 1932, 1927
912 VAN NESS AVE	2012, 2007, 2002, 1996, 1990, 1986, 1922
913 FULTON	2012, 2007, 2002, 1996, 1990, 1986, 1980, 1975, 1970, 1965, 1962, 1952, 1922
913 FULTON MALL	2007, 2002, 1996, 1990, 1986, 1980, 1975, 1970, 1965, 1962, 1958, 1952, 1947, 1942, 1937, 1932, 1927, 1922
913 FULTON ST	2012, 2007, 2002, 1996, 1962, 1958, 1952, 1947, 1942, 1937, 1932, 1927, 1922
914 FULTON	2012, 2007, 2002, 1996, 1990, 1986, 1980, 1975, 1970, 1965, 1958, 1952, 1947, 1942, 1932, 1927, 1922
914 FULTON ST	2012, 2007, 2002, 1996, 1990, 1986, 1980, 1970, 1965, 1962, 1958, 1952, 1947, 1942, 1937, 1932, 1927, 1922

Address Researched	Address Not Identified in Research Source
915 FULTON	2012, 2007, 2002, 1996, 1990, 1986, 1980, 1975, 1970, 1965, 1922
915 FULTON ST	2012, 2007, 2002, 1996, 1990, 1975, 1962, 1958, 1952, 1947, 1942, 1937, 1932, 1927, 1922
915 VAN NESS AVE	2012, 2007, 1990, 1922
915 VAN NESS AVE	2002, 1996, 1990, 1986, 1980, 1975, 1970, 1965, 1962, 1958, 1952, 1947, 1942, 1937, 1932, 1927, 1922
916 FULTON	2012, 2007, 2002, 1996, 1990, 1986, 1980, 1975, 1970, 1965, 1952, 1947, 1922
916 FULTON ST	2012, 2007, 2002, 1996, 1990, 1986, 1980, 1965, 1962, 1958, 1952, 1947, 1942, 1937, 1932, 1927, 1922
916 VAN NESS AVE	2012, 2007, 2002, 1996, 1986, 1980, 1975, 1970, 1965, 1962, 1958, 1952, 1947, 1942, 1937, 1932, 1927, 1922
917 FULTON	2012, 2007, 2002, 1996, 1990, 1986, 1980, 1975, 1970, 1965, 1947, 1932, 1927, 1922
917 FULTON MALL	2007, 2002, 1996, 1990, 1986, 1980, 1975, 1970, 1965, 1962, 1958, 1952, 1947, 1942, 1937, 1932, 1927, 1922
917 FULTON ST	2012, 2007, 2002, 1996, 1962, 1958, 1952, 1947, 1942, 1937, 1932, 1927, 1922
917 VAN NESS AVE	2012, 2007, 2002, 1996, 1990, 1986, 1980, 1975, 1970, 1965, 1962, 1958, 1952, 1947, 1942, 1937, 1932, 1922
918 FULTON	2012, 2007, 2002, 1996, 1990, 1986, 1980, 1975, 1970, 1965, 1962, 1952, 1947, 1922
918 FULTON ST	2012, 2007, 2002, 1996, 1990, 1986, 1980, 1965, 1962, 1958, 1952, 1947, 1942, 1937, 1932, 1927, 1922
919 FULTON	2012, 2007, 2002, 1996, 1990, 1986, 1980, 1975, 1970, 1965, 1952, 1937, 1932, 1927, 1922
919 FULTON ST	2012, 2007, 2002, 1996, 1990, 1986, 1975, 1970, 1962, 1958, 1952, 1947, 1942, 1937, 1932, 1927, 1922
919 VAN NESS AVE	2012, 2007, 2002, 1996, 1990, 1986, 1980, 1975, 1927, 1922
920 FULTON	2012, 2007, 2002, 1996, 1990, 1986, 1980, 1975, 1970, 1965, 1962, 1958, 1952, 1947, 1922
920 FULTON ST	2012, 2007, 2002, 1996, 1990, 1986, 1980, 1975, 1962, 1958, 1952, 1947, 1942, 1937, 1932, 1927, 1922
920 VAN NESS AVE	2012, 2007, 2002, 1996, 1990, 1986, 1980, 1975, 1970, 1965, 1962, 1958, 1952, 1947, 1927, 1922
921 FULTON	2012, 2007, 2002, 1996, 1990, 1986, 1980, 1975, 1970, 1965, 1922
921 FULTON ST	2012, 2007, 2002, 1996, 1962, 1958, 1952, 1947, 1942, 1937, 1932, 1927, 1922
921 VAN NESS AVE	2012, 2007, 2002, 1996, 1990, 1986, 1980, 1975, 1922
922 FULTON	2012, 2007, 2002, 1996, 1990, 1986, 1980, 1975, 1970, 1965, 1952, 1947, 1932, 1922
922 FULTON ST	2012, 2007, 2002, 1996, 1990, 1986, 1980, 1975, 1962, 1958, 1952, 1947, 1942, 1937, 1932, 1927, 1922
922 VAN NESS AVE	2012, 2007, 1942, 1937, 1932, 1927, 1922
922 VAN NESS AVE	2002, 1996, 1990, 1986, 1980, 1975, 1970, 1965, 1962, 1958, 1952, 1947, 1942, 1937, 1932, 1927, 1922
923 VAN NESS AVE	2002, 1996, 1990, 1986, 1980, 1975, 1970, 1965, 1962, 1958, 1952, 1947, 1942, 1937, 1932, 1927, 1922
924 FULTON	2012, 2007, 2002, 1996, 1990, 1986, 1980, 1975, 1970, 1965, 1962, 1958, 1952, 1947, 1942, 1937, 1922
925 FULTON	2012, 2007, 2002, 1996, 1990, 1986, 1980, 1975, 1970, 1965, 1962, 1958, 1952, 1942, 1937, 1927, 1922

Address Researched	Address Not Identified in Research Source
925 VAN NESS	2012, 2007, 2002, 1996, 1990, 1986, 1980, 1975, 1970, 1965, 1962, 1958, 1952, 1947, 1942, 1937, 1932, 1927
925 VAN NESS AVE	2012, 2007, 2002, 1996, 1990, 1986, 1980, 1962, 1958, 1952, 1947, 1942, 1937, 1922
926 FULTON	2012, 2007, 2002, 1996, 1990, 1986, 1980, 1975, 1970, 1965, 1942, 1937, 1932, 1922
926 FULTON MALL	2002, 1996, 1990, 1986, 1980, 1975, 1970, 1965, 1962, 1958, 1952, 1947, 1942, 1937, 1932, 1927, 1922
926 FULTON ST	2012, 2007, 2002, 1996, 1965, 1962, 1958, 1952, 1947, 1942, 1937, 1932, 1927, 1922
926 VAN NESS AVE	2012, 2007, 2002, 1996, 1990, 1986, 1980, 1975, 1970, 1962, 1958, 1952, 1947, 1942, 1937, 1922
927 FULTON	2012, 2007, 2002, 1996, 1990, 1986, 1980, 1975, 1970, 1965, 1922
927 FULTON ST	2012, 2007, 2002, 1996, 1962, 1958, 1952, 1947, 1942, 1937, 1932, 1927, 1922
927 VAN NESS AVE	2012, 2007, 2002, 1996, 1990, 1986, 1980, 1975, 1970, 1965, 1932, 1927, 1922
929 VAN NESS AVE	2007, 2002, 1996, 1990, 1986, 1980, 1975, 1970, 1965, 1962, 1958, 1952, 1947, 1942, 1937, 1932, 1927, 1922
930 FULTON	2012, 2007, 2002, 1996, 1990, 1986, 1980, 1975, 1970, 1965, 1962, 1958, 1952, 1947, 1937, 1932, 1927, 1922
930 VAN NESS AVE	2012, 2007, 2002, 1996, 1990, 1986, 1980, 1975, 1970, 1965, 1922
931 FULTON	2012, 2007, 2002, 1996, 1990, 1986, 1980, 1975, 1970, 1965, 1922
931 FULTON MALL	2002, 1996, 1990, 1986, 1980, 1975, 1970, 1965, 1962, 1958, 1952, 1947, 1942, 1937, 1932, 1927, 1922
931 FULTON ST	2012, 2007, 2002, 1996, 1962, 1958, 1952, 1947, 1942, 1937, 1932, 1927, 1922
931 VAN NESS AVE	2012, 2007, 2002, 1996, 1986, 1980, 1975, 1970, 1965, 1922
932 FULTON	2012, 2007, 2002, 1996, 1990, 1986, 1980, 1975, 1970, 1965, 1922
932 FULTON MALL	2002, 1996, 1990, 1986, 1980, 1975, 1970, 1965, 1962, 1958, 1952, 1947, 1942, 1937, 1932, 1927, 1922
932 FULTON ST	2012, 2007, 2002, 1996, 1962, 1958, 1952, 1947, 1942, 1937, 1932, 1927, 1922
932 VAN NESS AVE	2012, 2007, 2002, 1996, 1990, 1986, 1980, 1975, 1970, 1962, 1922
933 FULTON	2012, 2007, 2002, 1996, 1990, 1986, 1980, 1975, 1970, 1965, 1958, 1922
933 FULTON MALL	2002, 1996, 1990, 1986, 1980, 1975, 1970, 1965, 1962, 1958, 1952, 1947, 1942, 1937, 1932, 1927, 1922
933 FULTON ST	2012, 2007, 2002, 1996, 1980, 1975, 1962, 1958, 1952, 1947, 1942, 1937, 1932, 1927, 1922
933 VAN NESS AVE	2012, 2007, 1922
935 FULTON	2012, 2007, 2002, 1996, 1990, 1986, 1980, 1975, 1970, 1965, 1922
935 FULTON ST	2012, 2007, 2002, 1996, 1990, 1986, 1962, 1958, 1952, 1947, 1942, 1937, 1932, 1927, 1922
935 VAN NESS AVE	2012, 2007, 2002, 1996, 1990, 1986, 1980, 1975, 1970, 1965, 1947, 1922
936 VAN NESS AVE	2012, 2007, 2002, 1996, 1986, 1980, 1975, 1970, 1965, 1962, 1958, 1952, 1947, 1942, 1937, 1932, 1927, 1922
938 FULTON	2012, 2007, 2002, 1996, 1990, 1986, 1980, 1975, 1970, 1965, 1942, 1937, 1932, 1927, 1922
938 FULTON MALL	2002, 1996, 1990, 1986, 1980, 1975, 1970, 1965, 1962, 1958, 1952, 1947, 1942, 1937, 1932, 1927, 1922
938 FULTON ST	2012, 2007, 2002, 1996, 1962, 1958, 1952, 1947, 1942, 1937, 1932, 1927, 1922

Address Researched	Address Not Identified in Research Source
939 FULTON ST	2012, 2007, 2002, 1996, 1986, 1980, 1975, 1970, 1965, 1962, 1958, 1952, 1947, 1942, 1937, 1932, 1927, 1922
939 VAN NESS AVE	2012, 2007, 2002, 1996, 1990, 1986, 1980, 1975, 1970, 1965, 1962, 1958, 1952, 1947, 1942, 1937, 1922
940 FULTON	2012, 2007, 2002, 1996, 1990, 1986, 1980, 1975, 1970, 1965, 1952, 1947, 1942, 1937, 1932, 1927, 1922
942 FULTON	2012, 2007, 2002, 1996, 1990, 1986, 1980, 1975, 1970, 1965, 1962, 1958, 1952, 1947, 1942, 1937, 1927, 1922
944 FULTON MALL	2007, 2002, 1996, 1990, 1986, 1980, 1975, 1970, 1965, 1962, 1958, 1952, 1947, 1942, 1937, 1932, 1927, 1922
944 FULTON ST	2012, 2007, 2002, 1996, 1986, 1980, 1975, 1970, 1965, 1962, 1958, 1952, 1947, 1942, 1937, 1932, 1927, 1922
945 FULTON	2012, 2007, 2002, 1996, 1990, 1986, 1980, 1975, 1970, 1965, 1962, 1958, 1952, 1947, 1942, 1937, 1927, 1922
950 FULTON MALL	2002, 1996, 1990, 1986, 1980, 1975, 1970, 1965, 1962, 1958, 1952, 1947, 1942, 1937, 1932, 1927, 1922
959 FULTON	2012, 2007, 2002, 1996, 1990, 1986, 1980, 1975, 1970, 1965, 1932, 1927, 1922
959 FULTON ST	2012, 2007, 2002, 1996, 1962, 1958, 1952, 1947, 1942, 1937, 1932, 1927, 1922
960 FULTON	2012, 2007, 2002, 1996, 1990, 1986, 1980, 1975, 1970, 1965, 1937, 1932, 1927, 1922
966 FULTON MALL	2002, 1996, 1990, 1986, 1980, 1975, 1970, 1965, 1962, 1958, 1952, 1947, 1942, 1937, 1932, 1927, 1922
966 FULTON ST	2012, 2007, 2002, 1996, 1962, 1958, 1952, 1947, 1942, 1937, 1932, 1927, 1922

APPENDIX H RESUMES OF ENVIRONMENTAL PROFESSIONALS



Frank L. Gegunde, PG

Senior Geologist

Overview

Mr. Gegunde is a licensed Professional Geologist. He has extensive experience in conducting all aspects of Phase I and Phase II environmental site assessments (ESAs) and is certified by the State of California as an environmental professional as defined in ASTM Standard E 1527-05, Appendix X2 pursuant to 40 CFR10 Part 312, Standards and Practices for All Appropriate Inquiries; Final Rule.

Mr. Gegunde also has a thorough knowledge of soil boring and sampling techniques including continuous coring, split-spoon sampling, cone penetrometer testing technology (CPT) and GeoprobeTM direct push apparatus and in conducting bedrock fracture analysis using state-of-the-art field methods and RockWareTM stereonet software. He is well versed in monitoring well and piezometer installation methods as well as groundwater sampling and well monitoring procedures. Mr. Gegunde is proficient in the use of field-testing equipment including Hydac, YSI, Rae, and Horiba multiple parameter meters, photoionization hydrocarbon detection equipment, Explosimeters, PetroFLAGTM field hydrocarbon detection tests, and MiniTrollTM water monitoring data logger with Win-Situ or similar software. Mr. Gegunde also has conducted numerous active soil gas investigations as well as passive soil gas investigations using GoreSorberTM technology to isolate "hotspots" of contamination for further subsurface investigation.

Mr. Gegunde is an experienced Project Manager and brings organizational and supervisory skills to URS from 27 years in the dairy and transportation industries.

Project Specific Experience

Deputy Project Manager; USEPA Brownfields Assessment Grant to the Successor Agency to the Redevelopment Agency of the City of Fresno, California; 2013, Cost: \$278K. The purpose of the grant is to assess publically-owned properties via Phase I and Phase II ESAs that are potentially impacted by hazardous substances and/or petroleum and encourage the reuse of contaminated property for redevelopment in specific sites within the city of Fresno, California. The data from the environmental site assessments provided through this EPA grant will be used to compile an inventory of sites and their brownfield status (level of contamination). This information will help determine the redevelopment potential of each site and identify any necessary remediation.

Field Task Manager and Team Task Leader, California High Speed Rail Authority, Fresno, CA, Joint Venture IWA, 2010-Present, Cost: \$125K. As part of a larger effort to complete the Project-level Environmental Impact Reports (EIRs), Mr. Gegunde managed a team that successfully completed the Hazardous Materials and Waste Baseline Assessment task for the Fresno to Bakersfield Section of the proposed

Areas of Expertise

- Environmental Site Assessments
- Environmental Due Diligence
- Environmental Geology
- Landfill Investigations
- Groundwater Resources
- Soil and Groundwater Remediation
- Project Management
- Project Health and Safety Coordination

Years of Experience

With URS: 6 Years With Other Firms: 6 Years

Education

BS/Geology/2000/California State University, Fresno

Registration/Certification

2005/Professional Geologist/ CA/#7998/Exp. 06/30/15

2011/URS Certified Project Manager



California High Speed Train project. The team also successfully completed the Hazardous Materials and Waste Technical Evaluations (Impacts) Report for the Fresno to Bakersfield Section, which was integrated into EIR/EIS document. Mr. Gegunde is also serving in the same capacity as Field Task Manager and Team Task Leader for the Bakersfield to Palmdale Section of the proposed California High Speed Train project.

Technical Reviewer, District 4, United States Highway 101 (U.S. 101) Express Lanes Project, (District 4-SCL US 101-PM 25.3 to 28.6 EA 04-4A790K), California Department of Transportation, Intraoffice IWA, 2011, Cost: \$7K. Mr. Gegunde provided technical review of the Hazardous Materials and Wastes sections for the Initial Site Assessment (ISA) conducted by URS for the United State Highway 101 (U.S. 101) Express Lanes Project. The project includes the proposed conversion of 40 miles of existing high-occupancy vehicle (HOV) lanes along U.S. 101 to express lanes (also known as High Occupancy Toll [HOT] lanes). The project, located in Santa Clara County, would include the construction of express lanes on northbound and southbound US 101 from Dunne Avenue in Morgan Hill to Embarcadero Boulevard in Palo Alto. The purpose of this ISA was to identify sites that have the potential to affect the proposed project with hazardous materials or waste from current or historical environmental conditions. The format and content of the ISA followed Appendix DD, Preparation Guidelines for ISA Checklist for Hazardous Waste, of the Caltrans Project Development Procedures Manual.

Project Manager, Former Etcheverry Market UST Site, Madera, CA, Environmental Services T&M, 2011-Present, Cost: \$156K. The Former Etcheverry Mkt site, currently Farmer's Market, is an active grocery store and retail gasoline station located in Madera, Madera County. The soil and shallow groundwater beneath the station has been impacted by gasoline that leaked from the station's piping (since replaced with modern, double-wall equipment). URS has characterized the contaminant plume and implemented an interim remediation program utilizing high-vacuum extraction to remove soil vapor (SVE). The lead oversight agency is the California Regional Water Quality Control Board – Central Valley Region. The work is being financed by the California UST Cleanup Fund.

Project Manager and Field Task Manager, Firebaugh Mini Mart UST Site, Firebaugh, CA, Firebaugh Minimart, Environmental Services T&M, 2010-Present, Cost: \$1.3M. Firebaugh Mini Mart is an active retail gasoline station located in Firebaugh, Fresno County. The soil and shallow groundwater beneath the station has been impacted by gasoline that leaked from the station's underground storage tanks and piping (since replaced with modern, double-wall equipment). Significant free-phase, floating product was present over a limited area. URS has characterized the contaminant plume and implemented an interim remediation program utilizing high-vacuum, dual phase extraction to remove the floating product. A long-term remediation system utilizing in-



situ ozone and hydrogen peroxide injection has been installed to complete site remediation. This system includes eight dual-completion injection wells and a vapor recovery trench to prevent fugitive ozone from impacting the site's dispenser island. The lead oversight agency is the California Regional Water Quality Control Board – Central Valley Region. The work is being financed by the California UST Cleanup Fund.

Project Manager and Field Task Manager, Rhodes Inc. UST Site, Reedley, CA, Client, Type of Contract, 2010-Present, Cost: \$950K. The Rhodes Inc. site is an active retail gasoline card lock station located in Reedley, Fresno County. The soil and shallow groundwater beneath the station has been impacted by gasoline that leaked from the station's piping (since replaced with modern, double-wall equipment). Significant freephase, floating product was present over a limited area. URS has characterized the contaminant plume and implemented an interim remediation program utilizing high-vacuum, dual phase extraction to remove soil vapor and floating product. The lead oversight agency is the California Regional Water Quality Control Board – Central Valley Region. The work is being financed by the California UST Cleanup Fund.

Field Task Manager, Gill Ranch Storage Facility, Gas Leak Detection Monitoring, Madera County, CA, Gill Ranch Storage, LLC, Environmental Services T&M, 2010-Present, Cost: \$80K. The Gill Ranch Storage Facility project utilizes the 5,020-acre Gill Ranch depleted gas field to store natural gas transported through a new 30-inch natural gas pipeline connecting with the Pacific Gas and Electric Company's high pressure backbone system near the Interstate-5 corridor. The objective of the Leak Detection monitoring is to assess the level of natural gas near the ground surface, if any, during storage injection operations. Monitoring is performed using soil gas monitoring wells and temporary probes for comparison with the Baseline Leak Detection monitoring results in order to satisfy project and California Public Utilities Commission (CPUC) data requirements for monitoring any soil gas underlying the gas storage facility. Sampling is conducted pursuant to the Gill Ranch Storage Facility Gas Monitoring Plan and in accordance with the current Department of Toxic Substances Control (DTSC) Advisory -Active Soil Gas Investigations that incorporates the Regional Water Quality Control Board, Los Angeles Region (LARWQCB) Interim Guidance for Active Soil Gas Investigation.

Project Manager and Field Task Manager, Merced Airport Hazardous Waste Site, Merced, CA, City of Merced, Environmental Services T&M, 2009-2011, Cost: \$56K. The Site incorporates a former hangar for light aircraft and a fire department practice facility.

Senior Geologist and Field Task Manager, Project Name, McKittrick, CA, Confidential Client, Intra-office IWA, 2008-2009, Cost: Confidential. Provided observation and documentation for Health and Safety and Environmental Sensitivity aspects of the completion of a deep sandstone formation Class I Non-Hazardous Waste Injection Well. The well was authorized to inject into the Olig sand zone of the Reef



Ridge Formation for the purpose of disposal of industrial nonhazardous wastewater fluids. These fluids consist primarily of cooling tower blowdown from a power plant cooling process, but also include boiler and evaporative cooler blowdown, wash water, filter backwash, equipment drains, and storm water from equipment containment.

Project Manager, Phase I Environmental Site Assessments, Kern, Tulare, Fresno, Stanislaus, Los Angeles, Orange, Santa Barbara, San Bernardino, Sutter, Nevada, El Dorado, Tehama, Shasta, Inyo, and Lake Counties, CA, Confidential Client, Environmental Services T&M, 2008-2012, \$26K to \$32K: Conducted Phase I environmental site assessments for a confidential client on properties in the counties of Counties California referenced above. The Phase I ESAs were conducted with an emphasis on satisfying requirements for transferring property custodianship of multiple professional buildings between county and state agencies.

Site Auditor, Limestone Mining and Cement Manufacturing, California, Confidential Client, Environmental Services T&M, 2009, Cost: \$25K. Environmental compliance audit and site assessment of this client's mining and manufacturing sites in California.

Senior Geologist, TDPI Pipeline Project, Bakersfield/Coalinga Area, CA, Chevron, Intra-office IWA, 2008, Cost: Unk. Conducted oversight and supervision of Phase II pipeline viability assessments of idled or inactive oilfield pipelines in conjunction with other Chevronsubcontracted firms. Activities included a rigorous health and safety oversight regimen. Investigation included pipeline location, intrusive activities to reveal pipelines, connection isolation, sampling pipeline wrap for asbestos, wall thickness measurements, soil sampling, pipeline cold taps, pipeline content sampling, air quality monitoring, and project field documentation including Global Positioning System (GPS) documentation.

Project Manager, Phase I Environmental Site Assessments, Fresno, CA, Merced, CA, and Stockton, CA, Confidential Client, Environmental Services T&M, 2008, \$6K to \$8K: Conducted Phase I environmental site assessments for a confidential client on properties in Fresno, Merced, and San Joaquin Counties, California. The Phase I ESAs were conducted with an emphasis on satisfying requirements for submission of applications for siting and construction of three natural gas-fired electrical power generation plants.

Senior Geologist, Heated-oil Pipeline Project, Coalinga Area, CA, Chevron, Intra-office IWA, 2007, Cost: Unk. Conducted boring activities for a portion of the San Ardo Heated-oil Pipeline geotechnical investigation in advance of pipeline construction. Duties involved geotechnical boring and field-testing within a larger effort to assess feasibility of construction of the pipeline across geologically complex and abrupt terrain including multiple faults and landslides. Investigation included directing the drilling subcontractor to advance borings ranging



from 30 to 60 feet below ground surface using Sonic drilling technology and HQ coring methodology, collection of continuous core samples, lithologic logging, and documentation of the investigation.

Senior Geologist, Retail Environmental Phase II Site Assessments, Los Angeles Area, CA, Shell, Intra-office IWA, 2007, Cost: Unk. Supervised field activities for a portion of the Inland Empire portfolio within a larger effort to conduct 94 Phase II ESAs in 90 days. Field tasks included responsibility for a two person team overseeing drilling at active retail stations and coordination with project management to meet project objectives and schedule. Investigation of each site included directing the drilling subcontractor to advance several hollow stem auger borings ranging from 30 to 50 feet below ground surface, collection of samples, lithologic logging, and documentation of the investigation.

Senior Geologist, Storm Water Conveyance System Cross Connection Survey, Naval Air Station Lemoore, CA, Department of the Navy, Intra-office IWA, 2007, Cost: Unk. Supervised field activities for the Illicit Connection Illicit Discharge (ICID) survey of selected storm water conveyance systems as necessary for National Pollutant Discharge Elimination System (NPDES) compliance for storm water management at NAVFAC SW facilities. Field survey methods included a review of all available as-built or best construction drawings, visual inspections, and where appropriate dye testing, smoke testing, closed circuit television inspection, and electromagnetic tracer survey. Results of the survey were documented in a comprehensive investigation report.

Senior Geologist, Powerhouse #3 Maintenance Yard, Big Creek Powerhouse #3, CA, Southern California Edison, Environmental Services T&M, 2006, Cost:\$12K. Supervised field activities including soil borings to assess the potential threat to groundwater posed by residual petroleum hydrocarbons in soil underlying SCE's former underground storage tanks (USTs) near Auberry, California. Findings from these activities were used in support of a request for no further action required determination (closure) of the Site.

Associate Geologist and Technical Manager, Operational Unit 1, Purity Oil Sales Superfund Site, Fresno, CA, Chevron Environmental Management Company, Environmental Services T&M, 2002–2006, Cost: \$1.1M Oversaw the design, installation, and implementation of low flow sampling systems using QED MicroPurge® bladder pumps in 25 on- and offsite monitoring wells. Mr. Gegunde oversaw quarterly groundwater monitoring, sampling, and reporting for the extensive monitoring well network in the chlorinated solventimpacted site. He oversaw operation and maintenance (O&M) of the groundwater extraction and treatment system including a three-vessel greensands filtration system and a high-volume VOC airstripper. Oversaw several phases of CPT and HydroPunch investigations at the site. Reported monthly progress and activities to the lead agencies including the US Environmental Protection Agency, the Regional Water Quality



Control Board, and the California Department of Toxic Substances Control.

Project Manager, Environmental Site Assessments (Phase I/II), San Joaquin Valley and Sacramento Valley Region, CA, Multiple Clients, Environmental Services Fixed Fee, 2000-2006, \$1.5K to \$10K: Conducted Phase I environmental site assessments for GE Capital - Business Asset Funding on properties throughout the San Joaquin Valley including Fresno, Kings, and San Joaquin Counties, California. Conducted Phase I environmental site assessments and Environmental Facility Entrance Assessments for a confidential client in the health services field on properties throughout the San Joaquin Valley including Fresno, Stanislaus, Placer, Sacramento, and San Joaquin Counties, California. Conducted Phase I and Phase II environmental site assessments for Pacific Gas & Electric Company in Kern, Madera, Merced and Stanislaus Counties, California. Conducted Phase I environmental site assessment for Chevron Pipe Line Company for portions of the Wait-Midway crude oil pipeline in Kern County, California.

Project Manager, Drinking Water Availability Studies, Fresno/Madera Counties, CA, Private Landowners, Environmental Services T&M, 2005–2006, \$5.9K to \$7.8K: Conducted groundwater availability investigations and potential yield analysis for drinking water sources in the foothill regions of Fresno County and Madera County, California. Investigations included local and regional aquifer surveys for groundwater use and groundwater conditions, and pumping tests for specific yield data for wells in compliance with regulatory mandates for such testing on drinking water sources.

Field Task Manager, Blue Hills Disposal Facility, Coalinga, CA, Fresno County Department of Public Works and Planning, Environmental Services T&M, 2005 – 2006, Cost: \$62K Supervised quarterly groundwater monitoring at the former agricultural chemicals container disposal facility in southwestern Fresno County. The California Department of Toxic Substances Control requires quarterly monitoring at the site due to elevated concentrations of constituents of concern including herbicides in groundwater underling the site. Also co-authored the revised Groundwater Monitoring Plan for the Site Corrective Action Plan.

Project Geologist and Field Task Manager, Goodyear Tire Service Centers, Multiple Locations, CA, Goodyear Tire and Rubber Company, Environmental Services Fixed Fee, 2004–2005, Cost:
\$25K. Performed soil boring and sampling at multiple Goodyear Service Centers in Fresno, Madera, Kings, Kern, Stanislaus, and Placer Counties. Borings were advanced inside the Center's service bays adjacent to hydraulic lifts and oil/water separators.

Project Geologist and Field Task Manager, Woodville Solid Wastes Landfill, Tulare, CA, Tulare County Resource Management



Agency, Environmental Services T&M, 2004–2005, Cost: Unk.

Oversight of the implementation and upgrade of Detection Monitoring Plans and Evaluation Monitoring Plans (California Code of Regulations Title 27) at the Woodville solid waste landfill in Tulare County, California.

Awards

2007/2nd Quarter 2007 Outstanding Achievement Award/URS Corporation

2000/Department of Geology Special Recognition Award/California State University, Fresno

Specialized Training

2000/OSHA 40-Hour HAZWOPER w/ subsequent 8-hour refreshers

2002/OSHA 8-Hour Hazardous Waste Site Supervisor

2005/RTBU (Chevron) Loss Prevention System

2006/URS Loss Prevention System (Chevron/Exxon Mobile)

2008/Westec - Contractor Safety Orientation (BKF Area Oilfields)

2006/SJVBU (Chevron) Business Partner Orientation

2009/e-Railsafe Rail Security Awareness Training

2009/BNSF Railroad Contractor Orientation and Safety Course

2010/URS Project Management Certification Training

Chronology

10/06-Present: URS Corporation, Fresno, CA

07/00-10/06: SECOR International Incorporated, Fresno, CA

Contact Information

URS Corporation 30 River Park Place West, Suite 180 Fresno, CA 93720 Tel: 559.256.1444 Direct: 559.256.1468 Fax: 559.256.1478 frank.gegunde@urs.com



Thomas A. Pender

Geologist

Overview

Thomas Pender has more than nine years experience in the areas of engineering geology, contaminant geology and hydrogeology. He has implemented complex workplans involving geotechnical, engineering and enviromental geology investigations, sampling of soil gas, soil, groundwater, stormwater and surface water. Mr. Pender also has experience providing task management and field support for these types of projects including training junior staff. He frequently prepares associated project health and safety plans, workplans and reports. He has experience overseeing the installation, operations and maintenance of various remediation systems. He has experience with well installation, well development, well rehabilitation, and numerous types of aquifer testing. He has extensive lithologic logging, geophysical logging and drilling oversight experience with many subsurface drilling methods, including sonic, rotary wash, reverse rotary wash, air rotary, rock core, hollow-stem auger, and direct push in borings with depths of up to 9,200 feet. He also is experienced with field oversight and confirmation testing for contaminated soil removal actions, site grading operations and air monitoring.e

Project Specific Experience Engineering Geology

Geologist, Urban and Non-Urban Geotechnical Levee Evaluations, Sacramento-San Joaquin River Delta, CA, California Department of Water Resources (DWR), T&M, 2006-2012, \$8.7M: Mr. Pender served as field geologist responsible for logging boreholes using cone penetrometer testing (CPT), mud rotary, hollow stem auger and sonic drilling technologies. Samples were collected using punch core and dry core systems as well as standard penetration test, California modified and Shelby tube methods. Mr. Pender was responsible for oversight of various drilling crews for all tasks associated with the field investigation including health and safety, drilling, sampling and grouting. Mr. Pender was also involved in inspecting and producing topographical profile diagrams of the general condition of the Levees, inspecting for areas of seepage, sand boils, landslides, slumps, erosion, etc. Mr. Pender was also responsible for marking boring locations, calling for Underground Service Alert for utility clearance on proposed boring locations, and interacting with local government agencies responsible for inspecting drilling and grouting operations. Mr. Pender was involved in developing the field techniques designed to meet the clients requests for particular information and regularly trained other URS field geologists in logging, oversight, documentation and other daily responsibilities for this project. Some of the logging was conducted with handheld PDA technology.

Geologist, Delta Habitat Conservation and Conveyance Program, Sacramento-San Joaquin River Delta, CA, California Department of

Areas of Expertise

- Engineering Geology Investigations
- Contaminant Geology Investigations
- K-12 School Site Hazardous Material Investigations
- Groundwater Monitoring
- Soil Sampling
- Remediation System Monitoring
- Aquifer Testing
- Project Management

Years of Experience

With URS: 9 Years With Other Firms: 0 Years

Education

BS/Geology/2003/University of Arizona, Tucson



Water Resources (DWR), T&M, 2010-2012, \$2.1M: Mr. Pender served as field geologist responsible for logging boreholes using mud rotary and hollow stem auger drilling technologies. Borings were completed on land as well as overwater from barge and ship mounted drill rigs. Samples were collected using punch core and dry core systems as well as standard penetration test, California modified, Shelby and Pitcher tube methods. Mr. Pender was responsible for oversight of various drilling crews for all tasks associated with the field investigation including health and safety, drilling, sampling and grouting. Mr. Pender trained other URS and DWR field geologists in logging, oversight, documentation and other daily responsibilities for this project.

Field Geologist, Success Dam Geotechnical Investigation, Porterville, CA, U.S. Army Corps of Engineers (USACE), FFP, 2005-2006, \$1M: For this dam site, Mr. Pender was one of the field geologists responsible for logging boreholes using sonic drilling technology. The studies were conducted to evaluate whether the characteristics of the in situ geology would provide adequate foundation support for the proposed construction activities, which include the construction of a roller compacted concrete addition to the existing earthen dam. Mr. Pender was also involved in the embankment evaluation portion of the site investigation during which eight test pits were excavated on the downstream side of the dam. Mr. Pender assisted in performing density tests for soil and rock in place by the ASTM water replacement method. Mr. Pender oversaw the gradational analysis and sample size reduction procedures which were performed on the samples recovered from the test pits and made arrangements for the transportation of the samples to the laboratory.

Field Geologist, Geotechnical Investigation of Lake Isabella Dam, U.S. Army Corps of Engineers (USACE), Lake Isabella, CA, FFP, 2007-2009, \$484K: Mr. Pender was responsible for training USACE field geologists in logging procedures and selected samples for analysis.

Geologist, Gill Ranch Storage Facility, Geologic Hazards Monitoring, Madera County, CA, Gill Ranch Storage, LLC, T&M, 2010-Present. The Gill Ranch Storage Facility project utilizes the 5,020acre Gill Ranch depleted gas field to store natural gas transported through a new 30-inch natural gas pipeline connecting with the Pacific Gas and Electric Company's high pressure backbone system near the Interstate-5 corridor. The objective of the geologic hazards monitoring is to assess for potential effects on the facility's infrastructure resulting from geological phenomenon including earthquakes and regional/local subsidence. Monitoring is performed using seismic accelerographs installed on either terminus of the facility's pipeline. Annual elevation surveys are also conducted and compared to the initial survey results in order to assess for subsidence. These actions satisfy project and California Public Utilities Commission (CPUC) data requirements for monitoring.

Field Geologist, Geotechnical Investigation for Planned Relocation of Chevron Pipeline, Alameda County, CA, Chevron Corporation,



T&M, 2006, \$673K: Mr. Pender was one of the field geologists responsible for performing soil sampling and borehole logging to a depth of approximately 100 feet, using mud rotary drilling and rock core drilling technology.

Field Geologist, Geotechnical Investigation for Planned Relocation of Chevron Pipeline, Kern County, CA, Chevron Corporation, T&M, 2006, \$42K: Mr. Pender was one of the field geologists responsible for performing soil sampling and borehole logging to a depth of approximately 100 feet, using mud rotary drilling and rock core drilling technology.

Field Geologist, Geotechnical Investigation for Planned Chevron Pipeline, CA, Fresno and Monterey Counties, CA, Chevron Corporation, T&M, 2006, \$2.6M: Mr. Pender was one of the field geologists responsible for performing soil sampling and borehole logging to a depth of approximately 100 feet, using mud rotary, hollow stem auger drilling and rock core drilling technology. Mr. Pender logged boreholes in areas where landslides had potential for impact to the planned route of the pipeline as well as at planned locations of Horizontal Directional drilling for installation of the pipeline under creek beds and at highway undercrossings. Mr. Pender was also responsible for marking some boring locations, calling for Underground Service Alert for utility clearance on proposed boring locations, and interacting with local government agencies responsible for inspecting drilling and grouting operations.

Field Geologist, Engineering Geology Investigation of Avila Beach Tank Farm, Avila Beach, CA, Chevron Corporation, T&M, 2007-2008, \$1.15M: As a field geologist, Mr. Pender was responsible for engineering geology investigation, mapping, staff oversight/training, permitting. Aerial photo review, site recon, planning and implementing subsurface investigation, HSA borings, logging, sampling, sea cliff fracture survey, seacliff retreat study, fault mapping, landslide mapping and investigation.

Field Geologist, Geotechnical Investigation of Planned Chevron Brightfield Solar Energy Plant, Bakersfield, CA, Chevron Corporation, T&M, 2009-2010, \$382K: Mr. Pender served as field geologist for this investigation of a former oilfield tank farm site. He was responsible for contractor oversight during the excavation and logging of 15 test pits, characterizing geotechnical site conditions including defining soil types, depth of fill, etc. Later, Mr. Pender was involved the site grading phase of the project. Mr. Pender was responsible for contractor oversight, verifying the appropriate compaction and moisture content of soils using a nuclear density gauge, and overseeing the characterization of lateral and vertical extents of hydrocarbon impacted soils encountered during grading, and their subsequent excavation and removal. Mr. Pender was also involved during the construction phase of the project, overseeing the excavation, fill and compaction of trenches and slab foundations dug for the emplacement of wiring, piping, conduit, etc.



Geologist, Geotechnical Investigation of Planned General Electric Tehachapi Solar Energy Plant, Tehachapi, CA, General Electric Corporation, T&M, 2011, \$150K: Mr. Pender served as field geologist for this investigation of a planned solar energy plant site. Mr. Pender was responsible for implementing a subsurface investigation, including logging and sampling hollow-stem auger borings.

Field Geologist, Geotechnical Investigation of Planned McCoy Lane Overpass, Santa Maria, CA, City of Santa Maria, T&M, 2007-2008, \$25K: Mr. Pender served as a field geologist and was responsible for implementing a subsurface investigation, including logging and sampling mud rotary borings in the right of way of California Highway 101, in support of the construction of a highway overpass for the City of Santa Maria.

Field Geologist, Application for Certification for Planned Panoche Energy Center, Fresno County, CA, T&M, 2006, \$867K: Mr. Pender served as a field geologist responsible for logging a borehole and installation of nested monitoring wells to a maximum depth of approximately 1500 feet, using mud rotary technology. Mr. Pender also oversaw the subsequent geophysical logging of these borings and well construction, development and abandonment. Mr. Pender was also involved in aquifer testing and drafting of reports in support of the Application For Certification submitted to the California Energy Commission. The site is located on an alluvial fan in western Fresno County with recognized subsidence hazards due to groundwater withdrawal and collapsible moisture deficient soils. Ground shaking is an additional significant geologic hazard at the site. The project was approved by the California Energy Commission in December 2007 and has started commercial operation.

Field Geologist, Fractured Bedrock Aquifer Characterization Bakersfield VA Cemetery, Bakersfield, CA, U.S. Department of Veteran Affairs, FFP, 2007-2008, \$62.5K: Mr. Pender served as a field geologist and oversaw borings drilled by air rotary method to 1000 ft depths in support of the characterization of a fractured bedrock aquifer for supply well potential.

Geologist, Urban Water Management Plan, Tulare, CA, City of Tulare, Water Resources Planning, T&M, 2006-2007, \$92K: Mr. Pender supported the development of an Urban Water Management Plan in accordance with California Department of Water Resources requirements. A key challenge of the project was the coordination with other water resource agencies surrounding the City to develop a comprehensive water resource management plan that encompassed groundwater, treated wastewater reuse, storm water management and alternative water supplies.

Field Geologist, Construction and Testing of Wastewater Injection Wells, Panoche Energy Center, LLC., Fresno County, CA, T&M, 2008-2009, \$1.5M: Mr. Pender served as a geologist responsible for



contractor oversight, borehole logging, construction oversight and documentation for the drilling and construction of four injection wells, to a maximum depth of 9,200 feet, used to dispose of waste water produced during the operation of a natural gas fired power plant. Mr. Pender also oversaw geophysical logging and sidewall core sampling of these borings at the completion of each significant drilling interval and also oversaw mechanical integrity testing, well development and surface completions. Mr. Pender was also involved in aquifer testing including step rate tests, constant pump rate tests, and was involved in the generation of completion reports in support of the permitting process. Mr. Pender also assisted in producing quarterly operation reports submitted to the Underground Injection Control Department of the EPA following the completion of the wells.

Geologist, Installation, Testing and Repair of Wastewater Injection Wells, La Paloma Generating Center, McKittrick, CA, T&M, 2008, \$400K: Mr. Pender served as a field geologist responsible for contractor oversight, borehole logging, construction oversight and documentation for the drilling and construction of an injection well, to a depth of 6,000 feet, used to dispose of waste water produced during the operation of a natural gas fired power plant. Mr. Pender also oversaw geophysical logging and sidewall core sampling of these borings at the completion of each significant drilling interval and also oversaw mechanical integrity testing, well development and surface completions. Mr. Pender was also involved in aquifer testing including step rate tests, constant pump rate tests, and numerous workover operations including the installation of a sand screen liner to prevent the intrusion of fine grained sand.

Field Geologist, Construction and Testing of Water Production Wells, Panoche Energy Center, Fresno County, CA, T&M, 2008-2009, \$3.2M: Mr. Pender served as a geologist responsible for contractor oversight, borehole logging, construction oversight and documentation for the drilling and construction of two production wells using reverse rotary wash drilling technology, including the installation of pumps, pump motors, and columns. The two 18-inch diameter wells are approximately 1,400 feet deep and are capable of producing in excess of 2,000 gpm each. They are used to supply water for the operation of a 400 mega-watt natural gas fired power plant. Mr. Pender also oversaw geophysical logging of these borings at the completion of each significant drilling interval and well development/water quality assessment. Mr. Pender was also involved in aquifer testing, including step and constant rate tests, and generation of completion reports in support of the permitting process.

Field Geologist, Geologic/Hydrologic Studies, Madera County, CA, Quad-Knopf, Inc, FFP, 2003-2004, \$163K: Mr. Pender was the field geologist for geologic/hydrologic studies conducted to support preparation of Environmental Impact Reports. The investigations included: (1) CPT borings correlated with soil samples collected from hollow-stem auger borings, and (2) construction of groundwater monitoring wells using mud rotary drilling and downhole geophysical logging. Mr. Pender developed the monitoring wells and collected



groundwater samples. Mr. Pender was subsequently involved in preparing geologic cross-sections, assembling the analytical results, and writing the project reports.

Field Geologist, Geotechnical Engineering Investigation, Biola, CA, Private Client, T&M, 2004, \$5K: Mr. Pender served as a field geologist performing the soil sampling and borehole logging in support of the preparation of a geotechnical investigation report regarding a prospective location for a new aboveground storage tank at an agricultural chemical facility.

Geologist, Proposed Todd Beamer Park Geotechnical Study, Fresno, CA, Beals Alliance, Inc, Lump Sum, 2006-2007, \$11K: As Geologist, Mr. Pender was responsible for the geotechnical investigation of an 8 acre site. Efforts included assessment of the geologic conditions of the site, developing the geotechnical boring plan, oversight and direction of drilling and soil sample collection.

Contaminant Geology

Field Task Manager and Geologist, Goshen Avenue and Shirk Road, Visalia, CA, Confidential Industrial Client, T&M, 2003-2013, \$1.2 M: Mr. Pender has served and continues to serve as the Field Task Manager and Geologist for a remedial investigation and remedial action program subject to review by the California DTSC at this site encompassing a fastener manufacturing and adjoining industrial plant. A chlorinated solvent plume extends approximately 1-mile off-site. Mr. Pender oversees various field tasks and prepares various quarterly and annual reports. He oversees operations and maintenance, sampling and monitoring of the pump-and-treat groundwater remediation system, monitoring wells and water supply wells. Treated groundwater is discharged to an irrigation canal under an NPDES permit. Mr. Pender served as field geologist for various phases of a complex groundwater investigation involving mud rotary drilling, downhole geophysical logging, collection of depth-discrete soil and groundwater samples using Simulprobe equipment, and installation of nested groundwater monitoring wells. Mr. Pender was the field geologist for an investigation using a cone penetrometer testing (CPT) rig to gather information used in the planning of new off-site remediation wells. Mr. Pender oversaw the destruction of several monitoring wells on site.

Geologist, Site Characterization and Groundwater Monitoring, Firebaugh, CA, Private Commercial Client, T&M, 2005-2012, \$1.2M:

Mr. Pender was involved in the site characterization and groundwater monitoring and remediation programs. Mr Pender was responsible for contractor selection and oversaw site soil and groundwater characterization activities utilizing direct push drilling technology while lithologically logging the boreholes and oversaw the installation of a monitoring well. Mr. Pender oversaw the installation of a high-vacuum,



dual phase extraction system to remove floating product, and subsequently oversaw the installation of a long-term remediation system utilizing *in-situ* ozone and hydrogen peroxide injection in order to complete site remediation. This system included eight dual-completion injection wells and a vapor recovery trench to prevent fugitive ozone from impacting the site's dispenser island. The lead oversight agency was the California Regional Water Quality Control Board - Central Valley Region. The work was financed by the California UST Cleanup Fund. Mr. Pender has obtained numerous permits from the city engineering department and Caltrans right of way intrusion permits for ongoing work at the site. He performed groundwater monitoring, and prepared quarterly groundwater monitoring reports, including producing potentiometric surface and contaminant concentration contour maps. Mr. Pender was also involved in air monitoring activities in support of characterizing impacts to neighboring residential properties. Mr. Pender also retained a contractor and oversaw the destruction of monitoring wells on site upon site closure.

Geologist, Gill Ranch Storage Facility, Gas Leak Detection Monitoring, Madera County, CA, Gill Ranch Storage, LLC, T&M, 2010-Present, Cost: \$80K. The Gill Ranch Storage Facility project utilizes the 5,020-acre Gill Ranch depleted gas field to store natural gas transported through a new 30-inch natural gas pipeline connecting with the Pacific Gas and Electric Company's high pressure backbone system near the Interstate-5 corridor. The objective of the Leak Detection monitoring is to assess the level of natural gas near the ground surface, if any, during storage injection operations. Monitoring is performed using soil gas monitoring wells and temporary probes for comparison with the Baseline Leak Detection monitoring results in order to satisfy project and California Public Utilities Commission (CPUC) data requirements for monitoring any soil gas underlying the gas storage facility. Sampling is conducted pursuant to the Gill Ranch Storage Facility Gas Monitoring Plan and in accordance with the current Department of Toxic Substances Control (DTSC) Advisory - Active Soil Gas Investigations that incorporates the Regional Water Quality Control Board, Los Angeles Region (LARWQCB) Interim Guidance for Active Soil Gas Investigation.

Geologist, Groundwater Contamination Assessment, Hazardous Waste Site, Merced, CA, City of Merced, T&M, 2009, \$275K:

Mr. Pender provided construction oversight during the installation and development of five groundwater monitoring wells at this site that penetrate semi-confined and confined aquifers. Mr. Pender also performed periodic groundwater monitoring and compiled quarterly reports.

Geologist, South Fresno PCE Plume, Fresno, CA, California Department of Toxic Substances Control, T&M, 2008 - Present, \$250K: Mr. Pender served as a field geologist for this investigation to assess potential sources of tetrachloroethene (PCE) that has been detected in groundwater within the study area. A two-phase passive soil gas survey using Goresorber modules was conducted. The first phase used a relatively large sampling interval and identified a likely PCE source area.



The second phase used a tighter sampling interval and identified a single facility that appears to be the most likely source of the PCE. A historical records search revealed that the facility had been a laundry-supply business in the 1960s. Active soil gas sampling with an on-site mobile laboratory was used to assess actual shallow soil-gas volatile organic compound (VOC) concentrations in two phases. Cone Penetration Test (CPT) equipment was used to assess the lithology within the study area and to collect groundwater samples to depths of over 100 feet. URS also collected subslab soil gas samples and indoor-air samples at the suspect facility to evaluate risks to occupants.

Geologist, PCE Plume, Bakersfield, CA, California Department of Toxic Substances Control, T&M, 2012, \$50K: Mr. Pender served as a field geologist for this investigation to assess potential sources of tetrachloroethene (PCE) that has been detected in groundwater within the study area. A two-phase passive soil gas survey using Goresorber modules was conducted. The first phase used a relatively large sampling interval and identified a likely PCE source area. The second phase used a tighter sampling interval and identified a single facility that appears to be the most likely source of the PCE. Active soil gas sampling with an onsite mobile laboratory was used to assess actual shallow soil-gas volatile organic compound (VOC) concentrations in two phases

Geologist, PCE Groundwater Investigation and Remediation, Turlock, CA, City of Turlock, T&M, 2009-2010, \$332K: Mr. Pender conducted cone penetrometer test (CPT) borings and collected depth discrete groundwater samples to further delineate a tetrachloroethylene (PCE) plume in groundwater. He also observed and directed the installation of several groundwater monitoring wells and a groundwater extraction well for a pump and treat system. He directed the aquifer performance tests for the pump and treat system design. Mr. Pender also assisted with the preparation of reports and figures detailing the results of field activities.

Field Geologist, Phase I Soil RFI, Oakley, CA, DuPont, T&M, 2005, \$234K: Mr. Pender served as a field geologist for this Phase I RFI, collecting soil samples using direct push drilling equipment. Field work was conducted in Modified Level C PPE, including a full-face respirator, due to concerns regarding high concentrations of contaminants in soil.

Field Geologist, Osage Industries Preliminary Endangerment Assessment, Kern County, CA, California Department of Toxic Substances Control, T&M, 2004, \$75: Mr. Pender served as a field geologist, collecting numerous soil samples using hand auger equipment. Field work was conducted in Modified Level C PPE, including a full-face respirator, due to concerns regarding high concentrations of heavy metals in the soil. Mr. Pender was responsible for logging geologic conditions as well as assembling the analytical results and writing the project report.

Field Geologist, Preliminary Endangerment Assessment, Rosamond, CA, Department of Toxic Substances Control,



T&M, 2005, \$110K: Mr. Pender served as a field geologist and was responsible for collecting soil samples using hand auger equipment. Mr. Pender was responsible for logging geologic conditions as well as assembling the analytical results and writing the project report.

Field Geologist, Site Characterization and Groundwater Monitoring, San Jose, Salinas and Hayward, CA, J.C. Penney Co., T&M, 2003-2013, \$875K: Mr. Pender is actively involved in site characterization and groundwater monitoring programs. He has installed and retrieved passive soil gas sample probes. He periodically performs groundwater monitoring involving measuring depth to groundwater, purging monitoring wells with an electric submersible pump or a bailer, sampling the wells, packaging samples for shipment to the laboratory, and preparing the quarterly groundwater monitoring reports, including producing potentiometric surface and contaminant concentration contour maps. He also arranges for disposal of the purged groundwater as necessary and has overseen the destruction of monitoring wells.

Geologist, Former Etcheverry Market UST Site, Madera, CA, T&M, 2011-Present, Cost: \$156K. The Former Etcheverry Mkt site, currently Farmer's Market, is an active grocery store and retail gasoline station located in Madera, Madera County. The soil and shallow groundwater beneath the station has been impacted by gasoline that leaked from the station's piping (since replaced with modern, double-wall equipment). URS has characterized the contaminant plume and implemented an interim remediation program utilizing high-vacuum extraction to remove soil vapor (SVE). The lead oversight agency is the California Regional Water Quality Control Board – Central Valley Region. The work is being financed by the California UST Cleanup Fund.

Field Geologist, Groundwater Monitoring Program, Visalia, CA, Visalia Village Dry Cleaners, T&M, 2004-2006, \$50K: Mr. Pender was responsible for groundwater monitoring efforts for this program. He performed groundwater monitoring involving measuring depth to groundwater, purging wells with an electric submersible pump or a bailer, sampling the wells, packaging samples for shipment to the laboratory, and preparing the quarterly groundwater monitoring reports, including producing potentiometric surface and contaminant concentration contour maps.

Field Geologist, Sunnyside Country Club Village Dry Cleaners, Fresno, CA, Private Commercial Client, T&M, 2004-2005, \$88K:

Mr. Pender served as field geologist for a soil investigation involving direct-push borings. Soil and soil gas samples were collected and analyzed in an on-site mobile laboratory. Mr. Pender also drafted the workplan and report for the investigation. Mr. Pender also performed groundwater monitoring procedures including sampling of wells, measuring depth to groundwater, and purging wells with an electric submersible pump or bailer. He also prepared the quarterly groundwater monitoring reports, which included producing potentiometric surface and contaminant concentration contour maps.



Geologist, Groundwater Monitoring Program, Fresno County, CA, Fresno County Landfills, FFP, 2006-2008, \$50K: Mr. Pender was responsible for producing potentiometric surface contour maps for four landfills in Fresno County. Mr. Pender also produced tables and graphs displaying field parameter and analytical results from quarterly groundwater sampling in support of the quarterly detection monitoring reports.

Field Geologist, Groundwater Monitoring Program, Fresno Battery Exchange, Fresno, CA and HS Mann, Del Rey, CA, Department of Toxic Substances Control, T&M, 2003-2006, \$300K: For these sites where soil has been contaminated with extremely high concentrations of lead, Mr. Pender was involved in the groundwater monitoring programs. He periodically performed groundwater monitoring involving measuring depth to groundwater, purging wells with an electric submersible pump, sampling the wells, packaging samples for shipment to the laboratory, and preparing the quarterly groundwater monitoring reports, including producing potentiometric surface and contaminant concentration contour maps.

Field Geologist, Field Investigation, Fresno, CA, Cox, Castle & Nicholson, LLP, T&M, 2005, \$130K: At this former crop-dusting airfield, Mr. Pender was a field geologist for an investigation to assess the extent of pesticide-contaminated soils using hand auger equipment. Fieldwork was conducted in Modified Level C PPE, due to concerns regarding high concentrations of contaminants in soil. Mr. Pender later performed field oversight, dust monitoring and confirmation sampling during the removal of contaminated soils.

Field Geologist, Site Characterization and Groundwater Monitoring, Earlimart, CA, Baldwin Ranch, T&M, 2004-2008, \$50K: Mr. Pender served as field geologist and performed groundwater monitoring which involved measuring the depth to groundwater, purging monitoring wells with an electric submersible pump or a bailer, sampling the wells, and preparing the quarterly groundwater monitoring reports, including producing potentiometric surface and contaminant concentration contour maps. Mr. Pender also directed CPT and ROST explorations at the site.

Field Geologist, Groundwater Monitoring Program, Glennville, CA, Regional Water Quality Control Board, T&M, 2004-2007, \$81K: Mr. Pender was actively involved in the site groundwater monitoring programs, characterizing contaminant fate and transport in a fractured bedrock aquifer system. He periodically performed groundwater monitoring involving measuring depth to groundwater, purging monitoring wells with an electric submersible pump or a bailer, sampling the wells, and packaging samples for shipment to the laboratory. He prepared the quarterly groundwater monitoring reports, including producing potentiometric surface and contaminant concentration contour maps.



Field Geologist, Burlington Northern, Santa Fe Railroad UST, Corcoran, CA, Regional Water Quality Control Board, T&M, 2005, \$34K: Mr. Pender was involved in the site characterization and groundwater monitoring programs. He periodically performed groundwater monitoring involving measuring depth to groundwater, purging monitoring wells with an electric submersible pump or a bailer, sampling the wells, packaging samples for shipment to the laboratory. Mr. Pender also oversaw the closure of the on-site monitoring wells.

Field Geologist, Rhodes Inc. Leaking UST Site, Reedley, CA, Regional Water Quality Control Board, T&M, 2005-2008, \$1.2M: Mr. Pender served as a geologist and was responsible for compiling several workplans, reports and necessary permitting for field work. Mr. Pender was also responsible for contractor oversight during site characterization activities including drilling and sampling of exploration borings and construction of four monitoring wells. He managed and directed the field work to implement a RAP that included the installation of additional groundwater monitoring wells, additional SVE wells, and air sparge injection points. He has periodically performed quarterly groundwater monitoring, prepared quarterly reports, and conducted operations and maintenance (O&M) on the thermal/electric catalytic oxidizer soil vapor extraction (SVE) unit installed to remediate the hydrocarbon impacted site.

Field Geologist, Chevron Signal Brown Lease, Santa Maria, CA, Chevron Corporation, T&M, 2007-2008, \$420K: Mr. Pender was involved in the characterization of soils impacted by petroleum hydrocarbons affected by leaking tank batteries and pipelines, sumps used during well drilling and operations, and oil-sand lease roads. Mr. Pender was responsible for contractor oversight, logging boreholes and collecting samples, logging test pits. Mr. Pender was involved in writing the Site Assessment Workplan and often trained new staff in field techniques.

Field Geologist, Chevron Signal Hopkins and Wiley Leases, Santa Maria, CA, Chevron Corporation, T&M, 2007-2008 \$685K: Mr. Pender served as a field geologist and prepared a Site Assessment

Report and a Remedial Action Plan for the investigation/remediation of the site. Mr. Pender also was involved in oversight and confirmation sampling of the excavation and other remediation activities.

Field Geologist, UST Removal, Kaiser Permanente Hospital, Oakland, CA, City of Oakland Fire Department, T&M, 2007, \$118K: Mr. Pender was responsible for contractor oversight, confirmation sampling and interaction with regulatory oversight during the removal of two 50,000 gallon USTs.

Field Technician, Stormwater Runoff Monitoring, United States Postal Service, Fresno and Bakersfield, CA, 2003-2006: Supported stormwater monitoring program for five USPS locations. Collected stormwater runoff samples during/following precipitation events in



support of characterization of runoff from fueling areas at USPS locations in the central valley of California.

Geologist, Environmental Site Assessments, Central California, California High Speed Rail Authority, T&M, 2009-2011, \$5M: Mr. Pender was responsible for visiting sites of environmental concern to conduct Phase I Environmental Site assessments in support of planning and permitting phase of the California High Speed Rail Project in locations throughout the central valley of California.

Geologist, Environmental Site Assessments, Central California, Verizon Wireless, FFP, 2009-2011: Mr. Pender was responsible for visiting potential cellular tower construction sites to conduct Phase I & II Environmental Site assessments in support of planning and permitting in many locations throughout central California.

K-12 School Site Hazardous Material Investigations

Geologist, Preliminary Environmental Assessment (PEA), Island Elementary School, Lemoore, CA, DTSC, 2012, \$55K: Mr. Pender was a geologist for the PEA of an existing elementary school site that was proposed for addition and expansion. The PEA was conducted on behalf of the Island Union Elementary School District under DTSC's Targeted Site Investigation (TSI) Program, so that DTSC was actually URS's client. The funding for the project came from the U.S. Environmental Protection Agency (USEPA) brownfields assessment program, which meant that the PEA Workplan had to be approved by USEPA as well as DTSC. At the time of the PEA, the site had been an elementary school for over 50 years. Previous uses consisted of agricultural cropland. Soil samples were collected to address potential lead and termiticide contamination near existing buildings, and potential pesticide contamination in former cropland areas. In addition, an alternate assessment of one portion of former cropland was performed using the Incremental Sampling Methodology (ISM). Elevated concentrations of lead and chlordane were identified near some of the buildings. Due to careful conservation of project budget, URS was able to perform stepout/stepdown soil sampling to assess the lateral and vertical extents of impacted soil near these buildings. The PEA was completed under budget and within a very short time period to meet the USEPA grant deadline.

Geologist, Preliminary Environmental Assessment (PEA), Jefferson School, Tracy, CA, DTSC, 2012, \$50K: Mr. Pender was a geologist for the PEA of an existing elementary school site that was proposed for extensive renovation. The PEA was conducted on behalf of the Jefferson Union Elementary School District under DTSC's Targeted Site Investigation (TSI) Program, so that DTSC was actually URS's client. The funding for the project came from the U.S. Environmental Protection Agency (USEPA) brownfields assessment program, which meant that the PEA Workplan had to be approved by USEPA as well as DTSC. At the time of the PEA, the site had been a school for over 50 years. Previous



uses consisted of agricultural cropland. Soil samples were collected to address potential lead and termiticide contamination near existing buildings, and potential pesticide contamination in former cropland areas. Elevated concentrations of lead and chlordane were identified near some of the buildings. Due to careful conservation of project budget, URS was able to perform stepout/stepdown soil sampling to assess the lateral and vertical extents of impacted soil near these buildings. The PEA was completed under budget and within a very short time period to meet the USEPA grant deadline.

Geologist, Preliminary Environmental Assessment (PEA), Planned Continuation High School Site, Santa Maria, CA, DTSC, T&M, 2012, \$45K: Mr. Pender was a geologist for the PEA of a proposed continuation high school site. The PEA was conducted on behalf of the Santa Maria Joint Union High School District under DTSC's Targeted Site Investigation (TSI) Program, so that DTSC was actually URS's client. The funding for the project came from the U.S. Environmental Protection Agency (USEPA) brownfields assessment program, which meant that the PEA Workplan had to be approved by USEPA as well as DTSC. At the time of the PEA, the site consisted of a recreational vehicle (RV) campground and vacant land that had recently received imported fill. A nearby burn dump was also of concern. Soil samples were collected in areas of concern, and soil gas samples were collected to evaluate the nearby burn dump. The assessment of the vacant land with import fill was accomplished using the Incremental Sampling Methodology (ISM). The Johnson & Ettinger model was used to evaluate the detected soil gas concentrations. Elevated concentrations of lead and chlordane were identified in soil on one side of the main campground building. The PEA was completed under budget and within a very short time period to meet the USEPA grant deadline.

Geolgist, Preliminary Environmental Assessment (PEA), Reconstruction of Mary Chapa and El Camino Real Schools, Greenfield, CA, DTSC, T&M, 2012, \$75K: Mr. Pender was a geologist for the PEA of two existing adjacent school sites that are proposed for demolition and reconstruction of a single school. The PEA was conducted on behalf of the Greenfield Union School District under DTSC's Targeted Site Investigation (TSI) Program, so that DTSC was actually URS's client. The funding for the project came from the U.S. Environmental Protection Agency (USEPA) brownfields assessment program, which meant that the PEA Workplan had to be approved by USEPA as well as DTSC. The site included a transportation building with a bus wash rack, a hazardous waste storage area, an aboveground fuel storage tank, and a former underground storage tank (UST). Soil samples were collected in areas of concern, and soil gas samples were collected to evaluate the former UST. The Johnson & Ettinger model was used to evaluate the detected soil gas concentrations. Elevated concentrations of lead and PAHs were identified in soil near the hazardous-waste storage area, and elevated concentrations of dieldrin and chlordane were detected in soil near three of the existing school buildings. The PEA was



completed under budget and within a very short time period to meet the USEPA grant deadline

Geologist, Phase I Environmental Site Assessment (ESA), Preliminary Environmental Assessment (PEA), Supplemental Site Investigation (SSI), Removal Action and Geological/Environmental Hazards Report, Violet Heintz Education Academy, Fresno, CA, Fresno County Office of Education, 2010 - 2012, \$100K: Mr. Pender was a geologist for the hazardous-materials evaluation of an existing continuation high school site with one main building. Soil samples around the building identified high levels of chlordane used to kill termites. In addition, a few petroleum hydrocarbon compounds were detected in soil gas near a former underground storage tank (UST). URS was able to use risk-assessment arguments to eliminate the UST from further consideration. Additional soil sampling was performed that identified hotspot areas of soil contamination. Statistical analysis was used to show that removal of these hot spots would reduce the overall cancer risk to acceptable levels. The total volume of soil needing removal was small enough that DTSC agreed that a Removal Action Workplan (RAW) would not be required. URS staff surgically removed the hot-spot areas and backfilled with clean, imported fill. The final report was quickly approved by DTSC, and the site received unrestricted approval for school usage. Mr. Pender also prepared environmental and geological hazards reports.

Geologist, Phase I Environmental Site Assessments (ESAs), Phase II ESA, Preliminary Environmental Assessments (PEA), Supplemental Site Investigation (SSI), Removal Action Workplan (RAW), RAW-Implementation Support, and Geological/Environmental Hazards Report, Planned Southwest Middle School Site, Fresno, CA, Fresno Unified School District, 2008 - Present, \$260K: Mr. was a geologist for the hazardous-materials evaluation for a new middle school site. Phase I ESAs were performed for four alternative sites, and the conclusions were factored into the school district's decision on which sites to proceed with. A Phase II ESA involving passive soil gas sampling, active soil gas sampling, and soilmatrix sampling was performed for one of the sites. URS began a PEA for a second site, but stopped when the client decided to eliminate the site from further consideration. URS also conducted an air toxics health risk assessment and odor evaluation of several nearby industrial facilities. URS then performed a PEA for a third site, which identified lead and chlordane in soil around existing buildings as contaminants of concern. An SSI was performed to assess the lateral and vertical extents of impact, and a RAW was prepared to address the impacted areas. All project documents were expeditiously approved by DTSC. URS assisted the client with bidding plans and specifications to select a remediation contractor, and URS is currently assisting the client with oversight of the removal action. A geological/environmental hazards report was also prepared for this third site. All work was completed on very tight schedules due to the client's very aggressive construction schedule.



Geologist, Preliminary Environmental Assessment (PEA), Planned Charter High School Site, Tracy, CA, DTSC, T&M, 2011, \$25K: Mr. was a geologist for the PEA of a proposed 25-acre charter high school site. The PEA was conducted on behalf of the Tracy Unified School District under DTSC's Targeted Site Investigation (TSI) Program, so that DTSC was actually URS's client. The funding for the project came from the U.S. Environmental Protection Agency (USEPA) brownfields assessment program, which meant that the PEA Workplan had to be approved by USEPA as well as DTSC. At the time of the PEA, the site consisted of agricultural cropland bordered by an irrigation tailwater collection pond. Surface and subsurface soil samples were collected at 35 on-site locations and analyzed for arsenic and organochlorine pesticides (OCP). Arsenic concentrations were found to be within background levels, and detected OCP concentrations were not high enough to be of significant concern. The PEA was completed significantly under budget and within a very short time period to meet the USEPA grant deadline.

Geologist, Preliminary Environmental Assessment (PEA) and Geological/Environmental Hazards Report, Planned Fowler High School Expansion, Fowler, CA, Fowler Unified School District, 2011, \$25K: Mr. Pender was a geologist for the PEA and geological/environmental hazards assessment of a planned alternativeeducation school site east of Fowler High School. At the time of the PEA, the site consisted of agricultural cropland. Surface and subsurface soil samples were collected at several on-site locations and analyzed for arsenic, copper, polychlorinated biphenyls (PCBs), and organochlorine pesticides (OCP). Detected chemical concentrations were not high enough to be of significant concern. A geological/environmental hazards report was also prepared for the site – no significant concerns were identified. All reports were quickly approved by the relevant agencies.

Geologist, Supplemental Site Investigation (SSI), Planned Fourth Middle School Site, Brentwood, CA, DTSC, T&M, 2011, \$30K: Mr. was a geologist for the SSI of a proposed 19-acre middle school site. The SSI was conducted on behalf of the Brentwood Union School District under DTSC's Targeted Site Investigation (TSI) Program, so that DTSC was actually URS's client. The funding for the project came from the U.S. Environmental Protection Agency (USEPA) brownfields assessment program, which meant that the SSI Workplan had to be approved by USEPA as well as DTSC. At the time of the SSI, the site consisted of agricultural cropland with two farmsteads, each having a house and a barn. A previous PEA had identified elevated concentrations of lead and chlordane adjacent to some of the structures. Surface and subsurface soil samples were collected at numerous on-site locations and analyzed for lead and organochlorine pesticides (OCP). The lateral and vertical extents of contaminated soil were assessed within the project constraints. The SSI was completed significantly under budget and within a very short time period to meet the USEPA grant deadline.

Geologist, Preliminary Environmental Assessment (PEA), Supplemental Site Investigation (SSI), and Removal Action,



Planned Valentine Elementary School Site, Fresno, CA, DTSC and Central Unified School District, T&M, 2006 - 2011, \$120K: Mr. Pender was a geologist for the hazardous-materials evaluation of a proposed elementary school site. The PEA was conducted on behalf of the Central Unified School District (CUSD) under DTSC's Targeted Site Investigation (TSI) Program, so that DTSC was actually URS's client. The funding for the project came from the U.S. Environmental Protection Agency (USEPA) brownfields assessment program, which meant that the PEA Workplan had to be approved by USEPA as well as DTSC. At the time of the PEA, the site consisted of three contiguous residential properties that were previously rural, but had been annexed into the City of Fresno and were surrounded by recently constructed residential subdivisions and apartments. Each property had its own water well and septic system. Direct-push technology methods were employed to collect soil and soil gas samples. An on-site laboratory was used for soil gas analyses to provide for same-day analytical results and to allow adjustment of the sampling program for site-specific conditions, to ensure a complete site investigation, and to minimize the need for subsequent sampling events. The Johnson and Ettinger soil-vapor intrusion model was used to evaluate potential risks to receptors inside on-site structures. The PEA identified several areas of the site having soil impacted by chlordane (a termiticide), lead (from lead-based paint), and a few other chemicals. The PEA report concluded that a further response action was necessary, and DTSC concurred. The PEA was completed under budget and within a very short time period to meet the USEPA grant deadline. URS conducted an SSI for the site under contract to the CUSD. Both the SSI Workplan and the SSI Report were quickly approved by DTSC without any requests for revisions. URS then prepared a Removal Action Workplan (RAW) that was quickly approved by DTSC. URS assisting the school district with implementing the RAW. URS prepared bidding plans and specifications that the school district used to hire a remediation contractor. URS assisted the district in the bidding process, provided oversight of the removal action on behalf of the district, and prepared a Removal Action Completion Report (RACR) that was quickly approved by DTSC.

Geologist, Phase I Environmental Site Assessment (ESA), Preliminary Environmental Assessment (PEA), Supplemental Site Investigation (SSI), Removal Action Workplan (RAW), Livingston High School Expansion Site, Livingston, CA, Merced Union High School District, T&M, 2005 - 2009, \$90K: Mr. Pender was a geologist for environmental assessment of a 19-acre proposed high school expansion site. Upon URS's advice, the school district elected to incorporate the Phase I ESA process into the PEA Workplan development in order to save time and money. The site had been used as cropland, and one area was used for farm equipment maintenance and storage. Soil samples were collected across the site, and a surface water sample was collected from a canal that traverses the site. A few relatively small on-site areas were identified that had soil impacted by petroleum hydrocarbons due to the equipment maintenance activities. The PEA concluded that 16 acres of the site were safe for students but 3 acres



required further assessment. URS assisted the school district in getting partial DTSC site approval for the majority of the site, so that the district could qualify to receive state funding sooner. URS completed an SSI of the smaller portion, and was successful in using risk assessment arguments to eliminate the largest impacted area from further action, thereby saving the district a substantial amount of money. URS prepared a RAW that was expeditiously approved by DTSC. URS then prepared bidding plans and specifications, which the school district used to procure a remediation contractor. URS provided full oversight of the dig-and-haul remediation work, including delineation of remediation areas, contractor interaction, field documentation, real-time air monitoring to protect on-site workers and off-site receptors, and confirmation soil sampling. Following the remediation work, URS prepared a final technical report, which again was quickly approved by DTSC.

Geologist, Preliminary Environmental Assessment (PEA), Supplemental Site Investigation (SSI), Removal Action, Planned Zumwalt Avenue Elementary School Site, Reedley, CA, Kings Canyon Unified School District, 2006 - 2008, \$160K: Mr. Pender was a geologist for environmental assessment of a proposed 20-acre elementary school site located on a nectarine orchard and farmstead. The farmstead included a pesticide storage shed, suspected mixing area, a garbage burn pile, and potential treated wood structures. The PEA was successfully conducted on a fast-track basis to meet a grant funding and construction deadline. The PEA concluded that 95% of the site was safe for students but 5% required further assessment. URS assisted the school district in getting partial DTSC site approval for the majority of the site, so that construction could move forward on a very aggressive schedule. URS conducted an SSI of the smaller portion, and prepared a RAW that was quickly approved by DTSC. URS implemented the RAW and prepared a Removal Action Completion Report that was quickly approved by DTSC. URS also conducted a risk analysis study of nearby aboveground fuel storage tanks, as required by California Code of Regulations, Title 5, Section 14010(h). The study presented recommendations for mitigating the risks due to the tanks. URS also conducted an air toxics health risk assessment, as required by California Education Code Section 17213(b). The assessment concluded that the toxic air emissions from a nearby manufacturing facility were not likely to significantly endanger the health of school students or staff.

Geologist, Preliminary Environmental Assessment (PEA), Supplemental Site Investigation (SSI), Removal Action, Chowchilla High School Site, Chowchilla, CA, Chowchilla Unified School District, T&M, 2006-2012, \$84K: Mr. Pender was a geologist for environmental assessment of a proposed 20-acre elementary school site located on a nectarine orchard and farmstead. The farmstead included a pesticide storage shed, suspected mixing area, a garbage burn pile, and potential treated wood structures. The PEA was successfully conducted on a fast-track basis to meet a grant funding and construction deadline.



The PEA concluded that 95% of the site was safe for students but 5% required further assessment. URS assisted the school district in getting partial DTSC site approval for the majority of the site, so that construction could move forward on a very aggressive schedule. URS conducted an SSI of the smaller portion, and prepared a RAW that was quickly approved by DTSC. URS implemented the RAW and prepared a Removal Action Completion Report that was quickly approved by DTSC. URS issued a risk analysis study of nearby aboveground fuel storage tanks, as required by California Code of Regulations, Title 5, Section 14010(h). The study presented recommendations for mitigating the risks due to the tanks. URS also conducted an air toxics health risk assessment, as required by California Education Code Section 17213(b). The assessment concluded that the toxic air emissions from a nearby manufacturing facility were not likely to significantly endanger the health of school students or staff.

Geologist, Removal Action Workplan (RAW), and RAW Implementation, Oakdale High School Expansion Site, Oakdale, CA, Oakdale Joint Unified School District, T&M, 2003 - 2005, \$250K: Mr. Pender was a geologist for assessment and remediation of this planned school expansion site which included 30 residences and formerly had been used as cropland. The PEA included collection of soil, soilvapor, and groundwater samples. Soil-vapor samples were analyzed by an on-site laboratory, and the remaining samples were analyzed by fixed laboratories. The PEA identified on-site areas having elevated concentrations of lead and chlordane in soil. The SSI assessed the lateral and vertical extents of contamination. A RAW was prepared for removal of the contaminated soil. Mr. performed air monitoring and confirmation soil sampling during the removal action.

Geologist, Preliminary Environmental Assessment (PEA), Planned Mendota Junior High School Site, Mendota, CA, DTSC, T&M, 2006, \$55K: Mr. Pender was a geologist for the PEA of a proposed junior high school site. The PEA was conducted on behalf of the Mendota Unified School District under DTSC's Targeted Site Investigation (TSI) Program, so that DTSC was actually URS's client. The funding for the project came from the U.S. Environmental Protection Agency (USEPA) brownfields assessment program, which meant that the PEA Workplan had to be approved by USEPA as well as DTSC. At the time of the PEA, the site consisted of fallow cropland. Several leaking fuel facilities were located near the site, and transport of contaminated groundwater from those facilities to the site was a concern. Direct-push technology methods were employed to collect soil, soil gas, and groundwater samples. An onsite laboratory was used for soil gas analyses to provide for same-day analytical results and to allow adjustment of the sampling program for site-specific conditions, to ensure a complete site investigation, and to minimize the need for subsequent sampling events. The PEA report concluded that no further action was necessary, and DTSC concurred. The PEA was completed under budget and within a very short time period to meet the USEPA grant deadline.



FEMA Disaster Assistance

Project Officer, FEMA Public Assistance Program, Hurricanes Frances, Jeanne, and Charlie, Florida, 2004-2005: For this ninety-day assignment in central Florida, Mr. Pender was a Project Officer, assessing storm-related damages and expenses as a result of the hurricanes that struck the state in 2004. This included preparing damage descriptions, preparing scopes of work to repair these damages, as well as estimating the total cost for these scopes of work and costs arising from providing emergency protective measures to the public. This work was done in support of various county and city government agencies, as well as private non-profit companies.

Project Officer, FEMA Public Assistance program, Hurricaine

Wilma, Florida, 2005-2006: For this ninety-day assignment in south Florida, Mr. Pender was a Project Officer, assessing storm-related damages and expenses as a result Hurricane Wilma that struck the state in 2005. This included preparing damage descriptions, preparing scopes of work to repair these damages, as well as estimating the total cost for these scopes of work and costs arising from providing emergency protective measures to the public. This work was done in support of various county and city government agencies.

Professional Societies/Affiliates

Association of Environmental and Engineering Geologists Member

Specialized Training

2013/URS Associate Project Manager Training

2010 BNSF Saftey Contractor Orientation Course

2010, e-Railsafe System Training and Certification

2009/CPN Radiation Safety and Nuclear Density/Moisture Gauge Use

2006/Smith System Advanced Driver's Training Course

2006/Chevron Corporation Loss Prevention System Training

2005/OSHA 8-Hour Supervisor Health and Safety Training

2004-2013/OSHA 40-Hour Hazwoper Training with subsequent refreshers

2004/DF277- Community Relations Training (FEMA)

Chronology

12/03-Present: URS Corporation, Fresno, CA

Contact Information

URS Corporation 30 River Park Place West, Suite 180 Fresno, CA 93720 Tel: 559.256.1444



Direct: 559.256.1453 Fax: 559.256.1478 thomas.pender@urs.com